			୬ ୬ ଜୋଠା	
REPORT OF	GENERAL MANA	3 \	101	NO. 12-160
DATE	May 16, 2012	- AND OF RE	SCREATION MIDDIONERS	C.D. <u>8</u>
BOARD OF	RECREATION ANI	D PARK COMMISS	SIONERS	
SUBJECT:		POCKET PARK ACCEPTANCE OF PROJECT		STUDY/NEGATIVE ON PARCEL, AND
R. Adams H. Fujita V. Israel	K. Regan *M. Shull N. Williams	limf	\	
			(into) Gener	ral Manager
Approved		Disapproved		Withdrawn

S SMP

RECOMMENDATIONS:

That the Board:

- 1. Review, consider, and adopt the Initial Study and Negative Declaration (IS/ND), for 97th Street Pocket Park located at 554 West 97th Street, Los Angeles, California 90044 on file in the Board Office, finding that on the basis of the whole record of proceedings in the project, including any comments received and incorporated into the IS/ND, that there is no substantial evidence that the project will have a significant effect on the environment, and that all potentially significant environmental effects of the project have been properly disclosed and evaluated in the IS/ND in compliance with the California Environmental Quality Act (CEQA) and the State and City CEQA Guidelines and reflects the independent judgment and analysis of RAP;
- 2. Direct staff to file a Notice of Determination for the adopted IS/ND with the Los Angeles City Clerk and the Los Angeles County Clerk within five (5) days of the Board's approval;
- 3. Adopt a Resolution, substantially in the form on file in the Board Office, authorizing staff to request the assistance from the Department of General Services (GSD) and other entities, and per Charter Section 594(a) and (b), to accept a parcel donation from the Restore Neighborhoods LA, Inc. (RNLA) via Grant Deed to a 0.13 acre or 5,585 square foot parcel (Assessor Parcel Number (APN) 6054-025-013), located at 554 W. 97th Street, Los Angeles, California 90044, between South Hoover Street to the west and

PG. 2 NO. <u>12-160</u>

Figueroa Street to the east, in the South Los Angeles Community Plan Area (Exhibit A - Aerial Map);

- 4. Upon the completion of the preliminary acquisition activities, and satisfactory findings of all due diligence work including Title review, and Phase I and any necessary environmental investigations, direct staff to proceed with escrow instructions and related documents to acquire the donation property;
- 5. Acknowledge the Los Angeles Housing Department's (LAHD), RNLA's, and the U.S. Department of Housing and Urban Development's (HUD) roles as facilitators on this donation;
- 6. Authorize the Board Secretary to execute the escrow instructions and accept the Grant Deed for the parcel identified by APN 6054-025-013, subject to the review and approval of the City Attorney as to form, which property shall be set apart and dedicated as park property in perpetuity;
- 7. Authorize the General Manager or his designee to review and approve the development and construction design plans for the development of the donation parcel, located at 554 West 97th Street, Los Angeles, California 90044, upon the recommendation for approval from RAP's Planning, Construction and Maintenance (PC&M) Division, provided they are consistent with the general design elements as described in the summary of this Report and depicted in Exhibit "C" conditionally approved by this Board Report action and with all land use permits and entitlements necessary for the project;
- 8. Authorize the Department's Chief Accounting Employee to make technical corrections, as necessary, to establish the necessary accounts to acquire the project site, and to accept and/or authorize transfer of the necessary monies to fund the acquisition to the appropriate City Department accounts or escrow company account in order to expeditiously complete the acquisition of the property, located at 544 West 97th Street, Los Angeles, California 90044;
- 9. Authorize the Department's Chief Accounting Employee to transfer the necessary funds from the designated account for the development of the 97th Street Pocket Park; and,
- 10. Approve the allocation of necessary funds for the 97th Street Pocket Park Park Acquisition and Development project, as described in the Summary of this Report.

PG. 3 NO. <u>12-160</u>

SUMMARY:

50 Parks Initiative

RAP is proceeding with its coordinated long-term plan to meet the recreation needs of current and future residents of the City of Los Angeles (CITY), and at the same time meet the goals of the "The Fifty Parks Initiative." The primary goal of the initiative is to increase the number of parks and facilities across the City of Los Angeles (CITY) with a specific focus on densely populated neighborhoods and communities that lack sufficient open space and recreational services.

The development of 50 new public parks will provide innumerable physical, social, health, and environmental benefits for local communities. These new parks will help stabilize neighborhoods and property values by providing needed public infrastructure improvements, removing blight caused by abandoned buildings and empty lots, and beautifying underutilized public property.

The keys to the successful implementation of The Fifty Parks Initiative are (1) the establishment of local partnerships, (2) the use of a community driven design process, and (3) the strict use of low maintenance design standards.

LAHD/RNLA Park Donations

The ongoing cooperation with LAHD, through RNLA using HUD Neighborhood Stabilization Program (NSP) funds, will enable RAP to acquire several properties that will be developed into parks. The parcel located at 554 W. 97th Street, Los Angeles, California 90044, is the sixth project site that RAP will acquire from RNLA to develop into a park. There are a total of nine parcels that RNLA/LAHD plans to donate to RAP.

NSP was established to stabilize communities that have suffered from foreclosures and abandonment. NSP funds have been allocated to LAHD by HUD. In 2009, LAHD initiated the NSP with HUD grant funds to acquire and rehabilitate foreclosed or abandoned residential properties, or to develop new community parks and/or open spaces, in order to stabilize neighborhoods in the CITY. LAHD or its grant sub-recipient will continue to acquire dilapidated or foreclosed homes to stem the decline of home values.

RNLA is focusing its efforts in the neighborhoods identified with the highest foreclosures. These neighborhoods include Central, East and South Los Angeles and North and South San Fernando Valley. RAP will benefit from the NSP program through the RNLA property donations by developing new pocket parks and/or open space uses on selected properties acquired by LAHD or its grant sub-recipient, RNLA. These selected sites are located in the San

PG. 4 NO. <u>12–160</u>

Fernando Valley and in South Los Angeles. RNLA will donate designated sites to RAP for the purpose of developing pocket parks.

Donation Parcel

As part of the effort to increase parks in the CITY, RNLA will donate to RAP the property located at 554 West 97th Street, Los Angeles, California 90044. The donation parcel is identified by APN: 6054-025-013 (Exhibit B). An independent appraisal of the 554 West 97th Street parcel was performed. As of May 3, 2010, the appraised value was \$127,000. There will be no cost to RAP for the donation parcel itself; however, RAP will incur closing escrow costs.

The donation of this parcel will result in the conveyance of real property to the City of Los Angeles, under the control and jurisdiction of RAP, to be dedicated as park property in perpetuity. The subject parcel is in the south part of Los Angeles and will be acquired for the purpose of developing a pocket park for the community. The surrounding area is a blighted low income area that lacks parks, and would tremendously benefit from the additional park space in the area. This acquisition will also help stabilize the area from the economic downturn and the foreclosure crisis. The property consists of an unoccupied single family residence, which will be demolished for the development of the park. Based on Los Angeles County Assessor Property Information, said parcel is approximately a 0. 13 acre or 5,585 square feet parcel.

The dedication/addition of this parcel to RAP's park inventory will allow for an increase in recreational activities in the area. The goal is for RAP to acquire this prospective parcel and develop it into a pocket park as part of the City's Fifty Parks Initiative. Council District (CD) 8 has expressed its strong support for this park dedication.

Development of Acquisition Parcel

RAP has prepared plans to develop the site into a pocket park. The existing single family residence will be demolished by RNLA, and in its place the following design elements are to be included in the development of this donation parcel/future park site: landscaping, (including water-saving smart irrigation system, planting, fencing, gate, hardscape, walkways), site furnishings including drinking fountain, equipment for playing and/or exercising and benches, with appropriate surface under equipment - decomposed granite or resilient surfacing (See Exhibit C). RAP is requesting approval of this development project as part of this acquisition.

Acquisition Cost and Funding

RAP will not incur a cost for the donation/acquisition of this parcel, but it will incur closing escrow costs as part of the proposed donation. RAP will use PC&M's Budgeted Accounts to pay for acquisition related costs and escrow closing costs. Escrow costs will be paid from Fund No.

PG. 5 NO. 12–160

No. 302, Department No. 88, Account No. 3040. The escrow costs are not available at this time, but it is estimated that the costs will not exceed \$6,000. RAP will also incur development costs, which will be paid through awarded grant funds.

Acceptance of Donation Parcel and Approval of Development

RAP staff is requesting that the Board authorize the acceptance of approximately 0.13 acre or 5,585 square feet parcel of land that will be dedicated as park property in perpetuity and to be developed into a future new park. RAP staff has determined that the park development costs are estimated to be approximately \$250,000 which incorporates the design elements/improvements presented as part of this report. RNLA will complete the demolition of the existing home at no cost to RAP. All other development work for the proposed park development will be performed by in-house RAP staff.

This acquisition is a rare opportunity to continue the progress in acquiring urban parkland in the southern portion of Los Angeles which LAHD, RNLA and RAP continue to work together on. The acquisition will add to the open space in the area and bring more recreational opportunities to the entire City through expanded availability of recreational activities and facilities. GSD will review title and other related documents as part of its due diligence as the agent for RAP and will ensure that City receives the property for the City and conveys jurisdiction to RAP. Upon acceptance, said property will be set apart and dedicated as park property in perpetuity.

In accordance with the requirements of the California Environmental Quality Act (CEQA), a Negative Declaration (ND) was prepared based on an Initial Study, which determined that all potentially significant environmental effects would be less than significant. The ND was circulated to all interested parties and responsible agencies, for a 20-day review and comment period from March 28 to April 18, 2012. No substantive comments were received on environmental issues. However, six comment letters were received against the park project that addressed concerns about neighborhood safety, potential gang-related activities, graffiti, and commitments to maintenance. All comments have been incorporated into the final ND, copies of which have been provided to the Board for its review and consideration, and are on file in the Board Office.

Two community meetings were held for this project and the majority of those who attended supported the project. This project also has the support from CD 8. In addition, the Assistant General Manager of Operations Branch and the Superintendent for the Metro Region have been consulted and concur with staff's recommendations.

PG. 6 NO. <u>12-160</u>

Park Development Costs and Funding

RAP has estimated that the development of the proposed donation site into a park will cost RAP \$250,000. On August 3, 2011, the Department of Recreation and Parks Board of Commissioners (Board) approved Board Report No. 11-227 as it related to submittal of a Housing-Related Parks (HRP) Program grant application to fund RAP's park and recreation projects indentified by PC&M Division. On August 30, 2011, Los Angeles City Council (Council) (Council File #11-1378) adopted the recommendations to approve the Department of Housing and Community Development's HRP grant submittal and to take the necessary steps to complete the proposed projects.

RAP submitted the HRP grant application in July 2011 and, in January 2012 received notification of the award of \$1,594,850 to fund the development of six neighborhood pocket parks identified below:

1.	139 East 61 st Street, Los Angeles 90003,	CD 9
2.	609 West 105 th Street, Los Angeles 90044,	CD 8
3.	4600 South Orchard Avenue, Los Angeles 90037,	CD 9
4.	833 West 76 th Street, Los Angeles 90044,	CD 8
5.	554 West 97 th Street, Los Angeles 90044,	CD 8
6.	8620 Wall Street, Los Angeles 90003,	CD 9

Funding for the development of 554 West 97th Street, Los Angeles, California 90044 will come from a portion of the HRP Program grant fund that was awarded to RAP.

FISCAL IMPACT STATEMENT:

The costs identified below will impact RAP's General Fund which will be paid from PC&M's Budgeted Accounts. There is an approximate cost of up to \$6,000 in closing escrow costs. Escrow and related acquisition costs will be paid from Fund 302, Department 88, Account No. 003040.

After the demolition of the home, it is estimated that \$250,000 will be needed for the development of the proposed park. Funding for the development of the park will come from the HRP Program grant funds that were awarded to RAP. These funds have been identified. All other development work will be performed by RAP staff within the available budgets already allocated.

Maintenance funds for the new parkland will be requested as part of the Department of Recreation and Park's annual City budget process. RAP is requesting \$14,050 per year to maintain this facility. These funds have not been identified. The estimated amount will cover

PG. 7 NO. <u>12–160</u>

cost for staffing, materials and supplies. This will provide at least two hours of maintenance per day, seven days a week, year round. If the funding is not granted, this facility will be included in the existing Metro Region routes resulting in reduction of core functions on existing routes.

This report was prepared by John Barraza, Management Analyst II, Real Estate and Asset Management Section, Planning, Construction and Maintenance Division.



Exhibit "A" - 544 W. 97th St., L.A., CA, 90044 - APN: 6054-025-013

Acre- .13 Sq. Ft. 5,585

₹ 108707909 108707909

a mostoreo Lanciacoreo

0008201509

6008207509

景500820**5**509

6054028004 8 E008 Z01 S 09 80088008091 8024028001⁽⁸⁾

\$2101<u>701200</u> \$\frac{\alpha}{1007\text{501}} \frac{\alpha}{1007\text{501}} \frac{\alpha}{1007\text{501}} \frac{\alpha}{1007\text{501}}

0107204803 ge00750420a

% % \$7007<u>\$04</u>800 8007<u>\$04</u>800

900/2079091

81037 81037 81037 81037 81037 81037 81037 81037 81037 81037 81037 81037 81037 81037 81037

0068

20082

78025

81012

02027

9001704909 9201704909

\$207204209 \8207204209

8009K01509 景 T008504808

9009Z01909

#009Z0#\$09

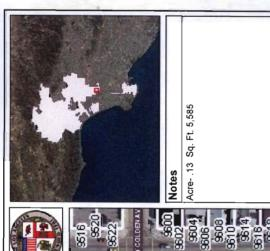
9209201909

£209201909

8709707909

6209207909

9700



6039009044 9529

9535 ³ 6039009044

227

B

8

647

853 849 849

S S S S S S S S S S S S S S S S S S S	9770	9714	%TH%T \$804}	8814 8824	
M A	TSAOR BUBIR	2 E	M IST		
\$ e054028		97.27. 97		9823	<u>8</u>
18 20%909 (S	88	2009207909]	ا ا		17
Z01909 8	ES 05 40 200 200 200 200 200 200 200 200 200	500020#C0010	\$20 \$1	91042049 91042049 91042049	8098
07:09 Y	क्ष ४४० <u>९४०</u> १५०९	\$ 6054025004 6 6054025005	38	81,045,043	209. 238. 238.
% e0240:	0205204509 0205204509	900920 1 909 800920 1 909	25900	61042049 94024020	183
त्र e0240: श्र	71.02504803 8102504803 71.02504803	80097079098 2 90097079008	6054 540	94024024 940240 <u>22</u>	3
04509 £	\$ 9109700 <u>\$0</u> 9	010550450978 800550450978	8	24024023	09 ₀₀
07909 8 107909 8	0024022014 0024022014	Krossote09 &	<u> </u>	\$4054059 94054059	- KS
04203 g E	606402407803	120920#9097 210920#9097	H H Z	97057059	(3)
605402 1005402 1005402	\$ 3103201203	810054026018		W.0055046	8
2 1005403	810350x803 7 x10350x803	8 e0e405e016 8 e0e405e050 8		81052049	30,800 30,800
00240 83 \$2 80240	8 1003504803 8 2103204803	स्त्र १००२१० ऽर० ऽर। स्त्र १००२१० ऽर० ऽर।	8054023900 822 el 81	04023049	₩
07509 8 07509 8	80 109 CO + 609	6209204909 8		94053059 94053055	- 83
303.83	% 6009Z01509	8	98		ig.

Los Angeles Department of Recreation and Parks

0.1 Miles

0.03

20024059053 201

9206204509

S HOOVER ST

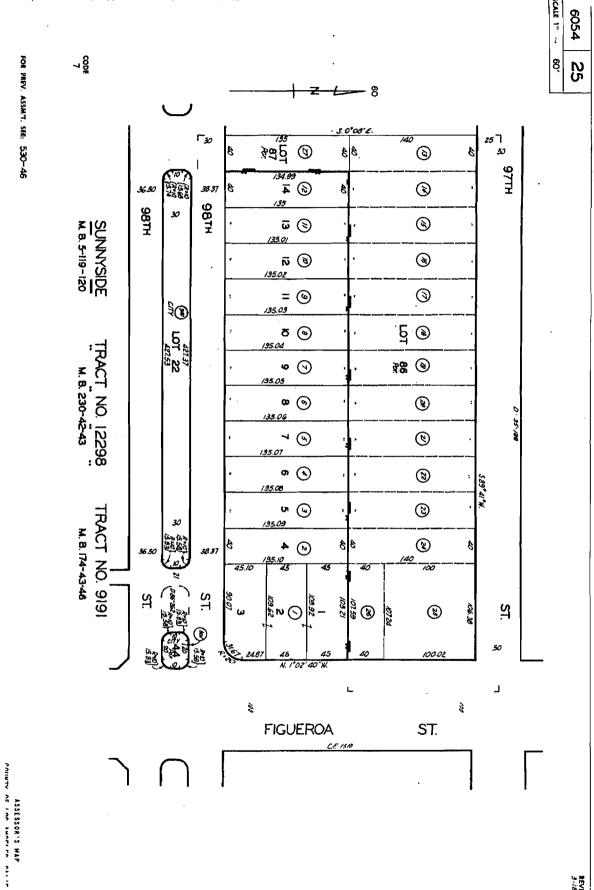
NAD83 / California zone 5

0.1



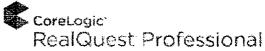
1:2,000

Genibit B



REVISED 3-18-60

Property Detail Report For Property Located At



554 W 97TH ST, LOS ANGELES, CA 90044-4616


Owner Information	on:						
Owner Name:		NEIGHBORHOOD:					
Mailing Address:		315 W 9TH ST #801, LOS ANGELES CA 90015-4212 C006 C/O THOMAS CIANO					
Phone Number:	(213) 270-1	719	Vesting Codes:		// CO		
Location Information	tion:		-				
Legal Description:	SUNNY SIE	EW 40 FT EX OF	ST OF LOT 86				
County:	LOS ANGE	LES, CA	APN:		6054-025-013		
Census Tract / Block:		Alternate APN:				N/ 61D =	
Township-Range-Sect:		Subdivision: Map Reference:				IY SIDE / 704-B4	
Legal Book/Page: Legal Lot: 86			Tract #:		30-A3	7 704-04	
Legal Block:			School District:		LOS ANGELES		
Market Area:		•	Munic/Township:				
Neighbor Code:							
Owner Transfer In	nformation:		n				
Recording/Sale Date:	1		Deed Type:				
Sale Price: Document #:			1st Mtg Docume	SII(#,			
Last Market Sale	Information:						
Recording/Sale Date:	•	/ 05/18/2010	1st Mtg Amount	/Type:	1		
Sale Price:			1st Mtg Int. Rate/Type:		i		
Sale Type:	FULL		1st Mtg Document #:				
Document #:	Document #: 829334		2nd Mtg Amoun	t/Type:	1		
Deed Type: Transfer Document #:	Deed Type: GRANT DEED				-	/ \$142.31	
New Construction:			Multi/Split Sale:		\$142.) I	
Title Company:	SECURITY	UNION TITLE INS					
Lender:							
Seller Name:		RTGAGE PASS 20	007-BC3				
Prior Sale Informa							
	Prior Rec/Sale Date: 04/07/1997 /		Prior Lender:		TRICOR FIN'L GRP		
Prior Sale Price: \$120,000 Prior Doc Number: 524609			Prior 1st Mtg Amt/Type: Prior 1st Mtg Rate/Type:		\$119,376 / FHA / FIX		
Prior Deed Type:	GRANT DE	ED	The isting it	ate/Type.	, , ,,,		
Property Characte							
Gross Area:	780	Parking Type:	DETACHED GARAGE	Construction	on:	FRAME	
Living Area:	780	Garage Area:		Heat Type:		HEATED	
Tot Adj Area:		Garage Capacity: Parking Spaces:		Exterior wa	all:	BLOCK	
	Above Grade:		1	Porch Type			
Total Rooms: Bedrooms:	5 3	Basement Area: Finish Bsmnt Area	a [,]	Patio Type Pool:	٠.		
Bath(F/H):	1/	Basement Type:	ω.	Air Cond:			
Year Built / Eff:	1924 / 1924	Roof Type:		Style:		BUNGALOW	
Fireplace:	1	Foundation:		Quality:		AVERAGE	
# of Stories:	1.00	Roof Material:	TAR & GRAVEL	Condition:		FAIR	
Other Improvements: Site Information:			- · - · · -				
Site initimation:						SINGLE	
Zoning:	LARD2	Acres:	0.13	County Us	e:	FAMILY	
Lot Area:	5,585	Lot Width/Depth:	40 x 140	State Use:		RESID (0100)	
Land Use:	SFR	Res/Comm Units:		Water Type		PUBLIC	
Site Influence:				Sewer Typ		TYPE UNKNOWN	
Tax Information:		•					
Total Value:	\$111,835	Assessed Year:	2011	Property T	ax:	\$1,560.05	
Land Value:	\$89,670	Improved %:	20%	Tax Area:		212	
Improvement Value:	\$22,165	Tax Year:	2011	Tax Exemp	otion:		
Total Taxable Value:	\$111,835						

Latest Recording: 04/27/2012

DEPARTMENT OF RECREATION AND PARKS NEW PARKS INITIATIVE

554 W. 97th STREET COUNCIL DISTRICT 8

CONCEPTUAL DESIGN





PLANT MATERIALS





SITE FURNISHINGS









PLAY EQUIPMENT







EXERCISE EQUIPMENT

8' HIGH PERIMETER FENCE WITH AUTO-LOCKING GATE AND SECURITY CAMERA

LOT SIZE: 40'X140', 5600 SQ FT

