REPORT OF GENERAL MANAGER	PPROVEN		
REPORT OF GENERAL MANAGER	MAY 1 6 2012	NO. <u>12-</u>	-162
DATE <u>May 16, 2012</u>	JARD OF RECREATION	C.D	15
BOARD OF RECREATION AND PARK			

SUBJECT: 111TH PLACE NEIGHBORHOOD PARK AKA 111TH PLACE POCKET PARK - INITIAL STUDY/NEGATIVE DECLARATION; ACCEPTANCE OF DONATION PARCEL; AND DEVELOPMENT OF PROJECT

R. Adams H. Fujita		K. Regan *M. Shull	amp	
V. Israel		N. Williams		1
				General Manager
Approved	,´		Disapproved	Withdrawn
	,			

RECOMMENDATIONS:

That the Board:

- 1. Review, consider, and adopt the Initial Study and Negative Declaration (IS/ND), for 111th Place Pocket Park located at 207 East 111th Place, Los Angeles, California 90061, on file in the Board Office, finding that on the basis of the whole record of proceedings in the project, including any comments received and incorporated into the IS/ND, that there is no substantial evidence that the project will have a significant effect on the environment, and that all potentially significant environmental effects of the project have been properly disclosed and evaluated in the IS/ND in compliance with the California Environmental Quality Act (CEQA) and the State and City CEQA Guidelines and reflects the independent judgment and analysis of RAP;
- 2. Direct staff to file a Notice of Determination for the adopted IS/ND with the Los Angeles City Clerk and the Los Angeles County Clerk within five (5) days of the Board of Recreation and Park Commissioners' (Board) approval;
- 3. Adopt a Resolution, substantially in the form on file in the Board Office, authorizing staff to request the assistance from the Department of General Services (GSD) and other entities, and per Charter Section 594(a) and (b), to accept a parcel donation from the Restore Neighborhoods LA, Inc. (RNLA) via Grant Deed to a 0.09 acre or 3,917 square foot parcel (Assessor's Parcel Number (APN) 6073-018-017), located at 207 East 111th Place, Los Angeles, California 90061, between Main Street to the west and San Pedro

PG. 2 NO. <u>12–16</u>2

Street to the east, in the Southeast Los Angeles Community Plan Area (Exhibit A - Aerial Map);

- 4. Upon the completion of the preliminary acquisition activities, and satisfactory findings of all due diligence work including Title review, and Phase I and any necessary environmental investigations, direct staff to proceed with escrow instructions and related documents to acquire the donation property;
- 5. Acknowledge the Los Angeles Housing Department's (LAHD), RNLA's, and the U.S. Department of Housing and Urban Development's (HUD) roles as facilitators on this donation and Los Angeles Neighborhood Initiative for funding and development;
- 6. Authorize the Board Secretary to execute the escrow instructions and accept the Grant Deed for the parcel identified by APN 6073-018-017, subject to the review and approval of the City Attorney as to form, which property shall be set apart and dedicated as park property in perpetuity;
- 7. Authorize the General Manager or his designee to review and approve the development and construction design plans for the development of the donation parcel located 207 East 111th Place Los Angeles, California 90061 upon the recommendation for approval from Recreation and Parks'(RAP), Planning, Construction and Maintenance (PC&M) Division, provided they are consistent with the general design elements as described in the summary of this Report and depicted in Exhibit "C" conditionally approved by this Board Report action and with all land use permits and entitlements necessary for the project;
- 8. Authorize the Department's Chief Accounting Employee to make technical corrections, as necessary, to establish the necessary accounts to acquire the project site, and to accept and/or authorize transfer of the necessary monies to fund the acquisition to the appropriate City Department accounts or escrow company account in order to expeditiously complete the acquisition of the property, located at 207 East 111th Place, Los Angeles, California 90061;
- 9. Authorize the Department's Chief Accounting Employee to transfer the necessary funds from the designated account for the development of the 111th Place Neighborhood Park (aka 111th Place Pocket Park); and,
- 10. Approve the allocation of necessary funds for the 111th Place Pocket Park Park Acquisition and Development project, as described in the Summary of this Report.

PG. 3 NO. <u>12-162</u>

SUMMARY:

50 Parks Initiative

RAP is proceeding with its coordinated long-term plan to meet the recreation needs of current and future residents of the City of Los Angeles (CITY), and at the same time meet the goals of the "The 50 Parks Initiative." The primary goal of the Initiative is to increase the number of parks and facilities across the CITY with a specific focus on densely populated neighborhoods and communities that lack sufficient open space and recreational services.

The development of 50 new public parks will provide innumerable physical, social, health, and environmental benefits for local communities. These new parks will help stabilize neighborhoods and property values by providing needed public infrastructure improvements, removing blight caused by abandoned buildings and empty lots, and beautifying underutilized public property.

The keys to the successful implementation of The 50 Parks Initiative are (1) the establishment of local partnerships, (2) the use of a community driven design process, and (3) the strict use of low maintenance design standards.

LAHD/RNLA Park Donations

The ongoing cooperation with LAHD, through RNLA using HUD Neighborhood Stabilization Program (NSP) funds, will enable RAP to acquire several properties that will be developed into parks. The parcel located at 207 East 111th Place, Los Angeles, California 90061, is the eighth project site that RAP will acquire from RNLA to develop into a park. There are a total of nine parcels that RNLA/LAHD plans to donate to RAP.

NSP was established to stabilize communities that have suffered from foreclosures and abandonment. NSP funds have been allocated to LAHD by HUD. In 2009, LAHD initiated the NSP with HUD grant funds to acquire and rehabilitate foreclosed or abandoned residential properties, or to develop new community parks and/or open spaces, in order to stabilize neighborhoods in the CITY. LAHD or its grant sub-recipient will continue to acquire dilapidated or foreclosed homes to stem the decline of home values.

RNLA is focusing its efforts in the neighborhoods identified with the highest foreclosures. These neighborhoods include Central, East and South Los Angeles and North and South San Fernando Valley. RAP will benefit from the NSP program through the RNLA property donations by developing new pocket parks and/or open space uses on selected properties acquired by LAHD or its grant sub-recipient, RNLA. These selected sites are located in the San

PG. 4 NO. <u>12-162</u>

Fernando Valley and in South Los Angeles. RNLA will donate designated sites to RAP for the purpose of developing pocket parks.

Donation Parcel

As part of the effort to increase parks in the CITY, RNLA will donate to RAP the property located at 207 East 111th Place, Los Angeles, California 90061. The donation parcel is identified by APN 6073-018-017 (Exhibit B). An independent appraisal of the 207 East 111th Place parcel was performed. As of April 30, 2010, the "AS IS" appraisal value was \$91,000. There will be no cost to RAP for the donation parcel itself; however, RAP will incur closing escrow costs.

The donation of this parcel will result in the conveyance of Real Property to the City of Los Angeles, under the control and jurisdiction of RAP, to be dedicated as park property in perpetuity. The subject parcel is in the south part of Los Angeles and will be acquired for the purpose of developing a pocket park for the community. The surrounding area is a blighted, low income area that lacks parks, and would tremendously benefit from the additional park space in the area. This acquisition will also help stabilize the area from the economic downturn and the foreclosure crisis. The property consists of an unoccupied single family residence, which will be demolished for the development of the park. Based on Los Angeles County Assessor Property Information, said parcel is approximately a 0.09 acre or 3,917 square feet parcel.

The dedication/addition of this parcel to RAP's park inventory will allow for an increase in recreational activities in the area. The goal is for RAP to acquire this prospective parcel and develop it into a pocket park as part of the City's 50 Parks Initiative. Council District (CD) 15 has expressed its strong support for this park dedication.

Development of Acquisition Parcel

RAP has prepared plans to develop the site into a pocket park. The existing single family residence will be demolished by RNLA, and in its place the following design elements are to be included in the development of this donation parcel/future park site which will be developed in two phases. Phase I of the development will be done by RAP staff and will include the following: basic greening, including irrigation and turf, plus benches. RAP will do the initial work to make the donated site available for use, as soon as possible, and at the same time removing the further potential of blight in the area. Phase II of the development will be done by Los Angeles Neighborhood Initiative (LANI) and will include: landscaping (including watersaving smart irrigation system, planting, fencing, gate, hardscape, walkways); site furnishings including drinking fountain; equipment for playing, with appropriate surface under equipment - decomposed granite or resilient surfacing. (See Exhibit C) All development costs (including RAP work) will be paid by LANI using Prop 84 Grant funds. RAP is requesting approval of this development project as part of this acquisition.

PG. 5 NO. <u>12–162</u>

Acquisition Cost and Funding

RAP will not incur a cost for the donation/acquisition of this parcel, but it will incur closing escrow costs as part of the proposed donation. RAP will use PC&M Division's Budgeted Accounts to pay for acquisition related costs and escrow closing costs. Escrow costs will be paid from Fund No. 302, Department No. 88, and Account No. 3040. The escrow costs are not available at this time, but it is estimated that the costs will not exceed \$6,000. RAP will not incur development costs, which will be paid to LANI through awarded grant funds from Proposition 84 Statewide Park Development and Community Revitalization Program funds.

Acceptance of Donation Parcel and Approval of Development

RAP has been working with LANI in obtaining funding to develop the 111th Place Pocket Park. The details of this arrangement are to be included in a donation Board Report that will be submitted at a later date.

On June 6, 2011, the Board approved Board Report No. 11-167 as it related to submittal of a Proposition 84 Statewide Park Program grant application to fund RAP's park and recreation projects indentified by RAP's PC&M Division and the resolutions accepting the designated projects. LANI was awarded grant funding to develop the 111th Place Neighborhood Park. All agreements between LANI and RAP will be executed at a later date. RAP staff is requesting that the Board authorize the acceptance of approximately 0.09 acre or 3,917 square feet parcel of land that will be dedicated as park property in perpetuity and to be developed into a future new park as intended by the Board's actions through Board Report No. 11-167. It has been estimated that the park development costs are approximately \$300,000 which incorporates the design elements/improvements presented as part of this Report for both Phase I and Phase II. RNLA will complete the demolition of the existing home at no cost to RAP. Phase I development work for the proposed park development will be performed by RAP. And Phase II will be done by LANI.

This acquisition is a rare opportunity to continue the progress in acquiring urban parkland in the southern portion of Los Angeles which LAHD, RNLA and RAP continue to work together on. The acquisition will add to the open space in the area and bring more recreational opportunities to the entire City through expanded availability of recreational activities and facilities. GSD will review title and other related documents as part of its due diligence as the agent for RAP and will ensure that City receives the property for the City and conveys jurisdiction to RAP. Upon acceptance, said property will be set apart and dedicated as park property in perpetuity.

In accordance with the requirements of the California Environmental Quality Act (CEQA), a Negative Declaration (ND) was prepared based on an Initial Study, which determined that all potentially significant environmental effects would be less than significant. The ND was

PG. 6 NO. <u>12–162</u>

circulated to all interested parties and responsible agencies, for a 20-day review and comment period from April 12 to May 2, 2012. No substantive comments were received on environmental issues. However, all comments have been incorporated into the final ND, copies of which have been provided to the Board for its review and consideration, and are on file in the Board Office.

Two community meetings were held for this project and the majority of those who attended supported the project. This project also has the support from CD 15. In addition, the Assistant General Manager of Operations Branch, and the Superintendent for the Pacific Region have been consulted and concur with staff's recommendations.

Park Development Costs and Funding

The development of the proposed donation site is estimated to cost LANI \$250,000 and an additional \$50,000 for work that RAP will perform so as to prepare the site quickly, all of which will be paid by LANI. As indicated above the development work will be done in two phases. Phase I will be done by RAP staff, estimated to cost \$50,000, and Phase II work will be done by LANI, estimated to cost \$250,000 for a total of \$300,000. On June 6, 2011, the Board approved Board Report No. 11-167 as it related to submittal of a Proposition 84 Statewide Park Program grant application to fund RAP's park and recreation projects indentified by RAP's PC&M Division and the resolutions accepting the designated projects. LANI was awarded grant funding to develop the 111th Place Neighborhood Park. The Board also approved the development of this park site by LANI and LANI has been awarded \$535,000 that will be used to develop the site into a pocket park.

Funding for the development of 207 East 111th Place, Los Angeles, California 90061, will come from a portion of the Proposition 84 grant fund that was awarded to LANI.

FISCAL IMPACT STATEMENT:

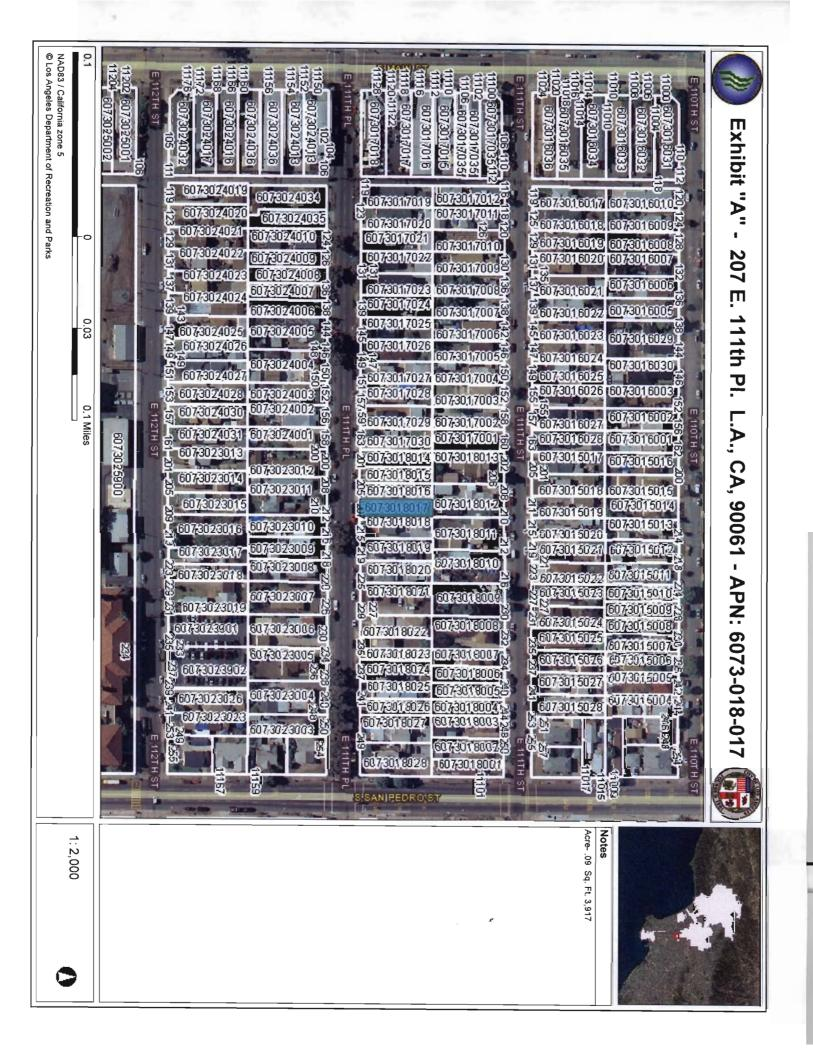
The costs identified below will impact the Department's General Fund which will be paid from PC&M's Budgeted Accounts. There is an approximate cost of up to \$6,000 in closing escrow costs. Escrow and related acquisition costs will be paid from Fund No. 302, Department No. 88, and Account No. 003040.

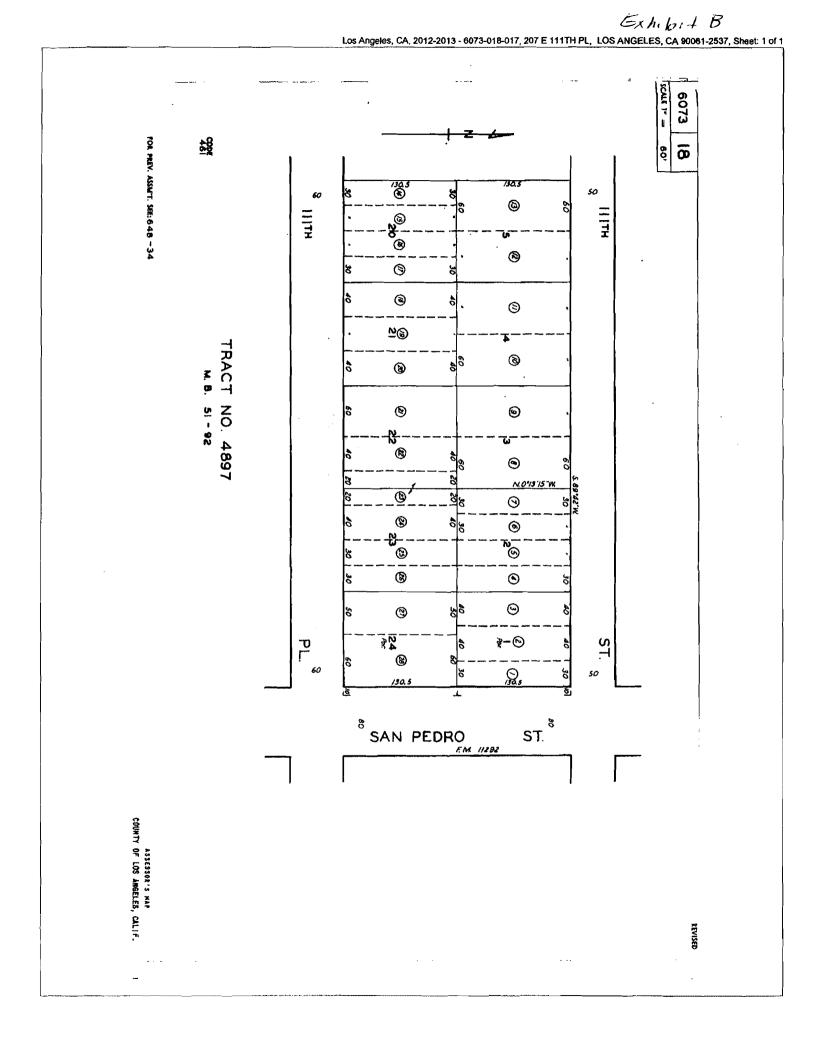
After the demolition of the home, it is estimated that \$300,000 will be needed for the development of the proposed park. Funding for the development of the park will come from the Proposition 84 grant funds that were awarded to LANI. These funds have been identified. Development work will be performed by RAP staff and LANI within the available budgets already allocated.

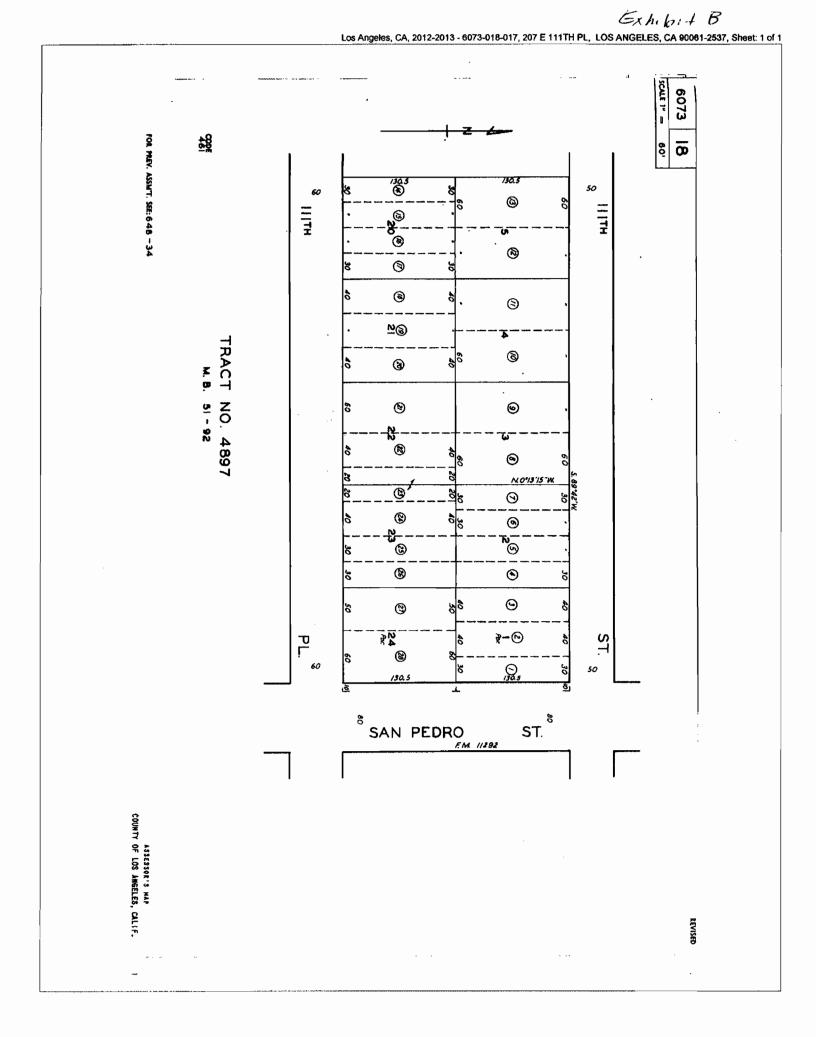
PG. 7 NO. <u>12-162</u>

Maintenance funds for the new parkland will be requested as part of the Department of Recreation and Park's annual City budget process. RAP is requesting \$14,050 per year to maintain this facility. These funds have not been identified. The estimated amount will cover cost for staffing, materials and supplies. This will provide at least two hours of maintenance per day, seven days a week, year round. If the funding is not granted, this facility will be included in the existing Metro Region routes resulting in reduction of core functions on existing routes.

This report was prepared by John Barraza, Management Analyst II, Real Estate and Asset Management Section, Planning, Construction and Maintenance Division.







Property Detail Report For Property Located At



207 E 111TH PL, LOS ANGELES, CA 90061-2537

Owner Informatio					
Owner Name:		NEIGHBORHOODS		4242 0000	
Mailing Address:		I ST #801, LOS ANG	Vesting Codes:	-4212 CUU6 //CO	
Phone Number:	(213) 270-	1/19	vesting Codes:	1100	
Location Informa			OT 20		
Legal Description:		0 4897 E 30 FT OF L		6072	04 9 04 7
County: Census Tract / Block:	LOS ANG 2411.10 / 1		APN: Alternate APN:	6073-	018-017
Township-Range-Sec			Subdivision:	4897	
Legal Book/Page:	51-92		Map Reference:		/ 704-D6
Legal Lot:	20		Tract #:	4897	
Legal Block:			School District:	LOS	ANGELES
Market Area:			Munic/Township:		
Neighbor Code:					
Owner Transfer I	nformation:				
Recording/Sale Date:	1		Deed Type:		
Sale Price:			1st Mtg Documer	nt #:	
Document #:					
Last Market Sale				-	
Recording/Sale Date:		/ 06/21/2010	1st Mtg Amount/		
Sale Price:	\$90,500		1st Mtg Int. Rate/		
Sale Type: Document #:	884878		1st Mtg Documer 2nd Mtg Amount/		
Deed Type:	GRANT DI	==0	2nd Mtg Int. Rate		
Transfer Document #			Price Per SqFt:	*1ype. / \$158.	22
New Construction:	•		Multi/Split Sale:	VIO .	
Title Company:	LAWYERS	TITLE	mana opin odio.		
Lender:					
Seller Name:	FEDERAL	NATL MTG ASSN F	NMA		
Prior Sale Inform	ation:				
Prior Rec/Sale Date:	1		Prior Lender:		
Prior Sale Price:			Prior 1st Mtg Am	/Type: /	
Prior Doc Number:			Prior 1st Mtg Rat	e/Type: /	
Prior Deed Type:					
Property Charact	eristics:				
Gross Area:	572	Parking Type:	ATTACHED GARAGE	Construction:	
Living Area:	572	• • • •	GARAGE	Heat Type:	HEATED
Living Area: Tot Adj Area:	514	Garage Area: Garage Capacity:		Exterior wall:	NEATED
Above Grade:		Parking Spaces:	1	Porch Type:	
Total Rooms:	4	Basement Area:	•	Patio Type:	
Bedrooms:	1	Finish Bsmnt Area	:	Pool:	
Bath(F/H):	1/	Basement Type:		Air Cond:	
Year Built / Eff:	1925 / 1925	Roof Type:		Style:	
Fireplace:	1	Foundation:		Quality:	FAIR
# of Stories:	1.00	Roof Material:		Condition:	AVERAGE
Other improvements:					
Site Information:					
					SINGLE
Zoning:	LAR2	Acres:	0.09	County Use:	FAMILY
g-					RESID
at Aron	2 047	Lat Midth /Danth	20 - 424	State Hear	(0100)
Lot Area: Land Use:	3,917 SFR	Lot Width/Depth: Res/Comm Units:	30 x 131 1 /	State Use: Water Type:	
		Restounin Units:	• •		TYPE
Site Influence:	CORNER			Sewer Type:	
Tax Information:					
Total Value:	\$91,181	Assessed Year:	2011	Property Tax:	\$1,421.87
Land Value:	\$68,411	Improved %:	25%	Tax Area:	461
Improvement Value:	\$22,770	Tax Year:	2011	Tax Exemption	:
Total Taxable Value:	\$91,181				

Latest Recording: 04/27/2012

