

BOARD REPORT			NO	23-026
DATEJa	anuary 19, 2023	3	C.D	2
BOARD OF	RECREATION	AND PARK COMMISSIONE	RS	
SUBJECT:	AND CONTI APPROVAL CATEGORIC ENVIRONME SECTION 1, ALTERATION CLASS 3(6) GARAGES, COURTS (IN DEVELOPMI GARDENING TRENCHING CLASS 25 [T TO PRESER CHAPTER 19	ARK – NEW PARK ACQUISITED. ROL) & DEVELOPMENT (FOR FINAL PLANS – CONTROL PLANS – CONTROL PROMETED. RAL EXEMPTION FROM THE ENTAL QUALITY ACT (CENTAL QUALITY ACT (CENTAL QUALITY ACT) CLASS 1(3) [OPERATION, NOF EXISTING HIGHWAYS] [ACCESSORY (APPURTED CARPORTS, PATIOS, SWINCLUDING TENNIS COURTED FOR SHAPPING, OR LAST AND BACKFILLING WHERED BACKFILLING BACKFIL	PRJ21354) (PRJ216 COMMITMENT OF E PROVISIONS OF EQA) PURSUANT REPAIR, MAINTEN, S AND STREETS, SI ENANT) STRUCTUI //IMMING POOLS, TS ACCESSORY T RETAINING WALL], (NDSCAPING], CLA E THE SURFACE IS P OF INTERESTS IN CEQA GUIDELINES	679) PROJECT - PARK FEES - THE CALIFORNIA TO ARTICLE III, ANCE OR MINOR DEWALKS ETC.], RES INCLUDING FENCES, GAME TO RESIDENTIAL CLASS 4(3) [NEW SS 4(12) [MINOR RESTORED] AND I LAND IN ORDER S AS WELL AS TO
B. Aguirre _ H. Fujita _ B. Jackson _	fur.c.s	udnick anto Domingo (illiams	General Ma	anager
Approved _	X	Disapproved	Witl	ndrawn
If Approved:	Board Presider	nt Aglai Patanuas Board Sec	retary skin bo	Sardin

RECOMMENDATIONS

- 1. Approve the final plans and specifications, substantially in the form on file in the Board of Recreation and Park Commissioners (Board) Office and as attached to this Report, for the proposed Keswick Park New Park Acquisition & Development (PRJ21354) (PRJ21679) Project (Project);
- 2. Approve the scope of work and the total budget of the Project, as described in the Summary of this Report;

PG. 2 NO. <u>23-026</u>

FUNDING SOURCE	FUND/DEPT./ACCT. NO.	WORK ORDER NO.
Park Fees	302/89/89716H	QT073302

- 4. Approve the Project to be bid and constructed through the Department of Recreation and Parks (RAP) list of pre-qualified on-call contractors;
- 5. Approve the authorization of change orders as authorized under Board Report No. 06-136, for the construction contracts for this Project in the budget contingency amounts for such contracts as stated in this Report;
- 6. Authorize the Department of Recreation and Parks (RAP) to initiate the process for the acceptance and transfer of jurisdiction and control from Department of General Services to (GSD) of parcel project known as the "Keswick Park" with an approximate address of 12136 West Keswick St., N. Hollywood, California 91605 between Vantage Ave and Laurel Canyon Blvd. and the following County of Los Angeles Parcel Number (APN): 2307-012-901 (Property), which is located in the Sun Valley La Tuna Canyon Community Plan area and which is divided into four (4) pieces of portion of lot 26 by a future street designation, such property being approximately 5,471 square feet (sf) and .13 acres in size:
- 7. Authorize RAP staff to coordinate preliminary acquisition activities with the Department of General Services (GSD) and any other City Department(s) as may be necessary for the eventual transfer of jurisdiction of the Property to RAP, including obtaining/completing all necessary environmental due diligence, completion of street vacation, clearances, appraisals and funding approvals for the possible acquisition/transfer of said Property by GSD to RAP;
- 8. Upon the completion of the preliminary acquisition activities, direct RAP staff to return to the Board of Recreation and Park Commissioners (Board) with the appropriate and Notice Transfer of Jurisdiction and Control documents and/or City Council Ordinance subject to City Council approval and GSD approval and/or any other related documents for the Board's final approval to accept the transfer of the Property from GSD, subject to the following conditions:
 - A. Funding for any acquisition related costs, including closing and transfer cost and maintenance/operation costs, is to be identified for the acceptance of the Property by RAP;
 - B. Completion of all appropriate California Environmental Quality Act (CEQA) analysis and documentation;

PG. 3 NO. <u>23-026</u>

- C. Completion of all environmental assessments, including Phase I and Phase II and any other environmental clearances if needed;
- D. Preparation and approval of any necessary due diligence documentation;
- E. Finalization of all material terms for the transfer of the Property, including all required approvals to transfer the Property to include City Council approval of Transfer of Jurisdiction and control;
- F. Completion of Street Vacation by GSD and/or Public Works/Bureau of Engineering and/or Project Management;
- 9. Determine that the proposed Project is categorically exempt from the provisions of the California Environmental Quality Act (CEQA) pursuant to Article III, Section 1, Class 1(3) [Operation, repair, maintenance or minor alteration of existing highways and streets, sidewalks, etc.], Class 3(6) [Accessory (appurtenant) structures including garages, carports, patios, swimming pools, fences, game courts (including tennis courts accessory to residential developments), play areas and retaining wall], Class 4(3) [New gardening, tree planting, or landscaping], Class 4(12) [Minor trenching and backfilling where the surface is restored] and Class 25 [Transfers of ownership of interest in land in order to preserve open space] of City CEQA Guidelines as well as to Chapter 19, Sections 15301(c), 15303, 15304(b), 15304(f) and 15325 of California CEQA Guidelines and direct staff to file a Notice of Exemption (NOE) with the Los Angeles County Clerk;
- Authorize RAP's Chief Accounting Employee to prepare a check to the Los Angeles County Clerk in the amount of \$75.00 for the purpose of filing a Notice of Exemption (NOE); and
- 11. Authorize RAP staff to make technical corrections as necessary to carry out the intent of this Report.

SUMMARY

Acquisition/Transfer of Jurisdiction and Control

RAP Planning and Construction staff has been working with developers, the Council District Office 2 and the community in order to design and build a park in a park poor area of North Hollywood using existing City Surplus land that can be used to address the need for parks in the area and contribute to the City's community plan. In order to build a park on the Property, the required City permits need to be obtained, the street vacation will need to be completed and the property will need to be transferred to RAP. The property is currently under the control and jurisdiction of GSD.

PG. 4 NO. <u>23-026</u>

The transfer of this Property to RAP will enable the City to build a park at a reduced cost by saving on the acquisition of land. The Property has remained empty, become blighted and is a nuisance problem for the community. A transfer of jurisdiction and control of the Property to RAP will serve the community better by allowing RAP to transform and develop the Property into a community park the public can use.

RAP Real Estate Staff and GSD will recommend that the City Council consider the transfer of jurisdiction and control of said Property from GSD to RAP for park purposes in perpetuity. Upon approval of the transfer by City Council, RAP staff will return to the Board to finalize the acceptance of the Property and execute the Notice of Transfer of Jurisdiction and Control, subject to the completion of preliminary acquisition activities as noted in the recommendations of this Report.

Park Development

The Property is currently vacant and unimproved. Once the Property is transferred to RAP, the proposed park improvements as set forth in this Report will provide playgrounds, a multi-sport hill, outdoor fitness equipment, shaded bench seating, a picnic turf, a pergola shade canopy and climbing walls for the surrounding community. Approximately 5,964 City residents live within a one-half mile walking distance of the future park. Due to the facility's size, features, programs and services it provides, the Project meets the standard for a Neighborhood Park, as defined in the City's Public Recreation Plan.

PROJECT SCOPE

The scope of work of the Project includes the installation of the following:

- New irrigation system and equipment (pipe, valves, heads, controllers, etc.)
- New native plants to create an area with California friendly tree shrubs and ground cover materials
- New play equipment and fitness equipment
- New benches and trash can
- New landscape and fence
- Sidewalk improvements
- Building permit related work

PROJECT FUNDING

Upon approval of this Report, Five Hundred Thousand Dollars (\$500,000.00) in Park Fees can be committed to the proposed Project.

The proposed Project was awarded One Million Dollars (\$1,000,000.00) in Community Development Block Grant funds (CDBG) funds from the 2019-2020 Program Year 45 (C.F. 20-0122).

PG. 5 NO. <u>23-026</u>

The total amount of funding available for the Project is One Million, Five Hundred Thousand Dollars (\$1,500,000.00), which is the total budget for the Project inclusive of the budget contingency amount set forth below.

See below the anticipated pre-qualified on-call contract(s) and budget contingency amount(s) that will be used for the Project:

On-Call Contract	Contingency Amount	
Park Facility Construction	\$375,000.00	

The Park Fees were collected within two (2) miles of Keswick Park, which is the standard distance for the commitment of Park Fees for neighborhood recreational facilities pursuant to Los Angeles Municipal Code Section 12.33 E.3

FUNDING SOURCE MATRIX

Source	Fund/Dept/Acct	Amount	Percentage
Park Fees	302/89/89716H	\$500,000.00	33%
Community Development Block Grant (CDGB) (PY 45)	424/43/43S710	\$1,000,000.00	67%
Total		\$1,500,000.00	100%

PROJECT CONSTRUCTION

RAP Staff has determined and identified sufficient funding for the Project. The construction is anticipated to begin in the Summer of 2023, subject to the final approval of City Council and the Board of the transfer of the Property to RAP.

TREES AND SHADE

The proposed Project includes the installation of two (2) shade structures and ten (10) trees. The tree species include five (5) Parkinsonia Aculeata and five (5) Afrocarpus Gracilior.

ENVIRONMENTAL IMPACT

Phase I Environmental Site Assessments (ESAs) were performed for the Property (Assessor Parcel Number (APN) 2307-012-901) in 2016 and 2022. Each Phase I ESA was completed in accordance with the American Society for Testing and Materials (ASTM) Standard Practice for ESA: Phase I ESA (Standard Designation E 1527-13 and the most recent report also adhered to Standard Designation E 1527-21), the United States Environmental Protection Agency (US EPA)

PG. 6 NO. <u>23-026</u>

40 CFR Part 312 Standards and Practices for All Appropriate Inquiries (AAI). Both Phase I ESA Reports (completed September 2016 and November 29, 2022) are on file in RAP's Environmental Management Group.

Both Phase I ESAs identified the property currently and historically as vacant and undeveloped land. No records were found during either Phase I assessments pertaining to hazardous materials or storage tanks. In the 2022 Phase I ESA report, the assessor noted there was no hazardous materials, illicit dumping, construction debris, or non-hazardous debris observed onsite.

Each report mentions the property's location within the greater region's National Priorities List (NPL) San Fernando Valley Area 1 (North Hollywood Wellfield Area). This area within the San Fernando Valley has been documented as being impacted by volatile organic compounds (VOCs), which include trichloroethylene (TCE) and tetrachloroethylene (PCE) in groundwater. The United States Environmental Protection Agency (USEPA) and the Los Angeles Department of Water and Power (LADWP) are the lead agencies responsible for investigations and remedial activities. Remedial solutions adopted thus far have included an extraction and treatment system which consists of extraction wells, an air-stripping treatment system, and activated carbon filters to remove VOCs from the subsurface. The treatment system commenced operation since being proposed in 1984 and remains active today. Based on the current regulatory oversight of ongoing remedial efforts, the identification of responsible parties, and the presumed depth to groundwater (greater than 250 feet below ground surface), this NPL investigation will continue and is not expected to represent a significant environmental concern for the property.

The 2016 and 2022 Phase I ESA reports did not find any Recognized Environmental Conditions (REC), Historical Recognized Conditions (HRECs), Controlled Recognized Environmental Conditions (C-RECs), or *de minimis* condition in connection to the property.

The proposed Project consists of:

- Minor alteration of existing sidewalks;
- Installation of accessory structures such as playgrounds and fences;
- Landscaping and planting of new trees;
- Trenching and backfilling where the surface is restored fences; and
- Transfer of ownership of interests in land to preserve open space.

According to the parcel profile report retrieved December 15, 2022 this project is not within a coastal, historic, liquefaction, methane, hazardous waste, or bordering zone so there is no reasonable possibility that the project will have a significant effect due to unusual circumstances. No other known projects would involve cumulatively significant impacts, and no future projects would result from the proposed project. As of December 15, 2022, the State Department of Toxic Substances Control (DTSC) (Envirostor at www.envirostor.dtsc.ca.gov) and the State Water Resources Control Board (SWCB) (Geotracker at https://geotracker.waterboards.ca.gov/) have not listed the Project site or any contaminated sites near the Project area (within 500 feet).

PG. 7 NO. <u>23-026</u>

According to the Caltrans Scenic Highway Map, there is no scenic highway located within the vicinity of the project or within the project site. Furthermore, the project is not located in proximity of a known historical resources and will not cause a substantial adverse change in the significance of a historical resource.

Based on this information, RAP staff recommends that the Board determines that it is exempt from the provisions of the California Environmental Quality Act (CEQA) pursuant to Article III, Section 1, Class 1(3), Class 3(6), Class 4(3), Class 4(12) and Class 25 as well as to Chapter 19, Sections 15301(c), 15303, 15304(b), 15304(f) and 15325 of California CEQA Guidelines. Staff will file a Notice of Exemption with the Los Angeles County Clerk upon Board's approval.

FISCAL IMPACT

The approval of commitment of Park Fees will have no fiscal impact on RAP's General Fund. The estimated costs for the design, development, and construction of the proposed park improvements are anticipated to be funded by Park Fees or funding sources other than RAP's General Fund. The maintenance of the proposed park improvements can be performed by current staff with minimal impact to existing maintenance service at this facility

STRATEGIC PLAN INITIATIVES AND GOALS

Approval of this Board Report advances RAP's Strategic Plan by supporting:

Goal No. 3: Create & Maintain World Class Parks and Facilities **Outcome No. 1:** Newly developed park projects and the redesign of signature City parks

Result: The development of a brand new pocket park will benefit the lives of community residents and provide park access to residents within a one half mile walking distance.

This report was prepared by Robert Eastland, Management Assistant, Planning, Maintenance and Construction Branch.

ATTACHMENTS

1) Final Project Plans

California



ENVIRONMENTAL SITE ASSESSMENT - PHASE I

Proposed Keswick Street Park APNs 2307-013-010 & 2307-012-901 12136 West Keswick Street North Hollywood, CA 91605

FOR

CITY OF LOS ANGELES PLANNING, CONSTRUCTION, AND MAINTENANCE BRANCH

221 North Figueroa Street, Suite 400 Los Angeles, CA 90012 Attention: Lisa Walldez

CE Job No. EV0816-3452

September 2016

TABLE OF CONTENTS

Page

TEXT

1.0 EXECUTIVE SUMMARY	iv
2.0 INTRODUCTION	1
3.0 SITE DESCRIPTION	
3.1 LOCATION AND LEGAL DESCRIPTION	
3.2 SITE RECONNAISSANCE	
3.2.1 Description of Property	5
3.2.2 Adjacent Properties	
3.2.3 Topography and Drainage	6
3.2.4 Past Uses of the Property	
3.2.5 Use of Hazardous Substances	6
3.2.6 Storage Tanks	
3.2.7 Containers of Hazardous or Unidentified Substances	7
3.2.8 Solid Waste Disposal	7
3.2.9 Poly-Chlorinated Biphenyl's (PCBs)	7
3.2.10 Heating/Cooling Equipment	
3.2.11 Asbestos Containing Building Materials (ACM)	7
3.2.12 Wastewater Disposal Systems	8
3.2.13 Radon	8
3.2.14 Lead	8
3.2.15 Wells	8
3.2.16 Odor	
3.2.17 Stressed Vegetation	8
3.2.18 Staining or Residue	9
3.2.19 Pits, Ponds, or Lagoons	9
3.2.20 Potable Water Supply	9
3.2.21 Sewage Disposal System	9
3.2.22 Other Conditions of Concern	9
3.3 SITE DRIVE-BY	9
4.0 PREVIOUS WORK	
5.0 GEOLOGY AND HYDROGEOLOGY	10
6.0 SITE UTILIZATION HISTORY	11
6.1 HISTORICAL CITY DIRECTORIES	11
6.2 BUILDING AND GRADING PERMIT RESEARCH	
6.3 UNDERGROUND STORAGE TANK PERMIT RESEARCH	12
6.4 STATE REGULATORY AGENCY FILE REVIEW	
6.5 LACHD AND SCAQMD FILE REVIEW	
6.6 HISTORICAL AERIAL PHOTOGRAPH RESEARCH	
6.7 HISTORICAL FIRE INSURANCE MAPS	14

6.8 HISTORICAL TOPOGRAPHIC MAP RESEARCH	
7.0 NEARBY CONTAMINATED SITES	15
7.1 LANDFILLS	15
7.2 OIL FIELD MAPS/METHANE HAZARD ZONES	15
7.3 STANDARD ENVIRONMENTAL RECORD SOURCES	
7.4 POTENTIAL VAPOR ENCROACHMENT CONDITION (p-VEC)	17
8.0 GENERAL FINDINGS	
9.0 CONCLUSIONS AND RECOMMENDATIONS	21
10.0 NOTICE	24
11.0 REFERENCES AND QUALIFICATIONS	25
TABLES	
I. Historical City Directories	11
II. Historical Aerial Photographs	13
III. Historical Topographic Maps	
IV. Standard Environmental Record Sources	16

ILLUSTRATIONS

Site Photographs – Plates 1-3 Figure 1 - Vicinity Map Figure 2 - Plot Plan

APPENDICES

- I. Environmental Field Reconnaissance Checklist, Field Interview and User Questionnaires
- II. EDR City Directory, Aerial Photographs, Sanborn Maps, and Topographic Maps
- III. Building Permits
- IV. Agency Inquiry and Response Letters
- V. EDR Radius Map with GeoCheck
- VI. Environmental Lien Report

1.0 EXECUTIVE SUMMARY

An Environmental Site Assessment - Phase I was prepared for the subject property located at 12136 W. Keswick Street, North Hollywood, California, 91605. The scope of work for the Phase I meets ASTM E 1527-13 Standard Practice for Environmental Site Assessments. The purpose of the Phase I report is to provide information regarding the potential for hazardous material impacts to the soil and groundwater beneath the subject property. Such threats or material threats are identified in this report as Recognized Environmental Conditions (RECs) and Controlled Recognized Environmental Conditions (CRECs) was also evaluated. The extent of this evaluation in conjunction with owner/client-supplied data is intended to satisfy the requirements of all appropriate inquiry into the previous ownership and uses of the property. The scope of the work included a site reconnaissance, research of land use records and other sources for preliminary indications of hazardous material use, storage, or disposal at the property and/or on contiguous parcels. It is proposed to acquire and redevelop the portion of the site between Keswick Street and Laurel Canyon Boulevard with a park.

The subject property consists of two irregular shaped parcels of land that encompass approximately 60,768 square feet. The property is currently developed with two abandoned two-story residential structures and concrete block walls that divide the portion of the property south of Keswick Street into five sections. Both residential structures were constructed in 2007. The structures were not accessed at the time of the site reconnaissance. The easternmost residential structure appeared to be occupied by squatters. The remainder of the property is unpaved and littered with garbage and discarded construction materials. Two abandoned vehicles are located directly east of the residential structures. Access to the property is via Keswick Street to the north, Laurel Canyon Boulevard to the east, and Lull Street to the south.

Historical site utilization research indicates that the subject property was undeveloped from 1894 until at least 1952. Historical aerial photograph research indicates that the subject property was undeveloped from at least 1928 through 1947. Two structures were developed onsite by 1952 and were removed by 2005. Building permit records indicate a single-story residential structure and automotive garage were constructed in 1957. The single family dwelling and attached garage were demolished in 2006. The subject property was regraded in 2006 and the two current single family dwellings were constructed in 2007. The current configuration of the subject property appeared in aerial photos by 2009. Historical city directories indicate that the subject property was occupied by Robert G. Kippleberg from 1985 through 2001.

The subject property is located in the central portion of the Upper Los Angeles River Area, within the eastern portion of the San Fernando Groundwater Basin. This portion of the San Fernando Groundwater Basin, also known as the North Hollywood National Priority List Site, is an area that overlies a contaminated groundwater aquifer covering approximately 7 square miles beneath the North Hollywood neighborhood and the City of Burbank. In 1980, concentrations of chlorinated volatile organic compounds (VOCs), including trichloroethylene (TCE) and tetrachloroethylene (PCE), were found to be above Federal Maximum Contaminant Levels (MCLs) and State Action Levels in many municipal production wells in the area. Those solvents were widely used in a number of industries including aerospace and defense manufacturing, machinery degreasing, dry cleaning, and metal plating. As of 2015, the existing North Hollywood groundwater pump and treat system has extracted and treated approximately 11 billion gallons of VOC-contaminated groundwater. Groundwater is estimated to be 270 feet beneath the subject property. Therefore, future vapor intrusion from contaminated groundwater is not a concern at the subject site.

1.0 EXECUTIVE SUMMARY – Continued

The subject property is not identified on the standard environmental government sources researched in this report. Nine (9) environmental sites, listed on the UST, SWEEPS UST, CA FID UST, HIST UST, LUST, FINDS, END, ECHO, HIST CORTESE, RCRA-LQG, RCRA NonGen, NLR, EDR Hist Auto, and EDR Hist Cleaner databases, are located within a one-quarter mile radius of the subject property. The nearest listed environmental concern site is located approximately 145 feet to the south-southwest at 12147 Saticoy Street. This offsite property is listed on the SWEEPS UST and CA FID UST databases for an inactive UST. Permits on file with the City of Los Angeles Department of Building and Safety indicate this offsite property has historically been residential. No reports of a release from a UST were found for this nearby property. CE has contacted the City of Los Angeles Fire Department Underground Storage Tank and Hazardous Materials Divisions to obtain information for this offsite facility. The LAFD has not yet responded to our request for records. The agency response letter will be forwarded once received should a file exist for the property.

The nearest listed contaminated site to the subject property is Unocal #4245, located at 7955 Laurel Canyon Boulevard, approximately 2,000 feet to the north-northeast. This offsite property is listed on the GeoTracker online database as a LUST cleanup site for a gasoline release to soil discovered on March 12, 1996. The site was issued case closure on September 20, 1996. It is considered unlikely that the subject property was impacted by the release at this offsite facility.

One data failure was encountered during the preparation of this report. The LAFD has not responded to our request for records. This data failure does not alter the conclusions or recommendations made in this report. An Environmental Lien Report prepared by NETR dated August 22, 2016 for the property addressed as 12136 W. Keswick Street, North Hollywood, California was obtained and reviewed by CE. No environmental liens were identified in connection with the subject property.

California Environmental has prepared an Environmental Site Assessment - Phase I in conformance with the scope and limitations of ASTM 1527-13 for the property located at 12136 W. Keswick Street, North Hollywood, California, 91605. No Recognized Environmental Conditions (RECs), Historical Recognized Environmental Conditions (C-RECs) were identified in connection with the subject property.

2.0 INTRODUCTION

The following report presents the findings of the Environmental Site Assessment - Phase I prepared for the subject property located at 12136 W. Keswick Street, North Hollywood, California, 91605. The scope of the Phase I study meets ASTM E 1527-13 *Standard Practice for Environmental Site Assessments* and included research of available land use records and other sources for preliminary indications of hazardous material use, storage or disposal at the property. The findings of this study are intended to provide information to the client regarding potential hazardous material impacts to the soil and groundwater beneath the site.

The scope of the investigation was conducted in general accordance with ASTM Standard Practice for Environmental Site Assessments – Phase I, Environmental Site Assessment Process ASTM E 1527-13. The steps outlined in this process are intended to permit a user (client) to satisfy one of the requirements to qualify for the innocent landowner, contiguous property owner, or bona fide purchaser limitations on CERCLA liability. Specifically, this report along with certain obligations of the client, constitutes All Appropriate Inquiry (AAI) into the previous ownership and uses of the property consistent with the standard of care as practiced in this area by environmental professionals. A main component of the assessment is to identify recognized environmental conditions, controlled recognized environmental conditions, and historical recognized environmental conditions, as they may affect the subject property. As defined by ASTM E 1527-13, a recognized environmental condition (REC) means "the presence or likely presence of any hazardous substances or petroleum products on a property under conditions that indicate an existing release, past release, or a material threat of a release of any hazardous substances or petroleum products into structures on the property or into the ground, groundwater, or surface water of the property." A controlled recognized environmental condition (C-REC) is defined as "a recognized environmental condition resulting from a past release of hazardous substances or petroleum products that has been addressed to the satisfaction of the applicable regulatory authority (for example, as evidenced by the issuance of a no further action letter or equivalent, or meeting risk-based criteria established by regulatory authority), with hazardous substances or petroleum products allowed to remain in place subject to the implementation of required controls (for example, property use restrictions, activity and use limitations, institutional controls, or engineering controls)." An historical recognized environmental condition (HREC) is defined as "a past release of any hazardous substances

or petroleum products that has occurred in connection with the property and has been addressed to the satisfaction of the applicable regulatory authority or meeting unrestricted use criteria established by a regulatory authority, without subjecting the property to any required controls (for example, property use restrictions, activity and use limitations, institutional controls, or engineering controls)."

An important component of complying with the ASTM E 1527-13 Standard is information to be obtained or in the possession of the client and/or seller of the property. Such information includes obtaining and review of a recent title report, any specialized information regarding the site or surrounding area which may give rise to identification of a recognized environmental condition, and/or reasons given by the seller should the purchase price be significantly lower than what would be reasonably expected for a property of similar size and value. Often a real estate appraiser is commissioned to evaluate the purchase or sale price of a property. Such an appraisal is outside the scope of this Phase I Assessment report.

The independent conclusions represent California Environmental's (CE) professional judgment based on the conditions that existed and the information and data available during the course of study. Factual information regarding operations, conditions, and test data provided by the client, the owner or their representatives have been assumed to be correct and complete. This report includes **GENERAL FINDINGS** and **CONCLUSIONS AND RECOMMENDATIONS**, which together with the remainder of this report are subject to the **NOTICE** at the end of the report. **This report was prepared for the sole use and reliance by the client as identified on the title page of this report. Use of this report by other entities is expressly forbidden unless the client and CE grant permission.**

The scope of work included:

- A walkover of the site.
- Review of building and grading permits on file with the City of Los Angeles Department of Building and Safety.
- A records review request for underground storage tank files and industrial waste records maintained by the City of Los Angeles Fire Department Underground Storage Tank and Hazardous Materials Divisions.

- Review of historical USGS topographic maps and historical aerial photographs maintained by EDR Company.
- Research of historical Sanborn Fire Insurance Maps maintained by EDR Company.
- Contact with the California Environmental Protection Agency, Department of Toxic Substances Control to review their files.
- Contact with the California Environmental Protection Agency, Regional Water Quality Control Board to review their files.
- Contact with the Los Angeles County Health Department to review their files.
- Contact with the South Coast Air Quality Management District to review their files.
- Review of the DOMS Online Mapping Program, Oil Field Maps, and oil well records maintained by the State of California Division of Oil, Gas, and Geothermal Resources.
- Review of the City of Los Angeles City Wide Methane Ordinance Map (A-20960).
- Review of Los Angeles County Landfill Maps.
- Review of the following lists and maps of suspect or known contaminated sites; a complete listing of these sources is contained within **APPENDIX V**.
 - California Regional Water Quality Control Board, (RWQCB) Computer Case Listing of Reported Underground Tank Leaks, covering Los Angeles County.
 - California Department of Health Services Hazardous Waste and Substance Sites Cortese List and Contaminated Wells List, which includes the Bond Expenditure Plan (BEP) sites.
 - California Environmental Protection Agency, Facility and Manifest Data, HAZNET.
 - Historical California Environmental Protection Agency, Department of Toxic Substances Control - CalSites List.
 - California Department of Health Services, *Hazardous Waste Information System* (HWIS) and Tanner Report.
 - California Integrated Waste Management Board, Solid Waste Information System (SWIS) List.

- State Water Resources Control Board, Toxic Pits Clean-up Act (Toxic Pits).
- State Water Resources Control Board, *Hazardous Substance Storage Container Database* (UST, LUST, SLIC, and WDS).
- U.S. Environmental Protection Agency *National Priorities List* (NPL).
- U.S. Environmental Protection Agency Comprehensive Environmental Response, Compensation, and Liability Information System (CERCLIS).
- U.S. Environmental Protection Agency, *Toxic Release Inventory System* (TRIS).
- U.S. Environmental Protection Agency, *Resource Conservation and Recovery Information*, *System Treatment, Storage and Disposal Facilities*, (RCRA-TSDF).
- U.S. Environmental Protection Agency, *Resource Conservation and Recovery Information System, Large Quantity Generators*, (RCRA-LQG).
- U.S. Environmental Protection Agency, Resource *Conservation and Recovery Information System, Small Quantity Generators*, (RCRA-SQG).
- U.S. Environmental Protection Agency Superfund Amendment and Reauthorization Act, Title III, (SARA Title III).
- U.S. Environmental Protection Agency, *Emergency Response Notification System* (ERNS).
- U.S. Environmental Protection Agency, Facility Index System (FINDS).
- U.S. Environmental Protection Agency, Civil Enforcement Docket (DOCKET).
- A review of government records databases of suspect or known contaminated sites and historical city
 directories research was performed by EDR Company. The results of the search are summarized in
 this report. The EDR reports are enclosed in APPENDICES II and V.
- Review of an Environmental Lien Report prepared by NETR.
- Preparation of this report.

3.0 SITE DESCRIPTION

3.1 LOCATION AND LEGAL DESCRIPTION

The subject property is located on the south side of Keswick Street between Laurel Canyon Boulevard and St. Clair Avenue, in the North Hollywood neighborhood, in the City of Los Angeles, California, see **FIGURE 1 - VICINITY MAP**. The current street address for the property is 12136 Keswick Street. According to the Los Angeles County Tax Assessor's office, the Assessor's Parcel Numbers (APNs) for the subject property are 2307-013-010 and 2307-012-901.

An Environmental Lien Report prepared by NETR dated August 22, 2016 for the property addressed as 12136 W. Keswick Street, North Hollywood, California was reviewed by CE. No environmental liens were identified in the report.

3.2 SITE RECONNAISSANCE

The site conditions were observed during a reconnaissance conducted by Gregory Buensuceso of California Environmental on August 31, 2016. California Environmental completed a Field Reconnaissance Checklist during the site reconnaissance. An Environmental Owner was completed by Oscar Ensafi and a User Questionnaire was completed by Lisa Walldez of the City of Los Angeles; both answered in good faith and to the extent of their knowledge. The Environmental Field Reconnaissance Checklist and Environmental Owner/User Questionnaires are included in **APPENDIX I**. The features described below are shown on the enclosed **FIGURE 2 - PLOT PLAN**. Photographs of the subject property are attached in the **ILLUSTRATIONS** section of this report.

3.2.1 Description of Property/Proposed Project

The subject property consists of two irregular shaped parcels of land that encompass approximately 60,768 square feet. The property is currently developed with two abandoned two-story residential structures and concrete block walls that divide the portion of the property south of Keswick Street into

five sections. Both residential structures were constructed in 2007. The structures were not accessed at the time of the site reconnaissance. The easternmost residential structure appeared to be occupied by squatters. The remainder of the property is unpaved and littered with garbage and discarded construction materials. Two onsite abandoned vehicles are located directly east of the residential structures. Access to the property is via Keswick Street to the north, Laurel Canyon Boulevard to the east, and Lull Street to the south. It is proposed to redevelop the portion of site between Keswick Street and Laurel Canyon Boulevard with a park.

3.2.2 Adjacent Properties

The subject property is bound to the north by Keswick Street with residential properties beyond, to the east by apartment structures with Laurel Canyon Boulevard beyond, to the south by residential properties with Saticoy Street beyond, and to the west by residential properties with St. Clair Avenue beyond.

3.2.3 Topography and Drainage

The subject property has a gentle slope towards the south. The topographic elevation of the subject property is approximately 784 feet above mean sea level. Drainage from the site is by sheetflow towards the adjacent streets. No evidence of surface drains, catch basins, sumps or standing water was observed on the subject property at the time of the site reconnaissance.

3.2.4 Past Uses of the Property

No evidence of the past use, treatment, storage, disposal or generation of hazardous substances was observed on the subject property at the time of the site reconnaissance.

3.2.5 Use of Hazardous Substances

No evidence of significant hazardous substance use was observed on the subject property at the time of the site reconnaissance.

3.2.6 Storage Tanks

No evidence of existing aboveground or underground storage tanks, clarifiers, sumps, or grease interceptors was observed on the subject property at the time of the site reconnaissance.

3.2.7 Containers of Hazardous or Unidentified Substances

Two empty one-gallon containers of liquid bond breaker, a petroleum product, were observed in the driveway of the easternmost residential structure. No evidence of other containers of hazardous or unidentified substances were noted on the subject property at the time of the site reconnaissance.

3.2.8 Solid Waste Disposal

No evidence of onsite disposal or landfill of solid waste material was observed on the subject property at the time of the site reconnaissance. The subject property is littered with garbage and discarded construction materials.

3.2.9 Poly-Chlorinated Biphenyl's (PCBs)

No evidence of PCB containing transformers or equipment was observed on the subject property at the time of the site reconnaissance.

3.2.10 Heating/Cooling Equipment

Heating and cooling equipment was observed at the time of the site reconnaissance. Gas and electricity are the fuel sources for the heating and cooling equipment.

3.2.11 Asbestos Containing Building Materials (ACM)

Sampling of suspect asbestos containing material (ACM) was not included in the scope of work for this study. Due to the date of construction of the subject buildings in 2007 it is considered unlikely that the building materials contain asbestos.

3.2.12 Wastewater Disposal Systems

No evidence of wastewater treatment or disposal systems was observed on the subject property at the time of the site reconnaissance.

3.2.13 Radon

Radon hazard assessment was not included in the scope of this study. However, the EDR research report indicates the levels of radon at fifty-five (55) sites located within the 91605 zip code in Los Angeles County were below four picoCurie per Liter (pCi/L), the Federal Action level.

3.2.14 Lead

Sampling of suspect lead in paint was not included in the scope of work for this project. Lead content in paint was significantly reduced in 1977. Due to the date of construction of the subject buildings in 2007 it is unlikely that lead based paint was utilized onsite. The paint coating of the structures were in good condition at the time of the site reconnaissance.

3.2.15 Wells

No evidence of dry wells, irrigation wells, injection wells, abandoned wells, monitoring wells or other wells was observed on the subject property at the time of the site reconnaissance.

3.2.16 Odor

No evidence of strong, pungent or noxious odors was noted on the subject property at the time of the site reconnaissance.

3.2.17 Stressed Vegetation

No evidence of stressed vegetation was observed on the subject property at the time of the site reconnaissance.

3.2.18 Staining or Residue

No evidence of staining or residue was observed on the subject property at the time of the site reconnaissance.

3.2.19 Pits, Ponds, or Lagoons

No evidence of pits, ponds, and/or lagoons was observed on the subject property at the time of the site reconnaissance.

3.2.20 Potable Water Supply

Water is supplied to the subject property by the City of Los Angeles Department of Water and Power.

3.2.21 Sewage Disposal System

The subject property is connected to the public sewage disposal system.

3.2.22 Other Conditions of Concern

No other conditions of environmental concern regarding potential sources for soil and groundwater contamination were observed on the subject property at the time of the site reconnaissance.

3.3 SITE DRIVE-BY

A drive-by of the area within one-quarter mile of the property was conducted to help identify nearby sites that possibly use, store or generate hazardous materials. The area surrounding the subject property consists of residential and commercial properties. No service stations are located on the properties adjacent to the subject property. A list of selected environmental risk sites identified within a one-quarter mile radius of the subject property is included in the **STANDARD ENVIRONMENTAL RECORDS SOURCES** section of this report.

4.0 PREVIOUS WORK

No previous environmental reports were provided for the subject property.

5.0 GEOLOGY AND HYDROGEOLOGY

The subject property is located in the eastern portion of the San Fernando Valley, southwest of the San Gabriel Mountains. The San Fernando Valley consists of Holocene age and older alluvium. The site is underlain by Pleistocene and Holocene aged silt, sand, and gravel alluvial deposits. The alluvial deposits have a maximum thickness of 900 feet.

The subject property is located in the central portion of the Upper Los Angeles River Area, within the eastern portion of the San Fernando Groundwater Basin. This portion of the San Fernando Groundwater Basin, also known as the North Hollywood National Priority List Site, is an area of contaminated groundwater covering approximately 7 square miles beneath the North Hollywood neighborhood and the City of Burbank. In 1980, concentrations of chlorinated volatile organic compounds (VOCs), including trichloroethylene (TCE) and tetrachloroethylene (PCE), were found to be above Federal Maximum Contaminant Levels (MCLs) and State Action Levels in many municipal production wells in the area. Those solvents were widely used in a number of industries including aerospace and defense manufacturing, machinery degreasing, dry cleaning, and metal plating. As of 2015, the existing North Hollywood groundwater pump and treat system has extracted and treated approximately 11 billion gallons of VOC-contaminated groundwater to levels that are below state and federal MCLs for drinking water. The use of an alternate water supply and the operation of the groundwater treatment system in the North Hollywood area has reduced the potential of exposure to contaminated groundwater.

The Los Angeles County Department of Public Works Hydrological Records Division maintains well information for the County of Los Angeles. A well (#4909C) is located approximately 2,500 feet south

of the subject property in the former Hewitt Pit landfill. Well no. 4909C was last measured on December 3, 2009. The depth to groundwater at that time was 268.80 feet below ground surface. The ground surface elevation was measured at 755.70 feet above mean sea level.

6.0 SITE UTILIZATION HISTORY

6.1 HISTORICAL CITY DIRECTORIES

EDR Company was contacted to research historical city directories for the subject property and adjacent sites. The city directories were reviewed at approximately five year intervals spanning from 1920-2013. A summary of city directories reviewed for the subject property is included in **TABLE I**. The EDR City Directory is attached in **APPENDIX II**.

TABLE I
Historical City Directories

Year	Use/User	Source		
12136 Keswick Street				
1985-2001	Robert G. Knippleberg	Pacific Bell / Haines & Company, Inc.		

6.2 BUILDING AND GRADING PERMIT RESEARCH

The City of Los Angeles Department of Building and Safety was contacted for the purpose of researching building permits and Certificates of Occupancies for the property. Building permits indicate a single-story residential structure and automotive garage were constructed in 1957. The single-family dwelling and attached garage were demolished in 2006. The subject property was regraded in 2006 and the two current single-family dwellings were constructed in 2007. Copies of the permits are included in **APPENDIX III**.

6.3 UNDERGROUND STORAGE TANK PERMIT RESEARCH

The City of Los Angeles Fire Department Underground Storage Tank and Hazardous Materials Divisions were contacted by our personnel to research their files for underground storage tank (UST) permits and industrial waste records for the subject property. The LAFD has not yet responded to our request for records. The response letter will be forwarded once received should a file exist for the property. The inquiry letter is attached in **APPENDIX IV**.

6.4 STATE REGULATORY AGENCY FILE REVIEW

Inquiry letters were sent to the State of California Department of Toxic Substances Control (DTSC) and the California Regional Water Quality Control Board – Los Angeles Region (RWQCB). Responses from both the DTSC and RWQCB indicate that no records are maintained for the subject property address. The agency inquiries and responses are included in **APPENDIX IV**.

CalEPA DTSC and RWQCB online databases were also reviewed. The DTSC Envirostor lists Federal Superfund, State Response, Voluntary Clean-ups, School Clean-ups and Investigations, Military Evaluations and Geotracker LUFT/SLIC databases. The subject property is not listed on the databases researched for this report.

6.5 LACHD AND SCAQMD FILE REVIEW

An inquiry letter was sent to the Los Angeles County Health Department (LACHD) for any information they may have regarding soil, water or air contamination at the subject property. A response from the LACHD indicates that no records are maintained for the subject property address. The agency inquiry and response letters are included in **APPENDIX IV**.

The SCAQMD online FIND database was researched for any active and/or inactive records related to the subject property. A review of the SCAQMD Facility Information Detail (FIND) database indicates that no records are maintained for the subject property address.

6.6 HISTORICAL AERIAL PHOTOGRAPH RESEARCH

Historical aerial photographs were reviewed as part of this study. The photographs are part of the aerial photograph collections maintained by the EDR Company. Fifteen (15) photographs (1928-2012) were reviewed for the subject property. The photographs are summarized below in **TABLE II**. The aerial photographs are attached in **APPENDIX II** of this report.

TABLE II Historical Aerial Photographs

Institut Heriai I notographs				
Date	Source	Description		
1928	USGS	The subject property appears undeveloped. The surrounding area appears to be utilized for		
		agricultural purposes. Residential structures can be seen to the east of the subject property.		
1938	USDA	The subject property and surrounding area appear similar to the previous photo.		
1947	USGS	The subject property appears undeveloped. The adjacent property to the east has been		
		developed with two structures. Residential infill has occurred to the east of the subject		
		property.		
1952	USGS	The subject property appears to be developed with two structures; one located in the central		
		portion of the property and the other located to near the southwestern corner. Residential		
		properties have been developed to the west, north, and east of the subject property.		
1964	USGS	The subject property appears similar to the previous photo. Apartment structures have been		
		developed on the adjacent property to the east.		
1970	EDR	The subject property and surrounding area appears similar to the previous photo.		
1977	EDR	The subject property and surrounding area appears similar to the previous photo.		
1983	EDR	The subject property appears similar to the previous photo. Commercial structures have		
		appeared on the contiguous property the southeast of the subject property. Residential		
		structures have developed to the southwest of the subject property.		
1989	USDA	The subject property and surrounding area appear similar to the previous photo.		
1994	USGS/DOQQ	The subject property and surrounding area appear similar to the previous photo.		
2002	USDA	The subject property appears similar to the previous photo. The commercial structures on the		
		northwestern corner of Saticoy and Laurel Canyon have been developed. The remainder of		
		the surrounding area appears similar to the previous photo.		
2005	USDA/NAIP	The subject property and surrounding area appear similar to the previous photo.		
2009	USDA/NAIP	The subject property appears in its current configuration. The surrounding area appears		
		similar to the previous photo.		
2010	USDA/NAIP	The subject property and surrounding area appear similar to the previous photo.		
2012	USDA/NAIP	The subject property and surrounding area appear similar to the previous photo.		

6.7 HISTORICAL FIRE INSURANCE MAPS

The EDR Company was contacted to review historical fire insurance maps for the subject property. There is no Sanborn historical fire insurance map coverage for the subject property.

6.8 HISTORICAL TOPOGRAPHIC MAP RESEARCH

Historical USGS topographic maps were provided by EDR Company and from online database sources. Maps covering the subject property for eight time periods were found. The map descriptions are summarized below in **TABLE III.** The topographic maps are attached in **APPENDIX II** of this report.

TABLE III
Historical Topographic Maps

instorical ropographic waps			
Quadrangle	Description		
Los Angeles	The subject property is undeveloped The Pacoima Wash can be seen to the west of		
	the subject property.		
Santa Monica	The subject property and surrounding area appear similar to the previous map.		
Santa Monica	The subject property and surrounding area appear similar to the previous map.		
Los Angeles	The subject property and surrounding area appear similar to the previous map (the		
	Pacoima Wash is now referred to as the Tujunga Wash).		
Santa Monica	The subject property and surrounding area appear similar to the previous map.		
Santa Monica	The subject property is undeveloped. Multiple streets have been developed in the		
	area surrounding the subject property. The Pacific Railroad can be seen to the south		
	of the subject property.		
Sunland	The subject and surrounding area appear similar to the previous map.		
Sunland	The subject and surrounding area appear similar to the previous map.		
Sunland/Burbank	The subject and surrounding area appear similar to the previous map.		
Van Nuys /	The subject property is undeveloped, but located within a developed area. A gravel		
Burbank	pit is located directly south of the subject property.		
Van Nuys /	The subject property is in an area of dense development. The Hollywood Freeway		
Burbank	is under construction to the west of the subject property.		
	The subject property appears similar to the previous map. The Hollywood Freeway		
	has been developed to the west of the subject property.		
	The subject property and surrounding area appear similar to the previous map.		
	Los Angeles Santa Monica Santa Monica Los Angeles Santa Monica Santa Monica Sunland Sunland Sunland Sunland/Burbank Van Nuys / Burbank Van Nuys /		

7.0 NEARBY CONTAMINATED SITES

7.1 LANDFILLS

The Major Waste System maps for Los Angeles County, the Solid Waste Information Systems (SWIS), and the Waste Management Unit Database (WMUD) were reviewed to identify landfills and transfer stations located near the property. Map no. 174-157 indicates that an inactive landfill (Hewitt Pit) is located approximately 1,700 feet southwest of the subject property. There are no permitted hazardous waste landfills located in Los Angeles County.

7.2 OIL FIELD MAPS/METHANE HAZARD ZONES

Oil field maps published by the State of California Division of Oil, Gas and Geothermal Resources (DOGGR) and online mapping systems (DOGGR Well Finder) were researched to determine if oil production occurred on or near the subject property. The DOGGR Well Finder online database indicates that there are no oil wells or oil field located within a 2,000-foot radius of the property.

The property is not located within the Methane Buffer/Methane Hazard Zone as indicated on the City of Los Angeles website (ZIMAS – Zone Information and Map Access System).

7.3 STANDARD ENVIRONMENTAL RECORD SOURCES

In addition to the above records, agency database lists were reviewed for known or suspected contaminated sites and for sites which store, generate or use hazardous materials near the subject property. The subject property is not identified on the standard environmental government sources researched in this report. Nine (9) environmental sites, listed on the UST, SWEEPS UST, CA FID UST,

HIST UST, LUST, FINDS, END, ECHO, HIST CORTESE, RCRA-LQG, RCRA NonGen, NLR, EDR Hist Auto, and EDR Hist Cleaner databases, are located within a one-quarter mile radius of the subject property.

The nearest listed environmental concern site is located approximately 145 feet to the south-southwest at 12147 Saticoy Street. This offsite property is listed on the SWEEPS UST and CA FID UST databases for an inactive UST. Permits on file with the City of Los Angeles Department of Building and Safety indicate this offsite property has historically been residential. No reports of a release from a UST were found for this nearby property. CE has contacted the City of Los Angeles Fire Department Underground Storage Tank and Hazardous Materials Divisions to obtain information for this offsite facility. The LAFD has not yet responded to our request for records. The agency response letter will be forwarded once received should a file exist for the property.

The nearest listed contaminated site to the subject property is Unocal #4245, located at 7955 Laurel Canyon Boulevard, approximately 2,000 feet to the north-northeast. This offsite property is listed on the GeoTracker online database as a LUST cleanup site for a gasoline release to soil discovered on March 12, 1996. The site was issued case closure on September 20, 1996. Due to the distance of this offsite property, it is considered unlikely that the subject property was impacted by the release at the offsite location. Selected environmental risk sites found to exist within one-quarter mile radius of the property are listed in **TABLE IV**. The EDR Radius Map with GeoCheck is attached in **APPENDIX V**.

TABLE IV Standard Environmental Record Sources

Name	Address	Distance	Source(s)
		from S.P.	
Robert H Yamane	12147 Saticoy Street	145 ft SSW	SWEEPS UST, CA FID UST
Auto Zone	7601 Laurel Canyon Blvd.	163 ft SSE	EDR Hist Auto
Best Coin Laundry /	12107 Saticoy Street	315 ft S	EDR Hist Cleaner
Garcia's Coin Laundry			
Bubbles Laundromat	12120 Saticoy Street	350 ft S	EDR Hist Cleaner
L & M Auto	7600 Laurel Canyon Blvd.	439 ft SE	EDR Hist Auto
Korenstein Elemantary	7650 Ben Avenue	779 ft E	RCRA-LQG
School			
N & Y Auto Repair	7503 Laurel Canyon	950 ft SSE	RCRA-SQG, FINDS, ECHO

TABLE IV Standard Environmental Record Sources – Continued

Name	Address	Distance	Source(s)
		from S.P.	
Arco Service Station /	7441 Laurel Canyon Blvd.	1271 ft SSE	UST, SWEEPS UST, HIST UST, CA
Vardkes Odadjian			FID UST
Laurel Sheet Metal	7440 Laurel Canyon Blvd.	1309 ft SSE	WIP

Note: A search of public information databases may omit some nearby contaminated sites due to missing or inaccurate information in the public record.

7.4 POTENTIAL VAPOR ENCROACHMENT CONDITION (p-VEC)

The State of California has adopted Indoor Air Quality Guidelines (CHHSLs) issued by CALEPA in 2005/2010. Potential sources for vapor intrusion to indoor air include degassing of solvents and other compounds from contaminated soil and contaminated groundwater. The subject property is located within the North Hollywood National Priority List Site, which is an area of contaminated groundwater covering approximately 7 square miles beneath the North Hollywood neighborhood. However, due to the depth to groundwater in the vicinity of the subject property the potential for vapor encroachment into possible future onsite structures is considered unlikely.

8.0 GENERAL FINDINGS

During the research phase of this study, the following information was obtained:

- The elevation of the subject property is approximately 784 feet above mean sea level.
- Topographic contour lines in the vicinity of the subject and adjacent properties indicates a gentle slope to the south.
- No Sanborn Fire Insurance Map coverage is available for the subject property.

- Historical aerial photograph research indicates that the subject property was undeveloped from at least 1928 through 1947. Two structures were developed onsite by 1952 and were removed by 2005.
 The current configuration of the subject property appeared in aerial photos by 2009.
- Building permit records indicate a single-story residential structure and automotive garage were constructed in 1957. The single family dwelling and attached garage were demolished in 2006. The subject property was regraded in 2006 and the two current single family dwellings were constructed in 2007.
- Historical city directories indicate that the subject property was occupied by Robert G. Kippleberg from 1985 through 2001.
- No records are maintained at DTSC for the subject property.
- No records are maintained at RWQCB for the subject property.
- No records are maintained at SCAQMD for the subject property.
- No records are maintained at LACHD for the subject property.
- Map no. 174-157 indicates that an inactive landfill (Hewitt Pit) is located approximately 1,700 feet southwest of the subject property. There are no permitted hazardous waste landfills located in Los Angeles County.
- No oil wells or oil fields are located within a 2,000-foot radius of the subject property.
- The subject property is not located within a recognized methane hazard zone.
- The subject property is not identified on the environmental government sources researched in this report.
- The nearest listed contaminated site to the subject property is Unocal #4245, located at 7955 Laurel Canyon Boulevard, approximately 2,000 feet to the north-northeast. This offsite property is listed on the GeoTracker online database as a LUST cleanup site for a gasoline release to soil discovered on March 12, 1996. The site was issued case closure on September 20, 1996. Due to the distance of this offsite property, it is considered unlikely that the subject property was impacted by the release.
- The depth to groundwater beneath the subject property is approximately 269 feet bgs.
- The regional direction of groundwater flow is towards the south-southeast.

• A potential vapor encroachment condition (p-VEC) was not found associated with the subject property.

During the site reconnaissance, the following observations were made:

- The subject property consists of two irregular shaped parcels of land that encompass approximately 60,768 square feet.
- The property is currently developed with two abandoned two-story residential structures and concrete block walls that divide the portion of the property south of Keswick Street into five sections.
- The subject property is nearly level. Drainage from the site is by sheetflow towards the adjacent streets.
- No evidence of surface drains, catch basins, sumps or standing water was observed on the subject property.
- No evidence of the past use, treatment, storage, disposal or generation of hazardous substances was observed on the subject property.
- No evidence of hazardous substance use was observed on the subject property.
- No evidence of existing aboveground or underground storage tanks, clarifiers, sumps, or grease interceptors was observed on the subject property.
- Two empty one-gallon containers of liquid bond breaker, a petroleum product, were observed in the driveway of the easternmost residential structure. No evidence of other containers of hazardous or unidentified substances were noted on the subject property at the time of the site reconnaissance.
- No evidence of onsite disposal or landfill of solid waste material was observed on the subject property at the time of the site reconnaissance. The subject property is littered with garbage and discarded construction materials.
- No evidence of PCB containing transformers or equipment was observed on the subject property.
- Heating and cooling equipment was observed at the time of the site reconnaissance. Gas and electricity are the fuel sources for the heating and cooling equipment.

- No evidence of wastewater treatment or disposal systems was observed on the subject property.
- No evidence of dry wells, irrigation wells, injection wells, abandoned wells, monitoring wells or other wells was observed on the subject property.
- No evidence of strong, pungent or noxious odors was noted on the subject property.
- No evidence of stressed vegetation was observed on the subject property.
- No evidence of staining or residue was observed on the subject property.
- No evidence of pits, ponds, and/or lagoons was observed on the subject property.
- The subject property is connected to the public sewage disposal system.
- No other conditions of environmental concern regarding potential sources for soil and groundwater contamination were observed on the subject property.
- The area surrounding the subject property consists of residential and commercial properties.

9.0 CONCLUSIONS AND RECOMMENDATIONS

The subject property consists of two irregular shaped parcels of land that encompass approximately 60,768 square feet. The property is currently developed with two abandoned two-story residential structures and concrete block walls that divide the portion of the property south of Keswick Street into five sections. Both residential structures were constructed in 2007. The structures were not accessed at the time of the site reconnaissance. The easternmost residential structure appeared to be occupied by squatters. The remainder of the property is unpaved and littered with garbage and discarded construction materials. Two abandoned vehicles are located directly east of the residential structures. Access to the property is via Keswick Street to the north, Laurel Canyon Boulevard to the east, and Lull Street to the south. It is proposed to redevelop the portion of the site between Keswick Street and Laurel Canyon Boulevard with a park.

Historical site utilization research indicates that the subject property was undeveloped from 1894 until at least 1952. Historical aerial photograph research indicates that the subject property was undeveloped from at least 1928 through 1947. Two structures were developed onsite by 1952 and were removed by 2005. Building permit records indicate a single-story residential structure and automotive garage were constructed in 1957. The single-family dwelling and attached garage were demolished in 2006. The subject property was regraded in 2006 and the two current single-family dwellings were constructed in 2007. The current configuration of the subject property appeared in aerial photos by 2009. Historical city directories indicate that the subject property was occupied by Robert G. Kippleberg from 1985 through 2001.

The subject property is located in the central portion of the Upper Los Angeles River Area, within the eastern portion of the San Fernando Groundwater Basin. This portion of the San Fernando Groundwater Basin, also known as the North Hollywood National Priority List Site, is an area of contaminated groundwater covering approximately 7 square miles beneath the North Hollywood neighborhood and the City of Burbank. In 1980, concentrations of chlorinated volatile organic compounds (VOCs), including trichloroethylene (TCE) and tetrachloroethylene (PCE), were found to be above Federal Maximum Contaminant Levels (MCLs) and State Action Levels in many municipal production wells in the area. Those solvents were widely used in a number of industries including aerospace and defense

manufacturing, machinery degreasing, dry cleaning, and metal plating. As of 2015, the existing North Hollywood groundwater pump and treat system has extracted and treated approximately 11 billion gallons of VOC-contaminated groundwater to levels that are below state and federal MCLs for drinking water. The use of an alternate water supply and the operation of the groundwater treatment system in the North Hollywood area has reduced the potential of exposure to contaminated groundwater. Groundwater is estimated to be 270 feet below ground surface. Due to the depth to groundwater in the vicinity of the subject property the potential for vapor encroachment into possible future onsite structures is considered unlikely.

The subject property is not identified on the standard environmental government sources researched in this report. Nine (9) environmental sites, listed on the UST, SWEEPS UST, CA FID UST, HIST UST, LUST, FINDS, END, ECHO, HIST CORTESE, RCRA-LQG, RCRA NonGen, NLR, EDR Hist Auto, and EDR Hist Cleaner databases, are located within a one-quarter mile radius of the subject property. The nearest listed environmental concern site is located approximately 145 feet to the south-southwest at 12147 Saticoy Street. This offsite property is listed on the SWEEPS UST and CA FID UST databases for an inactive UST. Permits on file with the City of Los Angeles Department of Building and Safety indicate this offsite property has historically been residential. CE has contacted the City of Los Angeles Fire Department Underground Storage Tank and Hazardous Materials Divisions to research their files for a UST at this offsite property. The LAFD has not yet responded to our request for records. The agency response letter will be forwarded once received should a file exist for the property.

The nearest listed contaminated site to the subject property is Unocal #4245, located at 7955 Laurel Canyon Boulevard, approximately 2,000 feet to the north-northeast. This offsite property is listed on the GeoTracker online database as a LUST cleanup site for a gasoline release to soil discovered on March 12, 1996. The site was issued case closure on September 20, 1996. Due to the distance of this offsite property, it is considered unlikely that the subject property was impacted by the release.

One data failure was encountered during the preparation of this report. The LAFD has not responded to our request for records. This data failure does not alter the conclusions or recommendations made in this report. An Environmental Lien Report prepared by NETR dated August 22, 2016 for the property

addressed as 12136 W. Keswick Street, North Hollywood, California was obtained and reviewed by CE. No environmental liens were identified in connection with the subject property.

California Environmental has prepared an Environmental Site Assessment - Phase I in conformance with the scope and limitations of ASTM 1527-13 for the property located at 12136 W. Keswick Street, North Hollywood, California, 91605. No Recognized Environmental Conditions (RECs), Historical Recognized Environmental Conditions (HRECs), or Controlled Recognized Environmental Conditions (C-RECs) were identified in connection with the subject property.

This report is subject to the following **NOTICE**:

10.0 NOTICE

All properties are subject to some element of environmental risk and the risk cannot be eliminated. Industrial and commercial properties developed prior to modern environmental laws are especially risk prone to environmental hazards which include, but are not limited to, wastes which may be toxic, ignitable, corrosive or reactive. The potential for these environmental hazards to impact the use of the property can be reduced by the identification and mitigation of the hazards prior to development or redevelopment of the property. Due to the difficulty in locating underground wastes, in some cases it is not always possible to ascertain that hazardous wastes are present on the property prior to development.

A Phase I environmental site assessment does not utilize subsurface exploration to check for the presence of hazardous wastes on the property. The experience of the assessor, along with the research of available reports, aerial photographs and land use records are used to evaluate the potential for hazardous wastes to occur on the site. Based on the information gained from the historical research, subsurface exploration may be recommended to check for the presence of hazardous wastes. Preexisting environmental problems such as the presence of hazardous wastes in the soil or groundwater, can be concealed by grading activities and site improvements. If such wastes are present these wastes cannot be observed.

The undersigned, Charles I. Buckley declares that, to the best of my professional knowledge and belief, I meet the definition of Environmental Professional as defined in Section 312.10 of 40 CFR 312 and I have the specific education, training, and experience necessary to exercise professional judgment to develop opinions and conclusions regarding conditions indicative of releases or threatened releases on, at, in, or to a property, sufficient to meet the objectives and performance factors in §312.20.

This report was prepared with the skill and competence as commonly used by environmental professionals in this area. No warranty, expressed or implied, of any kind is made or intended in connection with this report, or by the fact you are being furnished this report, or by any other oral or written statement.

Should you have any questions or desire any additional information, please contact the undersigned.

No.55

Respectfully submitted,

Charles I. Buckley

Professional Geologist No. 4035

Certified Engineering Geologist No. 1250

Certified Hydrogeologist No. 55

Gregory H. Buensuceso Staff Geologist

11.0 REFERENCES AND QUALIFICATIONS

- 1. ASTM International, Designation: E1527-13, Standard Practice for Environmental Site Assessment: Phase I Environmental Site Assessment Process, 2013.
- 2. ASTM International, Designation: E2600-10, Standard Practice for Assessment of Vapor Encroachment into Structures on Property Involved in Real Estate Transactions, 2010.
- 3. California Environmental Protection Agency (CalEPA), California Human Health Screening Levels (CHHSLs) in Evaluation of Contaminated Properties, 2005/2010.
- 4. City of Los Angeles Fire Department, *File Review*, August 2016.
- 5. Upper Los Angeles River Area Watermaster, Watermaster Service Report Upper Los Angeles River Area, Los Angeles County, 2013.
- 6. Los Angeles County Department of Public Works Hydrological Records Division, *Well Information*, September 2016.
- 7. SCAQMD, File Review, September 2016.
- 8. LACHD, File Review, August 2016.
- 9. RWQCB, File Review, August 2016.
- 10. DTSC, File Review, August 2016.
- 11. EDR Aerial Photo Decade Package, *Inquiry No. 4707196.9*, August 2016.
- 12. EDR Historical Topographic Map Report, *Inquiry No. 4707196.4*, August 2016.
- 13. EDR-Radius Map with Geocheck, *Inquiry No. 4707196.2s*, August 2016.
- 14. EDR-City Directory, *Inquiry No. 4707196.5*, August 2016.
- 15. Certified Sanborn® Map Report, *Inquiry No. 4707196.3*, August 2016.
- 16. Major Waste Systems Maps, Los Angeles County, Map No. 174-157, June 1972.
- 17. State of California Division of Oil, Gas and Geothermal Resource, Well Finder Database, 2016.
- 18. USGS 7.5-minute Topographic Map, Van Nuys Quadrangle, 2012.

CHARLES I. BUCKLEY, JR. 30423 Canwood Street, Suite 208 Agoura Hills, California 91301

Bus. Tele: (818) 991-1542 Fax: (818) 991-1544

email - cbuckley@calenviro.com

EDUCATION:

Masters Work in Hydrogeology
 California State University, Los Angeles, 1980-1988

• **Bachelor of Science**, Geology (Engineering Geology) University of California, Los Angeles, 1978

REGISTRATIONS AND APPOINTMENTS:

- State of California, Dept. of Conservation, Former Member, State Mining and Geology Board (Appointed by Gov. Pete Wilson and State Senate confirmed to 4 year term, 1997-2001)
- State of California, Certified Hydrogeologist, No. 55
- State of California, Registered Geologist No. 4035
- State of California, Certified Engineering Geologist No. 1250

PROFESSIONAL EXPERIENCE:

Jan 88-Present CALIFORNIA ENVIRONMENTAL

CEO - Principal Hydrogeologist

Founded California Environmental in January of 1988. Clients include Fortune 500 Corporations, County Government, Municipal Agencies, Financial Institutions, Land Developers, and Consultants. Principal Investigator for groundwater supply and groundwater contamination investigations. Project leader for groundwater remediation at a State of California Superfund Sites. Principal hydrogeologist for design and implementation of a groundwater monitoring network for an existing Sanitary Landfill. Lead investigator to delineate structure of a California Groundwater Basin; Pioneered use of a cost effective soil/gas vapor technique used to track groundwater plumes. Conducted over 2000 Phase I Environmental Investigations in California. These investigations included the use and interpretation of historic topographic maps, Sanborn Insurance Maps, aerial photography, and other historic data sources. Successfully completed remedial clean-up on 500+ sites in southern California; including impacts associated with fuels, PCBs, metals, asbestos and chlorinated solvents. Expert consultant for environmental impairment of soil and groundwater: Expert for the Port of Los Angeles, L.A. County Counsel, L.A. City Recreation and Parks and private attorneys.

PROFESSIONAL EXPERIENCE (cont.):

Mar 84-Dec 87 KOVACS-BYER AND ASSOCIATES

Manager Environmental Services Group

Spearheaded the development into the groundwater and environmental segments of consulting market. Ascended from project geologist status to manager of Environmental Services Group. Responsible for all aspects of project management including; organization and staffing, developing technical requirements needed to complete projects, client and agency liaison.

Provided technical leadership for groundwater testing including design and analysis of aquifer pump tests. Lead Geotechnical Investigator for remedial repair of complex landslide terrains. Prepared Seismic Analysis for critical facilities. Recommended specialized drainage systems for abatement of groundwater problems. Project Consultant for award winning projects on which severe geotechnical problems were overcome.

Mar 80-Mar 84 GEOTECHNICAL SERVICES GROUP; BUREAU OF ENGINEERING; CITY OF LOS ANGELES

Assistant Engineering Geologist

Performed geologic mapping in hillside areas of the City of Los Angeles. Reviewed Geotechnical Reports submitted to the City of Los Angeles for private development. Directed landslide investigations. Prepared Expert Opinion documents regarding groundwater and geologic issues for the City Engineer and City Attorney. Conducted field monitoring of known landslides within the City of Los Angeles.

Aug 79-Mar 80 UNITED STATES GEOLOGICAL SURVEY Field Assistant

Assisted in geological mapping for a uranium resource development project sponsored by the Department of Energy and the United States Geological Survey.

CONTINUING EDUCATION:

- "Advanced Data Analysis Techniques for Evaluating and Quantifying Natural Attenuation for Remediation of Contaminated Sites", NGWA Short Course, March 2007.
- "Technical Guidance for Indoor Air Vapor Intrusion", Severn Trent Laboratory, San Pedro, CA, 1/2005.
- "Low Cost Remediation Techniques", AGSE, San Francisco, CA 2002.
- "Remediation of MtBE", AGSE, Anaheim, CA 2002.
- ♦ "Assessment and Management of MtBE Impacted Sites", San Francisco, January 1999.
- "Workshop on MtBE Water Issues", Los Angeles, June 1997.
- "Management Action Programs Seminar", Newport Beach, November 1996.
- "ACWA Groundwater Workshop", Monterey, June 1995.
- "SeSoil Modeling Workshop" GSC, San Francisco, CA, October 1994

CONTINUING EDUCATION (cont.):

- "Groundwater Monitoring and Remediation", Short Course AEG, October 1992
- "Microbial Processes in Biodegradation", AGSE, Albuquerque NM, February, 1991
- "Introduction to Groundwater Geochemistry", National Water Well Association, San Francisco, CA 1988
- ◆ "Fate and Transport of Contaminants in the Subsurface", United States Environmental Protection Agency, San Francisco, CA, December, 1987.
- "How to Monitor and Sample the Vadose Zone "National Water Well Association, San Diego, CA, 1988.
- "Treatment Technology for Contaminated Groundwater" UCLA Fall, 1986.
- "Groundwater Contamination Detection, Monitoring and Cleanup", UCLA, April, 1986.
- "Introduction to Groundwater Modeling", National Water Well Association, Fullerton, CA 1985.

ORAL PRESENTATIONS AND SEMINARS:

- ♦ "Overview of Environmental Regulations, State and Federal Laws" Guest Lecturer, University of Southern California, 1991.
- "Environmental Risks and Underground Tank Leaks, Commercial Property Inspection"
 California Real Estate Inspectors Association, Santa Monica, CA., May, 1988.
- ♦ "Modified Technique for Soil/Gas Surveys to Detect Groundwater Contamination". Association of Engineering Geologists, Southern California Section meeting. December, 1987.
- "Historic Aerial Photographic Evidence of Landslide Development, Potrero Canyon, CA." Association of Engineering Geologists Annual Meeting, San Francisco, CA., October, 1986.
- "Environmental Issues and Careers", Guest Lecturer, USC Department of Geology, Spring 1992.

PROFESSIONAL PAPERS:

- "Geology, Landslides and Slope Stabilization. Potrero Canyon Park, Pacific Palisades, CA." Association of Engineering Geologists Guidebook, June 20, 1987.
- ♦ "Red Rose Landslide Stabilization, 3358-3400

Red Rose Drive, CA.

with Hollingsworth, R.A.; Association of Engineering Geologists Guidebook. June 20, 1987.

 "Residential Development and Landsliding, Castellammare Mesa area, Los Angeles, CA." Association of Engineering Geologists Guidebook.
 June 2, 1984.

AFFILIATIONS:

Association of Engineering Geologists.

Association of Groundwater Scientists and Engineers.
California Groundwater Association.

Hazardous Waste Association of California.

Hydrology Section-American Geophysical Union.

National Water Well Association

ILLUSTRATIONS

Site Photographs - Plates 1-3 Figure 1 - Vicinity Map Figure 2 - Plot Plan



The abandoned residential structures; view to the south. 12136 W. Keswick Street, North Hollywood, California 91605



Backyard to abandoned house; view to the northeast. 12136 W. Keswick Street, North Hollywood, California 91605



View of the subject property to the south. 12136 W. Keswick Street, North Hollywood, California 91605



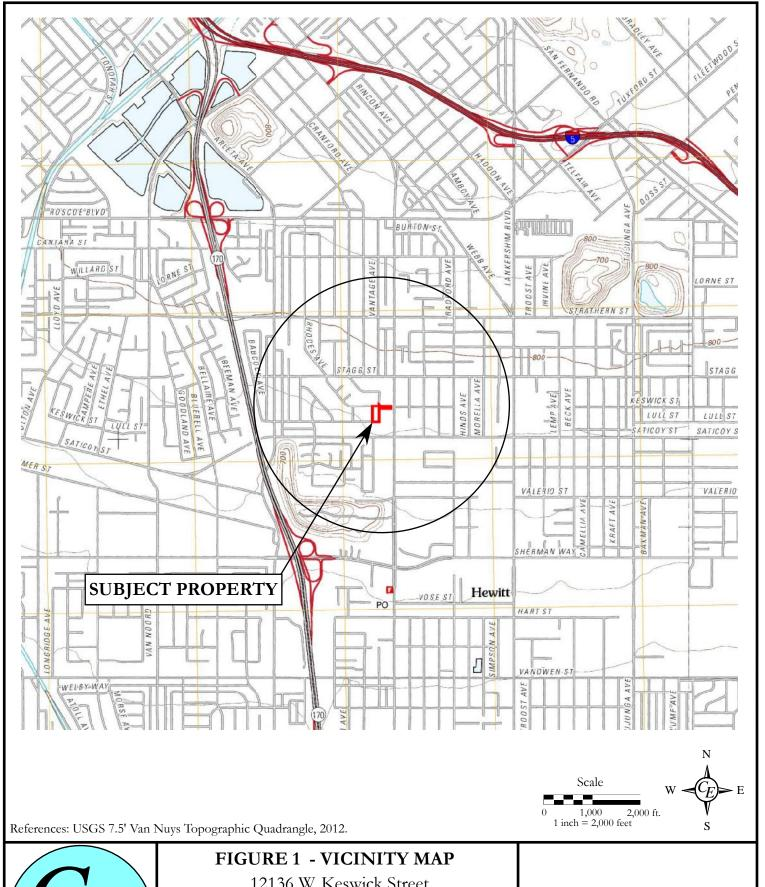
Garbage discarded near the southern end of the residential structures. 12136 W. Keswick Street, North Hollywood, California 91605



View to the east, towards Laurel Canyon Boulevard. 12136 W. Keswick Street, North Hollywood, California 91605



View to the west from Laurel Canyon Boulevard. 12136 W. Keswick Street, North Hollywood, California 91605





12136 W. Keswick Street North Hollywood, California


Drawn By:	GHB	Job # EV0816-3452
~		

Checked By: CIB Date: September 2016

California Environmental

3452 Vicinity Map







References: Google Earth



FIGURE 2 - PLOT PLAN

12136 West Keswick Street North Hollywood, California

Drawn By:	GHB	Job #	EV0816-3452
Checked By:	CIB	Date:	September 2016

California Environmental

3452 Plot Plan

APPENDIX I

Environmental Field Reconnaissance Checklist and Field Interview and User Questionnaires

ENVIRONMENTAL FIELD RECONNAISSANCE CHECKLIST (PART A)

Completed By:Gregory BuensucesoTitle:Staff GeologistProperty Address:12136 W. Keswick Street, North HollywoodDate:August 31, 2016

	USES OF THE PROPERTY				
1.	Name of present occupants of the property (include business names and addresses or unit numbers):	No occupants. Two abandoned houses on the property.			
2.	Describe the present use(s) of the property:	Residential and undeveloped.			
3.	Describe the present of adjacent properties:	Residential			
4.	Is the property used for an industrial use?	No			
5.	Is any adjoining property used for an industrial use?	No			
6.	Is the property used as a gasoline station, auto repair facility, commercial printing facility, dry cleaners, photo developing laboratory, or junkyard? If so, identify which and give the name of the business(es):	No			
7.	Is the property used as a landfill or a waste treatment, storage, processing, recycling, or disposal facility?	No			
8.	Is any adjoining property used as a gasoline station, auto repair facility, commercial printing facility, dry cleaners, photo developing laboratory, or junkyard? If so, identify which and give the name of the business(es):	No			
9.	Is any adjoining property used as a landfill or a waste treatment, storage, processing, recycling, or disposal facility?	No			
10.	Is the property used for agricultural purposes?	No			
	PROPERTY CONDITIONS				
11.	Are there or have there been any damaged or discarded industrial or automotive batteries on the property?	None observed. Two abandoned cars on the property.			
12.	Are there currently any solvents, paints, fuels, pesticides, herbicides, or other chemicals, in individual containers larger than 5 gallons or totaling more than 50 gallons, used on or stored at the property?	No			
13.	Are there currently any industrial drums (typically 55 gallons) or sacks of chemicals located on the property?	No			
	Is there any visible evidence fill dirt has been brought onto the property from a contaminated site?	No			
15.	Is there any visible evidence fill dirt has been brought onto the property from an unknown site?	Yes			
16.	Are there any waste treatment or waste disposal ponds, pits or lagoons on the property?	No			
17.	Is there any stained soil, or soil emitting unusual odors, on the property?	No			

18. Are there any flooring, drains, or walls in the facility that are stained by substances other than water or have emitted unusual odors?	No
19. Is there heating and cooling equipment onsite?	Yes
20. What is the fuel source for any onsite heating and cooling equipment?	Gas and electric.
21. Is there any visible evidence of storage tanks (underground or aboveground) at the property?	No
22. Are there currently or have there been any vent pipes, fill pipes, fill ports, or surface covers indicating possible fill ports on the property or adjacent to any building located on the property?	No
23. Is there visible evidence of geotechnical and/or environmental subsurface assessments such as patched borings or groundwater monitoring well covers?	No
24. Are there any oil wells, drilling sumps, mud pits, or oil pipelines on or adjacent to the property?	No
25. Are there any pipelines on, beneath, or adjacent to the property, other than water, sewer, and natural gas utilities serving the property?	No
26. Is the property known to be located in a methane hazard area due to oil fields, natural seepage, or landfill gas?	No
27. Does the property or any facility at the property produce wastewater other than domestic sewage and storm water runoff?	No
28. Are there any waste water treatment systems (clarifiers, oil/water separators, grease traps, filtration systems, etc.) at the property?	No
29. How is waste water from the property disposed of? Sanitary sewer. Septic system. Surface water. Pond, pit, sump, or well. Other (describe).	Sanitary Sewer
30. Does the property or any facility at the property produce solid waste other than domestic trash and greenwaste?	No
31. How is solid waste from the property disposed of? Municipal or private trash service. Recycling. Onsite dumping or burial. Other (describe).	No disposal service. Trash is littered throughout the property.
32. How is solid waste stored at the property?	Littered on the property.
33. Does the property or any facility at the property generate hazardous or special waste in the course of normal operation? Examples include spent solvents, photo processing waste, waste oil, used filters, etc. Provide copies of generator notification or waste manifests.	No
34. If hazardous or special wastes are generated at the property, how are they stored?	N/A
35. Are pesticides or herbicides stored, mixed, or disposed of on the property?	No

36. Are there any transformers, capacitors, or hydraulic equipment on the property that are known or suspected of containing PCBs?	No
37. Are there any building materials on the property known or suspected to contain asbestos? Please describe:	No
ENVIRONMENTAL	COMPLIANCE
38. Does the property or any occupant of or facility on the property have any licenses, permits, registrations, or notifications for tanks, pipelines, industrial waste, wastewater treatment, wastewater discharge, stormwater discharge, waste disposal, waste storage or treatment, air emissions, chemical use, or chemical storage?	No
39. Is there visible evidence of any spills, leaks, or other releases or threatened releases of any hazardous substances or petroleum products from the property to soil, groundwater, or surface water?	No
40. Is there visible evidence of any release or threatened release of any hazardous substances or petroleum products from another location to soil, groundwater, or surface water at the property?	No
41. Is there visible evidence of the current or past existence of environmental violations on the property or in any facility located on the property?	No
42. Does the property discharge waste water, other than storm water runoff, into a storm drain or onto adjacent properties or streets?	No
43. Does the property discharge waste water, other than storm water, into a sanitary sewer system?	No
44. Is there visible evidence that hazardous substances, petroleum products, unidentified waste materials, tires, batteries, or any other waste materials have been dumped, buried, or burned on the property?	Two one-gallon containers of bond breaker were observed near the driveways to the abandoned houses.

Salifornia



Environmental

ceworks@calenviro.com Fax: 818-991-1544

ENVIRONMENTAL FIELD INTERVIEW QUESTIONNAIRE (PART B)

Site Address: 12136 W. KESWICK STREET.

California Environmental (CE) is asking the property owner, key site manager, and/or current user(s) of the subject property if any of the following helpful documents exist and, if so, CE requests a copy of such documents prior to the site walk. Please answer all questions on this 8 page questionnaire.

• Environmental site assessment reports(Yes)	No
Environmental compliance audit reports Yes ()	No
• Environmental permits	(\widetilde{No})
• Registrations for underground and aboveground storage tanks	No
• Registrations for underground injection systems	$\overline{\text{(N)}}$
Material safety data sheets	(No)
Community right-to-know plan Yes	$\widetilde{\text{No}}$
• Safety plansYes	(No)
	(No)
• Notices or other correspondence from any government agency relating to past or current violation	
environmental laws with respect to the subject property or relating to environmental liens encumb	ering
the subject property	(No)
Hazardous waste generator notices or reports	M
Geotechnical studies	No
 Geotechnical studies Risk assessments Yes 	(No)
 Recorded Activity and Use Limitations (AULs), such as a deed restriction or 	
environmental liens	N_0
	_

California Environmental is asking the property owner, key site manger, and/or current user(s) of the subject property if they have any knowledge of the following:

- Any notices from any governmental entity regarding possible violations of environmental laws or
 possible liability relating to hazardous substances or petroleum products.

ENVIRONMENTAL FIELD INTERVIEW QUESTIONNAIRE (PART B)

For Property Owner or Occupant

Completed By: OSCAR ENSAFI Title: LAND WECONSULTANT Property Address: 12136 KESWICK STREET Date: 8-29-16

		8-29-16
1	Nome of a	USES OF THE PROPERTY
	Name of present owner of the property:	NELLI KOZINA
	Name of present occupants of the property (include business names and addresses or unit numbers):	N/A
	Describe the present use(s) of the property. Describe any manufacturing/industrial processes.	2-STRUCTULE UNDER CONSTRUCTION
	Describe the past use(s) of the property:	SINGLE REAMILY DWELLING
5.	Provide description and initial date of construction for subject building(s). Dates of major renovations.	PERMITS WAS ISSUED 2006 AND THEY ARE NOT COMPLETED YET.
	Describe the present and past use(s) of adjacent properties.	NORTH IS KESWICK ST, ON WEST AND SOUTH ARE SIFID & ON EAST APARTMENT
	Provide the company names for utilities (water, gas and electric).	CITY OF LA (D.W.P) & SOUTHERN CALIFORNIA GAS. CO.
	Is the property used for an industrial use? If yes, please explain.	No
	Is any adjoining property used for an industrial use?	No
	Do you have any knowledge that the property or any adjoining property has been used for an industrial use in the past? If yes, please explain.	. No
	Is the property used as a gasoline station, auto repair facility, commercial printing facility, dry cleaners, photo developing laboratory, or junkyard? If so, identify which and give the name of the business(es):	No
	Is the property used as a landfill or a waste treatment, storage, processing, recycling, or disposal facility? If yes, please explain.	No
13.	Is any adjoining property used as a gasoline station, auto repair facility, commercial printing facility, dry cleaners, photo developing laboratory, or junkyard? If so, identify which and give the name of the business(es):	No

D	^	of Q
Page	Í	ot 8

14 T 1 1 1 1 1 1 1 1 1 1 1 1 1 1 1 1 1 1		Page 3 of
14. Is any adjoining property used as a landfill or a waste treatment, storage, processing, recycling, or disposal facility?	110	
15. Do you have any knowledge that the property has been used as a gasoline station, auto repair facility, commercial printing facility, dry cleaners, photo developing laboratory, or junkyard in the past? If so, identify which and give the name of the business(es):	μo	
16. Do you have any knowledge that the property has been used as a landfill or a waste treatment, storage, processing, recycling, or disposal facility in the past? If yes, please explain.	V10	
17. Do you have any knowledge that any adjoining property has been used as a gasoline station, auto repair facility, commercial printing facility, dry cleaners, photo developing laboratory, or junkyard in the past? If so, identify which and give the name of the business(es):	110	
18. Do you have any knowledge that any adjoining property has been used as a landfill or a waste treatment, storage, processing, recycling, or disposal facility in the past?	410	
19. Is the property used for agricultural purposes, or has it been used for agricultural purposes in the past? Provide MSDS's and/or list of agricultural chemicals applied to property.	No	
	PROPERTY CONDITIONS	
20. Do you have any knowledge of a backup generator? What is the fuel source for the backup generator?	НО	
21. Are there or have there been any damaged or discarded industrial or automotive batteries on the property? If yes, please explain.	110	
22. Are there currently any solvents, paints, fuels, pesticides, herbicides, or other chemicals, in individual containers larger than 5 gallons or totaling more than 50 gallons, used on or stored at the property? If yes, please explain.	40	

	Dogo 4 of 9
23. Do you have any knowledge that there have been any solvents, paints, fuels, pesticides, herbicides, or other chemicals, in individual containers larger than 5 gallons or totaling more than 50 gallons, used on or stored at the property in the past? If yes, please explain.	No
24. Are there currently any industrial drums (typically 55 gallons) or sacks of chemicals located on the property? Provide Disposal Manifests, MSDS's and/or list with quantities. If yes, please explain.	N 0
25. Do you have any knowledge that there have been any industrial drums (typically 55 gallons) or sacks of chemicals located on the property in the past? If yes, please explain.	No
26. What is the current topography (level, sloped, uneven, hill, valley, etc.) of the property?	LEVEL
27. Do you have any knowledge that fill dirt has been brought onto the property from a contaminated site? If yes, please explain.	No
28. Do you have any knowledge that fill dirt has been brought onto the property from an unknown site? If yes, please explain.	
29. Are there currently or have there been any waste treatment or waste disposal ponds, pits or lagoons on the property? If yes, please explain.	NO
30. Is there currently or has there been any stained soil, or soil emitting unusual odors, on the property? If yes, please explain.	NIO
31. Are there, or have there been in the past, any flooring, drains, or walls in the facility that are stained by substances other than water or have emitted unusual odors? If yes, please explain.	110
32. Are there any heating and cooling equipment on the property? If yes, please explain.	YES, CENTRAL AIR
33. What is the fuel source (heating oil, gas, electric, etc.) for any onsite heating and cooling equipment?	GAS - ELECTRIC

I ago J OI C	Page	5	of	8
--------------	------	---	----	---

24 A 4	Page 5 of
34. Are there currently or have there been any registered or unregistered storage tanks (underground or aboveground) at the property? List size and/or quantity.	NO
35. What year was underground or aboveground storage tank installed and/or removed?	40
36. Are there currently or have there been any vent pipes, fill pipes, fill ports, or surface covers indicating possible fill ports on the property or adjacent to any building located on the property?	NO
37. Are there currently or have there been any oil wells, drilling sumps, mud pits, or oil pipelines on or adjacent to the property? If yes, please explain.	No
38. Are there currently or have there been any pipelines on, beneath, or adjacent to the property, other than water, sewer, and natural gas utilities serving the property?	No
39. Is the property known to be located in a methane hazard area due to oil fields, natural seepage, or landfill gas?	No
40. Does the property or any facility at the property produce wastewater other than domestic sewage and storm water runoff?	, Mo
41. Are there any wastewater treatment systems (clarifiers, oil/water separators, grease traps, filtration systems, etc.) at the property?	M0
42. How is wastewater from the property disposed of? Sanitary sewer. Septic system. Surface water. Pond, pit, sump, or well. Other (describe).	SAHITARY SEWER
43. Does the property or any facility at the property produce solid waste other than domestic trash and greenwaste?	110
44. How is solid waste from the property disposed? Municipal or private trash service, recycling, onsite dumping or burial. List service company. Other (describe).	MUNICIPAL
45. How is solid waste stored at the property?	

46. Does the property or any facility at	Page 6 o
the property generate hazardous or special waste in the course of normal operation? Examples include spent solvents, photo processing waste, waste oil, used filters, etc. Provide copies of generator notification or waste manifests.	Mo
47. Has the property or any facility at the property generated hazardous or special waste due to occasional or one-time events such as asbestos abatement, soil or groundwater cleanup, or accidental events such as spills? Provide copies of waste manifests.	410
48. If hazardous or special wastes are generated at the property, how are they stored?	40
49. Have pesticides or herbicides been stored, mixed, or disposed of on the property?	40
on the property that are known or suspected of containing PCBs?	110
1. Are there any building materials on the property known or suspected to contain asbestos? Please describe:	110
2. Have any asbestos surveys been performed at the property? Please provide copies of survey reports.	NO / NIA
3. Have any asbestos removal or other abatement projects taken place at the property? Please describe and provide documentation.	MO/N/A
4. Is there any known or suspected lead-based paint in buildings located at the property? Please provide	H0

at the property? Please provide

55. Has radon testing ever been conducted at the property? Please

copies of survey reports.

provide test reports.

M0

Page 7 of 8

FNVI	PONMENTAL COMPLIANCE
56. Has the property ever been the	RONMENTAL COMPLIANCE
subject of an environmental site	
assessment or environmental audit,	
with respect to soil groundwater	
with respect to soil, groundwater,	
surface water, air, or site facilities	
and processes? Has any	1.10
environmental site assessment of the	NO
property indicated the presence of	
hazardous substances or petroleum	
products on, or contamination of, the	
property or recommended further	
assessment of the property? Please	
provide a copy of such reports and	
describe the manner in which any	
recognized environmental conditions	
have been addressed.	
57. Does the property or any occupant of	
or facility on the property have any	
licenses, permits, registrations, or	
notifications for tanks, pipelines,	
industrial waste, wastewater	
treatment, wastewater discharge,	$\mathcal{H}\mathcal{O}$
stormwater discharge, waste	/
disposal, waste storage or treatment,	
air emissions, chemical use, or	
chemical storage? Please provide	
copies of such documents.	
58. Have you been informed of the	
current or past existence of	
hazardous substances or petroleum	110
products on the property or in any	\sim 1
facility located on the property?	
59. Do you have knowledge of any	
spills, leaks, or other releases or	
threatened releases of any hazardous	/^
	\mathcal{H}
substances or petroleum products from the property to soil.	'
1 - 1 - 2 - 2011	
groundwater, or surface water?	
60. Do you have knowledge of any	
release or threatened release of any	
hazardous substances or petroleum	MO
products from another location to	
soil, groundwater, or surface water at	
the property?	
61. Have you been informed of the	
current or past existence of	110
environmental violations on the	No
property or in any facility located on	
the property?	

Page	8	of	8
------	---	----	---

	Page 8 of
62. Do you have any knowledge of environmental liens or governmental notifications relating to violations of environmental laws with respect to the property or any facility located on the property?	N0
63. Do you have knowledge of any past, threatened, or pending lawsuits, enforcement actions, or administrative proceedings concerning the property.	MO
64. If the property is served by a private well or a non-public water system, do you have any knowledge that contaminants exceeding applicable guidelines have been identified in the well or water system, or has the well or system been designated as contaminated by any governmental agency?	M0
65. Does the property discharge waste water, other than storm water runoff, into a storm drain or onto adjacent properties or streets?	Mo
66. Does the property discharge waste water, other than storm water, into a sanitary sewer system?	MO
67. Do you have any knowledge that hazardous substances, petroleum products, unidentified waste materials, tires, batteries, or any other waste materials have been dumped, buried, or burned on the property?	MO

•

ceworks@calenviro.com Fax: 818-991-1544

USER QUESTIONNAIRE (PART C)

In order to qualify for one of the *Landowner Liability Protections (LLPs)* offered by the Small Business Liability Relief and Brownfields Revitalization Action of 2001 (the "*Brownfields Amendments*"), the *user* must provide the following information (if available) to the *environmental professional*. Failure to provide this information could result in a determination that "all appropriate inquiry" is not complete.

The purpose of this section, defined in ASTM E1527-05, Section 6.1 *Users Responsibilities*, is to describe tasks to be performed by the user that will help identify the possibility of *recognized environmental conditions* in connection with the property. These tasks do not require the technical expertise of an *environmental professional* and are generally not performed by *environmental professionals* performing a *Phase I Environmental Site Assessment*. The purpose of this *User Questionnaire is* to assist the *environmental professional* in gathering information from the *user* that may be material to *identifying recognized environmental conditions*.

Со	mpleted By: Usa Walldez	Title: Environmental Specialist
Pro	operty Address: 2136 West Reswick S	Yest Date: August 23, 2016
1.	Are you aware of any environmental cleanup liens against the <i>property</i> that are filed or recorded under federal, tribal, sate or local law?	No
2.	Are you aware of any AULs, such as <i>engineering controls</i> , land use restrictions or <i>institutional controls</i> that are in place at the site and/or have been filed or recorded is a registry under federal, tribal, state or local law?	No
3.	As the <i>user</i> of this ESA do you have any specialized knowledge or experience related to the <i>property</i> or nearby properties? For example, are you involved in the same line of business as the current or former <i>occupants</i> of the <i>property</i> or an adjoining <i>property</i> so that you would have specialized knowledge of the chemicals and processes used by this type of business?	One parcel is city-owned and one parcel is being donated to clevelop as a park.
4.	Does the purchase price being paid for this <i>property</i> reasonably reflect the fair market value of the <i>property</i> ? If you concluded that there is a difference, have you considered whether the lower purchase price is because contamination is known or believed to be present at the <i>property</i> ?	Will not be purchased as it is a douation.
5.	Are you aware of commonly known or <i>reasonably</i> ascertainable information about the <i>property</i> that would help the <i>environmental professional</i> to identify conditions indicative of releases or threatened releases? For example, as <i>user</i> ,	
	a. Do you know the past uses of the <i>property</i> ?	No
	b. Do you know of specific chemicals that are present or once were present at the <i>property</i> ?	No
	c. Do you know of spills or other chemical releases that have taken place at the <i>property</i> ?	No
6.	Do you know of any environmental cleanups that have taken place at the property?	No
7.	As the user of this ESA, based on your knowledge and experience related to the <i>property</i> , are there any obvious indicators that point to the presence or likely presence of contamination at the <i>property</i> ?	No

APPENDIX II
EDR City Directory, Aerial Photographs, Sanborn Maps, and Topographic Maps
EDR City Directory, Aerial Photographs, Sanborn Maps, and Topographic Maps
EDR City Directory, Aerial Photographs, Sanborn Maps, and Topographic Maps
EDR City Directory, Aerial Photographs, Sanborn Maps, and Topographic Maps
EDR City Directory, Aerial Photographs, Sanborn Maps, and Topographic Maps
EDR City Directory, Aerial Photographs, Sanborn Maps, and Topographic Maps

Keswick Street Park

12136 W. Keswick Street North Hollywood, CA 91605

Inquiry Number: 4707196.5

August 23, 2016

The EDR-City Directory Abstract



TABLE OF CONTENTS

SECTION

Executive Summary

Findings

City Directory Images

Thank you for your business.Please contact EDR at 1-800-352-0050 with any questions or comments.

Disclaimer - Copyright and Trademark Notice

This Report contains certain information obtained from a variety of public and other sources reasonably available to Environmental Data Resources, Inc. It cannot be concluded from this Report that coverage information for the target and surrounding properties does not exist from other sources. NO WARRANTY EXPRESSED OR IMPLIED, IS MADE WHATSOEVER IN CONNECTION WITH THIS REPORT. ENVIRONMENTAL DATA RESOURCES, INC. SPECIFICALLY DISCLAIMS THE MAKING OF ANY SUCH WARRANTIES, INCLUDING WITHOUT LIMITATION, MERCHANTABILITY OR FITNESS FOR A PARTICULAR USE OR PURPOSE. ALL RISK IS ASSUMED BY THE USER. IN NO EVENT SHALL ENVIRONMENTAL DATA RESOURCES, INC. BE LIABLE TO ANYONE, WHETHER ARISING OUT OF ERRORS OR OMISSIONS, NEGLIGENCE, ACCIDENT OR ANY OTHER CAUSE, FOR ANY LOSS OR DAMAGE, INCLUDING. WITHOUT LIMITATION, SPECIAL, INCIDENTAL, CONSEQUENTIAL, OR EXEMPLARY DAMAGES. ANY LIABILITY ON THE PART OF ENVIRONMENTAL DATA RESOURCES, INC. IS STRICTLY LIMITED TO A REFUND OF THE AMOUNT PAID FOR THIS REPORT. Purchaser accepts this Report "AS IS". Any analyses, estimates, ratings, environmental risk levels or risk codes provided in this Report are provided for illustrative purposes only, and are not intended to provide, nor should they be interpreted as providing any facts regarding, or prediction orforecast of, any environmental risk for any property. Only a Phase I Environmental Site Assessment performed by an environmental professional can provide information regarding the environmental risk for any property. Additionally, the information provided in this Report is not to be construed as legal advice.

Copyright 2016 by Environmental Data Resources, Inc. All rights reserved. Reproduction in any media or format, in whole or in part, of any report or map of Environmental Data Resources, Inc. or its affiliates is prohibited without prior written permission.

EDR and its logos (including Sanborn and Sanborn Map) are trademarks of Environmental Data Resources, Inc. or its affiliates. All other trademarks used herein are the property of their respective owners.

EXECUTIVE SUMMARY

DESCRIPTION

Environmental Data Resources, Inc.'s (EDR) City Directory Abstract is a screening tool designed to assist environmental professionals in evaluating potential liability on a target property resulting from past activities. EDR's City Directory Abstract includes a search and abstract of available city directory data. For each address, the directory lists the name of the corresponding occupant at five year intervals.

Business directories including city, cross reference and telephone directories were reviewed, if available, at approximately five year intervals for the years spanning 1920 through 2013. This report compiles information gathered in this review by geocoding the latitude and longitude of properties identified and gathering information about properties within 660 feet of the target property.

A summary of the information obtained is provided in the text of this report.

RESEARCH SUMMARY

The following research sources were consulted in the preparation of this report. An "X" indicates where information was identified in the source and provided in this report.

<u>Year</u>	Source	<u>TP</u>	<u>Adjoining</u>	Text Abstract	Source Image
2013	Cole Information Services	-	Χ	X	-
2008	Cole Information Services	-	X	Χ	-
2006	Haines Company, Inc.	-	X	Χ	-
	Haines Company, Inc.	Χ	X	Χ	-
2004	Haines Company	-	-	-	-
2003	Haines & Company	-	-	-	-
2001	Haines & Company, Inc.	-	X	Χ	-
	Haines & Company, Inc.	Χ	X	X	-
2000	Haines	-	-	-	-
1999	Haines Company	-	-	-	-
1996	GTE	-	-	-	-
1995	Pacific Bell	-	X	X	-
	Pacific Bell	Χ	X	X	-
1992	PACIFIC BELL WHITE PAGES	-	-	-	-
1991	Pacific Bell	-	X	X	-
	Pacific Bell	Χ	X	X	-
1990	Pacific Bell	-	X	X	-
1986	Pacific Bell	-	X	X	-
1985	Pacific Bell	-	X	X	-
	Pacific Bell	Χ	X	X	-
1981	Pacific Telephone	-	X	X	-
1980	Pacific Telephone	-	X	X	-
1976	Pacific Telephone	-	X	X	-
1975	Pacific Telephone	-	Χ	X	-
1972	R. L. Polk & Co.	-	-	-	-

EXECUTIVE SUMMARY

<u>Year</u>	<u>Source</u>	<u>TP</u>	<u>Adjoining</u>	Text Abstract	Source Image
1971	R. L. Polk & Co.	-	-	-	-
1970	Pacific Telephone	-	X	X	-
1969	Pacific Telephone	-	-	-	-
1967	R. L. Polk & Co.	-	-	-	-
1966	Pacific Telephone	-	-	-	-
1965	GTE	-	-	-	-
1964	Pacific Telephone	-	-	-	-
1963	Pacific Telephone	-	-	-	-
1962	Pacific Telephone	-	X	Χ	-
1961	R. L. Polk & Co.	-	-	-	-
1960	Pacific Telephone	-	-	_	-
1958	Pacific Telephone	-	X	Χ	-
1957	Pacific Telephone	-	-	-	-
1956	Pacific Telephone	-	X	Χ	-
1955	R. L. Polk & Co.	-	-	_	-
1954	R. L. Polk & Co.	-	-	-	-
1952	Los Angeles Directory Co.	-	-	-	-
1951	Los Angeles Directory Co.	-	-	-	-
1950	Pacific Telephone	-	X	Χ	-
1949	Los Angeles Directory Co.	-	-	-	-
1948	Associated Telephone Company, Ltd.	-	-	-	-
1947	Pacific Directory Co.	-	-	-	-
1946	Southern California Telephone Co	-	-	_	-
1945	R. L. Polk & Co.	-	-	-	-
1944	R. L. Polk & Co.	-	-	-	-
1942	Los Angeles Directory Co.	-	-	-	-
1940	Los Angeles Directory Co.	-	X	Χ	-
1939	Los Angeles Directory Co.	-	-	_	-
1938	Los Angeles Directory Company Publishers	-	-	-	-
1937	Los Angeles Directory Co.	-	-	_	-
1936	Los Angeles Directory Co.	-	-	_	-
1935	Los Angeles Directory Co.	-	-	_	-
1934	Los Angeles Directory Co.	-	-	-	-
1933	Los Angeles Directory Co.	-	-	-	-
1932	Los Angeles Directory Co.	-	-	_	-
1931	TRIBUNE-NEWS PUBLISHING CO.	-	-	_	-
1930	Los Angeles Directory Co.	-	-	-	-
1929	Los Angeles Directory Co.	-	-	-	-
1928	Los Angeles Directory Co.	-	-	_	-
1927	Los Angeles Directory Co.	-	-	_	-
1926	Los Angeles Directory Co.	-	-	-	-
1925	Los Angeles Directory Co.	-	-	-	-

EXECUTIVE SUMMARY

<u>Year</u>	<u>Source</u>	<u>TP</u>	<u>Adjoining</u>	Text Abstract	Source Image
1924	Los Angeles Directory Co.	-	-	-	-
1923	Los Angeles Directory Co.	-	-	-	-
1921	Los Angeles Directory Co.	-	-	-	-
1920	Los Angeles Directory Co.	_	-	-	-

TARGET PROPERTY INFORMATION

ADDRESS

12136 W. Keswick Street North Hollywood, CA 91605

FINDINGS DETAIL

Target Property research detail.

KESWICK ST

12136 KESWICK ST

<u>Year</u>	<u>Uses</u>	<u>Source</u>
2006	No Current Listing	Haines Company, Inc.
2001	KNIPPLEBERG Robt G	Haines & Company, Inc.
1995	Knippleberg Robt G	Pacific Bell
1991	Knippleberg Robt G	Pacific Bell
1985	Knippleberg Robt G	Pacific Bell

ADJOINING PROPERTY DETAIL

The following Adjoining Property addresses were researched for this report. Detailed findings are provided for each address.

KESWICK ST

12034 KESWICK ST

<u>Year</u>	<u>Uses</u>	<u>Source</u>
2001	xxxx	Haines & Company, Inc.
1980	GUERRERO FERNANDO	Pacific Telephone
1962	KLEIN DON NORTH HOLLYWOOD	Pacific Telephone

12038 KESWICK ST

<u>Year</u>	<u>Uses</u>	<u>Source</u>
2001	xxxx	Haines & Company, Inc.
1980	OCHOA SALOME VAZQUEZ	Pacific Telephone
1975	Atkinson Patricia	Pacific Telephone

12131 KESWICK ST

<u>Year</u>	<u>Uses</u>	<u>Source</u>
2006	SALGADO Maria C	Haines Company, Inc.
	ROSALESJose	Haines Company, Inc.
2001	STRONG Claudine	Haines & Company, Inc.
1995	Strong Claudine V	Pacific Bell
1985	Strong Claudine V	Pacific Bell
1980	STRONG CLAUDINE V	Pacific Telephone
1975	Strong Claudine V	Pacific Telephone

12137 KESWICK ST

<u>Year</u>	<u>Uses</u>	<u>Source</u>
2008	KOJO TRUCKING	Cole Information Services
2006	Vagram	Haines Company, Inc.
	MELKONIAN Dkran	Haines Company, Inc.
	KOPARANYAN	Haines Company, Inc.
2001	KOPARANYAN Lucine	Haines & Company, Inc.
1991	Bastegyan Karapet	Pacific Bell

12142 KESWICK ST

<u>Year</u>	<u>Uses</u>	<u>Source</u>
2006	DIMAIO Terry	Haines Company, Inc.

Page 5 4707196-5

Pacific Telephone

<u>Year</u>	<u>Uses</u>	<u>Source</u>
2006	CASARUBBIAJohn	Haines Company, Inc.
2001	DIMAIO Terry	Haines & Company, Inc.
12143 K	ESWICK ST	
<u>Year</u>	<u>Uses</u>	<u>Source</u>
2006	SMITH Stephen	Haines Company, Inc.
2001	XXXX	Haines & Company, Inc.
1985	Smith Richard D	Pacific Bell
1980	SMITH RICHARD D NORTH HOLLYWOOD	Pacific Telephone
1975	Smith Richard D	Pacific Telephone
12149 K	ESWICK ST	
<u>Year</u>	<u>Uses</u>	<u>Source</u>
2006	KIRNBERGERJohn	Haines Company, Inc.
2001	KIRNBERGER John	Haines & Company, Inc.
1991	Kirnberger John	Pacific Bell
1975	Hinson David	Pacific Telephone
12152 K	ESWICK ST	
12102 1		
<u>Year</u>	<u>Uses</u>	<u>Source</u>
		Source Haines Company, Inc.
<u>Year</u>	<u>Uses</u>	
<u>Year</u> 2006	<u>Uses</u> o ALVARADOJuan M	Haines Company, Inc.
<u>Year</u> 2006 2001	<u>Uses</u> o ALVARADOJuan M ALVARADO Juan M	Haines Company, Inc. Haines & Company, Inc.
<u>Year</u> 2006 2001 1995	<u>Uses</u> o ALVARADOJuan M ALVARADO Juan M Jason & Shelli Gale	Haines Company, Inc. Haines & Company, Inc. Pacific Bell
<u>Year</u> 2006 2001 1995	Uses o ALVARADOJuan M ALVARADO Juan M Jason & Shelli Gale HOTAI KAZUMI	Haines Company, Inc. Haines & Company, Inc. Pacific Bell Pacific Telephone
Year 2006 2001 1995 1980	Uses o ALVARADOJuan M ALVARADO Juan M Jason & Shelli Gale HOTAI KAZUMI HOTAI KAZUMI	Haines Company, Inc. Haines & Company, Inc. Pacific Bell Pacific Telephone Pacific Telephone
Year 2006 2001 1995 1980	Uses o ALVARADOJuan M ALVARADO Juan M Jason & Shelli Gale HOTAI KAZUMI HOTAI KAZUMI SEYBERT LEON R	Haines Company, Inc. Haines & Company, Inc. Pacific Bell Pacific Telephone Pacific Telephone Pacific Telephone
Year 2006 2001 1995 1980	Uses o ALVARADOJuan M ALVARADO Juan M Jason & Shelli Gale HOTAI KAZUMI HOTAI KAZUMI SEYBERT LEON R SEYBERT LEON R	Haines Company, Inc. Haines & Company, Inc. Pacific Bell Pacific Telephone Pacific Telephone Pacific Telephone Pacific Telephone
Year 2006 2001 1995 1980 1970 1962 1956	Uses o ALVARADOJuan M ALVARADO Juan M Jason & Shelli Gale HOTAI KAZUMI HOTAI KAZUMI SEYBERT LEON R SEYBERT LEON R GERLOFF MILTON	Haines Company, Inc. Haines & Company, Inc. Pacific Bell Pacific Telephone Pacific Telephone Pacific Telephone Pacific Telephone Pacific Telephone Pacific Telephone
Year 2006 2001 1995 1980 1970 1962 1956	Uses o ALVARADOJuan M ALVARADO Juan M Jason & Shelli Gale HOTAI KAZUMI HOTAI KAZUMI SEYBERT LEON R SEYBERT LEON R GERLOFF MILTON	Haines Company, Inc. Haines & Company, Inc. Pacific Bell Pacific Telephone Pacific Telephone Pacific Telephone Pacific Telephone Pacific Telephone Pacific Telephone
Year 2006 2001 1995 1980 1970 1962 1956 12155 K	Uses o ALVARADOJuan M ALVARADO Juan M Jason & Shelli Gale HOTAI KAZUMI HOTAI KAZUMI SEYBERT LEON R SEYBERT LEON R GERLOFF MILTON GERLOFF MILTON	Haines Company, Inc. Haines & Company, Inc. Pacific Bell Pacific Telephone
Year 2006 2001 1995 1980 1970 1962 1956 12155 K Year	Uses o ALVARADOJuan M ALVARADO Juan M Jason & Shelli Gale HOTAI KAZUMI HOTAI KAZUMI SEYBERT LEON R SEYBERT LEON R GERLOFF MILTON GERLOFF MILTON KESWICK ST Uses	Haines Company, Inc. Haines & Company, Inc. Pacific Bell Pacific Telephone
Year 2006 2001 1995 1980 1970 1962 1956 12155 K Year 2006	Uses o ALVARADOJuan M ALVARADO Juan M Jason & Shelli Gale HOTAI KAZUMI HOTAI KAZUMI SEYBERT LEON R SEYBERT LEON R GERLOFF MILTON GERLOFF MILTON GERLOFF MILTON GESWICK ST Uses a BOYADZHYAN Levan	Haines Company, Inc. Haines & Company, Inc. Pacific Bell Pacific Telephone

1975

Presley Joe Allen

12156 KESWICK ST

<u>Year</u>	<u>Uses</u>	<u>Source</u>
2006	MOHwan	Haines Company, Inc.
1975	Mc Carthy Thomas Photography	Pacific Telephone
	Mc Carthy Thos W	Pacific Telephone

12160 KESWICK ST

<u> Year</u>	<u>Uses</u>	Source
2006	SAKOPYAN Helen	Haines Company, Inc.
2001	AKOPYAN Mesrop	Haines & Company, Inc.

12167 KESWICK ST

<u>Year</u>	<u>Uses</u>	<u>Source</u>
2006	CONTRERAS Claudia	Haines Company, Inc.
	CANASJose 00 a	Haines Company, Inc.
2001	LOOTENS David	Haines & Company, Inc.
1985	Garabet Osanna	Pacific Bell
1980	CLARKE THOS E	Pacific Telephone
1975	Jackson T L	Pacific Telephone

12175 KESWICK ST

<u>Year</u>	<u>Uses</u>	<u>Source</u>
2006	ELLEMENT Basil	Haines Company, Inc.
2001	ELLEMENT Basil	Haines & Company, Inc.
1995	Ellement Basil	Pacific Bell
1991	Ellen D	Pacific Bell
	Ellen Angie	Pacific Bell
	Ellement Basil	Pacific Bell
1985	Eliement Basil	Pacific Bell
1980	ELLEMENT BASIL	Pacific Telephone
1975	Ellement Basil	Pacific Telephone

12181 KESWICK ST

<u>Year</u>	<u>Uses</u>	<u>Source</u>
2006	VARDANYANArur	Haines Company, Inc.

LAUREL CANYON BLVD

7588 LAUREL CANYON BLVD

<u>Year</u>	<u>Uses</u>	<u>Source</u>
1995	Laurel Village Apartments	Pacific Bell

7600 LAUREL CANYON BLVD

<u>Year</u>	<u>Uses</u>	<u>Source</u>
2013	DIAMOND AUTO PARTS	Cole Information Services
	GOPEZ CORPORATION	Cole Information Services
2008	DIAMOND AUTO PARTS	Cole Information Services
	GOPEZ CORP	Cole Information Services
2006	DIAMONDALITO	Haines Company, Inc.
	PARTS GOPEZ	Haines Company, Inc.
	CORPORATION	Haines Company, Inc.
2001	L & M FOREIGN & DOMESTIC AUTO PRTS	Haines & Company, Inc.
1995	L & M Foreign & Domestic Auto Parts	Pacific Bell
1991	Bades Bowling Billiard Supply	Pacific Bell
	Calif Bowling Supply	Pacific Bell
	Calif Brand Flavors	Pacific Bell
	Main Store & Corp Office	Pacific Bell
	Domestic Parts	Pacific Bell
	Foreign Parts	Pacific Bell
1985	La Crescenta Store	Pacific Bell
	North Hollywood Stores Main Store & Corp Offices	Pacific Bell
	Domestic Parts	Pacific Bell
	Domestic Parts	Pacific Bell
	Foreign Parts	Pacific Bell
	Foreign Parts	Pacific Bell
1980	RED TOP CAB CO	Pacific Telephone
	RED TOP CAR	Pacific Telephone
	SPEEDY CAB COMPANY	Pacific Telephone
	SPEEDY CAB CO	Pacific Telephone
	SPEEDY CAB SERVICE	Pacific Telephone
1975	Laurel Canyon Bl & Saticoy	Pacific Telephone
1962	WEGHORST FLYING A SERV	Pacific Telephone
	WEGHORST SERV SERV STN	Pacific Telephone
1956	WEGHORST & SON SERV STN	Pacific Telephone
1950	FREEMAN S SERV STN	Pacific Telephone
	FREEMAN S SERV STN	Pacific Telephone

7601 LAUREL CANYON BLVD

<u>Year</u>	<u>Uses</u>	<u>Source</u>
2013	AUTOZONE	Cole Information Services

<u>Year</u>	<u>Uses</u>	<u>Source</u>
2008	AUTOZONE INC	Cole Information Services
	NORTH HOLLYWOOD AUTO ZONE	Cole Information Services
2001	AUTOZONE	Haines & Company, Inc.

7610 LAUREL CANYON BLVD

<u>Year</u>	<u>Uses</u>	<u>Source</u>
2001	xxxx	Haines & Company, Inc.
1980	MAC S GARAGE	Pacific Telephone
1970	MAC S GARAGE	Pacific Telephone
	MAC S GARAGE	Pacific Telephone
1962	MAC S GARAGE	Pacific Telephone
1956	ROGERS BROS AUTOMOTIVE SERV	Pacific Telephone
1950	EDS GARAGE	Pacific Telephone
	EDS GARAGE	Pacific Telephone

7613 LAUREL CANYON BLVD

<u>Year</u>	<u>Uses</u>	<u>Source</u>
2013	AVILEZ TRAVEL AGENCY	Cole Information Services
2008	AVILEZ TRAVEL AGENCY	Cole Information Services
2006	AVILEZ TRAVFL	Haines Company, Inc.
	AVILEZTRAVEL	Haines Company, Inc.
	AGENCY	Haines Company, Inc.
2001	AVILEZ TRAVEL AGENCY	Haines & Company, Inc.

7620 LAUREL CANYON BLVD

<u>Year</u>	<u>Uses</u>	<u>Source</u>
1980	EL CONEGO TACOS	Pacific Telephone
1970	KATER IN SANDWICH SHOPPE	Pacific Telephone
	KATER IN SANDWICH SHOPPE	Pacific Telephone
1962	KATER IN SANDWICH SHOPPE	Pacific Telephone
1956	COLONIAL COFFEE SHOP	Pacific Telephone

7621 LAUREL CANYON BLVD

<u>Year</u>	<u>Uses</u>	<u>Source</u>
2001	XXXX	Haines & Company, Inc.
1980	MOREY JOHN E	Pacific Telephone
1970	MOREY GLORIA	Pacific Telephone
	MOREY GLORIA	Pacific Telephone
1962	SIMPSON GLORIA G	Pacific Telephone

7627 LAUREL CANYON BLVD

<u>Year</u>	<u>Uses</u>	<u>Source</u>
2006	APARTMENTS AGUIRRE Rudy	Haines Company, Inc.
	ALVARADO Maria 818 759 5517e	Haines Company, Inc.
	Teres CANDIDO Elizabeth	Haines Company, Inc.
	CARDENTII Rtardo	Haines Company, Inc.
	CARRETERO Maria	Haines Company, Inc.
	CUEVAS Reyna	Haines Company, Inc.
	DIAZ Georgina	Haines Company, Inc.
	ELIAS Gloria	Haines Company, Inc.
	HERNANDr Z Nelson	Haines Company, Inc.
	JAIMES German 81 8 7 B	Haines Company, Inc.
	LOPEZ Sonia	Haines Company, Inc.
	MARTINEZ Lorenzo 818 765 4236e	Haines Company, Inc.
	MONJE Maria	Haines Company, Inc.
	PEREZJos Luis	Haines Company, Inc.
	RABANALES Hilda 818 764 2546e	Haines Company, Inc.
	REYES Jorge 818 764 B	Haines Company, Inc.
	RODR 16 UEZ Jesus 81 8 765 0059 B	Haines Company, Inc.
	SANCHEZ Julio 818 503 8 B	Haines Company, Inc.
	SAUCEDO Gkxria	Haines Company, Inc.
	SERRANOAnnando	Haines Company, Inc.
	TAPIA Femando 818 B 392	Haines Company, Inc.
	VIDURRAZAGA Fredl	Haines Company, Inc.
	REYES Jorge 818 764 B	Haines Company, Inc.
2001	APARTMENTS	Haines & Company, Inc.
	CARDENTTI Jorge	Haines & Company, Inc.
	CONTRERAS Aracely F	Haines & Company, Inc.
	CORALES Frnandz Dalia C	Haines & Company, Inc.
	FLORES B	Haines & Company, Inc.
	MENDEZ Ruben	Haines & Company, Inc.
	PERRY Roger A	Haines & Company, Inc.
	RAMIREZ Pablo	Haines & Company, Inc.
	SANTOS Natividad I	Haines & Company, Inc.
1995	Barragan Rafael	Pacific Bell
	Celestino Jose	Pacific Bell
	Gonzalez Rudolfo	Pacific Bell
	Salinas Avish	Pacific Bell
1991	Briseno Carlos	Pacific Bell

<u>Year</u>	<u>Uses</u>	<u>Source</u>
1991	Figueroa Nenel	Pacific Bell
	Gonzalez Rudolfo	Pacific Bell
	Hernandez Luis	Pacific Bell
	Melgar O	Pacific Bell
	Meza Jose Sebastan	Pacific Bell
	Meza Josefina	Pacific Bell
	Murillo Martha	Pacific Bell
	Railing Deborah	Pacific Bell
	Ramirer Martha E	Pacific Bell
	Ramirez Martin	Pacific Bell
	Ramos Maria Antonia	Pacific Bell
	Rodriguez Marcial	Pacific Bell
	Rodriguez Marciano	Pacific Bell
	Va Ules Victor	Pacific Bell
	Davila Lillian	Pacific Bell
1985	Binkley Thos W	Pacific Bell
	Binkley Toni Ann	Pacific Bell
1980	BINKLEY THOS W	Pacific Telephone
	BINKLEY THOS W	Pacific Telephone
1962	BURGMEIER FRANK L	Pacific Telephone

7630 LAUREL CANYON BLVD

<u>Year</u>	<u>Uses</u>	<u>Source</u>
2013	CARLITO CONSTRUCTION	Cole Information Services
2006	APARTMENTS ARROYO Rosa Acida	Haines Company, Inc.
	BARILLAS Sergio	Haines Company, Inc.
	CARLITO 81 8 T	Haines Company, Inc.
	CONSTRUCTION CASTRO Will	Haines Company, Inc.
	ITURBEB	Haines Company, Inc.
	LEIVA Dilda 818 W	Haines Company, Inc.
	MARTINEZ Eddie	Haines Company, Inc.
	MARTINE 2 Fellpe	Haines Company, Inc.
	MELENDEZC	Haines Company, Inc.
	MORENO Watero	Haines Company, Inc.
	RICO Rocio 818 W	Haines Company, Inc.
	RUIZ Guillermo	Haines Company, Inc.
	VALENCIA Ignacio	Haines Company, Inc.
	VALENZUELA Digna	Haines Company, Inc.
	VALENCIA Ignacio	Haines Company, Inc.

<u>Year</u>	<u>Uses</u>	<u>Source</u>
2001	BRENDEL Rainer	Haines & Company, Inc.
1985	Ramos Fidencio	Pacific Bell
1970	CLARKE C A	Pacific Telephone
	CLARKE C A	Pacific Telephone
1962	CLARKE C A	Pacific Telephone
1956	CLARKE C A	Pacific Telephone

7631 LAUREL CANYON BLVD

7631 LA	UREL CANYON BLVD	
<u>Year</u>	<u>Uses</u>	<u>Source</u>
2006	APARTMENTS	Haines Company, Inc.
	CARDENASAbel	Haines Company, Inc.
	CHAVEZ Adriana	Haines Company, Inc.
	GALLARDO Jesus	Haines Company, Inc.
	GAMEZ Susan	Haines Company, Inc.
	INIGUEZJesus 818 7 B	Haines Company, Inc.
	MART 1 NEZ Yuria 818 503 7 T	Haines Company, Inc.
	MARTIR Ana R	Haines Company, Inc.
	MENDOZA	Haines Company, Inc.
	Christopher	Haines Company, Inc.
	MORALES Lucero	Haines Company, Inc.
	TAPIA Reynalda	Haines Company, Inc.
	TORRES Ana	Haines Company, Inc.
	TAPIA Reynalda	Haines Company, Inc.
2001	APARTMENTS	Haines & Company, Inc.
	CARDENAS Abel	Haines & Company, Inc.
	CEJA Jaime	Haines & Company, Inc.
	CEJA Jaime	Haines & Company, Inc.
	COLEMAN Richard	Haines & Company, Inc.
	INIGUEZ Jesus	Haines & Company, Inc.
	MARTIR Ana R	Haines & Company, Inc.
	RAYA Adan	Haines & Company, Inc.
	TAPIA Reynalda	Haines & Company, Inc.
1995	Coleman Richard	Pacific Bell
	Garcia Alejandro	Pacific Bell
	Saravia Elmer	Pacific Bell
1991	Coleman Richard	Pacific Bell
	Del Orbe Ana	Pacific Bell
	Delorean Dean	Pacific Bell
	Majano Divelina L	Pacific Bell

<u>Year</u>	<u>Uses</u>	<u>Source</u>
1991	Raya Adan	Pacific Bell
	Raya Alicia	Pacific Bell
	Raya Antonio	Pacific Bell
	Rodriguez Maria Lourdes	Pacific Bell
	Rodriguez Maria Luisa	Pacific Bell
1985	Asili F D	Pacific Bell
	Beebe Richard	Pacific Bell
	Beebe Stephen	Pacific Bell
	Coleman Richard	Pacific Bell
	Frang Robt & David	Pacific Bell
	Medina Rene	Pacific Bell
	Medina Roberto	Pacific Bell
	Norgaard H M	Pacific Bell
1980	ROMERO JOEL NORTH HOLLYWOOD	Pacific Telephone
	STEMP F D	Pacific Telephone
	VAN HUIZUM M	Pacific Telephone
	VELARDE MICHAEL L	Pacific Telephone
	BEEBE RICHARD	Pacific Telephone
	CAMMACHO VINCENT S	Pacific Telephone
	COLEMAN RICHARD	Pacific Telephone
	GALLEGOS EDDIE J	Pacific Telephone
	GARDNER BILL	Pacific Telephone
	HORAN E L	Pacific Telephone
	MACERO B	Pacific Telephone
	NORGAARD H M	Pacific Telephone
1975	Casey Marjorie J	Pacific Telephone
	Christie Sue Anne	Pacific Telephone
	Lee Chong	Pacific Telephone
	Martinez Wil	Pacific Telephone
	Power Douglas R	Pacific Telephone
	Presley Troy R	Pacific Telephone
	Waldron K	Pacific Telephone
1970	FORHAN CHARMAINE M	Pacific Telephone
	HARPER RALPH	Pacific Telephone
	HOLLAND JERRY	Pacific Telephone
	MAIER GEORGE E	Pacific Telephone
	MARROS GEO	Pacific Telephone
	MATTOX J E	Pacific Telephone

<u>Year</u>	<u>Uses</u>	<u>Source</u>
1970	MAURER J M	Pacific Telephone
	MILLER ROBERTA	Pacific Telephone
	PAPSTEIN S	Pacific Telephone
	PEARL SARAH	Pacific Telephone
	POLANSKY DANL	Pacific Telephone
	RIPPENGALE WM P	Pacific Telephone
	RYAN HAROLD T	Pacific Telephone
	STEPHENS E M	Pacific Telephone
	TRUESDALE EDW F	Pacific Telephone
	MILLER ROBERTA	Pacific Telephone
	PAPSTEIN S	Pacific Telephone
	PEARL SARAH	Pacific Telephone
	POLANSKY DANL	Pacific Telephone
	RIPPENGALE WM P	Pacific Telephone
	RYAN HAROLD T	Pacific Telephone
	STEPHENS E M	Pacific Telephone
	TRUESDALE EDW F	Pacific Telephone
	FORHAN CHARMAINE M	Pacific Telephone
	HARPER RALPH	Pacific Telephone
	HOLLAND JERRY	Pacific Telephone
	MAIER GEORGE E	Pacific Telephone
	MARROS GEO	Pacific Telephone
	MATTOX J E	Pacific Telephone
	MAURER J M	Pacific Telephone
1962	ANNIS SAML	Pacific Telephone
	ATWOOD CHAS	Pacific Telephone
	BROWN VIRGIE C	Pacific Telephone
	CHRISTIE THOS J	Pacific Telephone
	CROWLEY THOS N	Pacific Telephone
	DALY BURT	Pacific Telephone
	DI VITTORIO CONCETTA	Pacific Telephone
	HARALSON HUGH	Pacific Telephone
	KENT ARTHUR V	Pacific Telephone
	MITCHELL CHAS	Pacific Telephone
	SUSFALK JOS	Pacific Telephone
	TESTA DANL J	Pacific Telephone

7638 LAUREL CANYON BLVD

<u>Ye</u>	<u>ear</u>	<u>Uses</u>	<u>Source</u>
19	70	TAYLOR ORTIS L	Pacific Telephone
		TAYLOR ORTIS L	Pacific Telephone
19	56	DE VILLE ENGINEERING CONSTRUCTION CO	Pacific Telephone
19	50	NUTTALL CLIFFORD R	Pacific Telephone
		NUTTALL CLIFFORD R	Pacific Telephone

7640 LAUREL CANYON BLVD

7640 LA	UREL CANYON BLVD	
<u>Year</u>	<u>Uses</u>	<u>Source</u>
2006	CLINIA MEDICA SAN	Haines Company, Inc.
	MIGUEL	Haines Company, Inc.
	APARTMENTS	Haines Company, Inc.
	ERAZO Miguel A	Haines Company, Inc.
	FRANCO Roger	Haines Company, Inc.
	HAYES Terms	Haines Company, Inc.
	HILTON Rae	Haines Company, Inc.
	ORTEGA Caios Juan	Haines Company, Inc.
	ROCHA Valerio	Haines Company, Inc.
	ROCHA Valerio	Haines Company, Inc.
2001	FRANCO Roger	Haines & Company, Inc.
	HURTADO Vicente	Haines & Company, Inc.
	IEZZA Franco	Haines & Company, Inc.
	LANDEROS Odilon	Haines & Company, Inc.
	MARMOLEJO Alfredo	Haines & Company, Inc.
	REYNOSO Wendy	Haines & Company, Inc.
	ROCHA Valerio	Haines & Company, Inc.
	APARTMENTS	Haines & Company, Inc.
	CRUZ Juan B	Haines & Company, Inc.
	DEGIDIO Rosa	Haines & Company, Inc.
	DIUN AI	Haines & Company, Inc.
	ERAZO Miguel A	Haines & Company, Inc.
1995	Cartez Adrian	Pacific Bell
	Diun Al	Pacific Bell
	Garzon Tomas	Pacific Bell
	Reyes Cristobal	Pacific Bell
	Rocha Valeria	Pacific Bell
1991	Beltran Araceli	Pacific Bell
	Diun Al	Pacific Bell

<u>Year</u>	<u>Uses</u>	<u>Source</u>
1991	Diute J	Pacific Bell
	Fox PM	Pacific Bell
	Pocasangre Griselda	Pacific Bell
	Reyes V	Pacific Bell
	Reyes Veronica	Pacific Bell
	Reyes Veronica	Pacific Bell
	Garzon Tomas	Pacific Bell
1985	Goldsberry Jas	Pacific Bell
	Goldsberry M	Pacific Bell
	Habzansky John Michael	Pacific Bell
	Hacche W G	Pacific Bell
	Carter Dru	Pacific Bell
	Diun Al	Pacific Bell
	Fox P M	Pacific Bell
	Jenkins Edw T	Pacific Bell
	Ludwig R	Pacific Bell
	Moore BI C	Pacific Bell
	Pedraza Roaslind & Alfonso	Pacific Bell
	Santos Robin	Pacific Bell
1980	DIUN AL	Pacific Telephone
	EMMONS ROBT	Pacific Telephone
	GREGG O	Pacific Telephone
	HABZANSKY JOHN MICHAEL	Pacific Telephone
	HAISLIP ALICE	Pacific Telephone
	JENKINS EDW T	Pacific Telephone
	LUDWIG R	Pacific Telephone
	MOORE B C	Pacific Telephone
	PURSER BRODLE & SHARON	Pacific Telephone
	RACELIS M	Pacific Telephone
	WARE RAY	Pacific Telephone
1975	Christopher Gary M	Pacific Telephone
	FIGURETTES RUTH JUNGE	Pacific Telephone
	Ludwig R	Pacific Telephone
	Stockle Thos E	Pacific Telephone
	Westbrook Ronald	Pacific Telephone
	Williams David A	Pacific Telephone
1970	MILLER RICHARD	Pacific Telephone
	MILLER RICHARD	Pacific Telephone

7645 LAUREL CANYON BLVD

<u>Year</u>	<u>Uses</u>	<u>Source</u>
2006	APARTMENTS	Haines Company, Inc.
	CAMACHO Madia 818 9 B	Haines Company, Inc.
	LOPEZ Maria	Haines Company, Inc.
	MARQUEZ Sergio	Haines Company, Inc.
	MENDEZJa Ime 818 255&3923e	Haines Company, Inc.
	MONGE Madsa	Haines Company, Inc.
	ORTEGA Ictor	Haines Company, Inc.
	Manuel	Haines Company, Inc.
	PALOMAR Francisco	Haines Company, Inc.
	PISANA Consuelo	Haines Company, Inc.
	SARABIA Ullses	Haines Company, Inc.
	TREMINIO Cdislna	Haines Company, Inc.
	VALADES Juan	Haines Company, Inc.
	VAZQUEZ Ruben	Haines Company, Inc.
	VILLAPANDO E	Haines Company, Inc.
	VILLAPANDO E	Haines Company, Inc.
2001	APARTMENTS	Haines & Company, Inc.
	BARRIOS Diana J	Haines & Company, Inc.
	ESCOBAR Sergio A	Haines & Company, Inc.
	MINA Sonia M	Haines & Company, Inc.
	ORBE Gerardo	Haines & Company, Inc.
	PEREZ Jose Luis	Haines & Company, Inc.
	VILLAPANDO E	Haines & Company, Inc.
1991	Chavez Salvador	Pacific Bell
	Cortez Martha	Pacific Bell
	Cortez Rafael	Pacific Bell
	Cortez Ralph S Fer	Pacific Bell
	Elghouleh Mohyieddin	Pacific Bell
	Flares R Antonia	Pacific Bell
	Flares RC	Pacific Bell
	Flares RE & ME	Pacific Bell
	Flores RE & ME	Pacific Bell
	Ramirez Jorge	Pacific Bell
1985	Gutierrez Tony	Pacific Bell
	Kim Jong T	Pacific Bell
	Lee Chung Hyo	Pacific Bell
	Mercado I	Pacific Bell

<u>Year</u>	<u>Uses</u>	Source
1985	Minster Irv & Jane	Pacific Bell
	Minster Ken & Sam	Pacific Bell
1980	BOYCE N	Pacific Telephone
	BURGMEIER VONE	Pacific Telephone
	CHAVIRA JUAN CAMPOS	Pacific Telephone
	LEE CHUNG HYO	Pacific Telephone
	OH HEUNG SUP	Pacific Telephone
	SCHOW EDITH	Pacific Telephone
	STANSBURY D M	Pacific Telephone
	THIELEN S M	Pacific Telephone
1975	Day Geo H	Pacific Telephone
	Le Flore Catherine	Pacific Telephone
	Le Flore Jos	Pacific Telephone
1970	BURGMEIER YONE	Pacific Telephone
	COLE JACK	Pacific Telephone
	DIAZ CASTOR	Pacific Telephone
	DIAZ MARIA	Pacific Telephone
	JOHANSEN ROY T	Pacific Telephone
	JOHNSON RONALD T	Pacific Telephone
	KINGERY LEWIS F 645	Pacific Telephone
	KURTZ T GEO	Pacific Telephone
	STEUART GERARD J	Pacific Telephone
	SURDEZ EUGENE E	Pacific Telephone
	THORE LOUISE A	Pacific Telephone
	WHITTEMORE KATHY	Pacific Telephone
	WHITTEMORE PATI	Pacific Telephone
	WILLIAMS E M	Pacific Telephone
	BURGMEIER YONE	Pacific Telephone
	COLE JACK	Pacific Telephone
	DIAZ CASTOR	Pacific Telephone
	DIAZ MARIA	Pacific Telephone
	JOHANSEN ROY T	Pacific Telephone
	JOHNSON RONALD T	Pacific Telephone
	KINGERY LEWIS F 645	Pacific Telephone
	KURTZ T GEO	Pacific Telephone
	STEUART GERARD J	Pacific Telephone
	SURDEZ EUGENE E	Pacific Telephone
	THORE LOUISE A	Pacific Telephone

<u>Year</u>	<u>Uses</u>	<u>Source</u>
1970	WHITTEMORE KATHY	Pacific Telephone
	WHITTEMORE PATI	Pacific Telephone
	WILLIAMS E M	Pacific Telephone
1962	SIVERLING ROY E DR	Pacific Telephone
1956	TIMPE H F DR	Pacific Telephone
	TIMPE MARY MRS	Pacific Telephone
1950	TIMPE HENRY R	Pacific Telephone
	TIMPE HENRY R	Pacific Telephone

7646 LAUREL CANYON BLVD

<u>Year</u>	<u>Uses</u>	<u>Source</u>
2001	GARVIN Thomas	Haines & Company, Inc.
	JONES Jeffrev H	Haines & Company, Inc.

7651 LAUREL CANYON BLVD

<u>Year</u>	<u>Uses</u>	<u>Source</u>
2013	7651 LAUREL CANYON BOULEVARD LLC	Cole Information Services
2001	XXXX	Haines & Company, Inc.
1980	BECKER GEO E	Pacific Telephone
	WILLIAMS S M	Pacific Telephone
1962	SPECIALIZED SPRINKLER SERVICE	Pacific Telephone
	GARDNER THOS S	Pacific Telephone
1956	THORE LOUISE A	Pacific Telephone
	THORE CHAS A	Pacific Telephone
1950	THORE LOUISE A R	Pacific Telephone
	THORE LOUISE A R	Pacific Telephone

7654 LAUREL CANYON BLVD

<u>Year</u>	<u>Uses</u>	<u>Source</u>
2013	C L ENTERPRISES	Cole Information Services
	LAUREL APARTMENTS	Cole Information Services
2008	LAUREL APARTMENTS	Cole Information Services
2006	MATA Conc apclon	Haines Company, Inc.
	MONGE Emilia	Haines Company, Inc.
	MORALES Zeferino A	Haines Company, Inc.
	NAVARRO Bealris	Haines Company, Inc.
	PARRA Jose L	Haines Company, Inc.
	PEREZ Jose J	Haines Company, Inc.
	PEREZ Mods	Haines Company, Inc.

<u>Year</u>	<u>Uses</u>	<u>Source</u>
2006	PORTILLO Jose	Haines Company, Inc.
	11 RAMOS Maria	Haines Company, Inc.
	SALAZAR Jose	Haines Company, Inc.
	SANCHEZ GIlbero	Haines Company, Inc.
	SMNCHEZ Madiano	Haines Company, Inc.
	SANCHEZ Noe	Haines Company, Inc.
	SIXTO Maria	Haines Company, Inc.
	TORRES Laura	Haines Company, Inc.
	VASQUEZ Javier	Haines Company, Inc.
	VENTURA Eduardo	Haines Company, Inc.
	VILLALTA Juan	Haines Company, Inc.
	VILLANUEVAJuan	Haines Company, Inc.
	LAUREL APTS	Haines Company, Inc.
	6 AGUSTIN Madia	Haines Company, Inc.
	MNDRADE Guadalupe 818 B 255	Haines Company, Inc.
	ARANDA Nohem I	Haines Company, Inc.
	BARBOSA Karen	Haines Company, Inc.
	CORDON Belisadio	Haines Company, Inc.
	DIAZHugo Cesar	Haines Company, Inc.
	B GARCIA Nabor	Haines Company, Inc.
	GARCIA Ramon	Haines Company, Inc.
	GONZALEZ Maximino	Haines Company, Inc.
	HERNANDEZ Nahum	Haines Company, Inc.
	HERRERA Olga 818 B 764 0368e	Haines Company, Inc.
	JAUREGUI Noel	Haines Company, Inc.
	LAUREL	Haines Company, Inc.
	LOERA Jesus	Haines Company, Inc.
	LOPEZ Affon o	Haines Company, Inc.
	LUCAS Maribel 818 764 746 S	Haines Company, Inc.
	LUGO Wendy	Haines Company, Inc.
2001	LAUREL APTS	Haines & Company, Inc.
	AGUILAR Pedro	Haines & Company, Inc.
	ARCEO Dioselina	Haines & Company, Inc.
	AVILLANO Marcos	Haines & Company, Inc.
	DANESTA Elvira	Haines & Company, Inc.
	ESCOBEDO Rene	Haines & Company, Inc.
	FAUSTO Carlos	Haines & Company, Inc.
	FELIX Maria	Haines & Company, Inc.

<u>Year</u>	<u>Uses</u>	<u>Source</u>
2001	GONZALEZ Marcelino	Haines & Company, Inc.
	GONZALEZ Maximino	Haines & Company, Inc.
	HALL Mickey	Haines & Company, Inc.
	HERNANDEZ Ester	Haines & Company, Inc.
	HERRERA Guadalupe	Haines & Company, Inc.
	LAUREL APARTMENTS	Haines & Company, Inc.
	LY Duong	Haines & Company, Inc.
	MATHIEU Larell	Haines & Company, Inc.
	MIJARES Laura	Haines & Company, Inc.
	MORENO Carlos	Haines & Company, Inc.
	MORENO Carlosd	Haines & Company, Inc.
	PEREZ Luis Manuel	Haines & Company, Inc.
	RAMIREZ M	Haines & Company, Inc.
	ZEPEDA Carmen Elena	Haines & Company, Inc.
1995	Birch Claude	Pacific Bell
	Del Cud Eva Maritna	Pacific Bell
	Garcia Victor	Pacific Bell
	L Ducero Christina L	Pacific Bell
	Paz Catalina	Pacific Bell
1991	Amani Mohammad	Pacific Bell
	Amarii S Mahran	Pacific Bell
	Barragan Gloria	Pacific Bell
	Barragan Guadalupe	Pacific Bell
	Barragan J:	Pacific Bell
	Barragan Jaime Sepulveda	Pacific Bell
	Casillas Jose	Pacific Bell
	Castanon Severino	Pacific Bell
	Castanzo D Msn His	Pacific Bell
	Ceron Jose	Pacific Bell
	Ceron Maria Marta	Pacific Bell
	Duron Araisa Demetro	Pacific Bell
	Echeverria Arianna	Pacific Bell
	Echeverria E	Pacific Bell
	:Gallardo Jesus R	Pacific Bell
	Guzman Otoniel	Pacific Bell
	Hernandez Irene	Pacific Bell
	Hemandez Iris Marlene	Pacific Bell
	Lee Robert Arthur	Pacific Bell

<u>Year</u>	<u>Uses</u>	<u>Source</u>
1991	Lopez Antonio	Pacific Bell
	Medina Ruben	Pacific Bell
	Menedez Paulino	Pacific Bell
	Menedjian Harry	Pacific Bell
	Menedjyan O	Pacific Bell
	Menefee B	Pacific Bell
	Ruiz Jose Omar	Pacific Bell
1962	TAGGART PERCY D	Pacific Telephone
1956	TAGGART PERCY D R	Pacific Telephone
1950	TAGGART PERCY D R	Pacific Telephone
	TAGGART PERCY D R	Pacific Telephone

7656 LAUREL CANYON BLVD

<u>Year</u>	<u>Uses</u>	<u>Source</u>

1940 KING DONALD C (O) Los Angeles Directory Co.

7661 LAUREL CANYON BLVD

<u>Year</u>	<u>Uses</u>	<u>Source</u>
2001	KNIPPELBERG Robert	Haines & Company, Inc.
1980	HARMAN CLAUDE B	Pacific Telephone
1970	HARMAN CLAUDE B	Pacific Telephone
	HARMAN CLAUDE B	Pacific Telephone

7700 LAUREL CANYON BLVD

<u>Year</u>	<u>Uses</u>	<u>Source</u>
2006	DEMILLE Horace W	Haines Company, Inc.
2001	DEMILLE Horace W	Haines & Company, Inc.
1991	De Mille Horace W	Pacific Bell
	De Mile ML	Pacific Bell
1985	De Mille Horace W	Pacific Bell
1980	DE MILLE HORACE W	Pacific Telephone
1970	DE MILLE HORACE W	Pacific Telephone
	DE MILLE HORACE W	Pacific Telephone
1962	DE MILLE HORACE W	Pacific Telephone

7701 LAUREL CANYON BLVD

<u>Year</u>	<u>Uses</u>	<u>Source</u>
2006	APARTMENTS ALONZO Jorge A	Haines Company, Inc.
	AVII ASalvador	Haines Company, Inc.
	BARAJAS Pablo	Haines Company, Inc.

<u>Year</u>	<u>Uses</u>	Source
2006	BETZ Naeeh	Haines Company, Inc.
	CHINCHIA Francisco	Haines Company, Inc.
	DIAZ Jose	Haines Company, Inc.
	FLORES Adolfo	Haines Company, Inc.
	INOSTROS Juan	Haines Company, Inc.
	JIMENEZ Efrain	Haines Company, Inc.
	MORENO Anita	Haines Company, Inc.
	MORENO Arturo	Haines Company, Inc.
	RUBEN Montoya	Haines Company, Inc.
	RUBIO Aida	Haines Company, Inc.
	SADANA Oscar	Haines Company, Inc.
	SALINAS Marda B	Haines Company, Inc.
	VIZCARRA LeonIdez	Haines Company, Inc.
	VIZCARRA LeonIdez	Haines Company, Inc.
2001	APARTMENTS	Haines & Company, Inc.
	CABRERA Martin	Haines & Company, Inc.
	CARRETERO Ruben	Haines & Company, Inc.
	GOMEZ Jorge	Haines & Company, Inc.
	JIMENEZ Garcia Oscar	Haines & Company, Inc.
	MORENO Anita	Haines & Company, Inc.
	OLIZAS David	Haines & Company, Inc.
	OROZCO Veronica	Haines & Company, Inc.
	QUEVEDO Arturo	Haines & Company, Inc.
	ROSALES Pedro R	Haines & Company, Inc.
	VALADEZ Ignacia	Haines & Company, Inc.
	ZAVALA Leticia	Haines & Company, Inc.
1995	Alarcon Francisco A	Pacific Bell
	Gunman Monica	Pacific Bell
	IGuzman N	Pacific Bell
	Minano Jorge	Pacific Bell
	Monteiano Eva	Pacific Bell
1991	Alearez Ana Maria	Pacific Bell
	Figueroa Manuel	Pacific Bell
	Gutierrez Evangelina	Pacific Bell
	Limon Jose De Jesus Carbajal	Pacific Bell
1980	PAZ IGNACIO	Pacific Telephone
1970	SHULL ZEKE	Pacific Telephone
	SHULL ZEKE	Pacific Telephone

<u>Year</u>	<u>Uses</u>	<u>Source</u>
1962	BAKER CHAS J NORTH HOLLYWOOD	Pacific Telephone
	BAKER BLANCHE	Pacific Telephone
	VAN VELZER DONALD G	Pacific Telephone
	VAN VELZER RUBY	Pacific Telephone
1956	BAKER CHAS J	Pacific Telephone
	MORIN ALDEA MRS	Pacific Telephone
	SPARR MICHAEL J	Pacific Telephone
1950	BAKER CHAS J R	Pacific Telephone
	BAKER RUTH A R	Pacific Telephone
	BAKER CHAS J R	Pacific Telephone
	BAKER RUTH A R	Pacific Telephone

7710 LAUREL CANYON BLVD

<u>Year</u>	<u>Uses</u>	<u>Source</u>
1956	BAKER RUTH A	Pacific Telephone

7716 LAUREL CANYON BLVD

<u>Year</u>	<u>Uses</u>	<u>Source</u>
2008	JK & D FLOOR CLEANING	Cole Information Services
	CLOCK IT PRODUCTIONS GROUP	Cole Information Services
2006	APARTMENTS	Haines Company, Inc.
	BOOTHE Bradford	Haines Company, Inc.
	BOOTHE Bradford	Haines Company, Inc.
	CERVANTES Porfrio	Haines Company, Inc.
	GRAMMKurt	Haines Company, Inc.
	PALACIOS Maria	Haines Company, Inc.
	SANTANA Olivia	Haines Company, Inc.
	TORRES E Lus	Haines Company, Inc.
	WASHINGTON	Haines Company, Inc.
	Derrick	Haines Company, Inc.
	TORRES E Lus	Haines Company, Inc.
2001	BOOTHE B	Haines & Company, Inc.
	PAZ Maria	Haines & Company, Inc.
	QUEENEN Shirley	Haines & Company, Inc.
	SANTANA Olivia	Haines & Company, Inc.
1995	Boothe B	Pacific Bell
	Murphy D L	Pacific Bell
1991	Ajax The Clown	Pacific Bell
	Fairbanks M K	Pacific Bell

<u>Year</u>	<u>Uses</u>	<u>Source</u>
1991	Lape CM	Pacific Bell
	La Pearl BJ	Pacific Bell
	Murphy D L	Pacific Bell
	Murphy D M	Pacific Bell
	Shelman Mark	Pacific Bell
1985	Fairbanks P	Pacific Bell
	Murphy D L	Pacific Bell
	Murphy D M	Pacific Bell
	Abrams Michael G	Pacific Bell
	Abrams Mike & Sylvia	Pacific Bell
	Ajax The Clown	Pacific Bell
	Beck R	Pacific Bell
	Fairbanks M K	Pacific Bell
	Fairbanks Mark	Pacific Bell
	Fairbanks N A	Pacific Bell
1980	ABRAMS MICHAEL G	Pacific Telephone
	BOOTHE BRADFORD	Pacific Telephone
	ESPARZA GEO	Pacific Telephone
	GARRETT PATRICK J	Pacific Telephone
	LAPE C M	Pacific Telephone
	LETO BLAISE	Pacific Telephone
	LINDENBAUM EDW A	Pacific Telephone
	MURPHY D L	Pacific Telephone
	SHELMAN MARIE S	Pacific Telephone
1975	Shelman Mark	Pacific Telephone
1962	VAN WINKLE HAROLD MRS	Pacific Telephone
1956	FOWLER HAROLD S MRS	Pacific Telephone
1950	FOWLER HAROLD S MRS R	Pacific Telephone
	FOWLER HAROLD S MRS R	Pacific Telephone
1940	PEAIRS CLYDE E	Los Angeles Directory Co.

7717 LAUREL CANYON BLVD

<u>Year</u>	<u>Uses</u>	<u>Source</u>
2006	YAN Geog	Haines Company, Inc.
	a Er IMAN Hareut	Haines Company, Inc.
	ESQUIBEL Sy Mva	Haines Company, Inc.
	GALLEGOS Maricea	Haines Company, Inc.
	JOSE Sa chez 818 764 B	Haines Company, Inc.
	MEJIA Jme	Haines Company, Inc.

<u>Year</u>	<u>Uses</u>	Source
2006	NAVES Karis	Haines Company, Inc.
	REINOSA Candido	Haines Company, Inc.
	REYNOZA Bonre	Haines Company, Inc.
	SANCHEZJose 00 e	Haines Company, Inc.
2001	AMAYA Aramis Osmin	Haines & Company, Inc.
	ESQUIBEL I	Haines & Company, Inc.
	LOPEZ Antonio Jr	Haines & Company, Inc.
	MOLINA Ana M	Haines & Company, Inc.
1995	Vasquez Guillermo Dante	Pacific Bell
1985	Welsh S	Pacific Bell
	Welsh S	Pacific Bell
	Welsh Robt	Pacific Bell
1981	YOUNG CHRIS NH	Pacific Telephone

7725 LAUREL CANYON BLVD

Year	Uses	Source
		
2006	e AARTMENTS	Haines Company, Inc.
	CALLAHAN Orlando	Haines Company, Inc.
	B CASCO Maumf	Haines Company, Inc.
	DAVIS Monica	Haines Company, Inc.
	DAVTIAN Davit	Haines Company, Inc.
	HELLEY Bradley R	Haines Company, Inc.
	6 HERNANDEZ Arie	Haines Company, Inc.
	KENNER Brenda	Haines Company, Inc.
	PANt AGUA Juan	Haines Company, Inc.
	7 REMBERT Noman	Haines Company, Inc.
	ROSS Shanekia	Haines Company, Inc.
	URI BE Marso	Haines Company, Inc.
	WILLI MS Cndy S	Haines Company, Inc.
2001	ANDREWS Susan M	Haines & Company, Inc.
	CARFLEY Bryan	Haines & Company, Inc.
	CHOBANYAN Susanna	Haines & Company, Inc.
1995	Asesyan Nazaret	Pacific Bell
	Chobanian Vasil	Pacific Bell
	I Chobanyan Susanna	Pacific Bell
	Llanes Ricardo	Pacific Bell
	Lopez Juana M	Pacific Bell
1991	Canales Hector	Pacific Bell
	Canales Hilda	Pacific Bell

<u>Year</u>	<u>Uses</u>	<u>Source</u>
1991	Canales Horacio	Pacific Bell
	Chobanyan Susanna	Pacific Bell
	Khan Jonathan	Pacific Bell
	Latta Bruce	Pacific Bell
	Llanes Ricardo	Pacific Bell
	Madaryan Karapet	Pacific Bell
	Ordonez Sheila F	Pacific Bell
	Portillo Juan Rosa	Pacific Bell
	Portillo L	Pacific Bell
	Portillo LR	Pacific Bell
	Portillo Lisa L	Pacific Bell
	Suarez Adolfo	Pacific Bell
	Suarez Ada	Pacific Bell
1985	Aswad David	Pacific Bell
	Aswani Nairozin S	Pacific Bell
	Bartell Tim	Pacific Bell
	Flowers Elizabeth F	Pacific Bell
	Jones Rose	Pacific Bell
	Jones Rosemarie	Pacific Bell
	Jones Rosemary	Pacific Bell
	Khan Jonathan	Pacific Bell
	Ozar Amalia	Pacific Bell
	Ozar E	Pacific Bell
	Rivas Napoleon	Pacific Bell
	Rubin Steven	Pacific Bell
	Rubin Steven H	Pacific Bell
	Scott Carl L	Pacific Bell
1980	BOCHAT LAWRENCE J	Pacific Telephone
	BOUJIKIAN RAFFI K	Pacific Telephone
	CARBREY ROBT	Pacific Telephone
	CORKILL C	Pacific Telephone
	FERGUSON GARY W	Pacific Telephone
	HARRIS NORELLA	Pacific Telephone
	RICHEY L	Pacific Telephone
	WILSON FLORENCE	Pacific Telephone
1975	Chavez Marla Elena	Pacific Telephone
	Flanagan Steven G	Pacific Telephone
	Ford Lawrence W	Pacific Telephone

<u>Year</u>	<u>Uses</u>	<u>Source</u>
1975	Skinner Lois V	Pacific Telephone
1970	BAKER G L	Pacific Telephone
	DUDMAN TOM	Pacific Telephone
	FLEISCHHACKER C MRS	Pacific Telephone
	FRANK RICHARD L	Pacific Telephone
	GENNARELLI C S	Pacific Telephone
	NISHIMURA HISAO	Pacific Telephone
	NISSEN LEONA	Pacific Telephone
	PENNINE RODNEY M	Pacific Telephone
	ROGGERS LAWRENCE K	Pacific Telephone
	TESSEL MAURY	Pacific Telephone
	BAKER G L	Pacific Telephone
	DUDMAN TOM	Pacific Telephone
	FLEISCHHACKER C MRS	Pacific Telephone
	FRANK RICHARD L	Pacific Telephone
	GENNARELLI C S	Pacific Telephone
	NISHIMURA HISAO	Pacific Telephone
	NISSEN LEONA	Pacific Telephone
	PENNINE RODNEY M	Pacific Telephone
	ROGGERS LAWRENCE K	Pacific Telephone
	TESSEL MAURY	Pacific Telephone

7726 LAUREL CANYON BLVD

<u>Year</u>	<u>Uses</u>	<u>Source</u>
2008	ECOHANDLOOM LTD LIABILITY CO	Cole Information Services
2006	PANDULA Kusua	Haines Company, Inc.

7732 LAUREL CANYON BLVD

<u>Year</u>	<u>Uses</u>	<u>Source</u>
1950	BRUNO JOS S R	Pacific Telephone
	BRUNO JOS S R	Pacific Telephone

7733 LAUREL CANYON BLVD

<u>Year</u>	<u>Uses</u>	<u>Source</u>
2006	CHAVEZPEROOMO	Haines Company, Inc.
	Oscar KIM Kil Tas	Haines Company, Inc.
2001	CHAVEZ Emma	Haines & Company, Inc.
	SALEHUDDIN Akm James	Haines & Company, Inc.
	TINOCO Conrado	Haines & Company, Inc.

<u>Year</u>	<u>Uses</u>	<u>Source</u>
1991	Koparanyan Agavni	Pacific Bell
	Ny Nuchree	Pacific Bell
	Sazon Joel	Pacific Bell
	Sazzman S	Pacific Bell
1985	Doyle Patrick A	Pacific Bell
1980	SEITZ SUKCHA NORTH HOLLYWOOD	Pacific Telephone
	DI BENEDETTO KENNETH J	Pacific Telephone
	FERGUSON THOS	Pacific Telephone
	HACKETT ROOSEVELT	Pacific Telephone
	MAGANA DAVID F	Pacific Telephone
	PEREZ FRANCISCO	Pacific Telephone
	POINTS ROBT	Pacific Telephone
	SANANTONIO JOS JR & PATRICIA	Pacific Telephone
1975	Conroy Vickie	Pacific Telephone
	Du Sell Carol A	Pacific Telephone
	Schmidt Deborah J	Pacific Telephone
	William O	Pacific Telephone
1970	CARPENTER OLA	Pacific Telephone
	CARPENTER OLA	Pacific Telephone
1962	CARPENTER OLA	Pacific Telephone
	MATTIA SALVATORE	Pacific Telephone
	MAYNARD GEO L R	Pacific Telephone
	ROACH JAS M	Pacific Telephone
	SAGE WM	Pacific Telephone

7734 LAUREL CANYON BLVD

<u>Year</u>	<u>Uses</u>	<u>Source</u>
2006	No Current Listing	Haines Company, Inc.
2001	XXXX	Haines & Company, Inc.

7739 LAUREL CANYON BLVD

<u>Year</u>	<u>Uses</u>	<u>Source</u>
2013	MA PLUMBING	Cole Information Services
2006	ESTRADA Geardo	Haines Company, Inc.
	RAYMUNDO	Haines Company, Inc.
	Bemadetta TAAVAO M	Haines Company, Inc.
2001	DINIO Josefina	Haines & Company, Inc.
	ELLIS Robert D	Haines & Company, Inc.
	RAYMUNDO William B	Haines & Company, Inc.

<u>Year</u>	<u>Uses</u>	<u>Source</u>
1995	Ellis Robert D	Pacific Bell
	L Larsen Alan L	Pacific Bell
	i Larsen Allen G	Pacific Bell
	I Rafaelian R	Pacific Bell
	Raevouri Saskia	Pacific Bell
1991	Ellis Robert D	Pacific Bell
	Ellis Robt J Mrs	Pacific Bell
	Garcia Francisco	Pacific Bell
	Juarez Rogelio A	Pacific Bell
	Sawyer Richard W	Pacific Bell
1985	Cho Byong S	Pacific Bell
	Cho Tae R	Pacific Bell
	Conley J	Pacific Bell
	Ferguson C	Pacific Bell
	Halpainy Marshall E	Pacific Bell
	Martinez Lydia N	Pacific Bell
	Martinez Lynda L	Pacific Bell
	Martinez M	Pacific Bell
	Martinez M P Cty	Pacific Bell
	Martinez M	Pacific Bell
	Martinez M A Par	Pacific Bell
	Martinez M C	Pacific Bell
1980	CHAPPLE KENNETH G	Pacific Telephone
	DEVINNA ROBIN	Pacific Telephone
	GOMEZ JOSE F	Pacific Telephone
	HALE LIVIA	Pacific Telephone
	HALPAINY MARSHALL E	Pacific Telephone
	RENTERIA MIKE J	Pacific Telephone
1975	Hale Livia	Pacific Telephone
	House Linda	Pacific Telephone
	Jangala T A	Pacific Telephone
	Lambert W D	Pacific Telephone
	Lopez Alfred D Jr	Pacific Telephone
	Wojcik Connie	Pacific Telephone
1970	LINN JERRY MARTIN	Pacific Telephone

<u>Year</u>	<u>Uses</u>	<u>Source</u>
1970	LINN JERRY MARTIN	Pacific Telephone
1962	BROOKS HARRY	Pacific Telephone
	HANSKAT DOUGLAS M	Pacific Telephone
	JENKINS CLAIRE MRS	Pacific Telephone
	PETERSON THOS	Pacific Telephone
	PIANALTO C D	Pacific Telephone
	PIANALTO JANET	Pacific Telephone
	STEPHENS VESTA	Pacific Telephone
	STEWART GWEN	Pacific Telephone
	STEWART JOS	Pacific Telephone
	SYMONS FRANCIS G BLDG CONTRS	Pacific Telephone
	WALDRON MARY E	Pacific Telephone

7740 LAUREL CANYON BLVD

<u>Year</u>	<u>Uses</u>	<u>Source</u>
2006	NIEVES Rosario	Haines Company, Inc.
	OPIGEL Jesus	Haines Company, Inc.
	FORTILLO Lsbeth	Haines Company, Inc.
2001	ALVAREZ Fabiola	Haines & Company, Inc.
	GUTIERREZ Yesenia	Haines & Company, Inc.
	PADILLA Gilbert	Haines & Company, Inc.
	SALAS Cathy	Haines & Company, Inc.
	SALAS Peter	Haines & Company, Inc.
	SOLIS Angelo	Haines & Company, Inc.
	APARTMENTS	Haines & Company, Inc.
1995	Amaya Aramis Osmin	Pacific Bell
	Aravalo Antonio	Pacific Bell
	Lopez Roberto	Pacific Bell
1991	Eldaouch Basuny	Pacific Bell
1940	SCHUTRUM WM A (O)	Los Angeles Directory Co.

7743 LAUREL CANYON BLVD

<u>Year</u>	<u>Uses</u>	<u>Source</u>
1950	STONE HARVEY H R	Pacific Telephone
	STONE HARVEY H R	Pacific Telephone

7744 LAUREL CANYON BLVD

<u>Year</u>	<u>Uses</u>	<u>Source</u>
2006	GONZALE 7 Johanna	Haines Company, Inc.

<u>Year</u>	<u>Uses</u>	<u>Source</u>
2006	LOPEZ Franis	Haines Company, Inc.
	LOPEZ Lorena A 818 255 3 S	Haines Company, Inc.
	MENJ VAR Pedro A	Haines Company, Inc.
2001	SOLIS Angelo	Haines & Company, Inc.
	HURTADO Vicente	Haines & Company, Inc.
1995	Portillo Hector	Pacific Bell
1991	Castiflo Salvadore G	Pacific Bell
1975	Manning R	Pacific Telephone
1962	HAGEDORN ERNEST	Pacific Telephone
	HAGEDORN ERNEST SEWER CONTR	Pacific Telephone
1956	HAGEDORN ERNEST	Pacific Telephone
1950	HAGEDORN ERNEST CSPOOL SERV	Pacific Telephone
	HAGEDORN ERNEST CSPOOL SERV	Pacific Telephone
1940	HAGEDORN ERNEST (O) CESSPOOL CONTR	Los Angeles Directory Co.

7745 LAUREL CANYON BLVD

<u>Year</u>	<u>Uses</u>	<u>Source</u>	
2013	RAMONA APARTMENTS	Cole Information Services	
2008	RAMONA APARTMENTS	Cole Information Services	
2006	APARTMENTS	Haines Company, Inc.	
	BARRAGANAlfonso	Haines Company, Inc.	
	CALDERON Crysta	Haines Company, Inc.	
	CARDONA Gracdela	Haines Company, Inc.	
	FASCIOleonaido	Haines Company, Inc.	
	JENSEN Erc	Haines Company, Inc.	
	KAUR Kulwant	Haines Company, Inc.	
	MURILLO Andrs	Haines Company, Inc.	
	NILO Marisol 818 764 148 G	Haines Company, Inc.	
	ORELLANA Jonatha	Haines Company, Inc.	
	RAMIREZ Marda	Haines Company, Inc.	
	RAMONA	Haines Company, Inc.	
	SANDOVAL ose M	Haines Company, Inc.	
	ZUNIGA Ortavio	Haines Company, Inc.	
	SANDOVAL ose M	Haines Company, Inc.	
2001	APARTMENTS	Haines & Company, Inc.	
	DIAZ Jesus	Haines & Company, Inc.	
	LIGAN Martin	Haines & Company, Inc.	
	MCKITRICK Mary	Haines & Company, Inc.	

<u>Year</u>	<u>Uses</u>	<u>Source</u>
2001	OROZCO Claudia	Haines & Company, Inc.
	WANG Panida A	Haines & Company, Inc.
1995	Green Mona	Pacific Bell
	Lee Yoon Hueng	Pacific Bell
	Moran Candelaria	Pacific Bell
	Sanabria Maritza	Pacific Bell
	Wilson Charles	Pacific Bell
1991	Alegria Ana	Pacific Bell
	Alegria DM Sylm	Pacific Bell
	Alegria David	Pacific Bell
	Alvares Franciso	Pacific Bell
	Diaz Jesus	Pacific Bell
	Lee Yoon Hueng	Pacific Bell
	Lee Yoon Jai	Pacific Bell
	Makaryan Gevorg	Pacific Bell
	Wilson Charles	Pacific Bell
1985	Bhung Thao	Pacific Bell
	Bi Coastal Consulting Ltd	Pacific Bell
	Diaz Jesus	Pacific Bell
	Durisseau Preston	Pacific Bell
	Galeano Isabel	Pacific Bell
	Gonzales Soila	Pacific Bell
	Gonzales T Sylm	Pacific Bell
	Gonzales T	Pacific Bell
	Gonzales Teresa	Pacific Bell
	Lee Yoon Hueng	Pacific Bell
	Renfro Kayleen	Pacific Bell
	Renfro Neal	Pacific Bell
	Renfroe Marvel	Pacific Bell
	Renfrow D J	Pacific Bell
	Salazar Jesus	Pacific Bell
	Salazar Jim	Pacific Bell
1980	CANTU CHRIS L	Pacific Telephone
	WATTS EARL E NORTH HOLLYWOOD	Pacific Telephone
	BERNACH DAVID	Pacific Telephone
	CHAVEZ EMMA GLADYS	Pacific Telephone
	KANG JUNG WOO	Pacific Telephone
	LEE YOON-HUENG	Pacific Telephone

<u>Year</u>	<u>Uses</u>	<u>Source</u>
1980	MONSELVE IGNACIO R	Pacific Telephone
	PATENAUDE CLAUDE	Pacific Telephone
	PEREZ ARMANDO	Pacific Telephone
	PEREZ ELIEZER	Pacific Telephone
	REARICK PAT L	Pacific Telephone
	SANCHEZ MARIA T	Pacific Telephone
	TORRES Y	Pacific Telephone
1975	Caldera Manuel	Pacific Telephone
	Flores E	Pacific Telephone
1970	MALINIENI HEINO A NORTH HOLLYWOOD	Pacific Telephone
	MALINIENI HEINO A NORTH HOLLYWOOD	Pacific Telephone
	COMBS JOHN P	Pacific Telephone
	CORBETT SYLVIA	Pacific Telephone
	FELDMAN JULIUS	Pacific Telephone
	HALCROW PETER M	Pacific Telephone
	ISABELLA MARIE TYYNE	Pacific Telephone
	ISABELLA PATRICK	Pacific Telephone
	KUSUNOKI KAZUO G	Pacific Telephone
	LATKOVICH JOE	Pacific Telephone
	LEISTNER ROSE MARIE	Pacific Telephone
	MARTIN TOBY G	Pacific Telephone
	OBERDICK JOHN	Pacific Telephone
	PATIPANAVAT REANOU	Pacific Telephone
	PHELAN ART A	Pacific Telephone
	REECE JAMES DURON	Pacific Telephone
	ROCHA JESUS HECTOR	Pacific Telephone
	COMBS JOHN P	Pacific Telephone
	CORBETT SYLVIA	Pacific Telephone
	FELDMAN JULIUS	Pacific Telephone
	HALCROW PETER M	Pacific Telephone
	ISABELLA MARIE TYYNE	Pacific Telephone
	ISABELLA PATRICK	Pacific Telephone
	KUSUNOKI KAZUO G	Pacific Telephone
	LATKOVICH JOE	Pacific Telephone
	LEISTNER ROSE MARIE	Pacific Telephone
	MARTIN TOBY G	Pacific Telephone
	OBERDICK JOHN	Pacific Telephone

<u>Year</u>	<u>Uses</u>	<u>Source</u>
1970	PATIPANAVAT REANOU	Pacific Telephone
	PHELAN ART A	Pacific Telephone
	REECE JAMES DURON	Pacific Telephone
	ROCHA JESUS HECTOR	Pacific Telephone

7750 LAUREL CANYON BLVD

<u>Year</u>	<u>Uses</u>	<u>Source</u>
2006	ANGUIANO Maurice 818 B 255	Haines Company, Inc.
	GONZALEZLEFAL	Haines Company, Inc.
	Vitor MOSS James	Haines Company, Inc.
	OCHOAJossle	Haines Company, Inc.
2001	XXXX	Haines & Company, Inc.
1991	Herrera Victor	Pacific Bell
	Raui Felipe	Pacific Bell
	Ruiz Felipe R	Pacific Bell
	Sosa Edward	Pacific Bell
1962	BERMUDEZ APOLINARIO	Pacific Telephone

7755 LAUREL CANYON BLVD

<u>Year</u>	<u>Uses</u>	Source
2008	RUBIO MARBLE & TILE INC	Cole Information Services
2006	MENDEZRamon	Haines Company, Inc.
	PEREZ Afred D	Haines Company, Inc.
	PEREZElias	Haines Company, Inc.
	RIOS Jesus	Haines Company, Inc.
	RIVERA Maria	Haines Company, Inc.
	RODAS Caffnen	Haines Company, Inc.
	RODRIGUEZ	Haines Company, Inc.
	Francisco J ROSILLO Martina	Haines Company, Inc.
	SANTOS Becerra 818 S 255	Haines Company, Inc.
	4 SILVA Jose	Haines Company, Inc.
	4 SILVA Jose	Haines Company, Inc.
	APARTMENTS BALDWIN Mytle	Haines Company, Inc.
	BENr TEZGiovannl	Haines Company, Inc.
	BRISENO Ruben	Haines Company, Inc.
	LAZO Martin	Haines Company, Inc.
	LOERA Antonio	Haines Company, Inc.
	MARTINEZ Claudia Y	Haines Company, Inc.
	MARTINEZ Luisw	Haines Company, Inc.

<u>Year</u>	<u>Uses</u>	<u>Source</u>
2001	APARTMENTS	Haines & Company, Inc.
	MARTINEZ Claudia Y	Haines & Company, Inc.
	MENOEZ Ramon	Haines & Company, Inc.
	PALOMARES Maria C	Haines & Company, Inc.
	RODRIGUEZ Francisco J	Haines & Company, Inc.
	RUBIO Jose	Haines & Company, Inc.
	RUIZ Gabriela	Haines & Company, Inc.
1995	Riaz Shokut	Pacific Bell
1991	Aranda Maria	Pacific Bell
	Campbell T	Pacific Bell
	Olivares Raymundo L	Pacific Bell
	Olivares S S Fer	Pacific Bell
	Oliva Reyes Alvaro	Pacific Bell
	Pogosyan Gamlet	Pacific Bell
	Pogosyan L	Pacific Bell
	Pogosyan L	Pacific Bell
	Portales Margarita Ana	Pacific Bell
	Zepeda Alfredo	Pacific Bell
1985	Buchanan Randy & Wendy	Pacific Bell
	Giatti R	Pacific Bell
	Quinones Reynaldo	Pacific Bell
	Soto G	Pacific Bell
1980	FARRIS DENNIS & ELAINE	Pacific Telephone
	GARCIA DAVID	Pacific Telephone
	HAYRAPET FAHIME A	Pacific Telephone
	HOWITZ JAS E	Pacific Telephone
	KOGER IRA	Pacific Telephone
	KOGER MARIE L	Pacific Telephone
	LISA ANTONETTA	Pacific Telephone
	MORALES PEDRO	Pacific Telephone
	PARKER SYBLE	Pacific Telephone
	SCHURMANN ED	Pacific Telephone
	SOTO G	Pacific Telephone
1975	Anderson Richard L	Pacific Telephone
1970	BURROWS EUGENE A	Pacific Telephone
	HAYES SVSAN	Pacific Telephone
	HESS JACK W	Pacific Telephone
	JOHNSTON ROBT L	Pacific Telephone

<u>Year</u>	<u>Uses</u>	<u>Source</u>
1970	MAGILL LESLIE	Pacific Telephone
	MURPHY WM O	Pacific Telephone
	MURRAY JOHN MRS	Pacific Telephone
	PARK LEE	Pacific Telephone
	PARK LEE	Pacific Telephone
	SALTER JACK C	Pacific Telephone
	SELLARS JOHN O	Pacific Telephone
	STICKANE RALPH D	Pacific Telephone
	STOCKTON SUSAN	Pacific Telephone
	STONE MARY P	Pacific Telephone
	BURROWS EUGENE A	Pacific Telephone
	HAYES SVSAN	Pacific Telephone
	HESS JACK W	Pacific Telephone
	JOHNSTON ROBT L	Pacific Telephone
	MAGILL LESLIE	Pacific Telephone
	MURPHY WM O	Pacific Telephone
	MURRAY JOHN MRS	Pacific Telephone
	PARK LEE	Pacific Telephone
	PARK LEE	Pacific Telephone
	SALTER JACK C	Pacific Telephone
	SELLARS JOHN O	Pacific Telephone
	STICKANE RALPH D	Pacific Telephone
	STOCKTON SUSAN	Pacific Telephone
	STONE MARY P	Pacific Telephone
1962	HAMILTON ROBT	Pacific Telephone
1956	TAYLOR AUBREY	Pacific Telephone

7756 LAUREL CANYON BLVD

<u>Year</u>	<u>Uses</u>	<u>Source</u>
2006	APARTMENTS BAYUGO Aveltno	Haines Company, Inc.
	0 CHAIDEZ Jose M	Haines Company, Inc.
	GOMEZ Mayra	Haines Company, Inc.
	GONZALEZ Hecto M	Haines Company, Inc.
	HERNANDEZ Julia	Haines Company, Inc.
	HERRERA Ever	Haines Company, Inc.
	LOPEZ A	Haines Company, Inc.
	MOLINAEhrin	Haines Company, Inc.
	REVELES Silvia	Haines Company, Inc.
2001	YEH Tony	Haines & Company, Inc.

<u>Year</u>	<u>Uses</u>	Source
2001	APARTMENTS	Haines & Company, Inc.
	BUENO Sara	Haines & Company, Inc.
	CASTILLO Luis Gerardo	Haines & Company, Inc.
	DANESTA Martha O	Haines & Company, Inc.
	TARSAMYAM Aramenui	Haines & Company, Inc.
1995	Boyadzhyan Arutyun	Pacific Bell
	Gonzalez Elsa	Pacific Bell
	Madrigal Eloisa Sanchez	Pacific Bell
	Melfltan Nazik	Pacific Bell
1970	DI CARLO S ACCORDION CENTER	Pacific Telephone
	DI CARLO S ACCORDION CENTER	Pacific Telephone
1962	DI CARLO S ACCORDION CENTER	Pacific Telephone
	F & S TV SERV	Pacific Telephone
1956	DI CARLO S ACCORDION CENTER	Pacific Telephone
1950	MILLERS MKT	Pacific Telephone
	MILLERS MKT	Pacific Telephone

7758 LAUREL CANYON BLVD

<u>Year</u>	<u>Uses</u>	<u>Source</u>
1970	MAGLEY REALTY	Pacific Telephone
	MAGLEY REALTY	Pacific Telephone

7701 1/2 LAUREL CANYON BLVD

<u>Year</u>	<u>Uses</u>	<u>Source</u>
1980	SHULL ZEKE	Pacific Telephone

LULL ST

12141 LULL ST

<u>Year</u>	<u>Uses</u>	<u>Source</u>
2006	ALVARADOJoel	Haines Company, Inc.
	RAMOS Luis	Haines Company, Inc.
2001	MACABEO Elizabeth	Haines & Company, Inc.
1970	SANCHEZ BEL	Pacific Telephone
	SANCHEZ BEL	Pacific Telephone
1962	MATOUSEK ROBT	Pacific Telephone

12146 LULL ST

<u>Year</u>	<u>Uses</u>	<u>Source</u>
2006	CACERESGu 8leirm	Haines Company, Inc.

<u>Year</u>	<u>Uses</u>	<u>Source</u>
2006	THOMPSON Patrick	Haines Company, Inc.
2001	GARRETT McNair	Haines & Company, Inc.
	CACERES Guillermo	Haines & Company, Inc.
1962	SYLVESTER ROCCO DONALD	Pacific Telephone
	SYLVESTER ONOFRIO D	Pacific Telephone
1956	SYLVESTER ONOFRIO D	Pacific Telephone

12147 LULL ST

<u>Year</u>	<u>Uses</u>	<u>Source</u>
2006	o GARAYANMargarat	Haines Company, Inc.
2001	HILLYARD Jean	Haines & Company, Inc.
	PAGARYAN Karapet	Haines & Company, Inc.
1962	LIGHTNER ALBERT	Pacific Telephone

12152 LULL ST

<u>Year</u>	<u>Uses</u>	<u>Source</u>
2006	MORANKICH Sherry	Haines Company, Inc.
2001	MORANKIC Visnja	Haines & Company, Inc.
1980	MORANKIC S	Pacific Telephone
1970	MORANKIC S	Pacific Telephone
	MORANKIC S	Pacific Telephone
1962	SHUSHAN SHIRLEY CLAIRE	Pacific Telephone

12153 LULL ST

<u>Year</u>	<u>Uses</u>	<u>Source</u>
2006	AXOPYANTigmanuhl	Haines Company, Inc.
2001	OLMSTEAD William	Haines & Company, Inc.
	SAENZ Carol	Haines & Company, Inc.
1980	GRIDER DONNA M	Pacific Telephone
	GRIDER DONALD S	Pacific Telephone
1970	GRIDER DONALD S	Pacific Telephone
	GRIDER DONALD S	Pacific Telephone

12157 LULL ST

<u>Year</u>	<u>Uses</u>	<u>Source</u>
2006	a ROLFEEmest	Haines Company, Inc.
2001	ROLFE Ernest	Haines & Company, Inc.
1980	WHEELER DAVID M	Pacific Telephone
	BLOOM SONIA & BRIAN	Pacific Telephone
1970	AMADO ALBERT J	Pacific Telephone

<u>Year</u>	<u>Uses</u>	<u>Source</u>
1970	AMADO ALBERT J	Pacific Telephone
1962	SPERLING ROBT	Pacific Telephone
1956	PFEIFER WALTER R	Pacific Telephone

12158 LULL ST

<u>Year</u>	<u>Uses</u>	<u>Source</u>
2006	SAPINOSOFOonrenr	Haines Company, Inc.
2001	SAPINOSO Filomeno	Haines & Company, Inc.
1970	BLASUCCI RONALD J	Pacific Telephone
	BLASUCCI RONALD J	Pacific Telephone
1962	SLIGHT DONALD B	Pacific Telephone
1956	CAIRNS JACK T	Pacific Telephone

12161 LULL ST

<u>Year</u>	<u>Uses</u>	<u>Source</u>
2006	PELAEZOcaris	Haines Company, Inc.
2001	PELAEZ Ocaris	Haines & Company, Inc.
1980	JACOBSON HERBERT NORTH HOLLYWOOD	Pacific Telephone
1970	JACOBSON HERBERT	Pacific Telephone
	JACOBSON HERBERT	Pacific Telephone
1962	JACOBSON HERBERT	Pacific Telephone
1956	KALLMAN LARRY	Pacific Telephone

12164 LULL ST

<u>Year</u>	<u>Uses</u>	<u>Source</u>
2006	No Current Listing	Haines Company, Inc.
2001	VADOLI Nosh	Haines & Company, Inc.
1970	SPILKOMAN MORTON	Pacific Telephone
	SPILKOMAN MORTON	Pacific Telephone
1962	KESSEL HARRY C	Pacific Telephone
1956	WEISS IRVING	Pacific Telephone

12170 LULL ST

<u>Year</u>	<u>Uses</u>	<u>Source</u>
2006	No Current Listing	Haines Company, Inc.
2001	LEVY Saul N	Haines & Company, Inc.
1980	LEVY SAUL N	Pacific Telephone
1970	LEVY SAUL N	Pacific Telephone
	LEVY SAUL N	Pacific Telephone

<u>Year</u>	<u>Uses</u>	<u>Source</u>
1962	LEVY SAUL N	Pacific Telephone
1958	Levy Saul N	Pacific Telephone
1956	LEVY SAUL N	Pacific Telephone

MILLDALE CT

12224 MILLDALE CT

<u>Year</u>	<u>Uses</u>	<u>Source</u>
2006	T 171 ZYAN Oganes	Haines Company, Inc.
	BABAYAN Susanna	Haines Company, Inc.
1980	APPEL DAVID & ILANA	Pacific Telephone
1962	MESER JAS	Pacific Telephone
1956	SPATH WM J	Pacific Telephone

12225 MILLDALE CT

<u>Year</u>	<u>Uses</u>	<u>Source</u>
2006	No Current Listing	Haines Company, Inc.
1985	Gechtman Neal	Pacific Bell
1962	GECHTMAN JOS	Pacific Telephone
	Gechtman Jos	Pacific Telephone
1956	GECHTMAN JOS	Pacific Telephone

12228 MILLDALE CT

<u>Year</u>	<u>Uses</u>	<u>Source</u>
2006	LOPEZ Sandro	Haines Company, Inc.
1970	ELMORE RICHARD W	Pacific Telephone
	ELMORE RICHARD W	Pacific Telephone
	ELMORE RICHARD W	Pacific Telephone
	ELMORE RICHARD W	Pacific Telephone
1962	ELMORE RICHARD W	Pacific Telephone
1956	ELMORE RICHARD W	Pacific Telephone

12229 MILLDALE CT

<u>Year</u>	<u>Uses</u>	<u>Source</u>
2006	a THOMPSON Jas E	Haines Company, Inc.
1995	Thompson Jas E	Pacific Bell
1985	Thompson Jas E	Pacific Bell
1980	THOMPSON JAS E	Pacific Telephone
1975	Thompson Jas E	Pacific Telephone
1970	THOMPSON JAS E	Pacific Telephone

<u>Year</u>	<u>Uses</u>	<u>Source</u>
1970	THOMPSON JAS E	Pacific Telephone
1962	CASEY FRANCES	Pacific Telephone
1956	TOUHY CHAS E	Pacific Telephone

12234 MILLDALE CT

<u>Year</u>	<u>Uses</u>	<u>Source</u>
2006	DECARO Michael	Haines Company, Inc.
1985	Green Sam M	Pacific Bell
1980	GREEN SAM M	Pacific Telephone
1975	Green Sam M	Pacific Telephone
1970	GREEN SAM M	Pacific Telephone
	GREEN SAM M	Pacific Telephone
1962	GREEN SAM M	Pacific Telephone
1956	LACER RUTH	Pacific Telephone
	GREEN SAM M	Pacific Telephone

12240 MILLDALE CT

<u>Year</u>	<u>Uses</u>	<u>Source</u>
2006	WILSON FP	Haines Company, Inc.
1995	Wilson F P	Pacific Bell
1991	Wilson F P	Pacific Bell
1985	Wilson F P	Pacific Bell
1980	WILSON F P	Pacific Telephone
1970	WILSON FROEDA PIERCE	Pacific Telephone
	WILSON FROEDA PIERCE	Pacific Telephone
1962	TOPEL EUGENE	Pacific Telephone
1956	EHRLER MARGARETE L MRS	Pacific Telephone

RHODES AVE

7700 RHODES AVE

<u>Year</u>	<u>Uses</u>	<u>Source</u>
2006	o AYVAZYAN Emma	Haines Company, Inc.
2001	GABRIEL YAN V	Haines & Company, Inc.

7703 RHODES AVE

<u>Year</u>	<u>Uses</u>	<u>Source</u>
2006	NIKSALYAN Avetfs	Haines Company, Inc.
2001	NIKSALYAN Avetis	Haines & Company, Inc.
1985	Nickles Wm F	Pacific Bell

7709 RHODES AVE

<u>Year</u>	<u>Uses</u>	<u>Source</u>
2001	RENTERIA B	Haines & Company, Inc.
1991	Roberts Mark & Linda	Pacific Bell
1985	Mitchell M C	Pacific Bell
	Mitchell M & D G His	Pacific Bell
	Mitchell M E	Pacific Bell

7713 RHODES AVE

<u>Year</u>	<u>Uses</u>	<u>Source</u>
2006	SWEDBERGWm M	Haines Company, Inc.
2001	SWEDBERG Wm M	Haines & Company, Inc.
1995	Swedberg Wm M	Pacific Bell
1991	Swedberg Wm M	Pacific Bell
1985	Swedberg Wm M	Pacific Bell

SAINT CLAIR AVE

7627 SAINT CLAIR AVE

<u>Year</u>	<u>Uses</u>	<u>Source</u>
1980	TADINA ARCH & MILA	Pacific Telephone

7630 SAINT CLAIR AVE

<u>Year</u>	<u>Uses</u>	<u>Source</u>
1970	ANDERSON DARRYL PAUL	Pacific Telephone
	ANDERSON DARRYL PAUL	Pacific Telephone
1962	BREITBART JOEL	Pacific Telephone
1956	POORMAN HERBERT LEE	Pacific Telephone

7638 SAINT CLAIR AVE

<u>Year</u>	<u>Uses</u>	<u>Source</u>
1980	LANE ROLLAND	Pacific Telephone
1970	LANE ROLLAND	Pacific Telephone
	LANE ROLLAND	Pacific Telephone
	LANE LINDA M	Pacific Telephone
	LANE LINDA M	Pacific Telephone
1962	LANE ROLLAND	Pacific Telephone
1956	LANE ROLLAND	Pacific Telephone

7641 SAINT CLAIR AVE

<u>Year</u>	<u>Uses</u>	<u>Source</u>
1962	ALLEN WM C	Pacific Telephone
1956	ALLEN WM C	Pacific Telephone

7646 SAINT CLAIR AVE

<u>Year</u>	<u>Uses</u>	<u>Source</u>
2013	CROWN LIMOUSINE	Cole Information Services
1980	EDINGTON WAYNE W NORTH HOLLYWOOD	Pacific Telephone
1970	JACKSON LAWRENCE M	Pacific Telephone
	JACKSON LAWRENCE M	Pacific Telephone
	JACKSON FLORENCE	Pacific Telephone
	JACKSON FLORENCE	Pacific Telephone
1962	JACKSON FLORENCE	Pacific Telephone
	JACKSON LAWRENCE M	Pacific Telephone
1956	SCHAICH CARTER	Pacific Telephone

7647 SAINT CLAIR AVE

<u>Year</u>	<u>Uses</u>	<u>Source</u>
1990	FREIDIN LEONARD NH	Pacific Bell
1986	FREIDIN MARY K NH	Pacific Bell
	FREIDIN LEONARD NH	Pacific Bell
1981	FREIDIN MARY K NH	Pacific Telephone
	FREIDIN LEONARD NH	Pacific Telephone
1980	FREIDIN LEONARD	Pacific Telephone
	FREIDIN DEANNA	Pacific Telephone
1970	NEWMAN PETER J	Pacific Telephone
	NEWMAN PETER J	Pacific Telephone
1962	GORMAN EVERETT	Pacific Telephone
1956	GORMAN EVERETT	Pacific Telephone

7652 SAINT CLAIR AVE

<u>Year</u>	<u>Uses</u>	<u>Source</u>
1980	AHLICH LUCILLE A	Pacific Telephone
	AHLICH RAYMOND	Pacific Telephone
1970	AHLICH RAYMOND	Pacific Telephone
	AHLICH RAYMOND	Pacific Telephone
1962	AHLICH RAYMOND	Pacific Telephone
1956	CLARK GEO	Pacific Telephone

SATICOY ST

12101 SATICOY ST

<u>Year</u>	<u>Uses</u>	<u>Source</u>
2013	CALIFORNIA CHECK CASHING STORES	Cole Information Services
2008	EL TACO LLAMA	Cole Information Services
2006	ELTACO LLAMA	Haines Company, Inc.
2001	OKEN Fred	Haines & Company, Inc.
	EL TACO LLAMA	Haines & Company, Inc.
1995	Combination The	Pacific Bell
1991	Bills Burgers	Pacific Bell
1985	Bills Burgers	Pacific Bell

12103 SATICOY ST

<u>Year</u>	<u>Uses</u>	<u>Source</u>
2013	MARIS FLOWERS	Cole Information Services
2008	HAREL ELECTRONICS	Cole Information Services
2006	ELECTRONICS L A STEREO	Haines Company, Inc.
	HAREL	Haines Company, Inc.
2001	HAREL ELECTRONICS	Haines & Company, Inc.
	LA STEREO	Haines & Company, Inc.
1991	Harel Moshe	Pacific Bell
	Harel Naomi & Offer	Pacific Bell
	LAStereo	Pacific Bell
	Harel H	Pacific Bell
	Harel Electronics	Pacific Bell
	Harel Herzl	Pacific Bell
1985	Alpha Electronics	Pacific Bell

12105 SATICOY ST

<u>Year</u>	<u>Uses</u>	<u>Source</u>
2013	CONTINENTAL BAKERY	Cole Information Services
2008	CONTINENTAL BAKERY	Cole Information Services
2006	CONTL BAKERY	Haines Company, Inc.
2001	XXXX	Haines & Company, Inc.
1991	Fantastica Haircuts II	Pacific Bell
	Video Plaza	Pacific Bell
1985	Susys Beauty Salon	Pacific Bell

12107 SATICOY ST

<u>Year</u>	<u>Uses</u>	<u>Source</u>
-------------	-------------	---------------

2001 XXXX Haines & Company, Inc.

12109 SATICOY ST

<u>Year</u>	<u>Uses</u>	<u>Source</u>

2006 LAUNDRY Haines Company, Inc.
SCLARCOIN Haines Company, Inc.

12111 SATICOY ST

<u>Year</u>	<u>Uses</u>	<u>Source</u>
2013	ROYAL MARKET	Cole Information Services
2008	ROYAL MARKET	Cole Information Services
2006	ROYAL MARKET	Haines Company, Inc.
2001	A & A MARKET	Haines & Company, Inc.
1995	A & A Market	Pacific Bell
1991	Seven Heaven Market	Pacific Bell
1985	R S Oriental Foods	Pacific Bell

12113 SATICOY ST

<u>Year</u>	<u>Uses</u>	<u>Source</u>
2013	DIVAZ BEAUTY SALON	Cole Information Services
2006	SALON	Haines Company, Inc.
	DIVAZ BEAUTY	Haines Company, Inc.
2001	COLIMA BEAUTY SALON	Haines & Company, Inc.

12115 SATICOY ST

<u>Year</u>	<u>Uses</u>	<u>Source</u>
2013	SANTO TOMAS DENTAL	Cole Information Services
2008	SANTO TOMAS DENTAL CENTER	Cole Information Services
2006	SANTOTOMAS	Haines Company, Inc.
	DENTAL CENTER	Haines Company, Inc.
2001	SANTO TOMAS DENTAL CLINIC	Haines & Company, Inc.

12117 SATICOY ST

<u>Year</u>	<u>Uses</u>	<u>Source</u>
2013	BEST CHOICE CLEANERS	Cole Information Services
2008	SATICOY WATER STORE	Cole Information Services
2006	SATICOYWATER	Haines Company, Inc.
	STORE	Haines Company, Inc.
2001	SATICOY WATER STORE	Haines & Company, Inc.

12119 SATICOY ST

<u>Year</u>	<u>Uses</u>	<u>Source</u>
2013	SAW INSURANCE AGENCY	Cole Information Services
2008	AVON PRODUCTS INC TRAINING CENTER	Cole Information Services
2006	AVON PRODUCTS	Haines Company, Inc.
2001	AVON PRODUCTS INC	Haines & Company, Inc.

12120 SATICOY ST

<u>Year</u>	<u>Uses</u>	<u>Source</u>
2013	BUBBLES LAUNDRYMAT	Cole Information Services
	HERNANDEZ MELISSA DDS	Cole Information Services
2008	MELISSA HERNANDEZ DDS	Cole Information Services
2006	MEUSSA DDS	Haines Company, Inc.
	LAUNDRYIOAT HERNANDEZ	Haines Company, Inc.
	BUBBLES	Haines Company, Inc.

12130 SATICOY ST

<u>Year</u>	<u>Uses</u>	<u>Source</u>
2001	XXXX	Haines & Company, Inc.

12141 SATICOY ST

<u>Year</u>	<u>Uses</u>	<u>Source</u>
2001	XXXX	Haines & Company, Inc.

12147 SATICOY ST

<u>Year</u>	<u>Uses</u>	<u>Source</u>
2013	PRECISE DEMOLITION & GRADING CO	Cole Information Services
2006	ALIAGAArcadio	Haines Company, Inc.
	OTANKAZYANVagram	Haines Company, Inc.
2001	ALIAGA Arcadio	Haines & Company, Inc.
1975	Yamane Geo Y	Pacific Telephone

12150 SATICOY ST

<u>Year</u>	<u>Uses</u>	<u>Source</u>
2001	xxxx	Haines & Company, Inc.

12151 SATICOY ST

<u>Year</u>	<u>Uses</u>	<u>Source</u>
2006	o ROCHAGustavo	Haines Company, Inc.
	RESTAURACION	Haines Company, Inc.
	IGLESIAS DE	Haines Company, Inc.

<u>Year</u>	<u>Uses</u>	<u>Source</u>
2001	ROCHADELATORRE Gustavo	Haines & Company, Inc.
	ROCHA De La Torre Gustavo	Haines & Company, Inc.
1985	Collings R Contractors	Pacific Bell
1975	Golway Jas	Pacific Telephone
	Goldstein Hal	Pacific Telephone

12155 SATICOY ST

<u>Year</u>	<u>Uses</u>	<u>Source</u>
2006	BAUTISTASoyla	Haines Company, Inc.

12161 SATICOY ST

<u>Year</u>	<u>Uses</u>	<u>Source</u>
2006	SIranouch	Haines Company, Inc.
	MADARIAN	Haines Company, Inc.
	Khatchatour MATARAAM	Haines Company, Inc.
2001	XXXX	Haines & Company, Inc.
1995	Truong Qui N	Pacific Bell
1991	Truong Qui N	Pacific Bell
	Truong Richard Muoi	Pacific Bell

12205 SATICOY ST

<u>Year</u>	<u>Uses</u>	<u>Source</u>
2013	SATICOY NURSERY	Cole Information Services
2006	SATICOY NURSERY	Haines Company, Inc.
2001	SATICOY NURSERY	Haines & Company, Inc.

ST CLAIR AVE

7630 ST CLAIR AVE

<u>Year</u>	<u>Uses</u>	<u>Source</u>
2006	ANDERSONDaryl P	Haines Company, Inc.
2001	ANDERSON Darryl P	Haines & Company, Inc.
1995	Anderson Darryi Paul	Pacific Bell
1991	Anderson Darryl Paul	Pacific Bell
	De Psulat R	Pacific Bell
	De Patirs POBox 6833 Brb.846611	Pacific Bell
1985	De Paula I R	Pacific Bell
	Anderson Darryl Paul	Pacific Bell

7638 ST CLAIR AVE

<u>Year</u>	<u>Uses</u>	<u>Source</u>
2006	GALSTi ANVanohao	Haines Company, Inc.
2001	KAZANCHYAN Sarkis	Haines & Company, Inc.
	GALSTIAN Varuzhan	Haines & Company, Inc.
	GALSTIAN Varuzhan	Haines & Company, Inc.
1995	Galstian Varuzhan	Pacific Bell
1991	Galstian Varuzhan	Pacific Bell
1985	Lane Rolland	Pacific Bell

7641 ST CLAIR AVE

<u>Year</u>	<u>Uses</u>	<u>Source</u>
2006	MENDEAJexandra	Haines Company, Inc.
2001	MENDE Stephen	Haines & Company, Inc.

7646 ST CLAIR AVE

<u>Year</u>	<u>Uses</u>	<u>Source</u>
2006	OGANYAN Akop	Haines Company, Inc.
2001	OGANESYAN Ruzanna	Haines & Company, Inc.
1985	Edington Wayne W	Pacific Bell

7647 ST CLAIR AVE

<u>Year</u>	<u>Uses</u>	<u>Source</u>
2006	FREIDIN Leonard	Haines Company, Inc.
	FREIDIN Leonard	Haines Company, Inc.
	o FREIDIN David	Haines Company, Inc.
2001	FREIDIN Leonard	Haines & Company, Inc.
	FREIDIN David	Haines & Company, Inc.
1995	Freidin Leonard	Pacific Bell
	Freidin Dav Id	Pacific Bell
1991	Freidin David	Pacific Bell
	Freidin Leonard	Pacific Bell
	From Los Angeles Telephones Call	Pacific Bell
	Freidlin Gerald	Pacific Bell
1985	From Los Angeles Telephones Call	Pacific Bell
	Freidin David	Pacific Bell
	Freidin Leonard	Pacific Bell
1976	Freidin Mary K	Pacific Telephone
	Freidin Leonard	Pacific Telephone

7652 ST CLAIR AVE

<u>Year</u>	<u>Uses</u>	<u>Source</u>
2006	GHAZARYANArnsne	Haines Company, Inc.
2001	AHLICH Raymond	Haines & Company, Inc.
1995	Ahlich Raymond	Pacific Bell
1991	Ahlich Raymond	Pacific Bell
1985	Ahlich Raymond	Pacific Bell

WIXOM ST

12131 WIXOM ST

<u>Year</u>	<u>Uses</u>	<u>Source</u>
2008	MIYAHIRA NERRY	Cole Information Services
2006	MIYABIRA Harry T	Haines Company, Inc.
2001	MIYAHIRA Harry T	Haines & Company, Inc.
1995	Miyahira Harry T	Pacific Bell
1991	Miyahira Harry T	Pacific Bell
	Miyahira Stanley & Jean	Pacific Bell
	Miyaji Harry	Pacific Bell
1985	Miyahlra Valerie	Pacific Bell
	Miyahira Harry T	Pacific Bell
1975	Miyahira Harry T	Pacific Telephone

12132 WIXOM ST

<u> Year</u>	<u>Uses</u>	Source
2006	o BORJARDwena	Haines Company, Inc.
2001	SHERWOOD Bill	Haines & Company, Inc.

12135 WIXOM ST

<u>Year</u>	<u>Uses</u>	<u>Source</u>
1985	Kraft Edw	Pacific Bell

12138 WIXOM ST

<u>Year</u>	<u>Uses</u>	<u>Source</u>
2006	Ripsime	Haines Company, Inc.
	DEMERCHYAN	Haines Company, Inc.
2001	KHARAZIAN Nazar	Haines & Company, Inc.

12141 WIXOM ST

<u>Year</u>	<u>Uses</u>	<u>Source</u>
2006	KARAMANOLIKIAN	Haines Company, Inc.

<u>Year</u>	<u>Uses</u>	<u>Source</u>
2006	Kakor	Haines Company, Inc.
2001	KOVACIC Anton	Haines & Company, Inc.
12144 V	VIXOM ST	
<u>Year</u>	<u>Uses</u>	<u>Source</u>
2008	WESTWINDS	Cole Information Services
2006	SMITH Timoehy	Haines Company, Inc.
2001	SMITH Timothy	Haines & Company, Inc.
1995	Smith Tim	Pacific Bell
1985	Smith Tim	Pacific Bell
1975	Shultz Ray	Pacific Telephone
12145 V	VIXOM ST	
<u>Year</u>	<u>Uses</u>	<u>Source</u>
2006	JUAREZHeslqulo	Haines Company, Inc.
	GARCIAJulio	Haines Company, Inc.
2001	PENNISI Antone	Haines & Company, Inc.
12150 V	VIXOM ST	
<u>Year</u>	<u>Uses</u>	<u>Source</u>
2006	BURRIS Paul V	Haines Company, Inc.
2001	BURRIS Paul V	Haines & Company, Inc.
	BURRIS M F	Haines & Company, Inc.
1995	Burris Paul V	Pacific Bell
	Burris MF	Pacific Bell
1991	Burns Paul V	Pacific Bell
	Burnis Purita	Pacific Bell
	Burris MF	Pacific Bell
	Burris Octavia	Pacific Bell
1985	Buris Paul V	Pacific Bell
	Burris M F	Pacific Bell
1975	Burris Paul V	Pacific Telephone
12151 V	VIXOM ST	
<u>Year</u>	<u>Uses</u>	<u>Source</u>
2008	AIO MEDICAL BILLING	Cole Information Services
2006	RAMIREZGabdel	Haines Company, Inc.

RAMIREZ Miguel

2001

Page 51 4707196-5

Haines & Company, Inc.

12156 WIXOM ST

<u>Year</u>	<u>Uses</u>	<u>Source</u>
2006	ABADZHYAN Sep Sn	Haines Company, Inc.
2001	ABADZHYAN Stepan	Haines & Company, Inc.
1985	Hokyo J	Pacific Bell
	Richman BI & J	Pacific Bell

12159 WIXOM ST

<u>Year</u>	<u>Uses</u>	<u>Source</u>
2001	xxxx	Haines & Company, Inc.

12161 WIXOM ST

<u>Year</u>	<u>Uses</u>	<u>Source</u>
2008	HYPER LIFE INC	Cole Information Services
2006	o DEMERCHYAN Sara	Haines Company, Inc.
2001	BABURYAN Levon	Haines & Company, Inc.
1975	Wiener Louis	Pacific Telephone

12162 WIXOM ST

<u>Year</u>	<u>Uses</u>	<u>Source</u>
2006	GAETAJose	Haines Company, Inc.
2001	SIPE Christine	Haines & Company, Inc.

12200 WIXOM ST

<u>Year</u>	<u>Uses</u>	Source
2006	DEMIRCHYA Gevorg	Haines Company, Inc.
	VARUZHAN	Haines Company, Inc.
	Demlrchyan	Haines Company, Inc.
2001	DEMIRCYAN Alisa	Haines & Company, Inc.
	VARUZHAN Demirchyan	Haines & Company, Inc.
1975	Kroon Henry	Pacific Telephone
	Kroon Wilhelmina	Pacific Telephone

12201 WIXOM ST

<u>Year</u>	<u>Uses</u>	<u>Source</u>
2006	KELSO Harold L	Haines Company, Inc.
2001	KELSO Harold L	Haines & Company, Inc.

12204 WIXOM ST

<u>Year</u>	<u>Uses</u>	<u>Source</u>
2006	KUSHNER Micrael	Haines Company, Inc.

<u>Year</u>	<u>Uses</u>	<u>Source</u>
2001	KUSHNER Michael	Haines & Company, Inc.
12210 WI	XOM ST	
<u>Year</u>	<u>Uses</u>	<u>Source</u>
2008	EMMA DESIGNS	Cole Information Services
2006	MORALES Emerita	Haines Company, Inc.
2001	GOMEZ Jose	Haines & Company, Inc.
1985	Raphael Harry	Pacific Bell
1975	Raphael Harry	Pacific Telephone
12211 WI	XOM ST	
<u>Year</u>	<u>Uses</u>	<u>Source</u>
2006	&SPENCERWal Ber	Haines Company, Inc.
2001	SPENCER Walter	Haines & Company, Inc.
12216 WI	XOM ST	
<u>Year</u>	<u>Uses</u>	<u>Source</u>
2008	G S M SHOE DESIGN	Cole Information Services
2006	TOROSYANPay Isar P	Haines Company, Inc.
2001	NGAN Ching	Haines & Company, Inc.
1985	Mace Stanley	Pacific Bell
	Mace TG	Pacific Bell
1975	Mace Stanley	Pacific Telephone
12217 WI	XOM ST	
<u>Year</u>	<u>Uses</u>	<u>Source</u>
2008	KUSUNOKI KAZUO GILBERT	Cole Information Services
2006	KUSUNOKIKazuo G	Haines Company, Inc.
2001	KUSUNOKI Kazuo G	Haines & Company, Inc.
1985	Kusunoki Kazuo G	Pacific Bell
1975	Kusunoki Kazuo G	Pacific Telephone
1958	Aronson Jules	Pacific Telephone
12222 WI	XOM ST	
<u>Year</u>	<u>Uses</u>	<u>Source</u>
1975	Beardsley David	Pacific Telephone
12228 WI	XOM ST	
<u>Year</u>	<u>Uses</u>	<u>Source</u>
2006	PINEDA Salvador	Haines Company, Inc.

<u>Year</u>	<u>Uses</u>	<u>Source</u>
2001	PINEDA Salvador	Haines & Company, Inc.
1991	Hernandez Patricia	Pacific Bell
1985	Farrer Donald E	Pacific Bell
1975	Farrer Donald E	Pacific Telephone

12229 WIXOM ST

<u>Year</u>	<u>Uses</u>	<u>Source</u>
2006	GEVORKYANMkriich	Haines Company, Inc.
	HOVSEPYANS	Haines Company, Inc.
	Vardan	Haines Company, Inc.
	SHAHGALDYAN	Haines Company, Inc.
2001	RAMIREZ Apolonio	Haines & Company, Inc.
1985	Handy Michael	Pacific Bell
1975	Patenaude L	Pacific Telephone
	Patenaude Claude	Pacific Telephone

TARGET PROPERTY: ADDRESS NOT IDENTIFIED IN RESEARCH SOURCE

The following Target Property addresses were researched for this report, and the addresses were not identified in the research source.

Address Researched	Address Not Identified in Research Source
12136 W. Keswick Street	2013, 2008, 2004, 2003, 2000, 1999, 1996, 1992, 1990, 1986, 1981, 1980, 1976,
	1975, 1972, 1971, 1970, 1969, 1967, 1966, 1965, 1964, 1963, 1962, 1961, 1960,
	1958, 1957, 1956, 1955, 1954, 1952, 1951, 1950, 1949, 1948, 1947, 1946, 1945,
	1944, 1942, 1940, 1939, 1938, 1937, 1936, 1935, 1934, 1933, 1932, 1931, 1930,
	1929 1928 1927 1926 1925 1924 1923 1921 1920

ADJOINING PROPERTY: ADDRESSES NOT IDENTIFIED IN RESEARCH SOURCE

The following Adjoining Property addresses were researched for this report, and the addresses were not identified in research source.

Address Researched	Address Not Identified in Research Source
12034 KESWICK ST	2013, 2008, 2006, 2004, 2003, 2000, 1999, 1996, 1995, 1992, 1991, 1990, 1986, 1985, 1981, 1976, 1975, 1972, 1971, 1970, 1969, 1967, 1966, 1965, 1964, 1963, 1961, 1960, 1958, 1957, 1956, 1955, 1954, 1952, 1951, 1950, 1949, 1948, 1947, 1946, 1945, 1944, 1942, 1940, 1939, 1938, 1937, 1936, 1935, 1934, 1933, 1932, 1931, 1930, 1929, 1928, 1927, 1926, 1925, 1924, 1923, 1921, 1920
12038 KESWICK ST	2013, 2008, 2006, 2004, 2003, 2000, 1999, 1996, 1995, 1992, 1991, 1990, 1986, 1985, 1981, 1976, 1972, 1971, 1970, 1969, 1967, 1966, 1965, 1964, 1963, 1962, 1961, 1960, 1958, 1957, 1956, 1955, 1954, 1952, 1951, 1950, 1949, 1948, 1947, 1946, 1945, 1944, 1942, 1940, 1939, 1938, 1937, 1936, 1935, 1934, 1933, 1932, 1931, 1930, 1929, 1928, 1927, 1926, 1925, 1924, 1923, 1921, 1920
12101 SATICOY ST	2013, 2008, 2004, 2003, 2000, 1999, 1996, 1992, 1990, 1986, 1981, 1980, 1976, 1975, 1972, 1971, 1970, 1969, 1967, 1966, 1965, 1964, 1963, 1962, 1961, 1960, 1958, 1957, 1956, 1955, 1954, 1952, 1951, 1950, 1949, 1948, 1947, 1946, 1945, 1944, 1942, 1940, 1939, 1938, 1937, 1936, 1935, 1934, 1933, 1932, 1931, 1930, 1929, 1928, 1927, 1926, 1925, 1924, 1923, 1921, 1920
12101 SATICOY ST	2006, 2004, 2003, 2001, 2000, 1999, 1996, 1995, 1992, 1991, 1990, 1986, 1985, 1981, 1980, 1976, 1975, 1972, 1971, 1970, 1969, 1967, 1966, 1965, 1964, 1963, 1962, 1961, 1960, 1958, 1957, 1956, 1955, 1954, 1952, 1951, 1950, 1949, 1948, 1947, 1946, 1945, 1944, 1942, 1940, 1939, 1938, 1937, 1936, 1935, 1934, 1933, 1932, 1931, 1930, 1929, 1928, 1927, 1926, 1925, 1924, 1923, 1921, 1920
12103 SATICOY ST	2006, 2004, 2003, 2001, 2000, 1999, 1996, 1995, 1992, 1991, 1990, 1986, 1985, 1981, 1980, 1976, 1975, 1972, 1971, 1970, 1969, 1967, 1966, 1965, 1964, 1963, 1962, 1961, 1960, 1958, 1957, 1956, 1955, 1954, 1952, 1951, 1950, 1949, 1948, 1947, 1946, 1945, 1944, 1942, 1940, 1939, 1938, 1937, 1936, 1935, 1934, 1933, 1932, 1931, 1930, 1929, 1928, 1927, 1926, 1925, 1924, 1923, 1921, 1920
12103 SATICOY ST	2013, 2008, 2004, 2003, 2000, 1999, 1996, 1995, 1992, 1990, 1986, 1981, 1980, 1976, 1975, 1972, 1971, 1970, 1969, 1967, 1966, 1965, 1964, 1963, 1962, 1961, 1960, 1958, 1957, 1956, 1955, 1954, 1952, 1951, 1950, 1949, 1948, 1947, 1946, 1945, 1944, 1942, 1940, 1939, 1938, 1937, 1936, 1935, 1934, 1933, 1932, 1931, 1930, 1929, 1928, 1927, 1926, 1925, 1924, 1923, 1921, 1920
12105 SATICOY ST	2013, 2008, 2004, 2003, 2000, 1999, 1996, 1995, 1992, 1990, 1986, 1981, 1980, 1976, 1975, 1972, 1971, 1970, 1969, 1967, 1966, 1965, 1964, 1963, 1962, 1961, 1960, 1958, 1957, 1956, 1955, 1954, 1952, 1951, 1950, 1949, 1948, 1947, 1946, 1945, 1944, 1942, 1940, 1939, 1938, 1937, 1936, 1935, 1934, 1933, 1932, 1931, 1930, 1929, 1928, 1927, 1926, 1925, 1924, 1923, 1921, 1920

Address Researched	Address Not Identified in Research Source
12105 SATICOY ST	2006, 2004, 2003, 2001, 2000, 1999, 1996, 1995, 1992, 1991, 1990, 1986, 1985, 1981, 1980, 1976, 1975, 1972, 1971, 1970, 1969, 1967, 1966, 1965, 1964, 1963, 1962, 1961, 1960, 1958, 1957, 1956, 1955, 1954, 1952, 1951, 1950, 1949, 1948, 1947, 1946, 1945, 1944, 1942, 1940, 1939, 1938, 1937, 1936, 1935, 1934, 1933, 1932, 1931, 1930, 1929, 1928, 1927, 1926, 1925, 1924, 1923, 1921, 1920
12107 SATICOY ST	2013, 2008, 2006, 2004, 2003, 2000, 1999, 1996, 1995, 1992, 1991, 1990, 1986, 1985, 1981, 1980, 1976, 1975, 1972, 1971, 1970, 1969, 1967, 1966, 1965, 1964, 1963, 1962, 1961, 1960, 1958, 1957, 1956, 1955, 1954, 1952, 1951, 1950, 1949, 1948, 1947, 1946, 1945, 1944, 1942, 1940, 1939, 1938, 1937, 1936, 1935, 1934, 1933, 1932, 1931, 1930, 1929, 1928, 1927, 1926, 1925, 1924, 1923, 1921, 1920
12109 SATICOY ST	2013, 2008, 2004, 2003, 2001, 2000, 1999, 1996, 1995, 1992, 1991, 1990, 1986, 1985, 1981, 1980, 1976, 1975, 1972, 1971, 1970, 1969, 1967, 1966, 1965, 1964, 1963, 1962, 1961, 1960, 1958, 1957, 1956, 1955, 1954, 1952, 1951, 1950, 1949, 1948, 1947, 1946, 1945, 1944, 1942, 1940, 1939, 1938, 1937, 1936, 1935, 1934, 1933, 1932, 1931, 1930, 1929, 1928, 1927, 1926, 1925, 1924, 1923, 1921, 1920
12111 SATICOY ST	2013, 2008, 2004, 2003, 2000, 1999, 1996, 1992, 1990, 1986, 1981, 1980, 1976, 1975, 1972, 1971, 1970, 1969, 1967, 1966, 1965, 1964, 1963, 1962, 1961, 1960, 1958, 1957, 1956, 1955, 1954, 1952, 1951, 1950, 1949, 1948, 1947, 1946, 1945, 1944, 1942, 1940, 1939, 1938, 1937, 1936, 1935, 1934, 1933, 1932, 1931, 1930, 1929, 1928, 1927, 1926, 1925, 1924, 1923, 1921, 1920
12111 SATICOY ST	2006, 2004, 2003, 2001, 2000, 1999, 1996, 1995, 1992, 1991, 1990, 1986, 1985, 1981, 1980, 1976, 1975, 1972, 1971, 1970, 1969, 1967, 1966, 1965, 1964, 1963, 1962, 1961, 1960, 1958, 1957, 1956, 1955, 1954, 1952, 1951, 1950, 1949, 1948, 1947, 1946, 1945, 1944, 1942, 1940, 1939, 1938, 1937, 1936, 1935, 1934, 1933, 1932, 1931, 1930, 1929, 1928, 1927, 1926, 1925, 1924, 1923, 1921, 1920
12113 SATICOY ST	2008, 2006, 2004, 2003, 2001, 2000, 1999, 1996, 1995, 1992, 1991, 1990, 1986, 1985, 1981, 1980, 1976, 1975, 1972, 1971, 1970, 1969, 1967, 1966, 1965, 1964, 1963, 1962, 1961, 1960, 1958, 1957, 1956, 1955, 1954, 1952, 1951, 1950, 1949, 1948, 1947, 1946, 1945, 1944, 1942, 1940, 1939, 1938, 1937, 1936, 1935, 1934, 1933, 1932, 1931, 1930, 1929, 1928, 1927, 1926, 1925, 1924, 1923, 1921, 1920
12113 SATICOY ST	2013, 2008, 2004, 2003, 2000, 1999, 1996, 1995, 1992, 1991, 1990, 1986, 1985, 1981, 1980, 1976, 1975, 1972, 1971, 1970, 1969, 1967, 1966, 1965, 1964, 1963, 1962, 1961, 1960, 1958, 1957, 1956, 1955, 1954, 1952, 1951, 1950, 1949, 1948, 1947, 1946, 1945, 1944, 1942, 1940, 1939, 1938, 1937, 1936, 1935, 1934, 1933, 1932, 1931, 1930, 1929, 1928, 1927, 1926, 1925, 1924, 1923, 1921, 1920
12115 SATICOY ST	2013, 2008, 2004, 2003, 2000, 1999, 1996, 1995, 1992, 1991, 1990, 1986, 1985, 1981, 1980, 1976, 1975, 1972, 1971, 1970, 1969, 1967, 1966, 1965, 1964, 1963, 1962, 1961, 1960, 1958, 1957, 1956, 1955, 1954, 1952, 1951, 1950, 1949, 1948, 1947, 1946, 1945, 1944, 1942, 1940, 1939, 1938, 1937, 1936, 1935, 1934, 1933, 1932, 1931, 1930, 1929, 1928, 1927, 1926, 1925, 1924, 1923, 1921, 1920
12115 SATICOY ST	2006, 2004, 2003, 2001, 2000, 1999, 1996, 1995, 1992, 1991, 1990, 1986, 1985, 1981, 1980, 1976, 1975, 1972, 1971, 1970, 1969, 1967, 1966, 1965, 1964, 1963, 1962, 1961, 1960, 1958, 1957, 1956, 1955, 1954, 1952, 1951, 1950, 1949, 1948, 1947, 1946, 1945, 1944, 1942, 1940, 1939, 1938, 1937, 1936, 1935, 1934, 1933, 1932, 1931, 1930, 1929, 1928, 1927, 1926, 1925, 1924, 1923, 1921, 1920
12117 SATICOY ST	2006, 2004, 2003, 2001, 2000, 1999, 1996, 1995, 1992, 1991, 1990, 1986, 1985, 1981, 1980, 1976, 1975, 1972, 1971, 1970, 1969, 1967, 1966, 1965, 1964, 1963, 1962, 1961, 1960, 1958, 1957, 1956, 1955, 1954, 1952, 1951, 1950, 1949, 1948, 1947, 1946, 1945, 1944, 1942, 1940, 1939, 1938, 1937, 1936, 1935, 1934, 1933, 1932, 1931, 1930, 1929, 1928, 1927, 1926, 1925, 1924, 1923, 1921, 1920
12117 SATICOY ST	2013, 2008, 2004, 2003, 2000, 1999, 1996, 1995, 1992, 1991, 1990, 1986, 1985, 1981, 1980, 1976, 1975, 1972, 1971, 1970, 1969, 1967, 1966, 1965, 1964, 1963, 1962, 1961, 1960, 1958, 1957, 1956, 1955, 1954, 1952, 1951, 1950, 1949, 1948, 1947, 1946, 1945, 1944, 1942, 1940, 1939, 1938, 1937, 1936, 1935, 1934, 1933, 1932, 1931, 1930, 1929, 1928, 1927, 1926, 1925, 1924, 1923, 1921, 1920

Address Researched	Address Not Identified in Research Source
12119 SATICOY ST	2013, 2008, 2004, 2003, 2000, 1999, 1996, 1995, 1992, 1991, 1990, 1986, 1985, 1981, 1980, 1976, 1975, 1972, 1971, 1970, 1969, 1967, 1966, 1965, 1964, 1963, 1962, 1961, 1960, 1958, 1957, 1956, 1955, 1954, 1952, 1951, 1950, 1949, 1948, 1947, 1946, 1945, 1944, 1942, 1940, 1939, 1938, 1937, 1936, 1935, 1934, 1933, 1932, 1931, 1930, 1929, 1928, 1927, 1926, 1925, 1924, 1923, 1921, 1920
12119 SATICOY ST	2006, 2004, 2003, 2001, 2000, 1999, 1996, 1995, 1992, 1991, 1990, 1986, 1985, 1981, 1980, 1976, 1975, 1972, 1971, 1970, 1969, 1967, 1966, 1965, 1964, 1963, 1962, 1961, 1960, 1958, 1957, 1956, 1955, 1954, 1952, 1951, 1950, 1949, 1948, 1947, 1946, 1945, 1944, 1942, 1940, 1939, 1938, 1937, 1936, 1935, 1934, 1933, 1932, 1931, 1930, 1929, 1928, 1927, 1926, 1925, 1924, 1923, 1921, 1920
12120 SATICOY ST	2006, 2004, 2003, 2001, 2000, 1999, 1996, 1995, 1992, 1991, 1990, 1986, 1985, 1981, 1980, 1976, 1975, 1972, 1971, 1970, 1969, 1967, 1966, 1965, 1964, 1963, 1962, 1961, 1960, 1958, 1957, 1956, 1955, 1954, 1952, 1951, 1950, 1949, 1948, 1947, 1946, 1945, 1944, 1942, 1940, 1939, 1938, 1937, 1936, 1935, 1934, 1933, 1932, 1931, 1930, 1929, 1928, 1927, 1926, 1925, 1924, 1923, 1921, 1920
12120 SATICOY ST	2013, 2008, 2004, 2003, 2001, 2000, 1999, 1996, 1995, 1992, 1991, 1990, 1986, 1985, 1981, 1980, 1976, 1975, 1972, 1971, 1970, 1969, 1967, 1966, 1965, 1964, 1963, 1962, 1961, 1960, 1958, 1957, 1956, 1955, 1954, 1952, 1951, 1950, 1949, 1948, 1947, 1946, 1945, 1944, 1942, 1940, 1939, 1938, 1937, 1936, 1935, 1934, 1933, 1932, 1931, 1930, 1929, 1928, 1927, 1926, 1925, 1924, 1923, 1921, 1920
12130 SATICOY ST	2013, 2008, 2006, 2004, 2003, 2000, 1999, 1996, 1995, 1992, 1991, 1990, 1986, 1985, 1981, 1980, 1976, 1975, 1972, 1971, 1970, 1969, 1967, 1966, 1965, 1964, 1963, 1962, 1961, 1960, 1958, 1957, 1956, 1955, 1954, 1952, 1951, 1950, 1949, 1948, 1947, 1946, 1945, 1944, 1942, 1940, 1939, 1938, 1937, 1936, 1935, 1934, 1933, 1932, 1931, 1930, 1929, 1928, 1927, 1926, 1925, 1924, 1923, 1921, 1920
12131 KESWICK ST	2013, 2008, 2004, 2003, 2000, 1999, 1996, 1992, 1991, 1990, 1986, 1981, 1976, 1972, 1971, 1970, 1969, 1967, 1966, 1965, 1964, 1963, 1962, 1961, 1960, 1958, 1957, 1956, 1955, 1954, 1952, 1951, 1950, 1949, 1948, 1947, 1946, 1945, 1944, 1942, 1940, 1939, 1938, 1937, 1936, 1935, 1934, 1933, 1932, 1931, 1930, 1929, 1928, 1927, 1926, 1925, 1924, 1923, 1921, 1920
12131 WIXOM ST	2013, 2008, 2004, 2003, 2000, 1999, 1996, 1992, 1990, 1986, 1981, 1980, 1976, 1972, 1971, 1970, 1969, 1967, 1966, 1965, 1964, 1963, 1962, 1961, 1960, 1958, 1957, 1956, 1955, 1954, 1952, 1951, 1950, 1949, 1948, 1947, 1946, 1945, 1944, 1942, 1940, 1939, 1938, 1937, 1936, 1935, 1934, 1933, 1932, 1931, 1930, 1929, 1928, 1927, 1926, 1925, 1924, 1923, 1921, 1920
12131 WIXOM ST	2013, 2006, 2004, 2003, 2001, 2000, 1999, 1996, 1995, 1992, 1991, 1990, 1986, 1985, 1981, 1980, 1976, 1975, 1972, 1971, 1970, 1969, 1967, 1966, 1965, 1964, 1963, 1962, 1961, 1960, 1958, 1957, 1956, 1955, 1954, 1952, 1951, 1950, 1949, 1948, 1947, 1946, 1945, 1944, 1942, 1940, 1939, 1938, 1937, 1936, 1935, 1934, 1933, 1932, 1931, 1930, 1929, 1928, 1927, 1926, 1925, 1924, 1923, 1921, 1920
12132 WIXOM ST	2013, 2008, 2004, 2003, 2000, 1999, 1996, 1995, 1992, 1991, 1990, 1986, 1985, 1981, 1980, 1976, 1975, 1972, 1971, 1970, 1969, 1967, 1966, 1965, 1964, 1963, 1962, 1961, 1960, 1958, 1957, 1956, 1955, 1954, 1952, 1951, 1950, 1949, 1948, 1947, 1946, 1945, 1944, 1942, 1940, 1939, 1938, 1937, 1936, 1935, 1934, 1933, 1932, 1931, 1930, 1929, 1928, 1927, 1926, 1925, 1924, 1923, 1921, 1920
12135 WIXOM ST	2013, 2008, 2006, 2004, 2003, 2001, 2000, 1999, 1996, 1995, 1992, 1991, 1990, 1986, 1981, 1980, 1976, 1975, 1972, 1971, 1970, 1969, 1967, 1966, 1965, 1964, 1963, 1962, 1961, 1960, 1958, 1957, 1956, 1955, 1954, 1952, 1951, 1950, 1949, 1948, 1947, 1946, 1945, 1944, 1942, 1940, 1939, 1938, 1937, 1936, 1935, 1934, 1933, 1932, 1931, 1930, 1929, 1928, 1927, 1926, 1925, 1924, 1923, 1921, 1920
12137 KESWICK ST	2013, 2008, 2004, 2003, 2000, 1999, 1996, 1995, 1992, 1990, 1986, 1985, 1981, 1980, 1976, 1975, 1972, 1971, 1970, 1969, 1967, 1966, 1965, 1964, 1963, 1962, 1961, 1960, 1958, 1957, 1956, 1955, 1954, 1952, 1951, 1950, 1949, 1948, 1947, 1946, 1945, 1944, 1942, 1940, 1939, 1938, 1937, 1936, 1935, 1934, 1933, 1932, 1931, 1930, 1929, 1928, 1927, 1926, 1925, 1924, 1923, 1921, 1920

Address Researched	Address Not Identified in Research Source
12137 KESWICK ST	2013, 2006, 2004, 2003, 2001, 2000, 1999, 1996, 1995, 1992, 1991, 1990, 1986, 1985, 1981, 1980, 1976, 1975, 1972, 1971, 1970, 1969, 1967, 1966, 1965, 1964, 1963, 1962, 1961, 1960, 1958, 1957, 1956, 1955, 1954, 1952, 1951, 1950, 1949, 1948, 1947, 1946, 1945, 1944, 1942, 1940, 1939, 1938, 1937, 1936, 1935, 1934, 1933, 1932, 1931, 1930, 1929, 1928, 1927, 1926, 1925, 1924, 1923, 1921, 1920
12138 WIXOM ST	2013, 2008, 2004, 2003, 2000, 1999, 1996, 1995, 1992, 1991, 1990, 1986, 1985, 1981, 1980, 1976, 1975, 1972, 1971, 1970, 1969, 1967, 1966, 1965, 1964, 1963, 1962, 1961, 1960, 1958, 1957, 1956, 1955, 1954, 1952, 1951, 1950, 1949, 1948, 1947, 1946, 1945, 1944, 1942, 1940, 1939, 1938, 1937, 1936, 1935, 1934, 1933, 1932, 1931, 1930, 1929, 1928, 1927, 1926, 1925, 1924, 1923, 1921, 1920
12141 LULL ST	2013, 2008, 2004, 2003, 2000, 1999, 1996, 1995, 1992, 1991, 1990, 1986, 1985, 1981, 1980, 1976, 1975, 1972, 1971, 1969, 1967, 1966, 1965, 1964, 1963, 1961, 1960, 1958, 1957, 1956, 1955, 1954, 1952, 1951, 1950, 1949, 1948, 1947, 1946, 1945, 1944, 1942, 1940, 1939, 1938, 1937, 1936, 1935, 1934, 1933, 1932, 1931, 1930, 1929, 1928, 1927, 1926, 1925, 1924, 1923, 1921, 1920
12141 SATICOY ST	2013, 2008, 2006, 2004, 2003, 2000, 1999, 1996, 1995, 1992, 1991, 1990, 1986, 1985, 1981, 1980, 1976, 1975, 1972, 1971, 1970, 1969, 1967, 1966, 1965, 1964, 1963, 1962, 1961, 1960, 1958, 1957, 1956, 1955, 1954, 1952, 1951, 1950, 1949, 1948, 1947, 1946, 1945, 1944, 1942, 1940, 1939, 1938, 1937, 1936, 1935, 1934, 1933, 1932, 1931, 1930, 1929, 1928, 1927, 1926, 1925, 1924, 1923, 1921, 1920
12141 WIXOM ST	2013, 2008, 2004, 2003, 2000, 1999, 1996, 1995, 1992, 1991, 1990, 1986, 1985, 1981, 1980, 1976, 1975, 1972, 1971, 1970, 1969, 1967, 1966, 1965, 1964, 1963, 1962, 1961, 1960, 1958, 1957, 1956, 1955, 1954, 1952, 1951, 1950, 1949, 1948, 1947, 1946, 1945, 1944, 1942, 1940, 1939, 1938, 1937, 1936, 1935, 1934, 1933, 1932, 1931, 1930, 1929, 1928, 1927, 1926, 1925, 1924, 1923, 1921, 1920
12142 KESWICK ST	2013, 2008, 2004, 2003, 2000, 1999, 1996, 1995, 1992, 1991, 1990, 1986, 1985, 1981, 1980, 1976, 1975, 1972, 1971, 1970, 1969, 1967, 1966, 1965, 1964, 1963, 1962, 1961, 1960, 1958, 1957, 1956, 1955, 1954, 1952, 1951, 1950, 1949, 1948, 1947, 1946, 1945, 1944, 1942, 1940, 1939, 1938, 1937, 1936, 1935, 1934, 1933, 1932, 1931, 1930, 1929, 1928, 1927, 1926, 1925, 1924, 1923, 1921, 1920
12143 KESWICK ST	2013, 2008, 2004, 2003, 2000, 1999, 1996, 1995, 1992, 1991, 1990, 1986, 1981, 1976, 1972, 1971, 1970, 1969, 1967, 1966, 1965, 1964, 1963, 1962, 1961, 1960, 1958, 1957, 1956, 1955, 1954, 1952, 1951, 1950, 1949, 1948, 1947, 1946, 1945, 1944, 1942, 1940, 1939, 1938, 1937, 1936, 1935, 1934, 1933, 1932, 1931, 1930, 1929, 1928, 1927, 1926, 1925, 1924, 1923, 1921, 1920
12144 WIXOM ST	2013, 2008, 2004, 2003, 2000, 1999, 1996, 1992, 1991, 1990, 1986, 1981, 1980, 1976, 1972, 1971, 1970, 1969, 1967, 1966, 1965, 1964, 1963, 1962, 1961, 1960, 1958, 1957, 1956, 1955, 1954, 1952, 1951, 1950, 1949, 1948, 1947, 1946, 1945, 1944, 1942, 1940, 1939, 1938, 1937, 1936, 1935, 1934, 1933, 1932, 1931, 1930, 1929, 1928, 1927, 1926, 1925, 1924, 1923, 1921, 1920
12144 WIXOM ST	2013, 2006, 2004, 2003, 2001, 2000, 1999, 1996, 1995, 1992, 1991, 1990, 1986, 1985, 1981, 1980, 1976, 1975, 1972, 1971, 1970, 1969, 1967, 1966, 1965, 1964, 1963, 1962, 1961, 1960, 1958, 1957, 1956, 1955, 1954, 1952, 1951, 1950, 1949, 1948, 1947, 1946, 1945, 1944, 1942, 1940, 1939, 1938, 1937, 1936, 1935, 1934, 1933, 1932, 1931, 1930, 1929, 1928, 1927, 1926, 1925, 1924, 1923, 1921, 1920
12145 WIXOM ST	2013, 2008, 2004, 2003, 2000, 1999, 1996, 1995, 1992, 1991, 1990, 1986, 1985, 1981, 1980, 1976, 1975, 1972, 1971, 1970, 1969, 1967, 1966, 1965, 1964, 1963, 1962, 1961, 1960, 1958, 1957, 1956, 1955, 1954, 1952, 1951, 1950, 1949, 1948, 1947, 1946, 1945, 1944, 1942, 1940, 1939, 1938, 1937, 1936, 1935, 1934, 1933, 1932, 1931, 1930, 1929, 1928, 1927, 1926, 1925, 1924, 1923, 1921, 1920
12146 LULL ST	2013, 2008, 2004, 2003, 2000, 1999, 1996, 1995, 1992, 1991, 1990, 1986, 1985, 1981, 1980, 1976, 1975, 1972, 1971, 1970, 1969, 1967, 1966, 1965, 1964, 1963, 1961, 1960, 1958, 1957, 1955, 1954, 1952, 1951, 1950, 1949, 1948, 1947, 1946, 1945, 1944, 1942, 1940, 1939, 1938, 1937, 1936, 1935, 1934, 1933, 1932, 1931, 1930, 1929, 1928, 1927, 1926, 1925, 1924, 1923, 1921, 1920

Address Researched	Address Not Identified in Research Source
12147 LULL ST	2013, 2008, 2004, 2003, 2000, 1999, 1996, 1995, 1992, 1991, 1990, 1986, 1985, 1981, 1980, 1976, 1975, 1972, 1971, 1970, 1969, 1967, 1966, 1965, 1964, 1963, 1961, 1960, 1958, 1957, 1956, 1955, 1954, 1952, 1951, 1950, 1949, 1948, 1947, 1946, 1945, 1944, 1942, 1940, 1939, 1938, 1937, 1936, 1935, 1934, 1933, 1932, 1931, 1930, 1929, 1928, 1927, 1926, 1925, 1924, 1923, 1921, 1920
12147 SATICOY ST	2013, 2008, 2004, 2003, 2000, 1999, 1996, 1995, 1992, 1991, 1990, 1986, 1985, 1981, 1980, 1976, 1972, 1971, 1970, 1969, 1967, 1966, 1965, 1964, 1963, 1962, 1961, 1960, 1958, 1957, 1956, 1955, 1954, 1952, 1951, 1950, 1949, 1948, 1947, 1946, 1945, 1944, 1942, 1940, 1939, 1938, 1937, 1936, 1935, 1934, 1933, 1932, 1931, 1930, 1929, 1928, 1927, 1926, 1925, 1924, 1923, 1921, 1920
12147 SATICOY ST	2008, 2006, 2004, 2003, 2001, 2000, 1999, 1996, 1995, 1992, 1991, 1990, 1986, 1985, 1981, 1980, 1976, 1975, 1972, 1971, 1970, 1969, 1967, 1966, 1965, 1964, 1963, 1962, 1961, 1960, 1958, 1957, 1956, 1955, 1954, 1952, 1951, 1950, 1949, 1948, 1947, 1946, 1945, 1944, 1942, 1940, 1939, 1938, 1937, 1936, 1935, 1934, 1933, 1932, 1931, 1930, 1929, 1928, 1927, 1926, 1925, 1924, 1923, 1921, 1920
12149 KESWICK ST	2013, 2008, 2004, 2003, 2000, 1999, 1996, 1995, 1992, 1990, 1986, 1985, 1981, 1980, 1976, 1972, 1971, 1970, 1969, 1967, 1966, 1965, 1964, 1963, 1962, 1961, 1960, 1958, 1957, 1956, 1955, 1954, 1952, 1951, 1950, 1949, 1948, 1947, 1946, 1945, 1944, 1942, 1940, 1939, 1938, 1937, 1936, 1935, 1934, 1933, 1932, 1931, 1930, 1929, 1928, 1927, 1926, 1925, 1924, 1923, 1921, 1920
12150 SATICOY ST	2013, 2008, 2006, 2004, 2003, 2000, 1999, 1996, 1995, 1992, 1991, 1990, 1986, 1985, 1981, 1980, 1976, 1975, 1972, 1971, 1970, 1969, 1967, 1966, 1965, 1964, 1963, 1962, 1961, 1960, 1958, 1957, 1956, 1955, 1954, 1952, 1951, 1950, 1949, 1948, 1947, 1946, 1945, 1944, 1942, 1940, 1939, 1938, 1937, 1936, 1935, 1934, 1933, 1932, 1931, 1930, 1929, 1928, 1927, 1926, 1925, 1924, 1923, 1921, 1920
12150 WIXOM ST	2013, 2008, 2004, 2003, 2000, 1999, 1996, 1992, 1990, 1986, 1981, 1980, 1976, 1972, 1971, 1970, 1969, 1967, 1966, 1965, 1964, 1963, 1962, 1961, 1960, 1958, 1957, 1956, 1955, 1954, 1952, 1951, 1950, 1949, 1948, 1947, 1946, 1945, 1944, 1942, 1940, 1939, 1938, 1937, 1936, 1935, 1934, 1933, 1932, 1931, 1930, 1929, 1928, 1927, 1926, 1925, 1924, 1923, 1921, 1920
12151 SATICOY ST	2013, 2008, 2004, 2003, 2000, 1999, 1996, 1995, 1992, 1991, 1990, 1986, 1981, 1980, 1976, 1972, 1971, 1970, 1969, 1967, 1966, 1965, 1964, 1963, 1962, 1961, 1960, 1958, 1957, 1956, 1955, 1954, 1952, 1951, 1950, 1949, 1948, 1947, 1946, 1945, 1944, 1942, 1940, 1939, 1938, 1937, 1936, 1935, 1934, 1933, 1932, 1931, 1930, 1929, 1928, 1927, 1926, 1925, 1924, 1923, 1921, 1920
12151 WIXOM ST	2013, 2008, 2004, 2003, 2000, 1999, 1996, 1995, 1992, 1991, 1990, 1986, 1985, 1981, 1980, 1976, 1975, 1972, 1971, 1970, 1969, 1967, 1966, 1965, 1964, 1963, 1962, 1961, 1960, 1958, 1957, 1956, 1955, 1954, 1952, 1951, 1950, 1949, 1948, 1947, 1946, 1945, 1944, 1942, 1940, 1939, 1938, 1937, 1936, 1935, 1934, 1933, 1932, 1931, 1930, 1929, 1928, 1927, 1926, 1925, 1924, 1923, 1921, 1920
12151 WIXOM ST	2013, 2006, 2004, 2003, 2001, 2000, 1999, 1996, 1995, 1992, 1991, 1990, 1986, 1985, 1981, 1980, 1976, 1975, 1972, 1971, 1970, 1969, 1967, 1966, 1965, 1964, 1963, 1962, 1961, 1960, 1958, 1957, 1956, 1955, 1954, 1952, 1951, 1950, 1949, 1948, 1947, 1946, 1945, 1944, 1942, 1940, 1939, 1938, 1937, 1936, 1935, 1934, 1933, 1932, 1931, 1930, 1929, 1928, 1927, 1926, 1925, 1924, 1923, 1921, 1920
12152 KESWICK ST	2013, 2008, 2004, 2003, 2000, 1999, 1996, 1992, 1991, 1990, 1986, 1985, 1981, 1976, 1975, 1972, 1971, 1969, 1967, 1966, 1965, 1964, 1963, 1961, 1960, 1958, 1957, 1955, 1954, 1952, 1951, 1950, 1949, 1948, 1947, 1946, 1945, 1944, 1942, 1940, 1939, 1938, 1937, 1936, 1935, 1934, 1933, 1932, 1931, 1930, 1929, 1928, 1927, 1926, 1925, 1924, 1923, 1921, 1920
12152 LULL ST	2013, 2008, 2004, 2003, 2000, 1999, 1996, 1995, 1992, 1991, 1990, 1986, 1985, 1981, 1976, 1975, 1972, 1971, 1969, 1967, 1966, 1965, 1964, 1963, 1961, 1960, 1958, 1957, 1956, 1955, 1954, 1952, 1951, 1950, 1949, 1948, 1947, 1946, 1945, 1944, 1942, 1940, 1939, 1938, 1937, 1936, 1935, 1934, 1933, 1932, 1931, 1930, 1929, 1928, 1927, 1926, 1925, 1924, 1923, 1921, 1920

Address Researched	Address Not Identified in Research Source
12153 LULL ST	2013, 2008, 2004, 2003, 2000, 1999, 1996, 1995, 1992, 1991, 1990, 1986, 1985, 1981, 1976, 1975, 1972, 1971, 1969, 1967, 1966, 1965, 1964, 1963, 1962, 1961, 1960, 1958, 1957, 1956, 1955, 1954, 1952, 1951, 1950, 1949, 1948, 1947, 1946, 1945, 1944, 1942, 1940, 1939, 1938, 1937, 1936, 1935, 1934, 1933, 1932, 1931, 1930, 1929, 1928, 1927, 1926, 1925, 1924, 1923, 1921, 1920
12155 KESWICK ST	2013, 2008, 2004, 2003, 2000, 1999, 1996, 1992, 1991, 1990, 1986, 1985, 1981, 1976, 1972, 1971, 1970, 1969, 1967, 1966, 1965, 1964, 1963, 1962, 1961, 1960, 1958, 1957, 1956, 1955, 1954, 1952, 1951, 1950, 1949, 1948, 1947, 1946, 1945, 1944, 1942, 1940, 1939, 1938, 1937, 1936, 1935, 1934, 1933, 1932, 1931, 1930, 1929, 1928, 1927, 1926, 1925, 1924, 1923, 1921, 1920
12155 SATICOY ST	2013, 2008, 2004, 2003, 2001, 2000, 1999, 1996, 1995, 1992, 1991, 1990, 1986, 1985, 1981, 1980, 1976, 1975, 1972, 1971, 1970, 1969, 1967, 1966, 1965, 1964, 1963, 1962, 1961, 1960, 1958, 1957, 1956, 1955, 1954, 1952, 1951, 1950, 1949, 1948, 1947, 1946, 1945, 1944, 1942, 1940, 1939, 1938, 1937, 1936, 1935, 1934, 1933, 1932, 1931, 1930, 1929, 1928, 1927, 1926, 1925, 1924, 1923, 1921, 1920
12156 KESWICK ST	2013, 2008, 2004, 2003, 2001, 2000, 1999, 1996, 1995, 1992, 1991, 1990, 1986, 1985, 1981, 1980, 1976, 1972, 1971, 1970, 1969, 1967, 1966, 1965, 1964, 1963, 1962, 1961, 1960, 1958, 1957, 1956, 1955, 1954, 1952, 1951, 1950, 1949, 1948, 1947, 1946, 1945, 1944, 1942, 1940, 1939, 1938, 1937, 1936, 1935, 1934, 1933, 1932, 1931, 1930, 1929, 1928, 1927, 1926, 1925, 1924, 1923, 1921, 1920
12156 WIXOM ST	2013, 2008, 2004, 2003, 2000, 1999, 1996, 1995, 1992, 1991, 1990, 1986, 1981, 1980, 1976, 1975, 1972, 1971, 1970, 1969, 1967, 1966, 1965, 1964, 1963, 1962, 1961, 1960, 1958, 1957, 1956, 1955, 1954, 1952, 1951, 1950, 1949, 1948, 1947, 1946, 1945, 1944, 1942, 1940, 1939, 1938, 1937, 1936, 1935, 1934, 1933, 1932, 1931, 1930, 1929, 1928, 1927, 1926, 1925, 1924, 1923, 1921, 1920
12157 LULL ST	2013, 2008, 2004, 2003, 2000, 1999, 1996, 1995, 1992, 1991, 1990, 1986, 1985, 1981, 1976, 1975, 1972, 1971, 1969, 1967, 1966, 1965, 1964, 1963, 1961, 1960, 1958, 1957, 1955, 1954, 1952, 1951, 1950, 1949, 1948, 1947, 1946, 1945, 1944, 1942, 1940, 1939, 1938, 1937, 1936, 1935, 1934, 1933, 1932, 1931, 1930, 1929, 1928, 1927, 1926, 1925, 1924, 1923, 1921, 1920
12158 LULL ST	2013, 2008, 2004, 2003, 2000, 1999, 1996, 1995, 1992, 1991, 1990, 1986, 1985, 1981, 1980, 1976, 1975, 1972, 1971, 1969, 1967, 1966, 1965, 1964, 1963, 1961, 1960, 1958, 1957, 1955, 1954, 1952, 1951, 1950, 1949, 1948, 1947, 1946, 1945, 1944, 1942, 1940, 1939, 1938, 1937, 1936, 1935, 1934, 1933, 1932, 1931, 1930, 1929, 1928, 1927, 1926, 1925, 1924, 1923, 1921, 1920
12159 WIXOM ST	2013, 2008, 2006, 2004, 2003, 2000, 1999, 1996, 1995, 1992, 1991, 1990, 1986, 1985, 1981, 1980, 1976, 1975, 1972, 1971, 1970, 1969, 1967, 1966, 1965, 1964, 1963, 1962, 1961, 1960, 1958, 1957, 1956, 1955, 1954, 1952, 1951, 1950, 1949, 1948, 1947, 1946, 1945, 1944, 1942, 1940, 1939, 1938, 1937, 1936, 1935, 1934, 1933, 1932, 1931, 1930, 1929, 1928, 1927, 1926, 1925, 1924, 1923, 1921, 1920
12160 KESWICK ST	2013, 2008, 2004, 2003, 2000, 1999, 1996, 1995, 1992, 1991, 1990, 1986, 1985, 1981, 1980, 1976, 1975, 1972, 1971, 1970, 1969, 1967, 1966, 1965, 1964, 1963, 1962, 1961, 1960, 1958, 1957, 1956, 1955, 1954, 1952, 1951, 1950, 1949, 1948, 1947, 1946, 1945, 1944, 1942, 1940, 1939, 1938, 1937, 1936, 1935, 1934, 1933, 1932, 1931, 1930, 1929, 1928, 1927, 1926, 1925, 1924, 1923, 1921, 1920
12161 LULL ST	2013, 2008, 2004, 2003, 2000, 1999, 1996, 1995, 1992, 1991, 1990, 1986, 1985, 1981, 1976, 1975, 1972, 1971, 1969, 1967, 1966, 1965, 1964, 1963, 1961, 1960, 1958, 1957, 1955, 1954, 1952, 1951, 1950, 1949, 1948, 1947, 1946, 1945, 1944, 1942, 1940, 1939, 1938, 1937, 1936, 1935, 1934, 1933, 1932, 1931, 1930, 1929, 1928, 1927, 1926, 1925, 1924, 1923, 1921, 1920
12161 SATICOY ST	2013, 2008, 2004, 2003, 2000, 1999, 1996, 1992, 1990, 1986, 1985, 1981, 1980, 1976, 1975, 1972, 1971, 1970, 1969, 1967, 1966, 1965, 1964, 1963, 1962, 1961, 1960, 1958, 1957, 1956, 1955, 1954, 1952, 1951, 1950, 1949, 1948, 1947, 1946, 1945, 1944, 1942, 1940, 1939, 1938, 1937, 1936, 1935, 1934, 1933, 1932, 1931, 1930, 1929, 1928, 1927, 1926, 1925, 1924, 1923, 1921, 1920

Address Researched	Address Not Identified in Research Source
12161 WIXOM ST	2013, 2008, 2004, 2003, 2000, 1999, 1996, 1995, 1992, 1991, 1990, 1986, 1985, 1981, 1980, 1976, 1972, 1971, 1970, 1969, 1967, 1966, 1965, 1964, 1963, 1962, 1961, 1960, 1958, 1957, 1956, 1955, 1954, 1952, 1951, 1950, 1949, 1948, 1947, 1946, 1945, 1944, 1942, 1940, 1939, 1938, 1937, 1936, 1935, 1934, 1933, 1932, 1931, 1930, 1929, 1928, 1927, 1926, 1925, 1924, 1923, 1921, 1920
12161 WIXOM ST	2013, 2006, 2004, 2003, 2001, 2000, 1999, 1996, 1995, 1992, 1991, 1990, 1986, 1985, 1981, 1980, 1976, 1975, 1972, 1971, 1970, 1969, 1967, 1966, 1965, 1964, 1963, 1962, 1961, 1960, 1958, 1957, 1956, 1955, 1954, 1952, 1951, 1950, 1949, 1948, 1947, 1946, 1945, 1944, 1942, 1940, 1939, 1938, 1937, 1936, 1935, 1934, 1933, 1932, 1931, 1930, 1929, 1928, 1927, 1926, 1925, 1924, 1923, 1921, 1920
12162 WIXOM ST	2013, 2008, 2004, 2003, 2000, 1999, 1996, 1995, 1992, 1991, 1990, 1986, 1985, 1981, 1980, 1976, 1975, 1972, 1971, 1970, 1969, 1967, 1966, 1965, 1964, 1963, 1962, 1961, 1960, 1958, 1957, 1956, 1955, 1954, 1952, 1951, 1950, 1949, 1948, 1947, 1946, 1945, 1944, 1942, 1940, 1939, 1938, 1937, 1936, 1935, 1934, 1933, 1932, 1931, 1930, 1929, 1928, 1927, 1926, 1925, 1924, 1923, 1921, 1920
12164 LULL ST	2013, 2008, 2004, 2003, 2000, 1999, 1996, 1995, 1992, 1991, 1990, 1986, 1985, 1981, 1980, 1976, 1975, 1972, 1971, 1969, 1967, 1966, 1965, 1964, 1963, 1961, 1960, 1958, 1957, 1955, 1954, 1952, 1951, 1950, 1949, 1948, 1947, 1946, 1945, 1944, 1942, 1940, 1939, 1938, 1937, 1936, 1935, 1934, 1933, 1932, 1931, 1930, 1929, 1928, 1927, 1926, 1925, 1924, 1923, 1921, 1920
12167 KESWICK ST	2013, 2008, 2004, 2003, 2000, 1999, 1996, 1995, 1992, 1991, 1990, 1986, 1981, 1976, 1972, 1971, 1970, 1969, 1967, 1966, 1965, 1964, 1963, 1962, 1961, 1960, 1958, 1957, 1956, 1955, 1954, 1952, 1951, 1950, 1949, 1948, 1947, 1946, 1945, 1944, 1942, 1940, 1939, 1938, 1937, 1936, 1935, 1934, 1933, 1932, 1931, 1930, 1929, 1928, 1927, 1926, 1925, 1924, 1923, 1921, 1920
12170 LULL ST	2013, 2008, 2004, 2003, 2000, 1999, 1996, 1995, 1992, 1991, 1990, 1986, 1985, 1981, 1976, 1975, 1972, 1971, 1969, 1967, 1966, 1965, 1964, 1963, 1961, 1960, 1957, 1955, 1954, 1952, 1951, 1950, 1949, 1948, 1947, 1946, 1945, 1944, 1942, 1940, 1939, 1938, 1937, 1936, 1935, 1934, 1933, 1932, 1931, 1930, 1929, 1928, 1927, 1926, 1925, 1924, 1923, 1921, 1920
12175 KESWICK ST	2013, 2008, 2004, 2003, 2000, 1999, 1996, 1992, 1990, 1986, 1981, 1976, 1972, 1971, 1970, 1969, 1967, 1966, 1965, 1964, 1963, 1962, 1961, 1960, 1958, 1957, 1956, 1955, 1954, 1952, 1951, 1950, 1949, 1948, 1947, 1946, 1945, 1944, 1942, 1940, 1939, 1938, 1937, 1936, 1935, 1934, 1933, 1932, 1931, 1930, 1929, 1928, 1927, 1926, 1925, 1924, 1923, 1921, 1920
12181 KESWICK ST	2013, 2008, 2004, 2003, 2001, 2000, 1999, 1996, 1995, 1992, 1991, 1990, 1986, 1985, 1981, 1980, 1976, 1975, 1972, 1971, 1970, 1969, 1967, 1966, 1965, 1964, 1963, 1962, 1961, 1960, 1958, 1957, 1956, 1955, 1954, 1952, 1951, 1950, 1949, 1948, 1947, 1946, 1945, 1944, 1942, 1940, 1939, 1938, 1937, 1936, 1935, 1934, 1933, 1932, 1931, 1930, 1929, 1928, 1927, 1926, 1925, 1924, 1923, 1921, 1920
12200 WIXOM ST	2013, 2008, 2004, 2003, 2000, 1999, 1996, 1995, 1992, 1991, 1990, 1986, 1985, 1981, 1980, 1976, 1972, 1971, 1970, 1969, 1967, 1966, 1965, 1964, 1963, 1962, 1961, 1960, 1958, 1957, 1956, 1955, 1954, 1952, 1951, 1950, 1949, 1948, 1947, 1946, 1945, 1944, 1942, 1940, 1939, 1938, 1937, 1936, 1935, 1934, 1933, 1932, 1931, 1930, 1929, 1928, 1927, 1926, 1925, 1924, 1923, 1921, 1920
12201 WIXOM ST	2013, 2008, 2004, 2003, 2000, 1999, 1996, 1995, 1992, 1991, 1990, 1986, 1985, 1981, 1980, 1976, 1975, 1972, 1971, 1970, 1969, 1967, 1966, 1965, 1964, 1963, 1962, 1961, 1960, 1958, 1957, 1956, 1955, 1954, 1952, 1951, 1950, 1949, 1948, 1947, 1946, 1945, 1944, 1942, 1940, 1939, 1938, 1937, 1936, 1935, 1934, 1933, 1932, 1931, 1930, 1929, 1928, 1927, 1926, 1925, 1924, 1923, 1921, 1920
12204 WIXOM ST	2013, 2008, 2004, 2003, 2000, 1999, 1996, 1995, 1992, 1991, 1990, 1986, 1985, 1981, 1980, 1976, 1975, 1972, 1971, 1970, 1969, 1967, 1966, 1965, 1964, 1963, 1962, 1961, 1960, 1958, 1957, 1956, 1955, 1954, 1952, 1951, 1950, 1949, 1948, 1947, 1946, 1945, 1944, 1942, 1940, 1939, 1938, 1937, 1936, 1935, 1934, 1933, 1932, 1931, 1930, 1929, 1928, 1927, 1926, 1925, 1924, 1923, 1921, 1920

Address Researched	Address Not Identified in Research Source
12205 SATICOY ST	2013, 2008, 2004, 2003, 2000, 1999, 1996, 1995, 1992, 1991, 1990, 1986, 1985, 1981, 1980, 1976, 1975, 1972, 1971, 1970, 1969, 1967, 1966, 1965, 1964, 1963, 1962, 1961, 1960, 1958, 1957, 1956, 1955, 1954, 1952, 1951, 1950, 1949, 1948, 1947, 1946, 1945, 1944, 1942, 1940, 1939, 1938, 1937, 1936, 1935, 1934, 1933, 1932, 1931, 1930, 1929, 1928, 1927, 1926, 1925, 1924, 1923, 1921, 1920
12205 SATICOY ST	2008, 2006, 2004, 2003, 2001, 2000, 1999, 1996, 1995, 1992, 1991, 1990, 1986, 1985, 1981, 1980, 1976, 1975, 1972, 1971, 1970, 1969, 1967, 1966, 1965, 1964, 1963, 1962, 1961, 1960, 1958, 1957, 1956, 1955, 1954, 1952, 1951, 1950, 1949, 1948, 1947, 1946, 1945, 1944, 1942, 1940, 1939, 1938, 1937, 1936, 1935, 1934, 1933, 1932, 1931, 1930, 1929, 1928, 1927, 1926, 1925, 1924, 1923, 1921, 1920
12210 WIXOM ST	2013, 2006, 2004, 2003, 2001, 2000, 1999, 1996, 1995, 1992, 1991, 1990, 1986, 1985, 1981, 1980, 1976, 1975, 1972, 1971, 1970, 1969, 1967, 1966, 1965, 1964, 1963, 1962, 1961, 1960, 1958, 1957, 1956, 1955, 1954, 1952, 1951, 1950, 1949, 1948, 1947, 1946, 1945, 1944, 1942, 1940, 1939, 1938, 1937, 1936, 1935, 1934, 1933, 1932, 1931, 1930, 1929, 1928, 1927, 1926, 1925, 1924, 1923, 1921, 1920
12210 WIXOM ST	2013, 2008, 2004, 2003, 2000, 1999, 1996, 1995, 1992, 1991, 1990, 1986, 1981, 1980, 1976, 1972, 1971, 1970, 1969, 1967, 1966, 1965, 1964, 1963, 1962, 1961, 1960, 1958, 1957, 1956, 1955, 1954, 1952, 1951, 1950, 1949, 1948, 1947, 1946, 1945, 1944, 1942, 1940, 1939, 1938, 1937, 1936, 1935, 1934, 1933, 1932, 1931, 1930, 1929, 1928, 1927, 1926, 1925, 1924, 1923, 1921, 1920
12211 WIXOM ST	2013, 2008, 2004, 2003, 2000, 1999, 1996, 1995, 1992, 1991, 1990, 1986, 1985, 1981, 1980, 1976, 1975, 1972, 1971, 1970, 1969, 1967, 1966, 1965, 1964, 1963, 1962, 1961, 1960, 1958, 1957, 1956, 1955, 1954, 1952, 1951, 1950, 1949, 1948, 1947, 1946, 1945, 1944, 1942, 1940, 1939, 1938, 1937, 1936, 1935, 1934, 1933, 1932, 1931, 1930, 1929, 1928, 1927, 1926, 1925, 1924, 1923, 1921, 1920
12216 WIXOM ST	2013, 2008, 2004, 2003, 2000, 1999, 1996, 1995, 1992, 1991, 1990, 1986, 1981, 1980, 1976, 1972, 1971, 1970, 1969, 1967, 1966, 1965, 1964, 1963, 1962, 1961, 1960, 1958, 1957, 1956, 1955, 1954, 1952, 1951, 1950, 1949, 1948, 1947, 1946, 1945, 1944, 1942, 1940, 1939, 1938, 1937, 1936, 1935, 1934, 1933, 1932, 1931, 1930, 1929, 1928, 1927, 1926, 1925, 1924, 1923, 1921, 1920
12216 WIXOM ST	2013, 2006, 2004, 2003, 2001, 2000, 1999, 1996, 1995, 1992, 1991, 1990, 1986, 1985, 1981, 1980, 1976, 1975, 1972, 1971, 1970, 1969, 1967, 1966, 1965, 1964, 1963, 1962, 1961, 1960, 1958, 1957, 1956, 1955, 1954, 1952, 1951, 1950, 1949, 1948, 1947, 1946, 1945, 1944, 1942, 1940, 1939, 1938, 1937, 1936, 1935, 1934, 1933, 1932, 1931, 1930, 1929, 1928, 1927, 1926, 1925, 1924, 1923, 1921, 1920
12217 WIXOM ST	2013, 2006, 2004, 2003, 2001, 2000, 1999, 1996, 1995, 1992, 1991, 1990, 1986, 1985, 1981, 1980, 1976, 1975, 1972, 1971, 1970, 1969, 1967, 1966, 1965, 1964, 1963, 1962, 1961, 1960, 1958, 1957, 1956, 1955, 1954, 1952, 1951, 1950, 1949, 1948, 1947, 1946, 1945, 1944, 1942, 1940, 1939, 1938, 1937, 1936, 1935, 1934, 1933, 1932, 1931, 1930, 1929, 1928, 1927, 1926, 1925, 1924, 1923, 1921, 1920
12217 WIXOM ST	2013, 2008, 2004, 2003, 2000, 1999, 1996, 1995, 1992, 1991, 1990, 1986, 1981, 1980, 1976, 1972, 1971, 1970, 1969, 1967, 1966, 1965, 1964, 1963, 1962, 1961, 1960, 1957, 1956, 1955, 1954, 1952, 1951, 1950, 1949, 1948, 1947, 1946, 1945, 1944, 1942, 1940, 1939, 1938, 1937, 1936, 1935, 1934, 1933, 1932, 1931, 1930, 1929, 1928, 1927, 1926, 1925, 1924, 1923, 1921, 1920
12222 WIXOM ST	2013, 2008, 2006, 2004, 2003, 2001, 2000, 1999, 1996, 1995, 1992, 1991, 1990, 1986, 1985, 1981, 1980, 1976, 1972, 1971, 1970, 1969, 1967, 1966, 1965, 1964, 1963, 1962, 1961, 1960, 1958, 1957, 1956, 1955, 1954, 1952, 1951, 1950, 1949, 1948, 1947, 1946, 1945, 1944, 1942, 1940, 1939, 1938, 1937, 1936, 1935, 1934, 1933, 1932, 1931, 1930, 1929, 1928, 1927, 1926, 1925, 1924, 1923, 1921, 1920
12224 MILLDALE CT	2013, 2008, 2004, 2003, 2001, 2000, 1999, 1996, 1995, 1992, 1991, 1990, 1986, 1985, 1981, 1976, 1975, 1972, 1971, 1970, 1969, 1967, 1966, 1965, 1964, 1963, 1961, 1960, 1958, 1957, 1955, 1954, 1952, 1951, 1950, 1949, 1948, 1947, 1946, 1945, 1944, 1942, 1940, 1939, 1938, 1937, 1936, 1935, 1934, 1933, 1932, 1931, 1930, 1929, 1928, 1927, 1926, 1925, 1924, 1923, 1921, 1920

Address Researched	Address Not Identified in Research Source
12225 MILLDALE CT	2013, 2008, 2004, 2003, 2001, 2000, 1999, 1996, 1995, 1992, 1991, 1990, 1986, 1981, 1980, 1976, 1975, 1972, 1971, 1970, 1969, 1967, 1966, 1965, 1964, 1963, 1961, 1960, 1958, 1957, 1955, 1954, 1952, 1951, 1950, 1949, 1948, 1947, 1946, 1945, 1944, 1942, 1940, 1939, 1938, 1937, 1936, 1935, 1934, 1933, 1932, 1931, 1930, 1929, 1928, 1927, 1926, 1925, 1924, 1923, 1921, 1920
12228 MILLDALE CT	2013, 2008, 2004, 2003, 2001, 2000, 1999, 1996, 1995, 1992, 1991, 1990, 1986, 1985, 1981, 1980, 1976, 1975, 1972, 1971, 1969, 1967, 1966, 1965, 1964, 1963, 1961, 1960, 1958, 1957, 1955, 1954, 1952, 1951, 1950, 1949, 1948, 1947, 1946, 1945, 1944, 1942, 1940, 1939, 1938, 1937, 1936, 1935, 1934, 1933, 1932, 1931, 1930, 1929, 1928, 1927, 1926, 1925, 1924, 1923, 1921, 1920
12228 WIXOM ST	2013, 2008, 2004, 2003, 2000, 1999, 1996, 1995, 1992, 1990, 1986, 1981, 1980, 1976, 1972, 1971, 1970, 1969, 1967, 1966, 1965, 1964, 1963, 1962, 1961, 1960, 1958, 1957, 1956, 1955, 1954, 1952, 1951, 1950, 1949, 1948, 1947, 1946, 1945, 1944, 1942, 1940, 1939, 1938, 1937, 1936, 1935, 1934, 1933, 1932, 1931, 1930, 1929, 1928, 1927, 1926, 1925, 1924, 1923, 1921, 1920
12229 MILLDALE CT	2013, 2008, 2004, 2003, 2001, 2000, 1999, 1996, 1992, 1991, 1990, 1986, 1981, 1976, 1972, 1971, 1969, 1967, 1966, 1965, 1964, 1963, 1961, 1960, 1958, 1957, 1955, 1954, 1952, 1951, 1950, 1949, 1948, 1947, 1946, 1945, 1944, 1942, 1940, 1939, 1938, 1937, 1936, 1935, 1934, 1933, 1932, 1931, 1930, 1929, 1928, 1927, 1926, 1925, 1924, 1923, 1921, 1920
12229 WIXOM ST	2013, 2008, 2004, 2003, 2000, 1999, 1996, 1995, 1992, 1991, 1990, 1986, 1981, 1980, 1976, 1972, 1971, 1970, 1969, 1967, 1966, 1965, 1964, 1963, 1962, 1961, 1960, 1958, 1957, 1956, 1955, 1954, 1952, 1951, 1950, 1949, 1948, 1947, 1946, 1945, 1944, 1942, 1940, 1939, 1938, 1937, 1936, 1935, 1934, 1933, 1932, 1931, 1930, 1929, 1928, 1927, 1926, 1925, 1924, 1923, 1921, 1920
12234 MILLDALE CT	2013, 2008, 2004, 2003, 2001, 2000, 1999, 1996, 1995, 1992, 1991, 1990, 1986, 1981, 1976, 1972, 1971, 1969, 1967, 1966, 1965, 1964, 1963, 1961, 1960, 1958, 1957, 1955, 1954, 1952, 1951, 1950, 1949, 1948, 1947, 1946, 1945, 1944, 1942, 1940, 1939, 1938, 1937, 1936, 1935, 1934, 1933, 1932, 1931, 1930, 1929, 1928, 1927, 1926, 1925, 1924, 1923, 1921, 1920
12240 MILLDALE CT	2013, 2008, 2004, 2003, 2001, 2000, 1999, 1996, 1992, 1990, 1986, 1981, 1976, 1975, 1972, 1971, 1969, 1967, 1966, 1965, 1964, 1963, 1961, 1960, 1958, 1957, 1955, 1954, 1952, 1951, 1950, 1949, 1948, 1947, 1946, 1945, 1944, 1942, 1940, 1939, 1938, 1937, 1936, 1935, 1934, 1933, 1932, 1931, 1930, 1929, 1928, 1927, 1926, 1925, 1924, 1923, 1921, 1920
7588 LAUREL CANYON BLVD	2013, 2008, 2006, 2004, 2003, 2001, 2000, 1999, 1996, 1992, 1991, 1990, 1986, 1985, 1981, 1980, 1976, 1975, 1972, 1971, 1970, 1969, 1967, 1966, 1965, 1964, 1963, 1962, 1961, 1960, 1958, 1957, 1956, 1955, 1954, 1952, 1951, 1950, 1949, 1948, 1947, 1946, 1945, 1944, 1942, 1940, 1939, 1938, 1937, 1936, 1935, 1934, 1933, 1932, 1931, 1930, 1929, 1928, 1927, 1926, 1925, 1924, 1923, 1921, 1920
7600 LAUREL CANYON BLVD	2013, 2008, 2004, 2003, 2000, 1999, 1996, 1992, 1990, 1986, 1981, 1976, 1972, 1971, 1970, 1969, 1967, 1966, 1965, 1964, 1963, 1961, 1960, 1958, 1957, 1955, 1954, 1952, 1951, 1949, 1948, 1947, 1946, 1945, 1944, 1942, 1940, 1939, 1938, 1937, 1936, 1935, 1934, 1933, 1932, 1931, 1930, 1929, 1928, 1927, 1926, 1925, 1924, 1923, 1921, 1920
7600 LAUREL CANYON BLVD	2006, 2004, 2003, 2001, 2000, 1999, 1996, 1995, 1992, 1991, 1990, 1986, 1985, 1981, 1980, 1976, 1975, 1972, 1971, 1970, 1969, 1967, 1966, 1965, 1964, 1963, 1962, 1961, 1960, 1958, 1957, 1956, 1955, 1954, 1952, 1951, 1950, 1949, 1948, 1947, 1946, 1945, 1944, 1942, 1940, 1939, 1938, 1937, 1936, 1935, 1934, 1933, 1932, 1931, 1930, 1929, 1928, 1927, 1926, 1925, 1924, 1923, 1921, 1920
7601 LAUREL CANYON BLVD	2006, 2004, 2003, 2001, 2000, 1999, 1996, 1995, 1992, 1991, 1990, 1986, 1985, 1981, 1980, 1976, 1975, 1972, 1971, 1970, 1969, 1967, 1966, 1965, 1964, 1963, 1962, 1961, 1960, 1958, 1957, 1956, 1955, 1954, 1952, 1951, 1950, 1949, 1948, 1947, 1946, 1945, 1944, 1942, 1940, 1939, 1938, 1937, 1936, 1935, 1934, 1933, 1932, 1931, 1930, 1929, 1928, 1927, 1926, 1925, 1924, 1923, 1921, 1920

Address Researched	Address Not Identified in Research Source
7601 LAUREL CANYON BLVD	2013, 2008, 2006, 2004, 2003, 2000, 1999, 1996, 1995, 1992, 1991, 1990, 1986, 1985, 1981, 1980, 1976, 1975, 1972, 1971, 1970, 1969, 1967, 1966, 1965, 1964, 1963, 1962, 1961, 1960, 1958, 1957, 1956, 1955, 1954, 1952, 1951, 1950, 1949, 1948, 1947, 1946, 1945, 1944, 1942, 1940, 1939, 1938, 1937, 1936, 1935, 1934, 1933, 1932, 1931, 1930, 1929, 1928, 1927, 1926, 1925, 1924, 1923, 1921, 1920
7610 LAUREL CANYON BLVD	2013, 2008, 2006, 2004, 2003, 2000, 1999, 1996, 1995, 1992, 1991, 1990, 1986, 1985, 1981, 1976, 1975, 1972, 1971, 1969, 1967, 1966, 1965, 1964, 1963, 1961, 1960, 1958, 1957, 1955, 1954, 1952, 1951, 1949, 1948, 1947, 1946, 1945, 1944, 1942, 1940, 1939, 1938, 1937, 1936, 1935, 1934, 1933, 1932, 1931, 1930, 1929, 1928, 1927, 1926, 1925, 1924, 1923, 1921, 1920
7613 LAUREL CANYON BLVD	2013, 2008, 2004, 2003, 2000, 1999, 1996, 1995, 1992, 1991, 1990, 1986, 1985, 1981, 1980, 1976, 1975, 1972, 1971, 1970, 1969, 1967, 1966, 1965, 1964, 1963, 1962, 1961, 1960, 1958, 1957, 1956, 1955, 1954, 1952, 1951, 1950, 1949, 1948, 1947, 1946, 1945, 1944, 1942, 1940, 1939, 1938, 1937, 1936, 1935, 1934, 1933, 1932, 1931, 1930, 1929, 1928, 1927, 1926, 1925, 1924, 1923, 1921, 1920
7613 LAUREL CANYON BLVD	2006, 2004, 2003, 2001, 2000, 1999, 1996, 1995, 1992, 1991, 1990, 1986, 1985, 1981, 1980, 1976, 1975, 1972, 1971, 1970, 1969, 1967, 1966, 1965, 1964, 1963, 1962, 1961, 1960, 1958, 1957, 1956, 1955, 1954, 1952, 1951, 1950, 1949, 1948, 1947, 1946, 1945, 1944, 1942, 1940, 1939, 1938, 1937, 1936, 1935, 1934, 1933, 1932, 1931, 1930, 1929, 1928, 1927, 1926, 1925, 1924, 1923, 1921, 1920
7620 LAUREL CANYON BLVD	2013, 2008, 2006, 2004, 2003, 2001, 2000, 1999, 1996, 1995, 1992, 1991, 1990, 1986, 1985, 1981, 1976, 1975, 1972, 1971, 1969, 1967, 1966, 1965, 1964, 1963, 1961, 1960, 1958, 1957, 1955, 1954, 1952, 1951, 1950, 1949, 1948, 1947, 1946, 1945, 1944, 1942, 1940, 1939, 1938, 1937, 1936, 1935, 1934, 1933, 1932, 1931, 1930, 1929, 1928, 1927, 1926, 1925, 1924, 1923, 1921, 1920
7621 LAUREL CANYON BLVD	2013, 2008, 2006, 2004, 2003, 2000, 1999, 1996, 1995, 1992, 1991, 1990, 1986, 1985, 1981, 1976, 1975, 1972, 1971, 1969, 1967, 1966, 1965, 1964, 1963, 1961, 1960, 1958, 1957, 1956, 1955, 1954, 1952, 1951, 1950, 1949, 1948, 1947, 1946, 1945, 1944, 1942, 1940, 1939, 1938, 1937, 1936, 1935, 1934, 1933, 1932, 1931, 1930, 1929, 1928, 1927, 1926, 1925, 1924, 1923, 1921, 1920
7627 LAUREL CANYON BLVD	2013, 2008, 2004, 2003, 2000, 1999, 1996, 1992, 1990, 1986, 1981, 1976, 1975, 1972, 1971, 1970, 1969, 1967, 1966, 1965, 1964, 1963, 1961, 1960, 1958, 1957, 1956, 1955, 1954, 1952, 1951, 1950, 1949, 1948, 1947, 1946, 1945, 1944, 1942, 1940, 1939, 1938, 1937, 1936, 1935, 1934, 1933, 1932, 1931, 1930, 1929, 1928, 1927, 1926, 1925, 1924, 1923, 1921, 1920
7627 SAINT CLAIR AVE	2013, 2008, 2006, 2004, 2003, 2001, 2000, 1999, 1996, 1995, 1992, 1991, 1990, 1986, 1985, 1981, 1976, 1975, 1972, 1971, 1970, 1969, 1967, 1966, 1965, 1964, 1963, 1962, 1961, 1960, 1958, 1957, 1956, 1955, 1954, 1952, 1951, 1950, 1949, 1948, 1947, 1946, 1945, 1944, 1942, 1940, 1939, 1938, 1937, 1936, 1935, 1934, 1933, 1932, 1931, 1930, 1929, 1928, 1927, 1926, 1925, 1924, 1923, 1921, 1920
7630 LAUREL CANYON BLVD	2013, 2008, 2004, 2003, 2000, 1999, 1996, 1995, 1992, 1991, 1990, 1986, 1981, 1980, 1976, 1975, 1972, 1971, 1969, 1967, 1966, 1965, 1964, 1963, 1961, 1960, 1958, 1957, 1955, 1954, 1952, 1951, 1950, 1949, 1948, 1947, 1946, 1945, 1944, 1942, 1940, 1939, 1938, 1937, 1936, 1935, 1934, 1933, 1932, 1931, 1930, 1929, 1928, 1927, 1926, 1925, 1924, 1923, 1921, 1920
7630 LAUREL CANYON BLVD	2008, 2006, 2004, 2003, 2001, 2000, 1999, 1996, 1995, 1992, 1991, 1990, 1986, 1985, 1981, 1980, 1976, 1975, 1972, 1971, 1970, 1969, 1967, 1966, 1965, 1964, 1963, 1962, 1961, 1960, 1958, 1957, 1956, 1955, 1954, 1952, 1951, 1950, 1949, 1948, 1947, 1946, 1945, 1944, 1942, 1940, 1939, 1938, 1937, 1936, 1935, 1934, 1933, 1932, 1931, 1930, 1929, 1928, 1927, 1926, 1925, 1924, 1923, 1921, 1920
7630 SAINT CLAIR AVE	2013, 2008, 2006, 2004, 2003, 2001, 2000, 1999, 1996, 1995, 1992, 1991, 1990, 1986, 1985, 1981, 1980, 1976, 1975, 1972, 1971, 1969, 1967, 1966, 1965, 1964, 1963, 1961, 1960, 1958, 1957, 1955, 1954, 1952, 1951, 1950, 1949, 1948, 1947, 1946, 1945, 1944, 1942, 1940, 1939, 1938, 1937, 1936, 1935, 1934, 1933, 1932, 1931, 1930, 1929, 1928, 1927, 1926, 1925, 1924, 1923, 1921, 1920

Address Researched	Address Not Identified in Research Source
7630 ST CLAIR AVE	2013, 2008, 2004, 2003, 2000, 1999, 1996, 1992, 1990, 1986, 1981, 1980, 1976, 1975, 1972, 1971, 1970, 1969, 1967, 1966, 1965, 1964, 1963, 1962, 1961, 1960, 1958, 1957, 1956, 1955, 1954, 1952, 1951, 1950, 1949, 1948, 1947, 1946, 1945, 1944, 1942, 1940, 1939, 1938, 1937, 1936, 1935, 1934, 1933, 1932, 1931, 1930, 1929, 1928, 1927, 1926, 1925, 1924, 1923, 1921, 1920
7631 LAUREL CANYON BLVD	2013, 2008, 2004, 2003, 2000, 1999, 1996, 1992, 1990, 1986, 1981, 1976, 1972, 1971, 1969, 1967, 1966, 1965, 1964, 1963, 1961, 1960, 1958, 1957, 1956, 1955, 1954, 1952, 1951, 1950, 1949, 1948, 1947, 1946, 1945, 1944, 1942, 1940, 1939, 1938, 1937, 1936, 1935, 1934, 1933, 1932, 1931, 1930, 1929, 1928, 1927, 1926, 1925, 1924, 1923, 1921, 1920
7638 LAUREL CANYON BLVD	2013, 2008, 2006, 2004, 2003, 2001, 2000, 1999, 1996, 1995, 1992, 1991, 1990, 1986, 1985, 1981, 1980, 1976, 1975, 1972, 1971, 1969, 1967, 1966, 1965, 1964, 1963, 1962, 1961, 1960, 1958, 1957, 1955, 1954, 1952, 1951, 1949, 1948, 1947, 1946, 1945, 1944, 1942, 1940, 1939, 1938, 1937, 1936, 1935, 1934, 1933, 1932, 1931, 1930, 1929, 1928, 1927, 1926, 1925, 1924, 1923, 1921, 1920
7638 SAINT CLAIR AVE	2013, 2008, 2006, 2004, 2003, 2001, 2000, 1999, 1996, 1995, 1992, 1991, 1990, 1986, 1985, 1981, 1976, 1975, 1972, 1971, 1969, 1967, 1966, 1965, 1964, 1963, 1961, 1960, 1958, 1957, 1955, 1954, 1952, 1951, 1950, 1949, 1948, 1947, 1946, 1945, 1944, 1942, 1940, 1939, 1938, 1937, 1936, 1935, 1934, 1933, 1932, 1931, 1930, 1929, 1928, 1927, 1926, 1925, 1924, 1923, 1921, 1920
7638 ST CLAIR AVE	2013, 2008, 2004, 2003, 2000, 1999, 1996, 1992, 1990, 1986, 1981, 1980, 1976, 1975, 1972, 1971, 1970, 1969, 1967, 1966, 1965, 1964, 1963, 1962, 1961, 1960, 1958, 1957, 1956, 1955, 1954, 1952, 1951, 1950, 1949, 1948, 1947, 1946, 1945, 1944, 1942, 1940, 1939, 1938, 1937, 1936, 1935, 1934, 1933, 1932, 1931, 1930, 1929, 1928, 1927, 1926, 1925, 1924, 1923, 1921, 1920
7640 LAUREL CANYON BLVD	2013, 2008, 2004, 2003, 2000, 1999, 1996, 1992, 1990, 1986, 1981, 1976, 1972, 1971, 1969, 1967, 1966, 1965, 1964, 1963, 1962, 1961, 1960, 1958, 1957, 1956, 1955, 1954, 1952, 1951, 1950, 1949, 1948, 1947, 1946, 1945, 1944, 1942, 1940, 1939, 1938, 1937, 1936, 1935, 1934, 1933, 1932, 1931, 1930, 1929, 1928, 1927, 1926, 1925, 1924, 1923, 1921, 1920
7641 SAINT CLAIR AVE	2013, 2008, 2006, 2004, 2003, 2001, 2000, 1999, 1996, 1995, 1992, 1991, 1990, 1986, 1985, 1981, 1980, 1976, 1975, 1972, 1971, 1970, 1969, 1967, 1966, 1965, 1964, 1963, 1961, 1960, 1958, 1957, 1955, 1954, 1952, 1951, 1950, 1949, 1948, 1947, 1946, 1945, 1944, 1942, 1940, 1939, 1938, 1937, 1936, 1935, 1934, 1933, 1932, 1931, 1930, 1929, 1928, 1927, 1926, 1925, 1924, 1923, 1921, 1920
7641 ST CLAIR AVE	2013, 2008, 2004, 2003, 2000, 1999, 1996, 1995, 1992, 1991, 1990, 1986, 1985, 1981, 1980, 1976, 1975, 1972, 1971, 1970, 1969, 1967, 1966, 1965, 1964, 1963, 1962, 1961, 1960, 1958, 1957, 1956, 1955, 1954, 1952, 1951, 1950, 1949, 1948, 1947, 1946, 1945, 1944, 1942, 1940, 1939, 1938, 1937, 1936, 1935, 1934, 1933, 1932, 1931, 1930, 1929, 1928, 1927, 1926, 1925, 1924, 1923, 1921, 1920
7645 LAUREL CANYON BLVD	2013, 2008, 2004, 2003, 2000, 1999, 1996, 1995, 1992, 1990, 1986, 1981, 1976, 1972, 1971, 1969, 1967, 1966, 1965, 1964, 1963, 1961, 1960, 1958, 1957, 1955, 1954, 1952, 1951, 1949, 1948, 1947, 1946, 1945, 1944, 1942, 1940, 1939, 1938, 1937, 1936, 1935, 1934, 1933, 1932, 1931, 1930, 1929, 1928, 1927, 1926, 1925, 1924, 1923, 1921, 1920
7646 LAUREL CANYON BLVD	2013, 2008, 2006, 2004, 2003, 2000, 1999, 1996, 1995, 1992, 1991, 1990, 1986, 1985, 1981, 1980, 1976, 1975, 1972, 1971, 1970, 1969, 1967, 1966, 1965, 1964, 1963, 1962, 1961, 1960, 1958, 1957, 1956, 1955, 1954, 1952, 1951, 1950, 1949, 1948, 1947, 1946, 1945, 1944, 1942, 1940, 1939, 1938, 1937, 1936, 1935, 1934, 1933, 1932, 1931, 1930, 1929, 1928, 1927, 1926, 1925, 1924, 1923, 1921, 1920
7646 SAINT CLAIR AVE	2013, 2008, 2006, 2004, 2003, 2001, 2000, 1999, 1996, 1995, 1992, 1991, 1990, 1986, 1985, 1981, 1976, 1975, 1972, 1971, 1969, 1967, 1966, 1965, 1964, 1963, 1961, 1960, 1958, 1957, 1955, 1954, 1952, 1951, 1950, 1949, 1948, 1947, 1946, 1945, 1944, 1942, 1940, 1939, 1938, 1937, 1936, 1935, 1934, 1933, 1932, 1931, 1930, 1929, 1928, 1927, 1926, 1925, 1924, 1923, 1921, 1920

Address Researched	Address Not Identified in Research Source
7646 SAINT CLAIR AVE	2008, 2006, 2004, 2003, 2001, 2000, 1999, 1996, 1995, 1992, 1991, 1990, 1986, 1985, 1981, 1980, 1976, 1975, 1972, 1971, 1970, 1969, 1967, 1966, 1965, 1964, 1963, 1962, 1961, 1960, 1958, 1957, 1956, 1955, 1954, 1952, 1951, 1950, 1949, 1948, 1947, 1946, 1945, 1944, 1942, 1940, 1939, 1938, 1937, 1936, 1935, 1934, 1933, 1932, 1931, 1930, 1929, 1928, 1927, 1926, 1925, 1924, 1923, 1921, 1920
7646 ST CLAIR AVE	2013, 2008, 2004, 2003, 2000, 1999, 1996, 1995, 1992, 1991, 1990, 1986, 1981, 1980, 1976, 1975, 1972, 1971, 1970, 1969, 1967, 1966, 1965, 1964, 1963, 1962, 1961, 1960, 1958, 1957, 1956, 1955, 1954, 1952, 1951, 1950, 1949, 1948, 1947, 1946, 1945, 1944, 1942, 1940, 1939, 1938, 1937, 1936, 1935, 1934, 1933, 1932, 1931, 1930, 1929, 1928, 1927, 1926, 1925, 1924, 1923, 1921, 1920
7647 SAINT CLAIR AVE	2013, 2008, 2006, 2004, 2003, 2001, 2000, 1999, 1996, 1995, 1992, 1991, 1985, 1976, 1975, 1972, 1971, 1969, 1967, 1966, 1965, 1964, 1963, 1961, 1960, 1958, 1957, 1955, 1954, 1952, 1951, 1950, 1949, 1948, 1947, 1946, 1945, 1944, 1942, 1940, 1939, 1938, 1937, 1936, 1935, 1934, 1933, 1932, 1931, 1930, 1929, 1928, 1927, 1926, 1925, 1924, 1923, 1921, 1920
7647 ST CLAIR AVE	2013, 2008, 2004, 2003, 2000, 1999, 1996, 1992, 1990, 1986, 1981, 1980, 1975, 1972, 1971, 1970, 1969, 1967, 1966, 1965, 1964, 1963, 1962, 1961, 1960, 1958, 1957, 1956, 1955, 1954, 1952, 1951, 1950, 1949, 1948, 1947, 1946, 1945, 1944, 1942, 1940, 1939, 1938, 1937, 1936, 1935, 1934, 1933, 1932, 1931, 1930, 1929, 1928, 1927, 1926, 1925, 1924, 1923, 1921, 1920
7651 LAUREL CANYON BLVD	2013, 2008, 2006, 2004, 2003, 2000, 1999, 1996, 1995, 1992, 1991, 1990, 1986, 1985, 1981, 1976, 1975, 1972, 1971, 1970, 1969, 1967, 1966, 1965, 1964, 1963, 1961, 1960, 1958, 1957, 1955, 1954, 1952, 1951, 1949, 1948, 1947, 1946, 1945, 1944, 1942, 1940, 1939, 1938, 1937, 1936, 1935, 1934, 1933, 1932, 1931, 1930, 1929, 1928, 1927, 1926, 1925, 1924, 1923, 1921, 1920
7651 LAUREL CANYON BLVD	2008, 2006, 2004, 2003, 2001, 2000, 1999, 1996, 1995, 1992, 1991, 1990, 1986, 1985, 1981, 1980, 1976, 1975, 1972, 1971, 1970, 1969, 1967, 1966, 1965, 1964, 1963, 1962, 1961, 1960, 1958, 1957, 1956, 1955, 1954, 1952, 1951, 1950, 1949, 1948, 1947, 1946, 1945, 1944, 1942, 1940, 1939, 1938, 1937, 1936, 1935, 1934, 1933, 1932, 1931, 1930, 1929, 1928, 1927, 1926, 1925, 1924, 1923, 1921, 1920
7652 SAINT CLAIR AVE	2013, 2008, 2006, 2004, 2003, 2001, 2000, 1999, 1996, 1995, 1992, 1991, 1990, 1986, 1985, 1981, 1976, 1975, 1972, 1971, 1969, 1967, 1966, 1965, 1964, 1963, 1961, 1960, 1958, 1957, 1955, 1954, 1952, 1951, 1950, 1949, 1948, 1947, 1946, 1945, 1944, 1942, 1940, 1939, 1938, 1937, 1936, 1935, 1934, 1933, 1932, 1931, 1930, 1929, 1928, 1927, 1926, 1925, 1924, 1923, 1921, 1920
7652 ST CLAIR AVE	2013, 2008, 2004, 2003, 2000, 1999, 1996, 1992, 1990, 1986, 1981, 1980, 1976, 1975, 1972, 1971, 1970, 1969, 1967, 1966, 1965, 1964, 1963, 1962, 1961, 1960, 1958, 1957, 1956, 1955, 1954, 1952, 1951, 1950, 1949, 1948, 1947, 1946, 1945, 1944, 1942, 1940, 1939, 1938, 1937, 1936, 1935, 1934, 1933, 1932, 1931, 1930, 1929, 1928, 1927, 1926, 1925, 1924, 1923, 1921, 1920
7654 LAUREL CANYON BLVD	2013, 2008, 2004, 2003, 2000, 1999, 1996, 1992, 1990, 1986, 1985, 1981, 1980, 1976, 1975, 1972, 1971, 1970, 1969, 1967, 1966, 1965, 1964, 1963, 1961, 1960, 1958, 1957, 1955, 1954, 1952, 1951, 1949, 1948, 1947, 1946, 1945, 1944, 1942, 1940, 1939, 1938, 1937, 1936, 1935, 1934, 1933, 1932, 1931, 1930, 1929, 1928, 1927, 1926, 1925, 1924, 1923, 1921, 1920
7654 LAUREL CANYON BLVD	2006, 2004, 2003, 2001, 2000, 1999, 1996, 1995, 1992, 1991, 1990, 1986, 1985, 1981, 1980, 1976, 1975, 1972, 1971, 1970, 1969, 1967, 1966, 1965, 1964, 1963, 1962, 1961, 1960, 1958, 1957, 1956, 1955, 1954, 1952, 1951, 1950, 1949, 1948, 1947, 1946, 1945, 1944, 1942, 1940, 1939, 1938, 1937, 1936, 1935, 1934, 1933, 1932, 1931, 1930, 1929, 1928, 1927, 1926, 1925, 1924, 1923, 1921, 1920
7656 LAUREL CANYON BLVD	2013, 2008, 2006, 2004, 2003, 2001, 2000, 1999, 1996, 1995, 1992, 1991, 1990, 1986, 1985, 1981, 1980, 1976, 1975, 1972, 1971, 1970, 1969, 1967, 1966, 1965, 1964, 1963, 1962, 1961, 1960, 1958, 1957, 1956, 1955, 1954, 1952, 1951, 1950, 1949, 1948, 1947, 1946, 1945, 1944, 1942, 1939, 1938, 1937, 1936, 1935, 1934, 1933, 1932, 1931, 1930, 1929, 1928, 1927, 1926, 1925, 1924, 1923, 1921, 1920

Address Researched	Address Not Identified in Research Source
7661 LAUREL CANYON BLVD	2013, 2008, 2006, 2004, 2003, 2000, 1999, 1996, 1995, 1992, 1991, 1990, 1986, 1985, 1981, 1976, 1975, 1972, 1971, 1969, 1967, 1966, 1965, 1964, 1963, 1962, 1961, 1960, 1958, 1957, 1956, 1955, 1954, 1952, 1951, 1950, 1949, 1948, 1947, 1946, 1945, 1944, 1942, 1940, 1939, 1938, 1937, 1936, 1935, 1934, 1933, 1932, 1931, 1930, 1929, 1928, 1927, 1926, 1925, 1924, 1923, 1921, 1920
7700 LAUREL CANYON BLVD	2013, 2008, 2004, 2003, 2000, 1999, 1996, 1995, 1992, 1990, 1986, 1981, 1976, 1975, 1972, 1971, 1969, 1967, 1966, 1965, 1964, 1963, 1961, 1960, 1958, 1957, 1956, 1955, 1954, 1952, 1951, 1950, 1949, 1948, 1947, 1946, 1945, 1944, 1942, 1940, 1939, 1938, 1937, 1936, 1935, 1934, 1933, 1932, 1931, 1930, 1929, 1928, 1927, 1926, 1925, 1924, 1923, 1921, 1920
7700 RHODES AVE	2013, 2008, 2004, 2003, 2000, 1999, 1996, 1995, 1992, 1991, 1990, 1986, 1985, 1981, 1980, 1976, 1975, 1972, 1971, 1970, 1969, 1967, 1966, 1965, 1964, 1963, 1962, 1961, 1960, 1958, 1957, 1956, 1955, 1954, 1952, 1951, 1950, 1949, 1948, 1947, 1946, 1945, 1944, 1942, 1940, 1939, 1938, 1937, 1936, 1935, 1934, 1933, 1932, 1931, 1930, 1929, 1928, 1927, 1926, 1925, 1924, 1923, 1921, 1920
7701 1/2 LAUREL CANYON BLVD	2013, 2008, 2006, 2004, 2003, 2001, 2000, 1999, 1996, 1995, 1992, 1991, 1990, 1986, 1985, 1981, 1976, 1975, 1972, 1971, 1970, 1969, 1967, 1966, 1965, 1964, 1963, 1962, 1961, 1960, 1958, 1957, 1956, 1955, 1954, 1952, 1951, 1950, 1949, 1948, 1947, 1946, 1945, 1944, 1942, 1940, 1939, 1938, 1937, 1936, 1935, 1934, 1933, 1932, 1931, 1930, 1929, 1928, 1927, 1926, 1925, 1924, 1923, 1921, 1920
7701 LAUREL CANYON BLVD	2013, 2008, 2004, 2003, 2000, 1999, 1996, 1992, 1990, 1986, 1985, 1981, 1976, 1975, 1972, 1971, 1969, 1967, 1966, 1965, 1964, 1963, 1961, 1960, 1958, 1957, 1955, 1954, 1952, 1951, 1949, 1948, 1947, 1946, 1945, 1944, 1942, 1940, 1939, 1938, 1937, 1936, 1935, 1934, 1933, 1932, 1931, 1930, 1929, 1928, 1927, 1926, 1925, 1924, 1923, 1921, 1920
7703 RHODES AVE	2013, 2008, 2004, 2003, 2000, 1999, 1996, 1995, 1992, 1991, 1990, 1986, 1981, 1980, 1976, 1975, 1972, 1971, 1970, 1969, 1967, 1966, 1965, 1964, 1963, 1962, 1961, 1960, 1958, 1957, 1956, 1955, 1954, 1952, 1951, 1950, 1949, 1948, 1947, 1946, 1945, 1944, 1942, 1940, 1939, 1938, 1937, 1936, 1935, 1934, 1933, 1932, 1931, 1930, 1929, 1928, 1927, 1926, 1925, 1924, 1923, 1921, 1920
7709 RHODES AVE	2013, 2008, 2006, 2004, 2003, 2000, 1999, 1996, 1995, 1992, 1990, 1986, 1981, 1980, 1976, 1975, 1972, 1971, 1970, 1969, 1967, 1966, 1965, 1964, 1963, 1962, 1961, 1960, 1958, 1957, 1956, 1955, 1954, 1952, 1951, 1950, 1949, 1948, 1947, 1946, 1945, 1944, 1942, 1940, 1939, 1938, 1937, 1936, 1935, 1934, 1933, 1932, 1931, 1930, 1929, 1928, 1927, 1926, 1925, 1924, 1923, 1921, 1920
7710 LAUREL CANYON BLVD	2013, 2008, 2006, 2004, 2003, 2001, 2000, 1999, 1996, 1995, 1992, 1991, 1990, 1986, 1985, 1981, 1980, 1976, 1975, 1972, 1971, 1970, 1969, 1967, 1966, 1965, 1964, 1963, 1962, 1961, 1960, 1958, 1957, 1955, 1954, 1952, 1951, 1950, 1949, 1948, 1947, 1946, 1945, 1944, 1942, 1940, 1939, 1938, 1937, 1936, 1935, 1934, 1933, 1932, 1931, 1930, 1929, 1928, 1927, 1926, 1925, 1924, 1923, 1921, 1920
7713 RHODES AVE	2013, 2008, 2004, 2003, 2000, 1999, 1996, 1992, 1990, 1986, 1981, 1980, 1976, 1975, 1972, 1971, 1970, 1969, 1967, 1966, 1965, 1964, 1963, 1962, 1961, 1960, 1958, 1957, 1956, 1955, 1954, 1952, 1951, 1950, 1949, 1948, 1947, 1946, 1945, 1944, 1942, 1940, 1939, 1938, 1937, 1936, 1935, 1934, 1933, 1932, 1931, 1930, 1929, 1928, 1927, 1926, 1925, 1924, 1923, 1921, 1920
7716 LAUREL CANYON BLVD	2013, 2008, 2004, 2003, 2000, 1999, 1996, 1992, 1990, 1986, 1981, 1976, 1972, 1971, 1970, 1969, 1967, 1966, 1965, 1964, 1963, 1961, 1960, 1958, 1957, 1955, 1954, 1952, 1951, 1949, 1948, 1947, 1946, 1945, 1944, 1942, 1939, 1938, 1937, 1936, 1935, 1934, 1933, 1932, 1931, 1930, 1929, 1928, 1927, 1926, 1925, 1924, 1923, 1921, 1920
7716 LAUREL CANYON BLVD	2013, 2006, 2004, 2003, 2001, 2000, 1999, 1996, 1995, 1992, 1991, 1990, 1986, 1985, 1981, 1980, 1976, 1975, 1972, 1971, 1970, 1969, 1967, 1966, 1965, 1964, 1963, 1962, 1961, 1960, 1958, 1957, 1956, 1955, 1954, 1952, 1951, 1950, 1949, 1948, 1947, 1946, 1945, 1944, 1942, 1940, 1939, 1938, 1937, 1936, 1935, 1934, 1933, 1932, 1931, 1930, 1929, 1928, 1927, 1926, 1925, 1924, 1923, 1921, 1920

Address Researched	Address Not Identified in Research Source
7717 LAUREL CANYON BLVD	2013, 2008, 2004, 2003, 2000, 1999, 1996, 1992, 1991, 1990, 1986, 1980, 1976, 1975, 1972, 1971, 1970, 1969, 1967, 1966, 1965, 1964, 1963, 1962, 1961, 1960, 1958, 1957, 1956, 1955, 1954, 1952, 1951, 1950, 1949, 1948, 1947, 1946, 1945, 1944, 1942, 1940, 1939, 1938, 1937, 1936, 1935, 1934, 1933, 1932, 1931, 1930, 1929, 1928, 1927, 1926, 1925, 1924, 1923, 1921, 1920
7725 LAUREL CANYON BLVD	2013, 2008, 2004, 2003, 2000, 1999, 1996, 1992, 1990, 1986, 1981, 1976, 1972, 1971, 1969, 1967, 1966, 1965, 1964, 1963, 1962, 1961, 1960, 1958, 1957, 1956, 1955, 1954, 1952, 1951, 1950, 1949, 1948, 1947, 1946, 1945, 1944, 1942, 1940, 1939, 1938, 1937, 1936, 1935, 1934, 1933, 1932, 1931, 1930, 1929, 1928, 1927, 1926, 1925, 1924, 1923, 1921, 1920
7726 LAUREL CANYON BLVD	2013, 2008, 2004, 2003, 2001, 2000, 1999, 1996, 1995, 1992, 1991, 1990, 1986, 1985, 1981, 1980, 1976, 1975, 1972, 1971, 1970, 1969, 1967, 1966, 1965, 1964, 1963, 1962, 1961, 1960, 1958, 1957, 1956, 1955, 1954, 1952, 1951, 1950, 1949, 1948, 1947, 1946, 1945, 1944, 1942, 1940, 1939, 1938, 1937, 1936, 1935, 1934, 1933, 1932, 1931, 1930, 1929, 1928, 1927, 1926, 1925, 1924, 1923, 1921, 1920
7726 LAUREL CANYON BLVD	2013, 2006, 2004, 2003, 2001, 2000, 1999, 1996, 1995, 1992, 1991, 1990, 1986, 1985, 1981, 1980, 1976, 1975, 1972, 1971, 1970, 1969, 1967, 1966, 1965, 1964, 1963, 1962, 1961, 1960, 1958, 1957, 1956, 1955, 1954, 1952, 1951, 1950, 1949, 1948, 1947, 1946, 1945, 1944, 1942, 1940, 1939, 1938, 1937, 1936, 1935, 1934, 1933, 1932, 1931, 1930, 1929, 1928, 1927, 1926, 1925, 1924, 1923, 1921, 1920
7732 LAUREL CANYON BLVD	2013, 2008, 2006, 2004, 2003, 2001, 2000, 1999, 1996, 1995, 1992, 1991, 1990, 1986, 1985, 1981, 1980, 1976, 1975, 1972, 1971, 1970, 1969, 1967, 1966, 1965, 1964, 1963, 1962, 1961, 1960, 1958, 1957, 1956, 1955, 1954, 1952, 1951, 1949, 1948, 1947, 1946, 1945, 1944, 1942, 1940, 1939, 1938, 1937, 1936, 1935, 1934, 1933, 1932, 1931, 1930, 1929, 1928, 1927, 1926, 1925, 1924, 1923, 1921, 1920
7733 LAUREL CANYON BLVD	2013, 2008, 2004, 2003, 2000, 1999, 1996, 1995, 1992, 1990, 1986, 1981, 1976, 1972, 1971, 1969, 1967, 1966, 1965, 1964, 1963, 1961, 1960, 1958, 1957, 1956, 1955, 1954, 1952, 1951, 1950, 1949, 1948, 1947, 1946, 1945, 1944, 1942, 1940, 1939, 1938, 1937, 1936, 1935, 1934, 1933, 1932, 1931, 1930, 1929, 1928, 1927, 1926, 1925, 1924, 1923, 1921, 1920
7734 LAUREL CANYON BLVD	2013, 2008, 2004, 2003, 2000, 1999, 1996, 1995, 1992, 1991, 1990, 1986, 1985, 1981, 1980, 1976, 1975, 1972, 1971, 1970, 1969, 1967, 1966, 1965, 1964, 1963, 1962, 1961, 1960, 1958, 1957, 1956, 1955, 1954, 1952, 1951, 1950, 1949, 1948, 1947, 1946, 1945, 1944, 1942, 1940, 1939, 1938, 1937, 1936, 1935, 1934, 1933, 1932, 1931, 1930, 1929, 1928, 1927, 1926, 1925, 1924, 1923, 1921, 1920
7739 LAUREL CANYON BLVD	2013, 2008, 2004, 2003, 2000, 1999, 1996, 1992, 1990, 1986, 1981, 1976, 1972, 1971, 1969, 1967, 1966, 1965, 1964, 1963, 1961, 1960, 1958, 1957, 1956, 1955, 1954, 1952, 1951, 1950, 1949, 1948, 1947, 1946, 1945, 1944, 1942, 1940, 1939, 1938, 1937, 1936, 1935, 1934, 1933, 1932, 1931, 1930, 1929, 1928, 1927, 1926, 1925, 1924, 1923, 1921, 1920
7739 LAUREL CANYON BLVD	2008, 2006, 2004, 2003, 2001, 2000, 1999, 1996, 1995, 1992, 1991, 1990, 1986, 1985, 1981, 1980, 1976, 1975, 1972, 1971, 1970, 1969, 1967, 1966, 1965, 1964, 1963, 1962, 1961, 1960, 1958, 1957, 1956, 1955, 1954, 1952, 1951, 1950, 1949, 1948, 1947, 1946, 1945, 1944, 1942, 1940, 1939, 1938, 1937, 1936, 1935, 1934, 1933, 1932, 1931, 1930, 1929, 1928, 1927, 1926, 1925, 1924, 1923, 1921, 1920
7740 LAUREL CANYON BLVD	2013, 2008, 2004, 2003, 2000, 1999, 1996, 1992, 1990, 1986, 1985, 1981, 1980, 1976, 1975, 1972, 1971, 1970, 1969, 1967, 1966, 1965, 1964, 1963, 1962, 1961, 1960, 1958, 1957, 1956, 1955, 1954, 1952, 1951, 1950, 1949, 1948, 1947, 1946, 1945, 1944, 1942, 1939, 1938, 1937, 1936, 1935, 1934, 1933, 1932, 1931, 1930, 1929, 1928, 1927, 1926, 1925, 1924, 1923, 1921, 1920
7743 LAUREL CANYON BLVD	2013, 2008, 2006, 2004, 2003, 2001, 2000, 1999, 1996, 1995, 1992, 1991, 1990, 1986, 1985, 1981, 1980, 1976, 1975, 1972, 1971, 1970, 1969, 1967, 1966, 1965, 1964, 1963, 1962, 1961, 1960, 1958, 1957, 1956, 1955, 1954, 1952, 1951, 1949, 1948, 1947, 1946, 1945, 1944, 1942, 1940, 1939, 1938, 1937, 1936, 1935, 1934, 1933, 1932, 1931, 1930, 1929, 1928, 1927, 1926, 1925, 1924, 1923, 1921, 1920

Address Researched	Address Not Identified in Research Source
7744 LAUREL CANYON BLVD	2013, 2008, 2004, 2003, 2000, 1999, 1996, 1992, 1990, 1986, 1985, 1981, 1980, 1976, 1972, 1971, 1970, 1969, 1967, 1966, 1965, 1964, 1963, 1961, 1960, 1958, 1957, 1955, 1954, 1952, 1951, 1949, 1948, 1947, 1946, 1945, 1944, 1942, 1939, 1938, 1937, 1936, 1935, 1934, 1933, 1932, 1931, 1930, 1929, 1928, 1927, 1926, 1925, 1924, 1923, 1921, 1920
7745 LAUREL CANYON BLVD	2013, 2008, 2004, 2003, 2000, 1999, 1996, 1992, 1990, 1986, 1981, 1976, 1972, 1971, 1969, 1967, 1966, 1965, 1964, 1963, 1962, 1961, 1960, 1958, 1957, 1956, 1955, 1954, 1952, 1951, 1950, 1949, 1948, 1947, 1946, 1945, 1944, 1942, 1940, 1939, 1938, 1937, 1936, 1935, 1934, 1933, 1932, 1931, 1930, 1929, 1928, 1927, 1926, 1925, 1924, 1923, 1921, 1920
7745 LAUREL CANYON BLVD	2006, 2004, 2003, 2001, 2000, 1999, 1996, 1995, 1992, 1991, 1990, 1986, 1985, 1981, 1980, 1976, 1975, 1972, 1971, 1970, 1969, 1967, 1966, 1965, 1964, 1963, 1962, 1961, 1960, 1958, 1957, 1956, 1955, 1954, 1952, 1951, 1950, 1949, 1948, 1947, 1946, 1945, 1944, 1942, 1940, 1939, 1938, 1937, 1936, 1935, 1934, 1933, 1932, 1931, 1930, 1929, 1928, 1927, 1926, 1925, 1924, 1923, 1921, 1920
7750 LAUREL CANYON BLVD	2013, 2008, 2004, 2003, 2000, 1999, 1996, 1995, 1992, 1990, 1986, 1985, 1981, 1980, 1976, 1975, 1972, 1971, 1970, 1969, 1967, 1966, 1965, 1964, 1963, 1961, 1960, 1958, 1957, 1956, 1955, 1954, 1952, 1951, 1950, 1949, 1948, 1947, 1946, 1945, 1944, 1942, 1940, 1939, 1938, 1937, 1936, 1935, 1934, 1933, 1932, 1931, 1930, 1929, 1928, 1927, 1926, 1925, 1924, 1923, 1921, 1920
7755 LAUREL CANYON BLVD	2013, 2008, 2004, 2003, 2000, 1999, 1996, 1992, 1990, 1986, 1981, 1976, 1972, 1971, 1969, 1967, 1966, 1965, 1964, 1963, 1961, 1960, 1958, 1957, 1955, 1954, 1952, 1951, 1950, 1949, 1948, 1947, 1946, 1945, 1944, 1942, 1940, 1939, 1938, 1937, 1936, 1935, 1934, 1933, 1932, 1931, 1930, 1929, 1928, 1927, 1926, 1925, 1924, 1923, 1921, 1920
7755 LAUREL CANYON BLVD	2013, 2006, 2004, 2003, 2001, 2000, 1999, 1996, 1995, 1992, 1991, 1990, 1986, 1985, 1981, 1980, 1976, 1975, 1972, 1971, 1970, 1969, 1967, 1966, 1965, 1964, 1963, 1962, 1961, 1960, 1958, 1957, 1956, 1955, 1954, 1952, 1951, 1950, 1949, 1948, 1947, 1946, 1945, 1944, 1942, 1940, 1939, 1938, 1937, 1936, 1935, 1934, 1933, 1932, 1931, 1930, 1929, 1928, 1927, 1926, 1925, 1924, 1923, 1921, 1920
7756 LAUREL CANYON BLVD	2013, 2008, 2004, 2003, 2000, 1999, 1996, 1992, 1991, 1990, 1986, 1985, 1981, 1980, 1976, 1975, 1972, 1971, 1969, 1967, 1966, 1965, 1964, 1963, 1961, 1960, 1958, 1957, 1955, 1954, 1952, 1951, 1949, 1948, 1947, 1946, 1945, 1944, 1942, 1940, 1939, 1938, 1937, 1936, 1935, 1934, 1933, 1932, 1931, 1930, 1929, 1928, 1927, 1926, 1925, 1924, 1923, 1921, 1920
7758 LAUREL CANYON BLVD	2013, 2008, 2006, 2004, 2003, 2001, 2000, 1999, 1996, 1995, 1992, 1991, 1990, 1986, 1985, 1981, 1980, 1976, 1975, 1972, 1971, 1969, 1967, 1966, 1965, 1964, 1963, 1962, 1961, 1960, 1958, 1957, 1956, 1955, 1954, 1952, 1951, 1950, 1949, 1948, 1947, 1946, 1945, 1944, 1942, 1940, 1939, 1938, 1937, 1936, 1935, 1934, 1933, 1932, 1931, 1930, 1929, 1928, 1927, 1926, 1925, 1924, 1923, 1921, 1920

Keswick Street Park 12136 W. Keswick Street North Hollywood, CA 91605

Inquiry Number: 4707196.9

August 23, 2016

The EDR Aerial Photo Decade Package



6 Armstrong Road, 4th floor Shelton, CT 06484 Toll Free: 800.352.0050 www.edrnet.com

EDR Aerial Photo Decade Package

08/23/16

Site Name: Client Name:

Keswick Street Park 12136 W. Keswick Street North Hollywood, CA 91605 EDR Inquiry # 4707196.9 California Environmental 30423 Canwood Street Suite 208 Agoura Hills, CA 93012

Contact: Gregory Buensuceso



Environmental Data Resources, Inc. (EDR) Aerial Photo Decade Package is a screening tool designed to assist environmental professionals in evaluating potential liability on a target property resulting from past activities. EDR's professional researchers provide digitally reproduced historical aerial photographs, and when available, provide one photo per decade.

Search Results:

<u>Year</u>	<u>Scale</u>	<u>Details</u>	Source
2012	1"=500'	Flight Year: 2012	USDA/NAIP
2010	1"=500'	Flight Year: 2010	USDA/NAIP
2009	1"=500'	Flight Year: 2009	USDA/NAIP
2005	1"=500'	Flight Year: 2005	USDA/NAIP
2002	1"=500'	Flight Date: June 05, 2002	USDA
1994	1"=500'	Acquisition Date: May 31, 1994	USGS/DOQQ
1989	1"=500'	Flight Date: August 22, 1989	USDA
1983	1"=500'	Flight Date: November 19, 1983	EDR Proprietary Brewster Pacific
1977	1"=500'	Flight Date: April 25, 1977	EDR Proprietary Brewster Pacific
1970	1"=500'	Flight Date: February 02, 1970	EDR Proprietary Brewster Pacific
1964	1"=500'	Flight Date: July 28, 1964	USGS
1952	1"=500'	Flight Date: July 09, 1952	USGS
1947	1"=500'	Flight Date: August 15, 1947	USGS
1938	1"=500'	Flight Date: July 24, 1938	USDA
1928	1"=500'	Flight Date: January 01, 1928	USGS

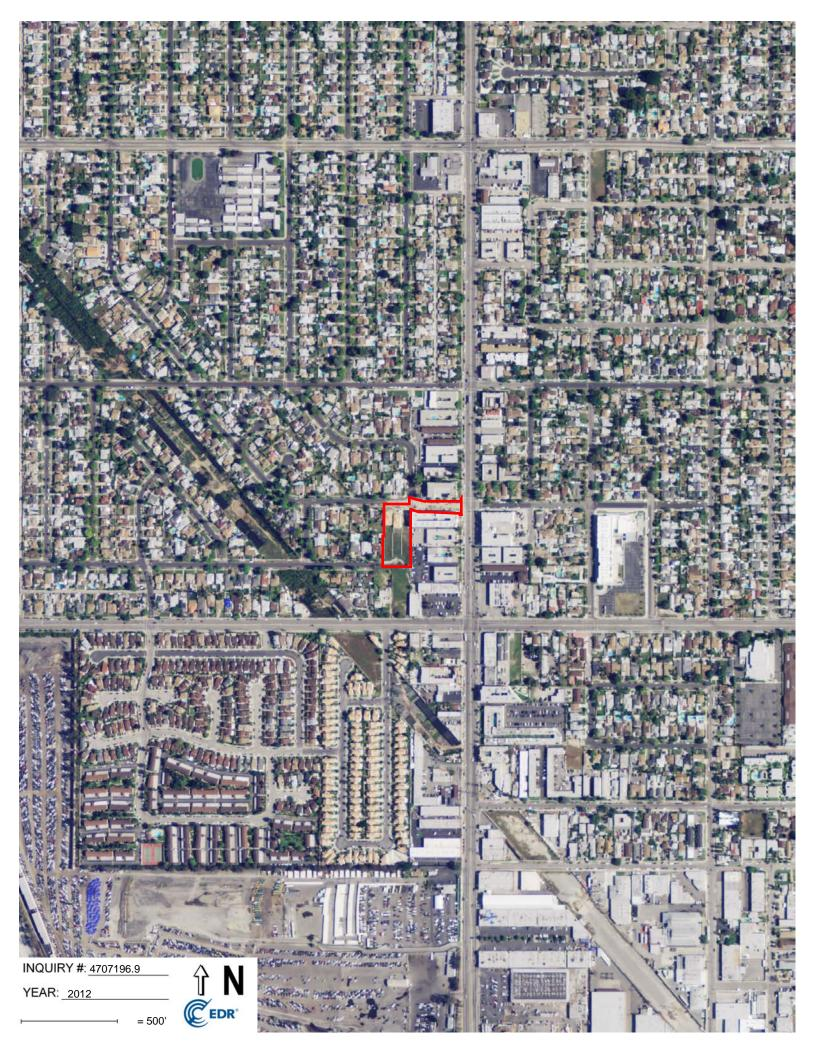
When delivered electronically by EDR, the aerial photo images included with this report are for ONE TIME USE ONLY. Further reproduction of these aerial photo images is prohibited without permission from EDR. For more information contact your EDR Account Executive.

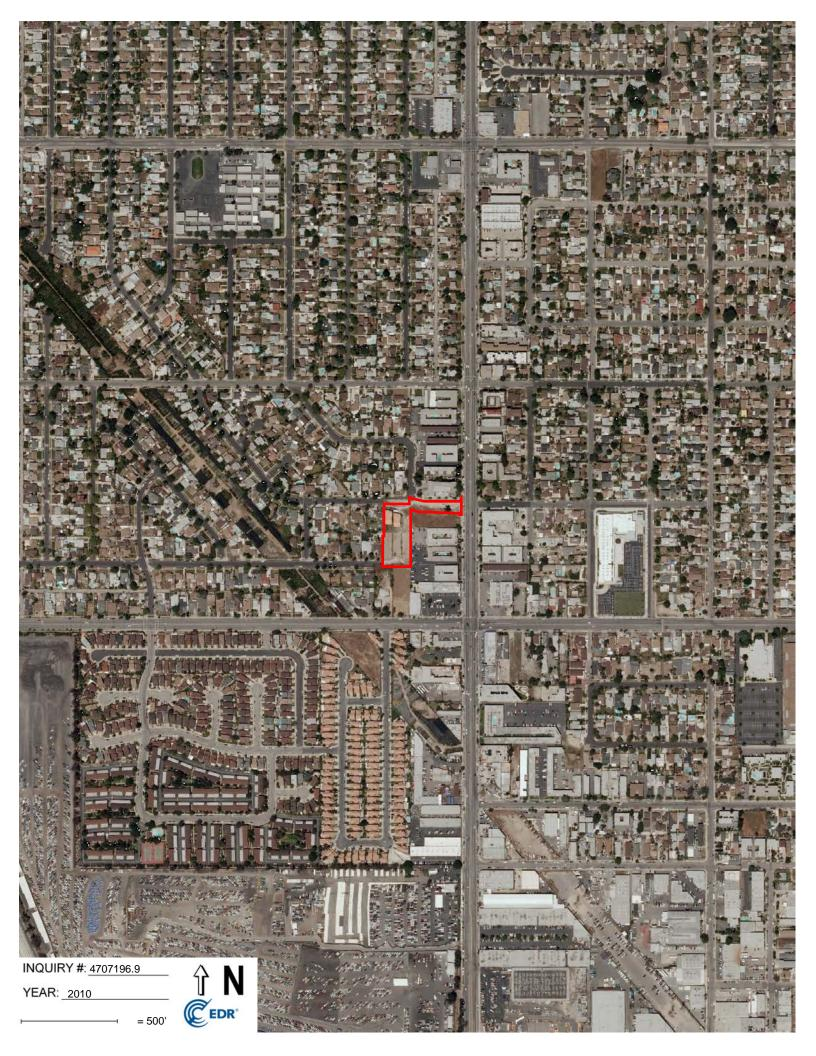
Disclaimer - Copyright and Trademark Notice

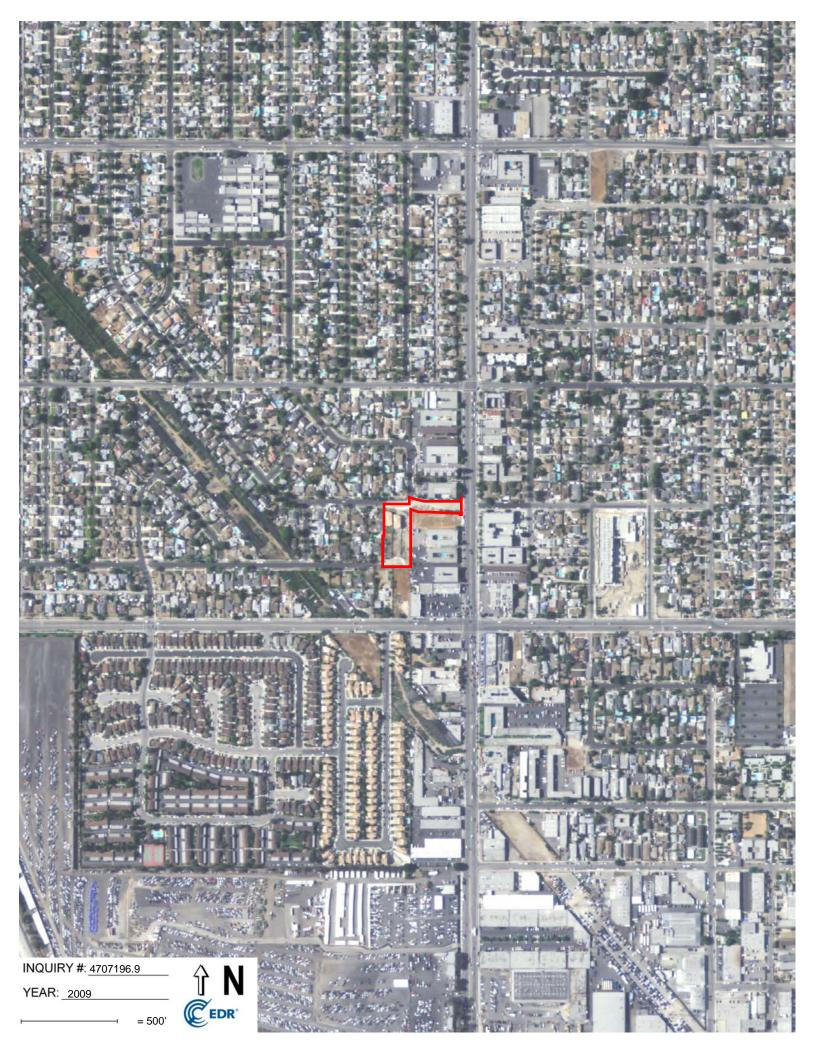
This Report contains certain information obtained from a variety of public and other sources reasonably available to Environmental Data Resources, Inc. It cannot be concluded from this Report that coverage information for the target and surrounding properties does not exist from other sources. NO WARRANTY EXPRESSED OR IMPLIED, IS MADE WHATSOEVER IN CONNECTION WITH THIS REPORT. ENVIRONMENTAL DATA RESOURCES, INC. SPECIFICALLY DISCLAIMS THE MAKING OF ANY SUCH WARRANTIES, INCLUDING WITHOUT LIMITATION, MERCHANTABILITY OR FITNESS FOR A PARTICULAR USE OR PURPOSE. ALL RISK IS ASSUMED BY THE USER. IN NO EVENT SHALL ENVIRONMENTAL DATA RESOURCES, INC. BE LIABLE TO ANYONE, WHETHER ARISING OUT OF ERRORS OR OMISSIONS, NEGLIGENCE, ACCIDENT OR ANY OTHER CAUSE, FOR ANY LOSS OF DAMAGE, INCLUDING, WITHOUT LIMITATION, SPECIAL, INCIDENTAL, CONSEQUENTIAL, OR EXEMPLARY DAMAGES. ANY LIABILITY ON THE PART OF ENVIRONMENTAL DATA RESOURCES, INC. IS STRICTLY LIMITED TO A REFUND OF THE AMOUNT PAID FOR THIS REPORT. Purchaser accepts this Report "AS IS". Any analyses, estimates, ratings, environmental risk levels or risk codes provided in this Report are provided for illustrative purposes only, and are not intended to provide, nor should they be interpreted as providing any facts regarding, or prediction or forecast of, any environmental risk for any property. Only a Phase I Environmental Site Assessment performed by an environmental professional can provide information regarding the environmental risk for any property. Additionally, the information provided in this Report is not to be construed as legal advice.

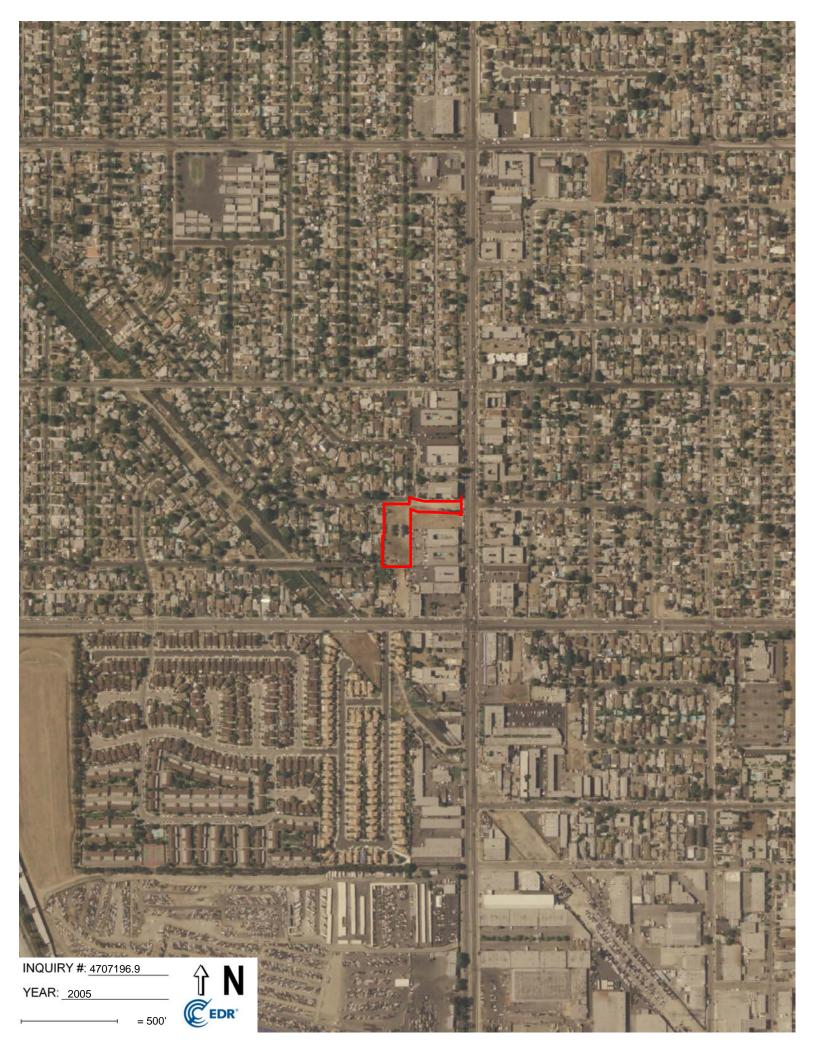
Copyright 2016 by Environmental Data Resources, Inc. All rights reserved. Reproduction in any media or format, in whole or in part, of any report or map of Environmental Data Resources, Inc., or its affiliates, is prohibited without prior written permission.

EDR and its logos (including Sanborn and Sanborn Map) are trademarks of Environmental Data Resources, Inc. or its affiliates. All other trademarks used herein are the property of their respective owners.

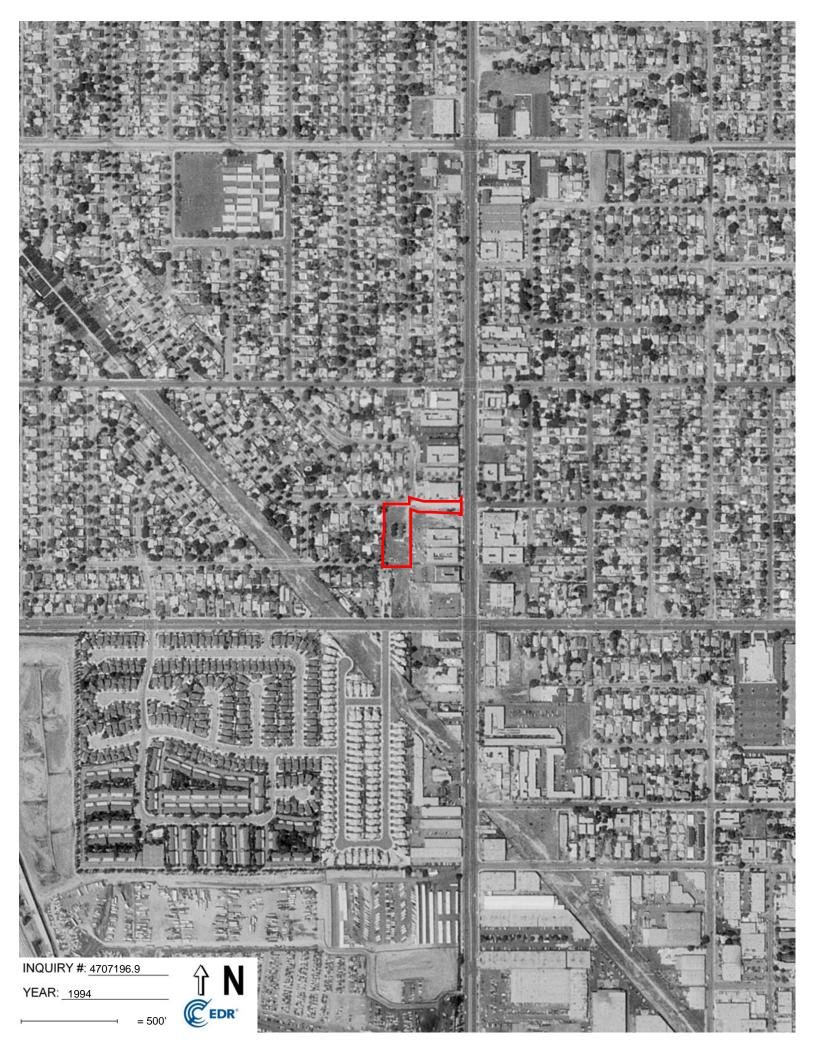
































Keswick Street Park 12136 W. Keswick Street North Hollywood, CA 91605

Inquiry Number: 4707196.3

August 22, 2016

Certified Sanborn® Map Report



6 Armstrong Road, 4th floor Shelton, CT 06484 Toll Free: 800.352.0050 www.edrnet.com

Certified Sanborn® Map Report

08/22/16

Site Name: Client Name:

Keswick Street Park 12136 W. Keswick Street North Hollywood, CA 91605 EDR Inquiry # 4707196.3 California Environmental 30423 Canwood Street Suite 208 Agoura Hills, CA 93012 Contact: Gregory Buensuceso



The Sanborn Library has been searched by EDR and maps covering the target property location as provided by California Environmental were identified for the years listed below. The Sanborn Library is the largest, most complete collection of fire insurance maps. The collection includes maps from Sanborn, Bromley, Perris & Browne, Hopkins, Barlow, and others. Only Environmental Data Resources Inc. (EDR) is authorized to grant rights for commercial reproduction of maps by the Sanborn Library LLC, the copyright holder for the collection. Results can be authenticated by visiting www.edrnet.com/sanborn.

The Sanborn Library is continually enhanced with newly identified map archives. This report accesses all maps in the collection as of the day this report was generated.

Certified Sanborn Results:

Certification # 2DBA-41DC-93BF

PO# 3452

Project Keswick Street Park

UNMAPPED PROPERTY

This report certifies that the complete holdings of the Sanborn Library, LLC collection have been searched based on client supplied target property information, and fire insurance maps covering the target property were not found.



Sanborn® Library search results

Certification #: 2DBA-41DC-93BF

The Sanborn Library includes more than 1.2 million fire insurance maps from Sanborn, Bromley, Perris & Browne, Hopkins, Barlow and others which track historical property usage in approximately 12,000 American cities and towns. Collections searched:

Library of Congress

University Publications of America

EDR Private Collection

The Sanborn Library LLC Since 1866™

Limited Permission To Make Copies

California Environmental (the client) is permitted to make up to FIVE photocopies of this Sanborn Map transmittal and each fire insurance map accompanying this report solely for the limited use of its customer. No one other than the client is authorized to make copies. Upon request made directly to an EDR Account Executive, the client may be permitted to make a limited number of additional photocopies. This permission is conditioned upon compliance by the client, its customer and their agents with EDR's copyright policy; a copy of which is available upon request.

Disclaimer - Copyright and Trademark Notice

This Report contains certain information obtained from a variety of public and other sources reasonably available to Environmental Data Resources, Inc. It cannot be concluded from this Report that coverage information for the target and surrounding properties does not exist from other sources. NO WARRANTY EXPRESSED OR IMPLIED, IS MADE WHATSOEVER IN CONNECTION WITH THIS REPORT. ENVIRONMENTAL DATA RESOURCES, INC. SPECIFICALLY DISCLAIMS THE MAKING OF ANY SUCH WARRANTIES, INCLUDING WITHOUT LIMITATION, MERCHANTABILITY OR FITNESS FOR A PARTICULAR USE OR PURPOSE. ALL RISK IS ASSUMED BY THE USER. IN NO EVENT SHALL ENVIRONMENTAL DATA RESOURCES, INC. BE LIABLE TO ANYONE, WHETHER ARISING OUT OF ERRORS OR OMISSIONS, NEGLIGENCE, ACCIDENT OR ANY OTHER CAUSE, FOR ANY LOSS OF DAMAGE, INCLUDING, WITHOUT LIMITATION, SPECIAL, INCIDENTAL, CONSEQUENTIAL, OR EXEMPLARY DAMAGES. ANY LIABILITY ON THE PART OF ENVIRONMENTAL DATA RESOURCES, INC. IS STRICTLY LIMITED TO A REFUND OF THE AMOUNT PAID FOR THIS REPORT. Purchaser accepts this Report "AS IS". Any analyses, estimates, ratings, environmental risk levels or risk codes provided in this Report are provided for illustrative purposes only, and are not intended to provide, nor should they be interpreted as providing any facts regarding, or prediction or forecast of, any environmental risk for any property. Only a Phase I Environmental Site Assessment performed by an environmental professional can provide information regarding the environmental risk for any property. Additionally, the information provided in this Report is not to be construed as legal advice.

Copyright 2016 by Environmental Data Resources, Inc. All rights reserved. Reproduction in any media or format, in whole or in part, of any report or map of Environmental Data Resources, Inc., or its affiliates, is prohibited without prior written permission.

EDR and its logos (including Sanborn and Sanborn Map) are trademarks of Environmental Data Resources, Inc. or its affiliates. All other trademarks used herein are the property of their respective owners.

Keswick Street Park 12136 W. Keswick Street North Hollywood, CA 91605

Inquiry Number: 4707196.4

August 22, 2016

EDR Historical Topo Map Report

with QuadMatch™



08/22/16

Site Name: Client Name:

Keswick Street Park 12136 W. Keswick Street North Hollywood, CA 91605 EDR Inquiry # 4707196.4

1932

California Environmental 30423 Canwood Street Suite 208 Agoura Hills, CA 93012 Contact: Gregory Buensuceso



EDR Topographic Map Library has been searched by EDR and maps covering the target property location as provided by California Environmental were identified for the years listed below. EDR's Historical Topo Map Report is designed to assist professionals in evaluating potential liability on a target property resulting from past activities. EDRs Historical Topo Map Report includes a search of a collection of public and private color historical topographic maps, dating back to the late 1800s.

Search Results:		Coordinates:		
P.O.#	3452	Latitude:	34.209905 34° 12' 36" North	
Project:	Keswick Street Park	Longitude:	-118.397747 -118° 23' 52" West	
•		UTM Zone:	Zone 11 North	
		UTM X Meters:	371234.72	
		UTM Y Meters:	3786313.38	
		Elevation:	784.01' above sea level	
Maps Provi	ded:			
2012	1921			
1972	1902			
1966	1900			
1953	1898			
1948	1896			
1942	1894			
1933				

Disclaimer - Copyright and Trademark Notice

This Report contains certain information obtained from a variety of public and other sources reasonably available to Environmental Data Resources, Inc. It cannot be concluded from this Report that coverage information for the target and surrounding properties does not exist from other sources. NO WARRANTY EXPRESSED OR IMPLIED, IS MADE WHATSOEVER IN CONNECTION WITH THIS REPORT. ENVIRONMENTAL DATA RESOURCES, INC. SPECIFICALLY DISCLAIMS THE MAKING OF ANY SUCH WARRANTIES, INCLUDING WITHOUT LIMITATION, MERCHANTABILITY OR FITNESS FOR A PARTICULAR USE OR PURPOSE. ALL RISK IS ASSUMED BY THE USER. IN NO EVENT SHALL ENVIRONMENTAL DATA RESOURCES, INC. BE LIABLE TO ANYONE, WHETHER ARISING OUT OF ERRORS OR OMISSIONS, NEGLIGENCE, ACCIDENT OR ANY OTHER CAUSE, FOR ANY LOSS OF DAMAGE, INCLUDING, WITHOUT LIMITATION, SPECIAL, INCIDENTAL, CONSEQUENTIAL, OR EXEMPLARY DAMAGES. ANY LIABILITY ON THE PART OF ENVIRONMENTAL DATA RESOURCES, INC. IS STRICTLY LIMITED TO A REFUND OF THE AMOUNT PAID FOR THIS REPORT. Purchaser accepts this Report "AS IS". Any analyses, estimates, ratings, environmental risk levels or risk codes provided in this Report are provided for illustrative purposes only, and are not intended to provide, nor should they be interpreted as providing any facts regarding, or prediction or forecast of, any environmental risk for any property. Only a Phase I Environmental Site Assessment performed by an environmental professional can provide information regarding the environmental risk for any property. Additionally, the information provided in this Report is not to be construed as legal advice.

Copyright 2016 by Environmental Data Resources, Inc. All rights reserved. Reproduction in any media or format, in whole or in part, of any report or map of Environmental Data Resources, Inc., or its affiliates, is prohibited without prior written permission.

EDR and its logos (including Sanborn and Sanborn Map) are trademarks of Environmental Data Resources, Inc. or its affiliates. All other trademarks used herein are the property of their respective owners.

This EDR Topo Map Report is based upon the following USGS topographic map sheets.

2012 Source Sheets



Van Nuys 2012 7.5-minute, 24000



Burbank 2012 7.5-minute, 24000

1972 Source Sheets



Burbank 1972 7.5-minute, 24000 Photo Revised 1972 Aerial Photo Revised 1972



Van Nuys 1972 7.5-minute, 24000 Photo Revised 1972 Aerial Photo Revised 1972

1966 Source Sheets



Burbank 1966 7.5-minute, 24000 Aerial Photo Revised 1964



Van Nuys 1966 7.5-minute, 24000 Aerial Photo Revised 1964 Edited 1953



Burbank 1953 7.5-minute, 24000 Aerial Photo Revised 1952



Van Nuys 1953 7.5-minute, 24000 Aerial Photo Revised 1952

This EDR Topo Map Report is based upon the following USGS topographic map sheets.

1948 Source Sheets



Sunland 1948 7.5-minute, 24000 Edited 1948



Burbank 1948 7.5-minute, 24000 Edited 1945

1942 Source Sheets



Sunland 1942 7.5-minute, 24000

1933 Source Sheets



Sunland 1933 7.5-minute, 24000



Sunland 1932 7.5-minute, 24000

This EDR Topo Map Report is based upon the following USGS topographic map sheets.

1921 Source Sheets



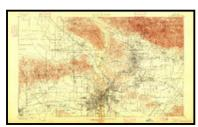
Santa Monica 1921 15-minute, 62500 Edited 1920

1902 Source Sheets



Santa Monica 1902 15-minute, 62500

1900 Source Sheets



Los Angeles 1900 15-minute, 62500



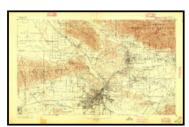
Santa Monica 1898 15-minute, 62500

This EDR Topo Map Report is based upon the following USGS topographic map sheets.

1896 Source Sheets

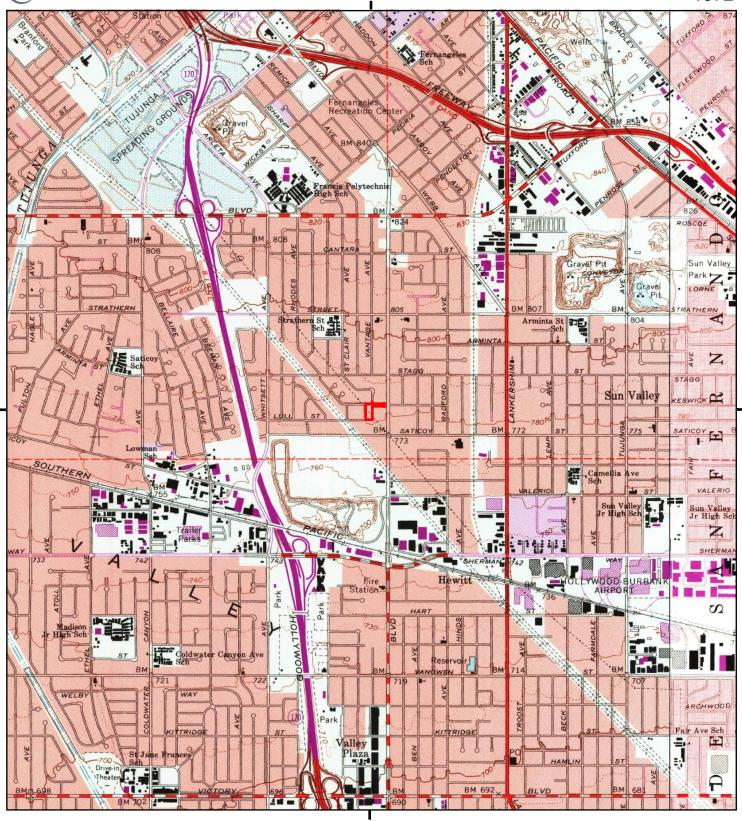


Santa Monica 1896 15-minute, 62500

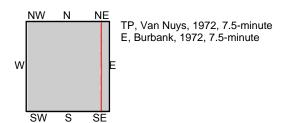


Los Angeles 1894 15-minute, 62500





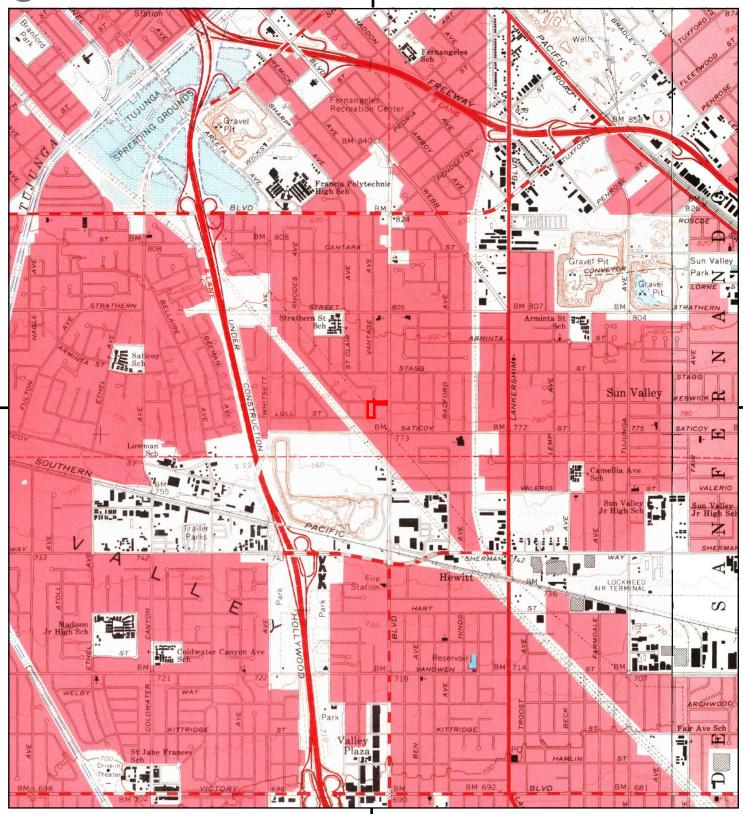
This report includes information from the following map sheet(s).



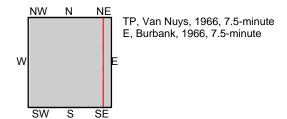
0 Miles 0.25 0.5 1 1.5

SITE NAME: Keswick Street Park
ADDRESS: 12136 W. Keswick Street

North Hollywood, CA 91605



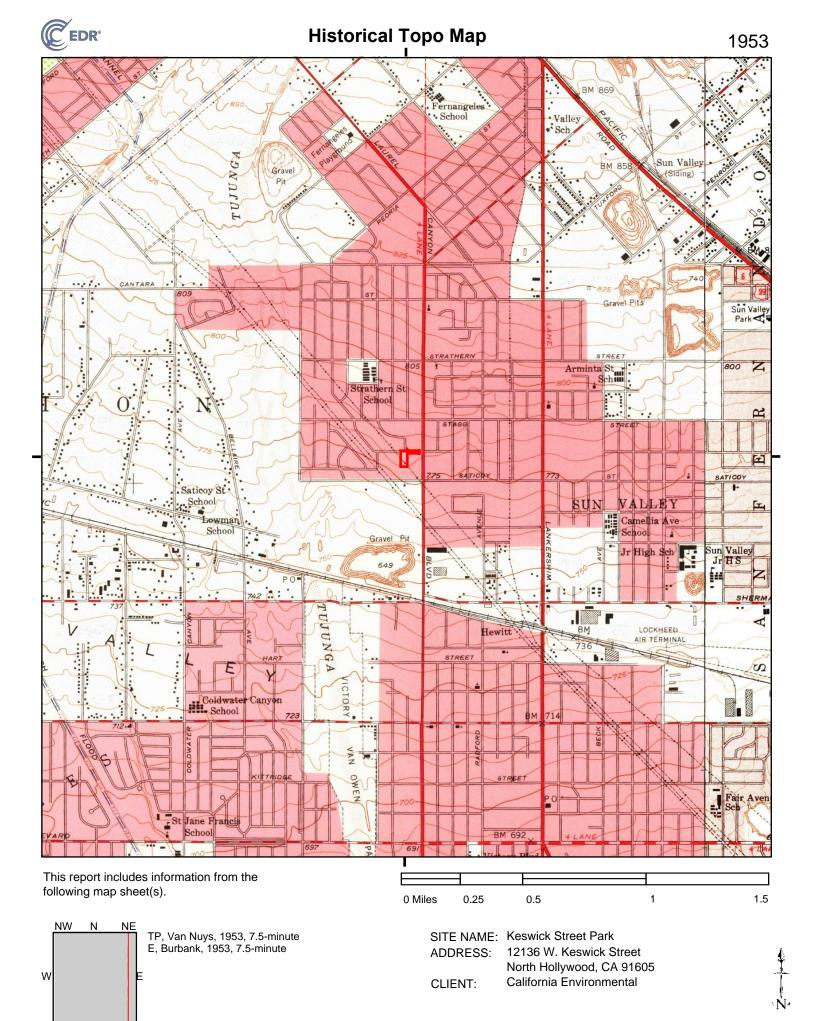
This report includes information from the following map sheet(s).



0 Miles 0.25 0.5 1 1.5

SITE NAME: Keswick Street Park
ADDRESS: 12136 W. Keswick Street

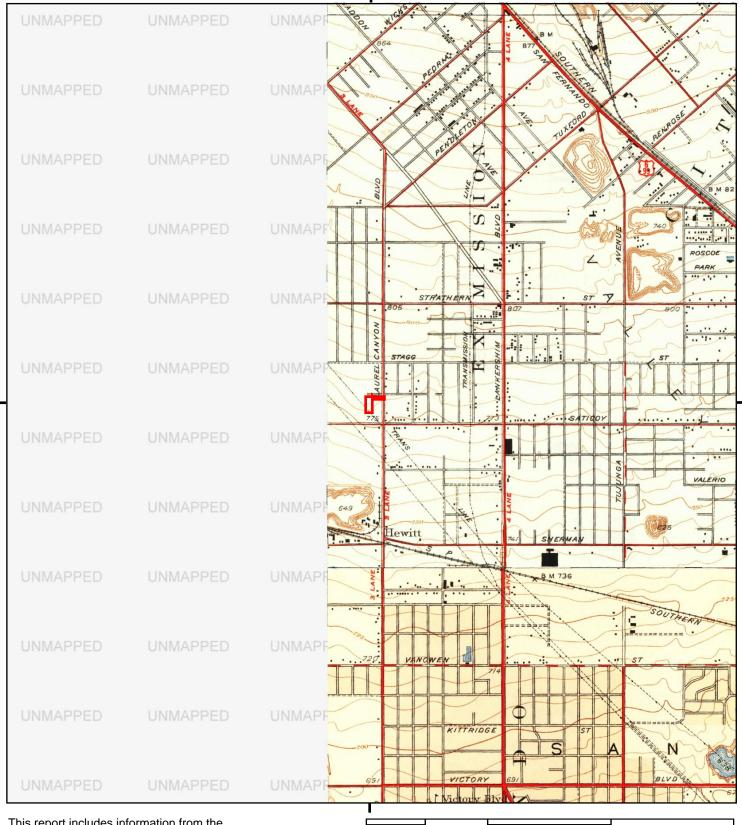
North Hollywood, CA 91605



SW

S

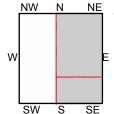




0 Miles

0.25

This report includes information from the following map sheet(s).



TP, Sunland, 1948, 7.5-minute SE, Burbank, 1948, 7.5-minute

SITE NAME: Keswick Street Park
ADDRESS: 12136 W. Keswick Street

0.5

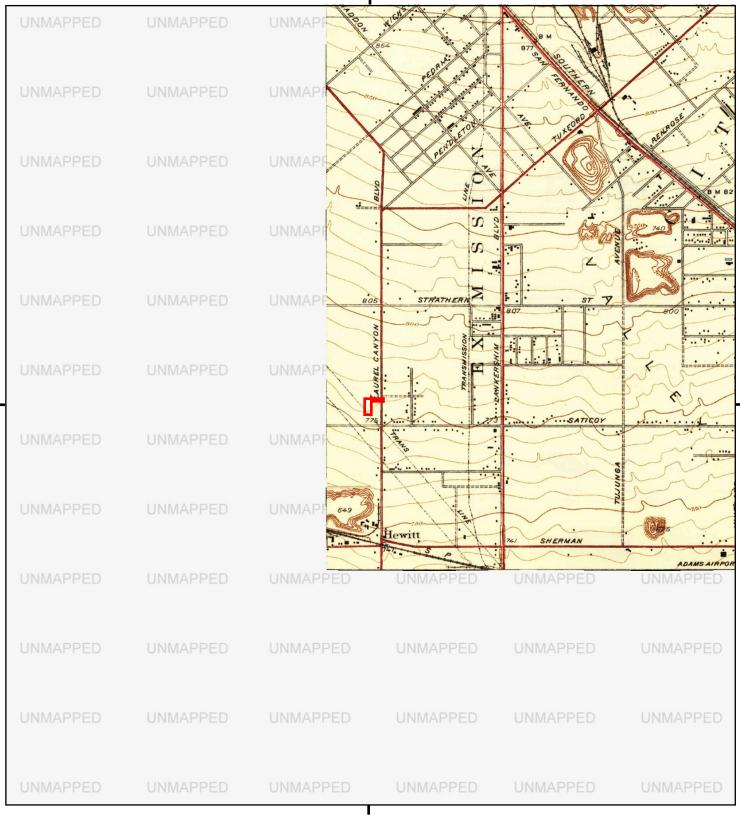
North Hollywood, CA 91605

CLIENT: California Environmental

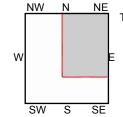


1.5





This report includes information from the following map sheet(s).



TP, Sunland, 1942, 7.5-minute

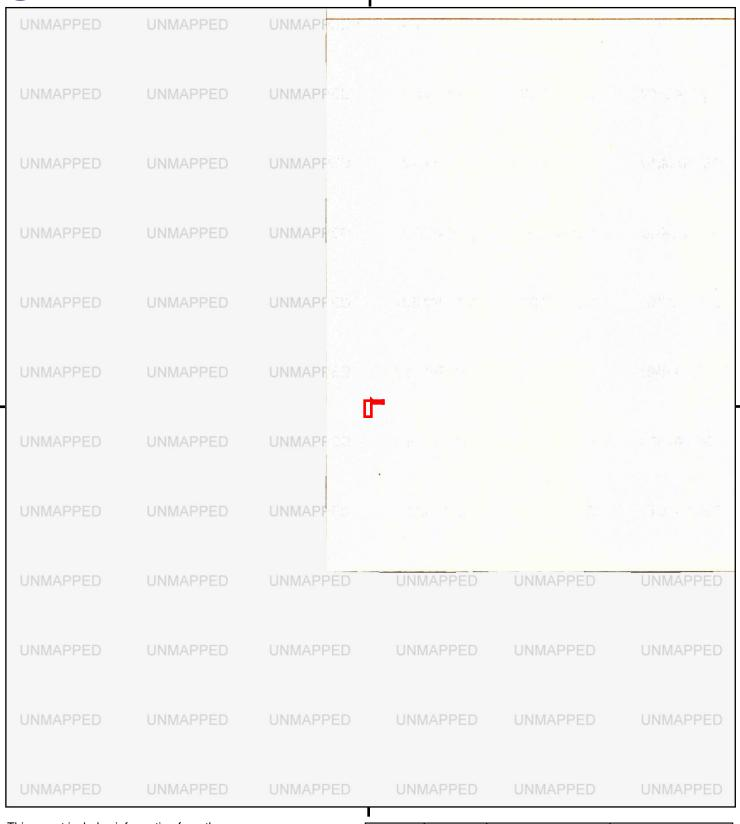


SITE NAME: Keswick Street Park
ADDRESS: 12136 W. Keswick Street


North Hollywood, CA 91605








This report includes information from the following map sheet(s).



TP, Sunland, 1933, 7.5-minute

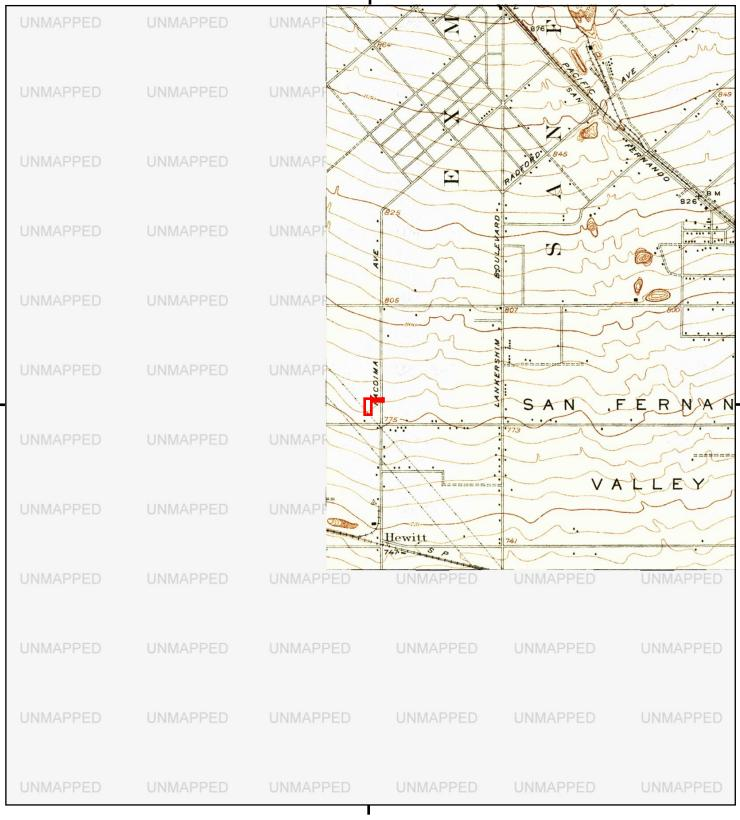


SITE NAME: Keswick Street Park
ADDRESS: 12136 W. Keswick Street

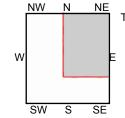
North Hollywood, CA 91605







This report includes information from the following map sheet(s).



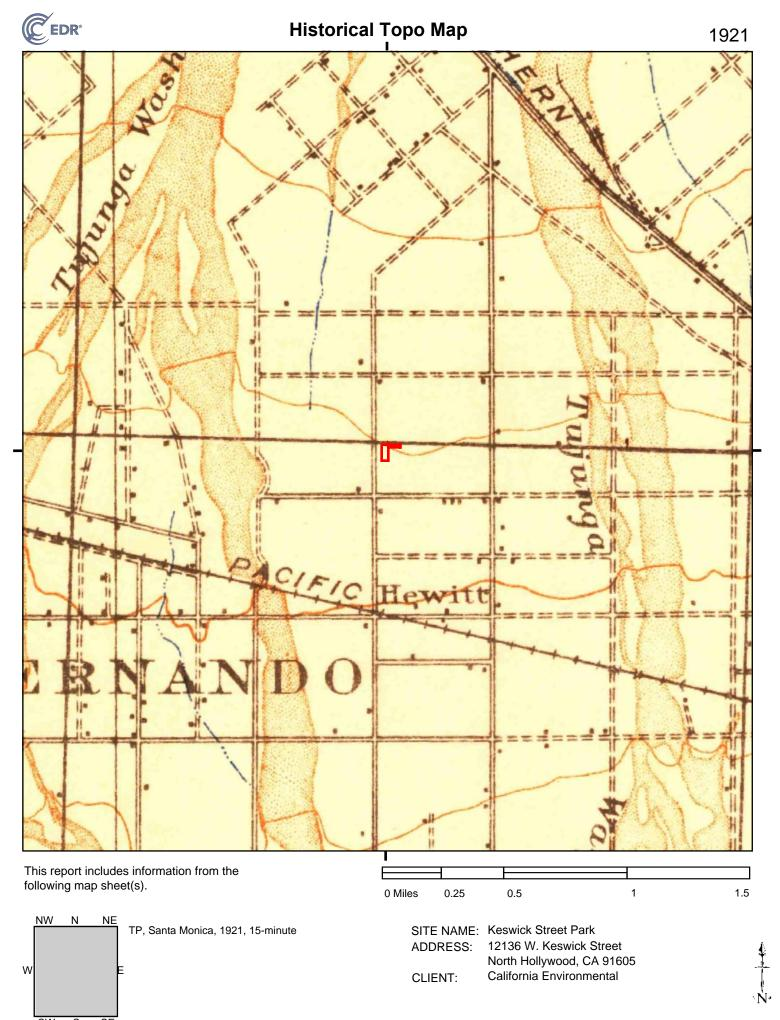
TP, Sunland, 1932, 7.5-minute



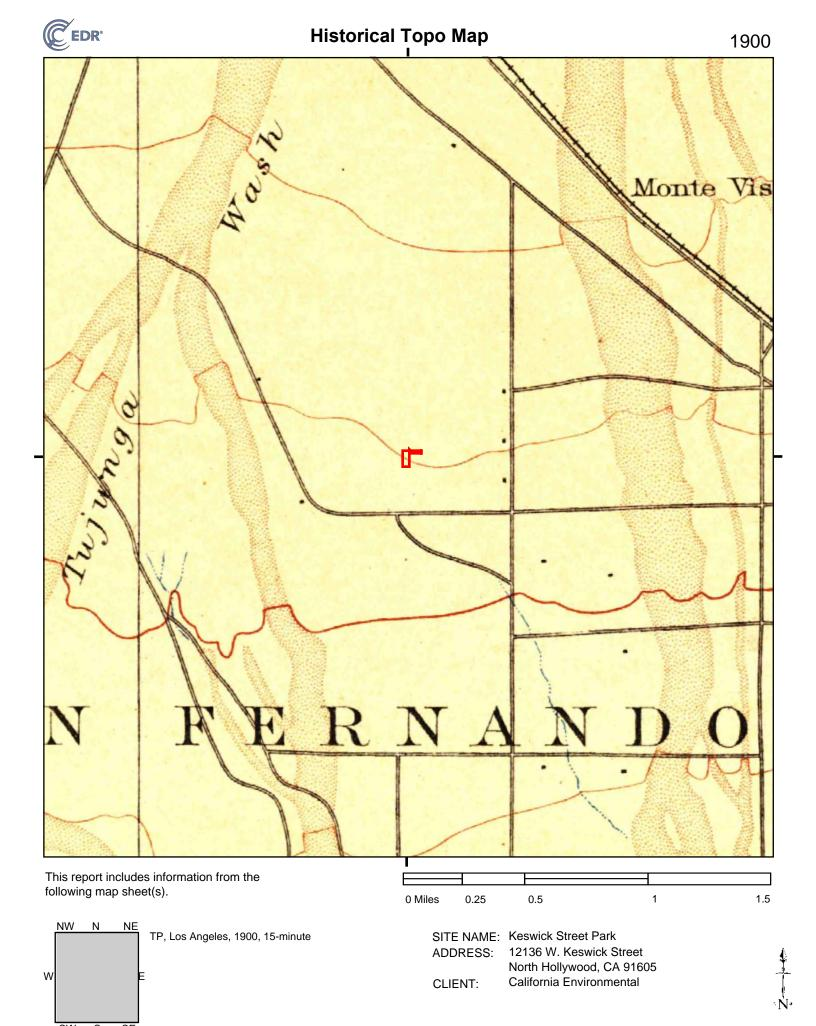
SITE NAME: Keswick Street Park
ADDRESS: 12136 W. Keswick Street

North Hollywood, CA 91605

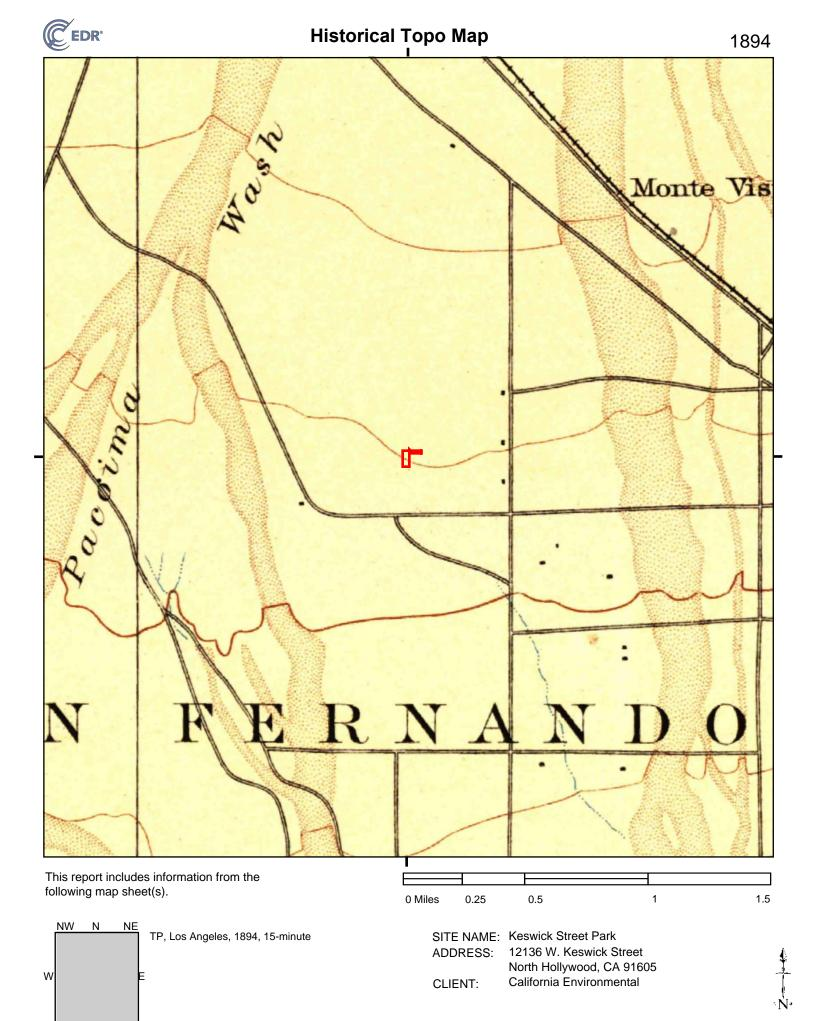












APPENDIX III

Building Permits



There are two ways to request a copy of the document image.

- 1) By fax using the request form. Click on the following link http://ladbs.org/LADBSWeb/LADBS_Forms/Administrative/AD-Form.01.pdf to download the request form.
- 2) In person. Bring the following summary to one of the following Records counters.
- 3) If you have any questions, please visit one of our Records Counters.

RECORDS COUNTER HOURS

MONDAY, TUESDAY, THURSDAY, FRIDAY: 7:30 AM to 4:30 PM

WEDNESDAY: 9:00 AM to 4:30 PM

Metro	Van Nuys
201, N. Figueroa St.	6262 Van Nuys Blvd
1st Floor, Room 110	Record Counter
Record Counter	Van Nuys,CA 91401
Los Angeles,CA 90012	

Address: 12136 KESWICK

Document Type	Sub Type	Document Date	Document Number	Reel Batch Frame	\Box
BUILDING PERMIT	BLDG-ALTER/REPAIR	4/26/2007	07010-20001-00217	IDIS: P2341 00052 0000 thru P2341 00052 0002	(
BUILDING PERMIT	BLDG-ALTER/REPAIR	4/26/2007	07010-20001-01415	IDIS: P2341 00051 0000 thru P2341 00051 0002	
BUILDING PERMIT	BLDG-ALTER/REPAIR	2/3/2009	07010-20002-00217		(
BUILDING PERMIT	BLDG-ALTER/REPAIR	2/3/2009	07010-20003-01415		
BUILDING PERMIT	BLDG-ALTER/REPAIR	9/21/2011	11016-20000-18627		(
BUILDING PERMIT	BLDG-ALTER/REPAIR	9/21/2011	11016-20000-18629		(M)
BUILDING PERMIT	BLDG-ALTER/REPAIR	9/21/2011	11016-20000-18666		(M)
BUILDING PERMIT	BLDG-DEMOLITION	9/7/2006	06019-20000-02369		(
BUILDING PERMIT	BLDG-NEW	3/26/1957	1957LA67149	HIST: P1561 001 2760	
BUILDING PERMIT	BLDG-NEW	3/26/1957	1957LA67149	IDIS: P5638 01040 0000 thru P5638 0001 HIST: P1561 001 2760	
BUILDING PERMIT	BLDG-NEW	4/10/2007	07010-20000-00217		(M)
BUILDING PERMIT	BLDG-NEW	4/10/2007	07010-20000-01415		(1)
BUILDING PERMIT	GRADING	10/12/2006	06030-20000-03448		(
BUILDING PERMIT	NONBLDG-NEW	2/12/2009	09020-30000-00309		(<u>**</u>
CERTIFICATE OF OCCUPANCY		12/9/1957	1957LA67149	IDIS: O0672 00337 0000 HIST: O413 HIST: O178 1 0572	

Document Type	Sub Type	Document Date	Document Number	Reel Batch Frame	
PLAN MAINTENANCE		4/10/2007	07010-20000-00217	HIST: J3023 1 432	(E)
PLAN MAINTENANCE		4/10/2007	07010-20000-01415	HIST: J3023 1 432	
RANGE FILE	MISCELLANEOUS	9/28/2005		IDIS: R576 00370 0000 thru R576 00370 0002	
RANGE FILE	MISCELLANEOUS	10/17/2005		IDIS: R576 00369 0000 thru R576 00369 0004	
RANGE FILE	MISCELLANEOUS	1/19/2006		IDIS: R576 00371 0000 thru R576 00371 0007	
RANGE FILE	MISCELLANEOUS	10/6/2009			
RANGE FILE	MISCELLANEOUS	3/22/2010			
RANGE FILE	MISCELLANEOUS	3/11/2011			
RANGE FILE	MISCELLANEOUS	4/14/2011			
RANGE FILE	MISCELLANEOUS	8/12/2011			
RANGE FILE	MISCELLANEOUS	9/21/2011			
RANGE FILE	RECORDED DOCUMENT	4/15/2011			
RANGE FILE	RECORDED DOCUMENT	9/23/2011			

Permit #:

07010 - 20000 - 00217

Plan Check #: B07VN00697

Printed: 04/10/07 08:54 AM

Event Code:

Bldg-New 1 or 2 Family Dwelling Regular Plan Check Plan Check

City of Los Angeles - Department of Building and Safety

APPLICATION FOR BUILDING PERMIT AND CERTIFICATE OF OCCUPANCY

Ready to Issue Last Status:

04/10/2007 Status Date:

1. TRACT

BLOCK LOT(5) **COUNTY MAP REF #**

PARCEL ID # (PIN #)

2. ASSESSOR PARCEL#

TR 11339

M B 256-11/12

186B165 35

2307 - 013 - 010

3. PARCEL INFORMATION

Area Planning Commission - North Valley

LADBS Branch Office - VN Council District - 6

District Map - 186B165

Census Tract - 1210.20

Energy Zone - 9

Certified Neighborhood Council - North Hollywood Nort Lot Size - IRR

Community Plan Area - Sun Valley - La Tuna Canyon Lot Type - Flag Near Source Zone Distance - 3 Thomas Brothers Map Grid - 532-G3

ZONE(S): R1-1/

- Trans

103.20

12.00

hem

 C^{*}

 $\Diamond \Diamond$

4. DOCUMENTS

ORD - ORD-97449

5, CHECKLIST ITEMS

Special Inspect - Anchor Bolts

Special Inspect - Structural Observation Fabricator Reqd - Shop Welds

Fabricator Reqd - Structural Steel

Combine Elec - Wrk. per 91.107.2.1.1.1 Combine HVAC - Wrk. per 91.107.2.1.1.1 Combine Plumbg - Wrk. per 91.107.2.1.1.1

6. PROPERTY OWNER, TENANT, APPLICANT INFORMATION

Owner(s):

Kimiaei Llc

9801 Rincon Ave

ARLETA CA 91331

Tenant:

Applicant: (Relationship: Agent for Owner)

Dennis Salazar -

18700 Sherman Wy

RESEDA 91325

(818) 609-8480

\$223.15

\$34,33

\$53.00

\$300.00

7.EXISTING USE

PROPOSED USE

(01) Dwelling - Single Family

8. DESCRIPTION OF WORK NEW SFD (+4046 SF) WITH ATTACHED GARAGE (+400 SF)

9, # Bldgs on Site & Use: 1 OF 2: SFD (\$333,000)

10. APPLICATION PROCESSING INFORMATION

BLDG. PC By:

|Signature:

FINAL TOTAL Bldg-New

Energy Surcharge

Electrical

Plumbing

Sys. Surcharge

Sewer Cap ID:

Plot Plan

12. ATTACHMENTS

Planning Surcharge

HVAC

Permit Fee Subtotal Bldg-New

Jennifer Lee

OK for Cashier: Jennifer Lee

Goord. OK:

DAS-RC By:

Date:

5.00

16,022.16

200.00

300.00

0.00

11. PROJECT VALUATION & FEE INFORMATION Final Fee Period

Permit Valuation: \$333,000

PC Valuation:

\$666,000

19,764.14 Planning Surcharge Misc Fee 1,716.55 School District Residential Level 2 Dwelling Unit Construction Tax

446.30 Residential Development Tax 223.15 Permit Issuing Fee

446.30

0.00

Plan Check Subtotal Bldg-New 34.33 Plan Maintenance Fire Hydrant Refuse-To-Pay

E.Q. Instrumentation O.S. Surcharge

33.30 58.00

174.00

105.05

FIRE HYDRANT FEE NOTICE: THE CITY OF LOS ANGELES MAY AMEND THE FIRE HYDRANT FEE ORDINANCE. (LAMC SECTION 91.0304 (b) 8). THE OWNER OF THE

PROJECT DESIGNATED IN THIS PERMIT SHALL BE OBLIGATED TO PAY TO THE DEPARTMENT A FIRE HYDRANT FEE IN THE AMOUNT TO BE CALCULATED PURSUANT TO ANY AMENDMENT TO THE FIRE HYDRANT FEE ORDINANCE. THIS FEE WILL BE USED

TOTAL PROYUTE FOR NEW DEVELOPMENT EXCEPTION: THIS PARAGRAPH NUMBER 8 SHALL NOT APPLY THE

ANY PERMIT FOR DEMOLITION OF A BUILDING OF STRUCTURE

For information and/or inspection requests originating within LA County,

Call toll-free (888), LA4BUILD (524-2845)
Outside LA County, Gall (213), 482-0000 or visit www.ladbs.org.)

For Cashier's Use Only
BUILDING PERMIT-RES 71000217 W/0 #: \$1,716.55 EI RESIDENTIAL \$33.30 ELECTRICAL PERMIT RES \$446.30 \$440.30

PLUMBING PERMIT RES HTG/REF PMT RES PLAN MAINTENANCE ONE STOP SURCH SYSTEMS DEVT FEE

RES DEVT TAX

\$176.00 CITY PLANNING SURCH \$105.05 MISCELLANEOUS \$5.00 SCHOOL DEV RES \$16,022.16 DWELLING UNIT \$200,00

Total Due: \$19,764.14 Carry Over TO Trans 182450: S19,764.14

> 1756

13 STRUCTURE INVENTORY (Note: Numeric measurement data in	the format "number / number" implies "change in numeric value / total resulting	
(P) Floor Area (ZC): +4046 Sqft / 4046 Sqft (P) Height (ZC): +30.5 Feet / 30.5 Feet (P) Length: +76.08 Feet / 76.08 Feet (P) Stories: +2 Stories / 2 Stories (P) Width: +35.33 Feet / 35.33 Feet (P) Dwelling Unit: +1 Units / 1 Units (P) Wood (Plywood, OSB, etc.)Shearwall (P) R3 Occ. Group: +4046 Sqft / 4046 Sqft (P) U1 Occ. Group: +400 Sqft / 400 Sqft (P) Parking Req'd for Bldg (Auto+Bicycle): +2 Stalls / 2	 (P) Provided Standard for Bldg: +2 Stalls / 2 Stalls (P) Type V-N Construction (P) Floor Construction - Concrete Slab on Grade (P) Floor Construction - Raised Wood (P) Foundation - Continuous Footing (P) Roof Construction - Wood Frame/Sheathing (P) Wall Construction - Wood Stud 	07010 - 20000 - 002
** Approved Seismic Gas Shut-Off Valve may be required to the service of the serv	red. **	In the event that any box (i.e. 1-16) is filled to capacity, is possible that additional information has been captured electronically and could not be printed due to space restrictions. Nevertheless, the information printed exceeds that required by Section 19825 of the Health and Safety Code of the State of California.
15. Building Relocated From:		
16. CONTRACTOR, ARCHITECT, & ENGINEER NAME ADDRI (E) Kamkar, Albert 12340 (O), Owner-Builder,	Santa Monica Blvd 236, Santa Monica, CA 90025	CLASS LICENSE# PHONE # C38311 0
period of 180 days (Sec. 98.0602 LAMC). Claims for	pires two years after the date of the permit issuance. This permit will also export refund of fees paid must be filed within one year from the date of expiration ment of permit fees if the Department fails to conduct an inspection within 6	on for permits granted by LADBS (Sec. 22.12 & 22.13
Any city or county which requires a permit to construsing signed statement that he or she is licensed pursuant to the Professions Code or that he or she is exempt therefore a civil penalty of not more than five hundred dollars. I, as the owner of the property, or my employee (Sec. 7044, Business & Professions Code: The himself or herself or through his or her own employee sold within one year from completion, the owner of the property, am exclusively of the property, and exclusively of the property.	tempt from the Contractors' State License Law for the following reason (Section 2014) alter, improve, demolish, or repair any structure, prior to its issuance, also the provisions of the Contractors License Law (Chapter 9 (commencing word and the basis for the alleged exemption. Any violation of Section 7031.4 (\$500).): It is with wages as their sole compensation, will do the work, and the structure Contractors License Law does not apply to an owner of property who builds apployees, provided that such improvements are not intended or offered for sa ter-builder will have the burden of proving that he or she did not build or improvements are not intended or offered for sa ter-builder will have the burden of proving that he or she did not build or improvements are not intended or offered for sa ter-builder will have the burden of proving that he or she did not build or improvements are not intended or offered for sa ter-builder will have the burden of proving that he or she did not build or improvements of the project (Sec. 7044, Busine builds or improves thereon, and who contracts for such projects with a contractor of the project with a contractor of the project of the project with a contractor of the project of the	is not intended or offered for sale or improves thereon, and who does such work le. If, however, the building or improvement is rove for the purpose of sale).
I hereby affirm, under penalty of perjury, one of the f	18. WORKERS' COMPENSATION DECLARATION following declarations: to self insure for workers' compensation, as provided for by Section 3700 of	the Labor Code, for the performance of the work for
which this permit is issued.	insurance, as required by Section 3700 of the Labor Code, for the performan	
Carrier: (V) I certify that in the performance of the work for	Policy Number: which this permit is issued, I shall not employ any person in any manner so a	as to become subject to the workers' compensation
laws of California, and agree that if I should bed provisions. WARNING: FAILURE TO SECURE WORKERS' Company of California, and agree that if I should bed provisions.	come subject to the workers' compensation provisions of Section 3700 of the OMPENSATION COVERAGE IS UNLAWFUL, AND SHALL SUBJECT IS UND DOLLARS (\$100,000), IN ADDITION TO THE COST OF COMP	Labor Code, I shall forthwith comply with those AN EMPLOYER TO CRIMINAL PENALTIES
(909) 396-2336 and the notification form at www.aqmd.gov . Le	19. ASBESTOS REMOVAL DECLARATION / LEAD HAZARD WARNIcable or has been submitted to the AQMD or EPA as per section 19827.5 of the ead safe construction practices are required when doing repairs that disturb particles at Health Services for LA County at (800) 524-5323 or the State of California	the Health and Safety Code. Information is available at aint in pre-1978 buildings due to the presence of lead per
	20. FINAL DECLARATION	
comply with all city and county ordinances and state laws relating purposes. I realize that this permit is an application for inspection comply with any applicable law. Furthermore, neither the City of performance or results of any work described herein, nor the conwork will not destroy or unreasonably interfere with any access with such easement, a substitute easement(s) satisfactory to the	OVE DECLARATIONS and state that the above information INCLUDING 1 mg to building construction, and hereby authorize representatives of this city to and that it does not approve or authorize the work specified herein, and it of Los Angeles nor any board, department officer, or employee thereof, make a ndition of the property nor the soil upon which such work is performed. I further or utility easement belonging to others and located on my property, but in the holder(s) of the easement will be provided (Sec. 91.0106.4.3.4 LAMC).	does not authorize or permit any violation or failure to any warranty, nor shall be responsible for the ther affirm under penalty of perjury, that the proposed
Declaration; and (2) This permit is being obtained with the consent of the le		
Print Name: Kimia ec (C	sign: Kimiare IIC Date: 4-	Owner Authorized Agent
	Ku 1	

12136 W Keswick St

Permit Application #:

07010 - 20000 - 00217

Bldg-New

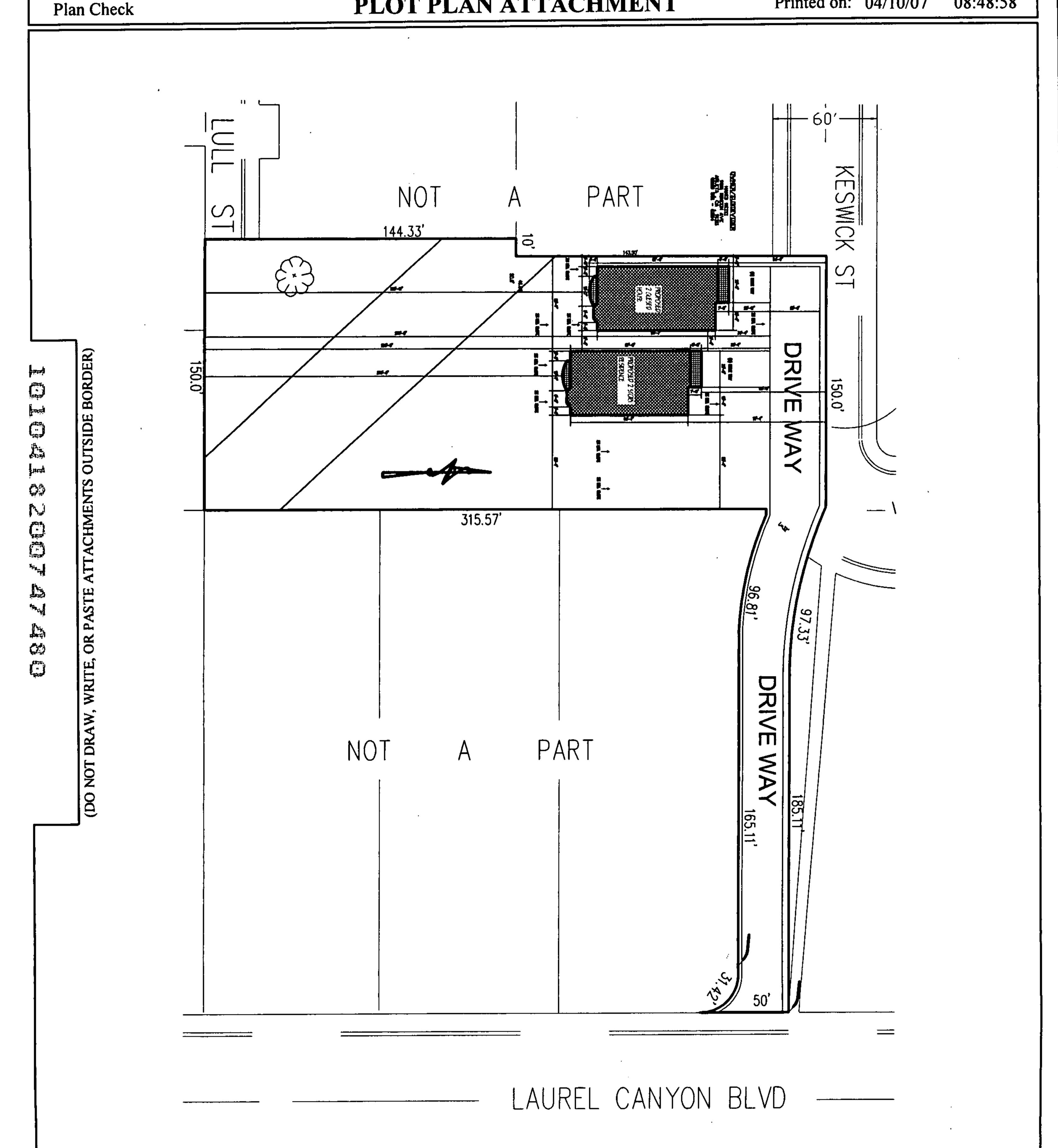
1 or 2 Family Dwelling

City of Los Angeles - Department of Building and Safety

Plan Check #: B07VN00697 Initiating Office: VAN NUYS

PLOT PLAN ATTACHMENT

Printed on: 04/10/07 08:48:58



Permit #:

07010 - 200000 - 01415 Plan Check #: B07VN00697

Printed: 04/10/07 09:05 AM

Event Code:

Bldg-New 1 or 2 Family Dwelling

Regular Plan Check

City of Los Angeles - Department of Building and Safety

APPLICATION FOR BUILDING PERMIT AND CERTIFICATE OF OCCUPANCY

Ready to Issue Last Status:

04/10/2007 Status Date:

1. TRACT

Plan Check

LOT(s) **BLOCK**

COUNTY MAP REF #

PARCEL ID # (PIN #)

2. ASSESSOR PARCEL#

TR 11339

M B 256-11/12

186B165 35

2307 - 013 - 010

3, PARCEL INFORMATION

Area Planning Commission - North Valley

Census Tract - 1210.20 District Map - 186B165

Near Source Zone Distance - 3 Thomas Brothers Map Grid - 532-G3

Council District - 6

LADBS Branch Office - VN

Energy Zone - 9

Certified Neighborhood Council - North Hollywood Nort Lot Size - IRR Community Plan Area - Sun Valley - La Tuna Canyon Lot Type - Flag

ZONE(S): R1-1/

Ser.

in the same of

-

1

0)

4. DOCUMENTS

ORD - ORD-97449

5. CHECKLIST ITEMS

Special Inspect - Anchor Bolts

Fabricator Reqd - Shop Welds

Special Inspect - Structural Observation

Fabricator Reqd - Structural Steel

Combine Elec - Wrk. per 91.107.2.1.1.1

Combine HVAC - Wrk. per 91.107.2.1.1.1

Combine Plumbg - Wrk. per 91.107.2.1.1.1

For information and/or inspection requests originating within LA County,

Call toll-free (888) LA4BUILD (524-2845)

For Cashier's Use Only 6 132450 04/1 W/0#: 71001415

BUILDING PERMIT-RES

PLUMBING PERMIT RES

BUILDING PLAN CHECK

CITY PLANNING SURCH

HTG/REF PMT RES

MISCELLANEOUS

DWELLING UNIT

RES DEVT TAX

EI RESIDENTIAL

ONE STOP SURCH

SYSTEMS DEVT FEE

SCHOOL DEV RES

PLAN MAINTENANCE

ELECTRICAL PERMIT RES

Outside LA County call (213) 482-0000 or visit www.ladbsgiff et y

6. PROPERTY OWNER, TENANT, APPLICANT INFORMATION

Owner(s):

Kimiaei Llc

9801 Rincon Ave

ARLETA CA 91331

Tenant:

Applicant: (Relationship: Agent for Owner)

Dennis Salazar -

18700 Sherman Wy

RESEDA 91325

(818) 609-8480

OTUN 17537

7.EXISTING USE

Signature;

PROPOSED USE

(23) Accessory Living Quarters

8. DESCRIPTION OF WORK NEW ACCESSORY LIVING QUARTERS (+4044 SF) WITH ATTACHED GARAGE (+400 SF)

9, # Bldgs on Site & Use: 2 OF 2: ACCESS. LIVING QUARTERS (\$333,000)

10. APPLICATION PROCESSING INFORMATION

BLDG. PC By: Jennifer Lee

OK for Cashier: Jennifer Lee

Coord. OK:

Date:

DAS PC By:

5.00

20.00

11. PROJECT VALUATION & FEE INFORMATION Final Fee Period

Permit Valuation: \$333,000

PC Valuation: \$0

19,779.02 Planning Surcharge Misc Fee FINAL TOTAL Bldg-New 1,716.55 School District Residential Level 2

16,014.24 Permit Fee Subtotal Bldg-New 200.00 Dwelling Unit Construction Tax **Energy Surcharge** 446.30 Residential Development Tax 300.00 Electrical

223.15 Permit Issuing Fee **HVAC** 446.30 Plumbing

0.00 Plan Check Subtotal Bldg-New 34.33 Plan Maintenance

Fire Hydrant Refuse-To-Pay 33.30 E.Q. Instrumentation

58.40 O.S. Surcharge 175.20 Sys. Surcharge 106.25 Planning Surcharge

FIRE HYDRANT FEE NOTICE: THE CITY OF LOS ANGELES MAY AMEND THE FIRE HYDRANT FEE ORDINANCE.

(LAMC SECTION 91.0304 (b) 8). THE OWNER OF THE PROJECT DESIGNATED IN THIS PERMIT SHALL BE OBLIGATED TO PAY TO THE DEPARTMENT & FIRE HYDRANT FEE IN THE AMOUNT TO BE CALCULATED PURSUANT TO ANY AMENDMENT TO THE FIRE HYDRANT FEE ORDINANCE. THIS FEE WILL BE USED CORTY OVER FROM Trant 182449 TOTER BROWERS EDEQUATE FIRE SAFETY FACILITIES AND

\$19,779,02 Subtotal: \$19,764.14

\$1,716.55

\$440.30

\$446.30

\$223.15

\$34.33

\$20,00

\$5.00

\$106.25

\$200,00

\$300.00

\$33,3C

\$58.40

\$175.20

\$16,014.24

\$39,543.16 Total Due:

12, ATTACHMENTS Plot Plan

Sewer Cap ID:

SERVICES FOR NEW DEVELOPMENT - EXCEPTION: THIS PARAGRAPH NUMBER 8 SHALL NOT APPLY ANY PERMIT FOR DEMOLITION OF A BUILDING STRUCTURE.

13. STRUCTURE INVENTORY (Note: Numeric measurement dat	a in the format "number / number" impli	es "change in gumeric value / total regulting		
(P) Floor Area (ZC): +4044 Sqft / 4044 Sqft (P) Height (ZC): +30.5 Feet / 30.5 Feet (P) Length: +76.08 Feet / 76.08 Feet (P) Stories: +2 Stories / 2 Stories (P) Width: +35.33 Feet / 35.33 Feet (P) Dwelling Unit: +1 Units / 1 Units (P) Wood (Plywood, OSB, etc.)Shearwall (P) R3 Occ. Group: +4044 Sqft / 4044 Sqft (P) U1 Occ. Group: +400 Sqft / 400 Sqft	(P) Provided Standard for Bl (P) Type V-N Construction (P) Floor Construction - Con (P) Floor Construction - Rais (P) Foundation - Continuous (P) Roof Construction - Woo (P) Wall Construction - Woo	ldg: +2 Stalls / 2 Stalls Icrete Slab on Grade Sed Wood Footing od Frame/Sheathing	07010 - 20000 - 01415	
(P) Parking Req'd for Bldg (Auto+Bicycle): +2 Stalls	/ 2 S			
14. APPLICATION COMMENTS ** Approved Seismic Gas Shut-Off Valve may be rec	uired. **		In the event that any box (i.e. 1-16) is filled to capacity, it is possible that additional information has been captured electronically and could not be printed due to space restrictions. Nevertheless, the information printed exceeds that required by Section 19825 of the Health and Safety Code of the State of California.	
15. Building Relocated From:				
	DRESS		CLASS LICENSE# PHONE #	
(O) , Owner-Builder , PERMIT EXPIRATION/REFUNDS: This permit period of 180 days (Sec. 98.0602 LAMC). Claim	s for retund of fees paid must be filed to	within one year from the date of expiration	C38311 0 spire if no construction work is performed for a continuous on for permits granted by LADBS (Sec. 22.12 & 22.13	
LAMC). The permittee may be entitled to reimbu	rsement of permit fees if the Departme	nt fails to conduct an inspection within 6	of days of receiving a request for final inspection (HS 17951).	
Professions Code) or that he or she is exempt the a civil penalty of not more than five hundred dollar (Sec. 7044, Business & Professions Code: Thimself or herself or through his or her own sold within one year from completion, the own or I, as the owner of the property, am exclusive.	struct, alter, improve, demolish, or report to the provisions of the Contractors refrom and the basis for the alleged exerts (\$500).): The contractors License Law does not a semployees, provided that such improve the builder will have the burden of provided contractors.	License Law (Chapter 9 (commencing wemption. Any violation of Section 7031 ation, will do the work, and the structure apply to an owner of property who builds ements are not intended or offered for sa oving that he or she did not build or impose to construct the project (Sec. 7044 Buston 1981).	so requires the applicant for such permit to file a with Section 7000) of Division 3 of the Business and by any applicant for a permit subjects the applicant to is not intended or offered for sale s or improves thereon, and who does such work le. If however, the building or improvement is	
I hereby affirm, under penalty of perjury, one of the	18. WORKERS' CO	MPENSATION DECLARATION		
		ation, as provided for by Section 3700 of	f the Labor Code, for the performance of the work for	
() I have and will maintain workers' compensation workers' compensation insurance carrier and	on insurance, as required by Section 3' policy number are:	700 of the Labor Code, for the performan	nce of the work for which this permit is issued. My	
Carrier:		Policy Number:		
I certify that in the performance of the work for which this permit is issued, I shall not employ any person in any manner so as to become subject to the workers' compensation laws of California, and agree that if I should become subject to the workers' compensation provisions of Section 3700 of the Labor Code, I shall forthwith comply with those provisions.				
WARNING: FAILURE TO SECURE WORKERS' AND CIVIL FINES UP TO ONE HUNDRED THO IN SECTION 3706 OF THE LABOR CODE, INT	DUSAND DOLLARS (\$100,000), IN A	UNLAWFUL, AND SHALL SUBJECT ADDITION TO THE COST OF COMPI	AN EMPLOYER TO CRIMINAL PENALTIES ENSATION, DAMAGES AS PROVIDED FOR	
I certify that notification of asbestos removal is either not app (909) 396-2336 and the notification form at www.aqmd.gov . section 6716 and 6717 of the Labor Code. Information is available.	licable or has been submitted to the Actual Lead safe construction practices are re	quired when doing repairs that disturb pa	the Health and Safety Code. Information is available at	
		DECLARATION		
I certify that I have read this application INCLUDING THE A comply with all city and county ordinances and state laws relapurposes. I realize that this permit is an application for inspectom comply with any applicable law. Furthermore, neither the Cit performance or results of any work described herein, nor the work will not destroy or unreasonably interfere with any acce with such easement, a substitute easement(s) satisfactory to the complex of the c	ting to building construction, and here tion and that it does not approve or au y of Los Angeles nor any board, depart ondition of the property nor the soil upon the soil	by authorize representatives of this city the thorize the work specified herein, and it then the theory of the the	does not authorize or permit any violation or failure to any warranty, nor shall be responsible for the	
By signing below, I certify that: (1) I accept all the declarations above namely the Owne Declaration; and (2) This permit is being obtained with the consent of the		ensation Declaration, Asbestos Removal	Declaration / Lead Hazard Warning and Final	
Print Name: A A A C C		Date: Ci -	-\0 - 0 7 □ Owner □ Authorized Agent	

12136 W Keswick St

Permit Application #:

07010 - 20000 - 01415

Bldg-New

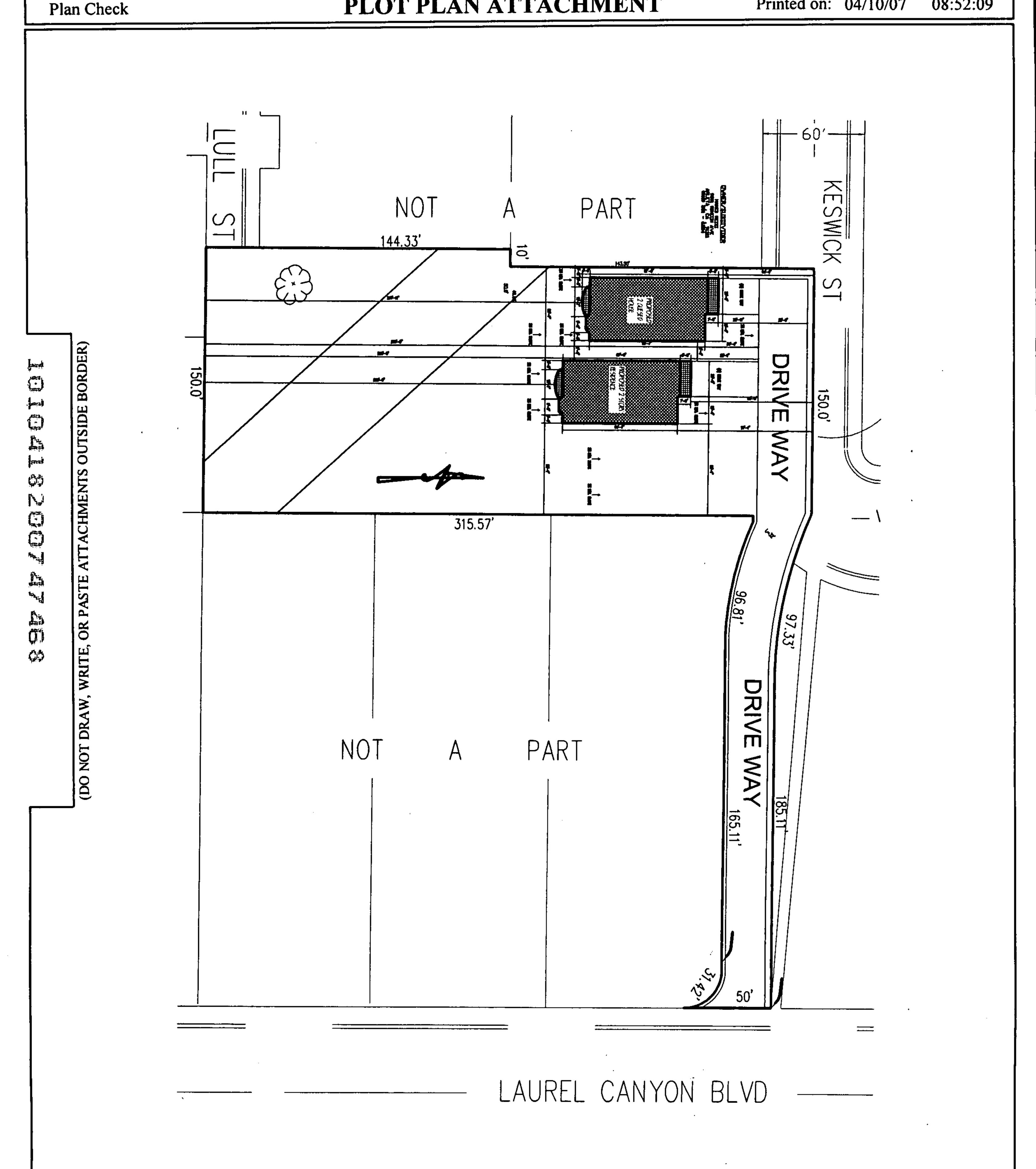
1 or 2 Family Dwelling

City of Los Angeles - Department of Building and Safety

Plan Check #: B07VN00697 Initiating Office: VAN NUYS

PLOT PLAN ATTACHMENT

Printed on: 04/10/07 08:52:09





Permit #:

Plan Check #: X06VN17991

06030 - 20000 - 03448 Printed: 10/12/06 04:05 PM

Event Code:

Grading City of Los Angeles - Department of Building and Safety 1 or 2 Family Dwelling **Express Permit**

APPLICATION FOR GRADING PERMIT AND GRADING CERTIFICATE

Ready to Issue Last Status: 10/12/2006 Status Date:

1. TRACT TR 11339

No Plan Check

BLOCK LOT(s) 25

COUNTY MAP REF #

M B 256-11/12

PARCEL ID # (PIN #) 186B165 35

2. ASSESSOR PARCEL# 2307 - 013 - 010

3. PARCEL INFORMATION

Area Planning Commission - North Valley

LADBS Branch Office - VN District Map - 186B165 Council District - 6 Energy Zone - 9

Certified Neighborhood Council - North Hollywood Nort Near Source Zone Distance - 3 Thomas Brothers Map Grid - 532-G3 Community Plan Area - Sun Valley - La Tuna Canyon

ZONE(S): R1-1/

fint)

Si Pir

...

4.

4. DOCUMENTS

ORD - ORD-97449

5. CHECKLIST ITEMS

6. PROPERTY OWNER, TENANT, APPLICANT INFORMATION Owner(s):

Kimiaei Llc

9801 Rincon Ave

Census Tract - 1210.20

ARLETA CA 91331

Tenant:

Applicant: (Relationship: Owner-Bldr)

- Owner-Builder

7.EXISTING USE

PROPOSED USE

20.00

(60) Grading - Non-Hillside

8. DESCRIPTION OF WORK Abandon PSDS

10. APPLICATION PROCESSING INFORMATION

9, # Bldgs on Site & Use:

BLDG. PC By:

DAS PC By:

Coord. OK:

OK for Cashier Robert Sepanian

|Signature;

Date:

11. PROJECT VALUATION & FEE INFORMATION Final Fee Period

Permit Valuation: PC Valuation: 50 cu va FINAL TOTAL Grading 210.20 Permit Fee Subtotal Grading 160.00 O.S. Surcharge 3.60 Sys. Surcharge 10.80 Planning Surcharge 10.80 Planning Surcharge Misc Fee 5.00

Sewer Cap ID:

Total Bond(s) Due:

12, ATTACHMENTS

Permit Issuing Fee

For information and/or inspection requests originating within LA County,

Call toll-free (888) LA4BUILD (524-2845)

Outside LA County, call (213) 482-0000 or visit www.ladbs.org

For Cashier's Use Only

W/0 #: 63003448

LA Department of Buildins and Safety VN 16 34 146084 10/12/06 04:12PM

\$160.00 GRADING PERMIT GRADING PLAN CHECK \$20.00 ONE STOP SURCH \$3.60 SYSTEMS DEVT FEE \$10.80 CITY PLANNING SURCH \$10.80 MISCELLANEOUS \$5,00

> Subtotal: \$210.20

Carry Over FROM Tran# 146083 \$210.20

> Total Due: Credit Card:

\$420.40

\$420.40

O6VH 07177



is possible that additional information has been captured electronically and could not be printed due to space restrictions. Nevertheless, the information printed exceeds that required by Section 19825 of the Health and Safety Code of the State of California. 15. Building Relocated From: 16. CONTRACTOR, ARCHITECT, & ENGINEER NAME ADDRESS PHONE #	3. STRUCTURE INVENTORY (Note: Numeric measurement data in the format "number / number" implies "change in numeric value / total result	ing numeric value") 06030 - 20000 - 03448
FARMY FAVILLA DISORDERINGS Library		
Example Science Proceedings Procedure Procedur		
Example Science Proceedings Procedure Procedur		
Example Science Proceedings Procedure Procedur		
Example Science Proceedings Procedure Procedur		
FARMY FAVILLA DISORDERINGS Library	14. APPLICATION COMMENTS	In the event that any hox (i.e. 1-16) is filled to capacity, it
DECENTRACTION_ARCHUNDST_ENGINETE NAME ADDIESS CLASS LICENSE		is possible that additional information has been captured electronically and could not be printed due to space restrictions. Nevertheless, the information printed exceeds that required by Section 19825 of the Health and
PRINTE EXPITATIONNEETINES This permit empires to to years after the date of the permit issuance. This permit will also expire if no coordinative work is performed for a community permit of the date of the permit issuance. This permit will also expire if no coordinative work is performed for a community permit of 1910 days (Soc. 96.000.1 AMC). Claims for reducing of fees paid usual to fided within one year from the date of expiration for permits generally by Intelligence (Soc. 96.000.1 AMC). The permitsive may be united to contributarement of permit fees if the Department falls or other contributarement of permit fees if the Department falls are the same of the permitsion of the fees in the fee the feltewise present Section 2011.3 Hasiness and Profession Code (App. et al. 1997). The permitsion of the permitsio	15. Building Relocated From:	
period of 180 days (Sec. 98, 06021 LAMC). Claims for refund of fees paid natus to filed within one year from the date of expiration for pormits granted by LADMS for final Impectonia (IST 1951). I hereby affirm under penalty of perjury that I am exempt from the Contracter's Statz Licensee Law for the following resum (Section 2011.5. Business and Professions Code: Any city or county which requires a permit to construct, alpite, improve, demolish, or repair any structure, prior to its issuance, also requires the applicant for such permit to file a signed statement that her on the is licensed pursuant to file poving and the basis for the alleged evemption. Any violation of Section 2011.5. Business and Professions Code) or that he crash is exempt therefrom and the basis for the alleged evemption. Any violation of Section 2011.5. by any applicant for a such permit to a cival penalty of nor more than five hundred dollans (S400). (a) I, as the owner of the property, or my employees with wagos as their sole compensation, will do the work, and the structure is not intended to offered for sale. (5c. 7044. Business. After Medistants Code The Contractions License Law Gene and opply to an owner of property who business or the contractions of the property of the contraction of improves therein, and who does such work himself or herself or through his or her own employees, provided that such improvements are not intended or offered for sale. (b) I have and with maintain a certificate of contractions to construct the project (Sec. 7044, Business Code: The Contractions License Law does not apoply to an owner of the propose of sale.) (b) I have and will maintain a certificate of consent to self insure for workers' compensation, as provided for by Section 3700 of the Labor Code, for the performance of the work for which this permit is issued. (c) I have and will maintain a certificate of consent to self insure for workers' compensation insurance carrier and policy number are: (c) I have and will maintain a certificate of co		CLASS LICENSE# PHONE # 0
Interby affirm under penalty of perjury that I am exempt from the Contractor's Nate License Law for the following reason (Section 7031.5, Business and Professions Code):	period of 180 days (Sec. 98,0602 LAMC). Claims for refund of fees paid must be filed within one year from the date of exp	oiration for permits granted by LADBS (Sec. 22.12 & 22.13
I have and will maintain a certificate of consent to self insure for workers' compensation, as provided for by Section 3700 of the Labor Code, for the performance of the work for which this permit is issued. I have and will maintain workers' compensation insurance, as required by Section 3700 of the Labor Code, for the performance of the work for which this permit is insued. My workers' compensation insurance carrier and policy number are: Policy Number:	I hereby affirm under penalty of perjury that I am exempt from the Contractors' State License Law for the following reason of Any city or county which requires a permit to construct, alter, improve, demolish, or repair any structure, prior to its issuance signed statement that he or she is licensed pursuant to the provisions of the Contractors License Law (Chapter 9 (commencing Professions Code) or that he or she is exempt therefrom and the basis for the alleged exemption. Any violation of Section 7 a civil penalty of not more than five hundred dollars (\$500).): () I, as the owner of the property, or my employees with wages as their sole compensation, will do the work, and the structure (Sec. 7044, Business & Professions Code: The Contractors License Law does not apply to an owner of property who I himself or herself or through his or her own employees, provided that such improvements are not intended or offered to sold within one year from completion, the owner-builder will have the burden of proving that he or she did not build on the owner of the property, am exclusively contracting with licensed contractors to construct the project (Sec. 7044, Law does not apply to an owner of property who builds or improves thereon, and who contracts for such projects with	ce, also requires the applicant for such permit to file a sing with Section 7000) of Division 3 of the Business and 7031.5 by any applicant for a permit subjects the applicant to cture is not intended or offered for sale builds or improves thereon, and who does such work for sale. If, however, the building or improvement is a rimprove for the purpose of sale). 4, Business & Professions Code: The Contractors License
I have and will maintain a certificate of consent to self insure for workers' compensation, as provided for by Section 3700 of the Labor Code, for the performance of the work for which this permit is issued. I have and will maintain workers' compensation insurance, as required by Section 3700 of the Labor Code, for the performance of the work for which this permit is issued. My workers' compensation insurance carrier and policy number are: Policy Number:		
workers' compensation insurance carrier and policy number are: Carrier:	I have and will maintain a certificate of consent to self insure for workers' compensation, as provided for by Section 37	700 of the Labor Code, for the performance of the work for
Treertify that in the performance of the work for which this permit is issued, I shall not employ any person in any manner so as to become subject to the workers' compensation laws of California, and agree that if I should become subject to the workers' compensation provisions of Section 3700 of the Labor Code, I shall forthwith comply with those provisions. WARNING: FAILURE TO SECURE WORKERS' COMPENSATION COVERAGE IS UNLAWFUL, AND SHALL SUBJECT AN EMPLOYER TO CRIMINAL PENALTIES AND CIVIL. FINES UP TO ONE HUNDRED THOUSAND DOLLARS (\$100,000), IN ADDITION TO THE COST OF COMPENSATION, DAMAGES AS PROVIDED FOR IN SECTION 3706 OF THE LABOR CODE, INTEREST, AND ATTORNEY'S FEES. 19. ASBESTOS REMOVAL DECLARATION / LEAD HAZARD WARNING I certify that notification of asbestos removal is either not applicable or has been submitted to the AQMD or EPA as per section 19827.5 of the Health and Safety Code. Information is available at (909) 396-2336 and the notification form at www.agmid.gov. Lead safe construction practices are required when doing repairs that disturb paint in pre-1978 buildings due to the presence of lead per section 6716 and 6717 of the Labor Code. Information is available at Health Services for LA County at (800) 524-5323 or the State of California at (800) 597-5323 or www.dhs.ca.gov/childlead. 20. FINAL DECLARATION I certify that I have read this application INCLUDING THE ABOVE DECLARATIONS and state that the above information INCLUDING THE ABOVE DECLARATIONS is correct. I agree to comply with all city and county ordinances and state laws relating to building construction, and hereby authorize representatives of this city to enter upon the above-mentioned property for inspection purposes. I realize that this permit is an application of inspection and that it does not approve or authorize the work specified herein, and it does not authorize or permit any violation or failure to comply with any applicable law. Furthermore, neither the City of Los Angeles nor any board, department officer, or employee there		formance of the work for which this permit is issued. My
laws of California, and agree that if I should become subject to the workers' compensation provisions of Section 3700 of the Labor Code, I shall forthwith comply with those provisions. WARNING: Fall LIRE TO SECURE WORKERS' COMPENSATION COVERAGE IS UNLAWFUL, AND SHALL SUBJECT AN EMPLOYER TO CRIMINAL PENALTIES AND CIVIL FINES UP TO ONE HUNDRED THOUSAND DOLLARS (\$100,000), IN ADDITION TO THE COST OF COMPENSATION, DAMAGES AS PROVIDED FOR IN SECTION 3706 OF THE LABOR CODE, INTEREST, AND ATTORNEY'S FEES. 19. ASBESTOS REMOVAL DECLARATION / LEAD HAZARD WARNING I certify that notification of asbestos removal is either not applicable or has been submitted to the AQMD or EPA as per section 19827.5 of the Health and Safety Code. Information is available at (909) 396-2336 and the notification form at www.agmd.gov . Lead safe construction practices are required when doing repairs that disturb paint in pre-1978 buildings due to the presence of lead per section 6716 and 6717 of the Labor Code. Information is available at Health Services for LA County at (800) 524-5323 or the State of California at (800) 597-5323 or www.dhs.ca.gov/childlead . I certify that I have read this application INCLUDING THE ABOVE DECLARATIONS and state that the above information INCLUDING THE ABOVE DECLARATIONS is correct. I agree to comply with all city and county ordinances and state laws relating to building construction, and hereby authorize representatives of this city to enter upon the above-mentioned property for inspection purposes. I realize that this permit is an application for inspection and that it does not approve or authorize the work specified herein, and it does not authorize or permit any violation or failure to comply with any applicable law. Furthermore, neither the City of Los Angeles nor any board, department officer, or employee thereof, make any warranty, nor shall be responsible for the performance or results of any work described herein, nor th	• • • • • • • • • • • • • • • • • • •	
19. ASBESTOS REMOVAL DECLARATION / LEAD HAZARD WARNING I certify that notification of asbestos removal is either not applicable or has been submitted to the AQMD or EPA as per section 19827.5 of the Health and Safety Code. Information is available at (909) 396-2336 and the notification form at www.aqmd.gov . Lead safe construction practices are required when doing repairs that disturb paint in pre-1978 buildings due to the presence of lead per section 6716 and 6717 of the Labor Code. Information is available at Health Services for LA County at (800) 524-5323 or the State of California at (800) 597-5323 or www.dhs.ca.gov/childlead . I certify that I have read this application INCLUDING THE ABOVE DECLARATIONS and state that the above information INCLUDING THE ABOVE DECLARATIONS is correct. I agree to comply with all city and county ordinances and state laws relating to building construction, and hereby authorize representatives of this city to enter upon the above-mentioned property for inspection purposes. I realize that this permit is an application for inspection and that it does not approve or authorize the work specified herein, and it does not authorize or permit any violation or failure to comply with any applicable law. Furthermore, neither the City of Los Angeles nor any board, department officer, or employee thereof, make any warranty, nor shall be responsible for the performance or results of any work described herein, nor the condition of the property nor the soil upon which such work is performed. I further affirm under penalty of perjury, that the proposed work will not destroy or unreasonably interfere with any access or utility easement belonging to others and located on my property, but in the event such work does destroy or unreasonably interfere with such easement, a substitute easement(s) satisfactory to the holder(s) of the easement will be provided (Sec. 91.0106.4.3.4 LAMC). By signing below, I certify that: (laws of California, and agree that if I should become subject to the workers' compensation provisions of Section 3700 provisions. WARNING: FAILURE TO SECURE WORKERS' COMPENSATION COVERAGE IS UNLAWFUL, AND SHALL SUB AND CIVIL FINES UP TO ONE HUNDRED THOUSAND DOLLARS (\$100,000), IN ADDITION TO THE COST OF COMPENSATION.	of the Labor Code, I shall forthwith comply with those JECT AN EMPLOYER TO CRIMINAL PENALTIES
I certify that I have read this application INCLUDING THE ABOVE DECLARATIONS and state that the above information INCLUDING THE ABOVE DECLARATIONS is correct. I agree to comply with all city and county ordinances and state laws relating to building construction, and hereby authorize representatives of this city to enter upon the above-mentioned property for inspection purposes. I realize that this permit is an application for inspection and that it does not approve or authorize the work specified herein, and it does not authorize or permit any violation or failure to comply with any applicable law. Furthermore, neither the City of Los Angeles nor any board, department officer, or employee thereof, make any warranty, nor shall be responsible for the performance or results of any work described herein, nor the condition of the property nor the soil upon which such work is performed. I further affirm under penalty of perjury, that the proposed work will not destroy or unreasonably interfere with any access or utility easement belonging to others and located on my property, but in the event such work does destroy or unreasonably interfere with such easement, a substitute easement(s) satisfactory to the holder(s) of the easement will be provided (Sec. 91.0106.4.3.4 LAMC). By signing below, I certify that: (1) I accept all the declarations above namely the Owner-Builder Declaration, Workers' Compensation Declaration, Asbestos Removal Declaration / Lead Hazard Warning and Final	19. ASBESTOS REMOVAL DECLARATION / LEAD HAZARD W I certify that notification of asbestos removal is either not applicable or has been submitted to the AQMD or EPA as per section 1982 (909) 396-2336 and the notification form at www.agmd.gov. Lead safe construction practices are required when doing repairs that dis	7.5 of the Health and Safety Code. Information is available at sturb paint in pre-1978 buildings due to the presence of lead per
comply with all city and county ordinances and state laws relating to building construction, and hereby authorize representatives of this city to enter upon the above-mentioned property for inspection purposes. I realize that this permit is an application for inspection and that it does not approve or authorize the work specified herein, and it does not authorize or permit any violation or failure to comply with any applicable law. Furthermore, neither the City of Los Angeles nor any board, department officer, or employee thereof, make any warranty, nor shall be responsible for the performance or results of any work described herein, nor the condition of the property nor the soil upon which such work is performed. I further affirm under penalty of perjury, that the proposed work will not destroy or unreasonably interfere with any access or utility easement belonging to others and located on my property, but in the event such work does destroy or unreasonably interfere with such easement, a substitute easement(s) satisfactory to the holder(s) of the easement will be provided (Sec. 91.0106.4.3.4 LAMC). By signing below, I certify that: (1) I accept all the declarations above namely the Owner-Builder Declaration, Workers' Compensation Declaration, Asbestos Removal Declaration / Lead Hazard Warning and Final		
(1) I accept all the declarations above namely the Owner-Builder Declaration, Workers' Compensation Declaration, Asbestos Removal Declaration / Lead Hazard Warning and Final	comply with all city and county ordinances and state laws relating to building construction, and hereby authorize representatives of the purposes. I realize that this permit is an application for inspection and that it does not approve or authorize the work specified herein, comply with any applicable law. Furthermore, neither the City of Los Angeles nor any board, department officer, or employee thereof performance or results of any work described herein, nor the condition of the property nor the soil upon which such work is performed work will not destroy or unreasonably interfere with any access or utility easement belonging to others and located on my property, but	is city to enter upon the above-mentioned property for inspection, and it does not authorize or permit any violation or failure to f, make any warranty, nor shall be responsible for the d. I further affirm under penalty of perjury, that the proposed ut in the event such work does destroy or unreasonably interfere
	By signing below, I certify that: (1) I accept all the declarations above namely the Owner-Builder Declaration, Workers' Compensation Declaration, Asbestos R	emoval Declaration / Lead Hazard Warning and Final



09020 - 30000 - 00309

Plan Check #: B09WL00420 Printed: 02/12/09 01:45 PM

Event Code:

Nonbldg-New or 2 Family Dwelling Plan Check at Counter

City of Los Angeles - Department of Building and Safety

APPLICATION FOR BUILDING PERMIT AND CERTIFICATE OF OCCUPANCY

Last Status:

Ready to Issue/

Status Date:

02/12/2009

1. TRACT

Plan Check

BLOCK LQT(s)

COUNTY MAP REF #

PARCEDID # (PIN #)

2. 28SESSOR PARCEL#

TR 11339

25

M B 256-11/12

186B165

2307 - 013 - 010

3. PARCEL INFORMATION

Area Planning Commission - North Valley

LADBS Branch Office - VN

Council District - 6

Certified Neighborhood Council - North Hollywood Nort Near Source Zone Distance - 2.9 Community Plan Area - Sun Valley - La Tuna Canyon

Census Tract - 1210.20 District Map - 186B165

Energy Zone - 9

Thomas Brothers Map Grid - 532-G3

ZONE(S): (T)(Q)R3-1/R1-1/

4. DOCUMENTS

ZI - ZI-2374 Los Angeles State Enterpris ORD - ORD-178447 ZI - ZI-2391 Baseline Mansionization

ORD - ORD-101256

ORD - ORD-97449 CPC - CPC-1987-566-BL

ORD - ORD-163807

CDBG - SEZ-Los Angeles State Enterpri

5. CHECKLIST ITEMS

6. PROPERTY OWNER, TENANT, APPLICANT INFORMATION

Owner(s).

Kimiaei Llc

9801 Rincon Ave

ARLETA CA 91331

Tenant

(Relationship. Contractor) Applicant

7.EXISTING USE

PROPOSED USE

(23) Fence Wall

8. DESCRIPTION OF WORK

(N) BLOCK WALL THRU-OUT PROPERTY PER STNDARD PLAN...APPROX 1250 LN

9. # Bldgs on Site & Use:

10. APPLICATION PROCESSING INFORMATION

OK for Cashier: Richard Garcia

BLDG. PC By:

Signature:

Richard Garcia

DAS PC By:

Coord. OK:

Date:

For inspection requests, call toll-free (888) LA4BUILD (524-2845). Outside LA County, call (213) 482-0000 or request Inspections via www.ladbs.org. To speak to a Call Center agent, call 311 or (866) 4LACITY (452-2489). Outside LA County, call (213) 473-3231.

BUILDING PERMIT-RES

CITY PLANNING SURCH

GREEN BUILDING FEE

BUILDING PLAN CHECK

EI RESIDENTIAL

ONE STOP SURCH

MISCELLANEOUS

SYSTEMS DEVT FEE

For Cashier's Use Only 5 234778 12/12/192000309

11. PROJECT VALUATION & FEE INFORMATION Final Fee Period

Permit Valuation: \$50,000 548.20 FINAL TOTAL Nonbldg-New 470.00 Permit Fee Subtotal Nonbldg-New

0.00 Plan Check Subtotal Nonbldg-New Fire Hydrant Refuse-To-Pay 5.00 E.Q. Instrumentation O.S. Surcharge Sys. Surcharge

9.50 28.50 28.20 Planning Surcharge 5.00 Planning Surcharge Misc Fee Green Building Fee 2.00

0.00

PC Valuation:

FIRE HYDRANT FEE HOTICE: THE CITY OF LOS ANGELES MAY AMENO THE FIRE HYDRANT FEE ORDINANCE. (LAMC SECTION 91.0304 (b) 8). THE OWNER OF THE PROJECT DESIGNATED IN THIS PERMIT & MILL BE OF IGATED TO MAY TO THE DEPARTMENT HYPMANT FER IN THE AMOUNT TO BE CALCULATED MIND AMENDMENT TO ME FIRE HIY WOO! SEE CARDINANCE THIS FEE WILL BE USED

TO WITE ATTEQUATE FIRE SAFETY FACILITIES AND SE THOSE FOR MEW DEVELOPMENT BXCEPTIONS THE PARACRAM BY MARKER & SHALL NOT APPLY TO Total Board(s) Due: FOR DEMOLITION OF A BUILDING OR

BUILDING PLAN CHECK P0902030000000309FN

Total Due: 6548,20 Credit Canda 9748.20

3/70,00

\$5,00

57.50

\$28.50

\$2**8.70**

\$5.00

\$2.00

\$0.00

\$0,00

POUPVNELASA

Sewer Cap 19: 12. ATTACHMENTS

Permit Issuing Fee

Plot Plan

13. STRUCTURE INVENTORY (Note: Numeric measurement data in the format "number / number" implies "change in numeric value / total resulti	ing numeric value") 09020 - 30000 - 00309
(P) Height (ZC): +6 Feet / 6 Feet (P) Length: +1250 Feet / 1250 Feet (P) Width: +.5 Feet / .5 Feet	
14. APPLICATION COMMENTS	
	In the event that any box (i.e. 1-16) is filled to capacity, it is possible that additional information has been captured electronically and could not be printed due to space restrictions. Nevertheless, the information printed exceeds that required by Section 19825 of the Health and Safety Code of the State of California.
15. Building Relocated From:	
16. CONTRACTOR, ARCHITECT, & ENGINEER NAME ADDRESS (C) Nayel Construction Inc P O Box 91058, Los Angeles, CA 90009	CLASS LICENSE# PHONE # B 866972
PERMIT EXPIRATION/REFUNDS: This permit expires two years after the date of the permit issuance. This permit will also period of 180 days (Sec. 98.0602 LAMC). Claims for refund of fees paid must be filed within one year from the date of expiration. The permittee may be entitled to reimbursement of permit fees if the Department fails to conduct an inspection with	ration for permits granted by LADBS (Sec. 22.12 & 22.13
17. LICENSED CONTRACTOR'S DECLARATION I hereby affirm under penalty of perjury that I am licensed under the provisions of Chapter 9 (commencing with Section 7000 my license is in full force and effect. The following applies to B contractors only: I understand the limitations of Section 705 ability to take prime contracts or subcontracts involving specialty trades.	0) of Division 3 of the Business and Professions Code, and 57 of the Business and Professional Code related to my
License Class: B Lic. No.: 866972 Contractor: NAYEL CONSTRUCTION INC	
18. WORKERS' COMPENSATION DECLARATION I hereby affirm, under penalty of perjury, one of the following declarations:	
(_) I have and will maintain a certificate of consent to self insure for workers' compensation, as provided for by Section 370 which this permit is issued.	00 of the Labor Code, for the performance of the work for
thave and will maintain workers' compensation insurance, as required by Section 3700 of the Labor Code, for the perfo workers' compensation insurance carrier and policy number are:	rmance of the work for which this permit is issued. My
Carrier: State Comp. Ins. Fund Policy Num	ıber:
I certify that in the performance of the work for which this permit is issued, I shall not employ any person in any manner laws of California, and agree that if I should become subject to the workers' compensation provisions of Section 3700 o provisions.	r so as to become subject to the workers' compensation of the Labor Code, I shall forthwith comply with those
WARNING: FAILURE TO SECURE WORKERS' COMPENSATION COVERAGE IS UNLAWFUL, AND SHALL SUBJI AND CIVIL FINES UP TO ONE HUNDRED THOUSAND DOLLARS (\$100,000), IN ADDITION TO THE COST OF CO IN SECTION 3706 OF THE LABOR CODE, INTEREST, AND ATTORNEY'S FEES.	ECT AN EMPLOYER TO CRIMINAL PENALTIES OMPENSATION, DAMAGES AS PROVIDED FOR
19. ASBESTOS REMOVAL DECLARATION / LEAD HAZARD WA I certify that notification of asbestos removal is either not applicable or has been submitted to the AQMD or EPA as per section 19827 (909) 396-2336 and the notification form at www.aqmd.gov . Lead safe construction practices are required when doing repairs that distused on the Labor Code. Information is available at Health Services for LA County at (800) 524-5323 or the State of County at (800) 524-5323.	5 of the Health and Safety Code. Information is available at urb paint in pre-1978 buildings due to the presence of lead per
20. CONSTRUCTION LENDING AGENCY DECLARATION I hereby affirm under penalty of perjury that there is a construction lending agency for the performance of the work for which this permit Lender's name (if any): Lender's address:	it is issued (Sec. 3097, Civil Code).
21. FINAL DECLARATION	
I certify that I have read this application INCLUDING THE ABOVE DECLARATIONS and state that the above information INCLUDI comply with all city and county ordinances and state laws relating to building construction, and hereby authorize representatives of this purposes. I realize that this permit is an application for inspection and that it does not approve or authorize the work specified herein, a comply with any applicable law. Furthermore, neither the City of Los Angeles nor any board, department officer, or employee thereof, performance or results of any work described herein, nor the condition of the property nor the soil upon which such work is performed work will not destroy or unreasonably interfere with any access or utility easement belonging to others and located on my property, but with such easement, a substitute easement(s) satisfactory to the holder(s) of the easement will be provided (Sec. 91.0106.4.3.4 LAMC).	city to enter upon the above-mentioned property for inspection nd it does not authorize or permit any violation or failure to make any warranty, nor shall be responsible for the I further affirm under penalty of perjury, that the proposed in the event such work does destroy or unreasonably interfere
By signing below, I certify that: (1) I accept all the declarations above namely the Licensed Contractor's Declaration, Workers' Compensation Declaration, Asbest Construction Lending Agency Declaration and Final Declaration; and (2) This permit is being obtained with the consent of the legal owner of the property	os Removal Declaration / Lead Hazard Warning,
Print Name: Fig. 50 Sign: Date:	2/12/09 [Contractor Authorized Agent
	, /)

12136 W Keswick St

Permit Application #:

09020 - 30000 - 00309

Nonbldg-New

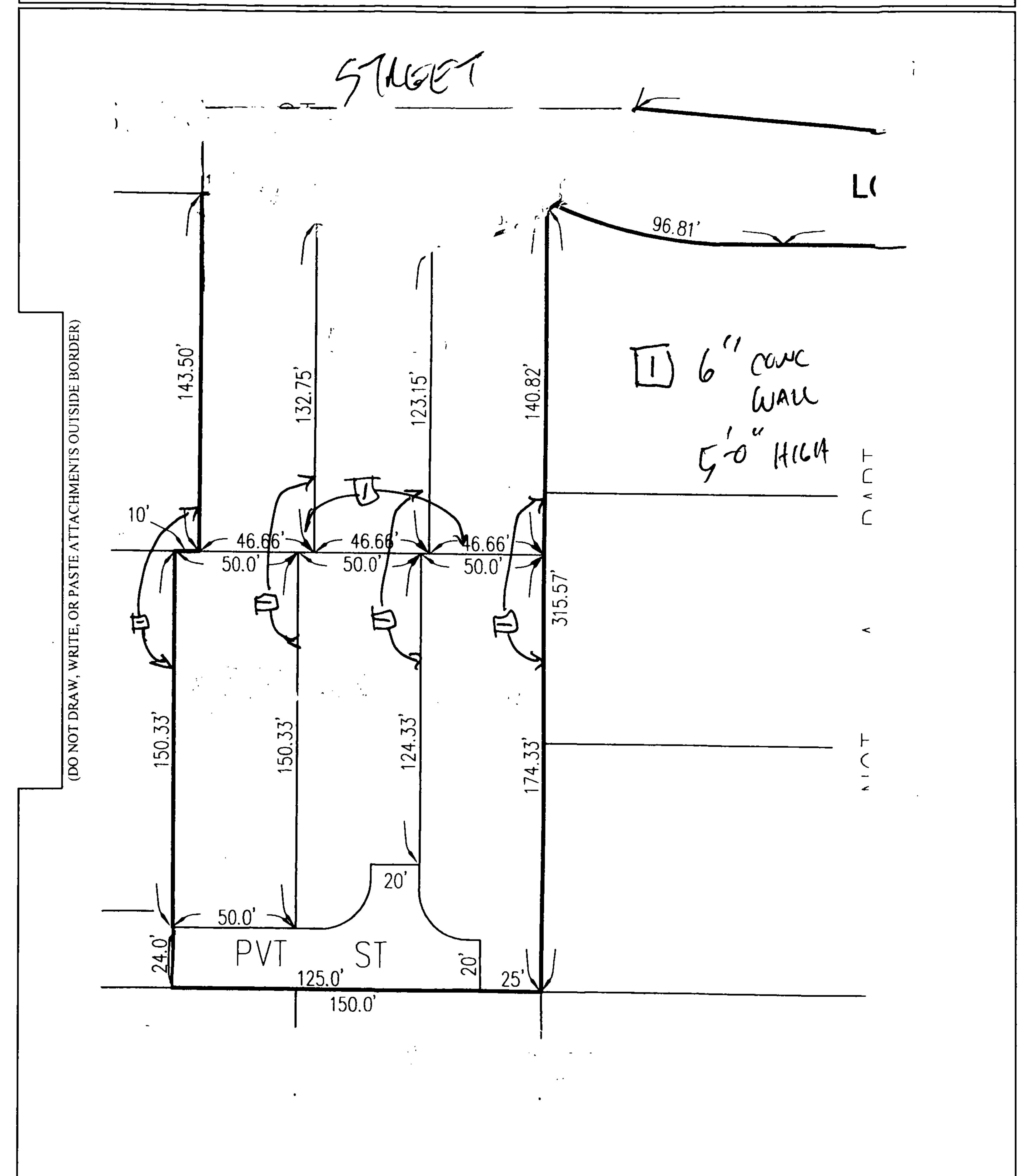
City of Los Angeles - Department of Building and Safety

Plan Check #: B09WL00420 Initiating Office: WEST LA

1 or 2 Family Dwelling

Printed on: 02/12/09 13:46:58

PLOT PLAN ATTACHMENT Plan Check



	CITY OF	LOS ANGELES	ARE	DE C	COLPI	TE.O	NEW F OCC					MG AND	SAFETY
1. LEGAL	LOT		BLK.	TRACT		4		(1) Marie (1) - (1) - (1) - (1) Marie (1) Mari	ر در در این این این در			DIST. MA	
<i></i>	25				7133	Q					1	749	
JOB A	DDRESS			, , , , , , , , , , , , , , , , , , , 		#/	, /	APPR	OVED			ZONE	
ي: بريو يأنف يادين من الرحيدية الطرابية الكافيات الـ 200	12136	Keswick Rees	St.			\mathcal{N}_{ℓ}	frey to	AF	1. 5		•	R-	.7
								-damedalla-da-	4.404			FIRE DIS	
	Laurel	Canyor		AND	St.	Cla:	ir				-		
							······································	^	v i 			INSIDE	
	Garage		***								- 1	KEY X	
4. OWNER						PHONE	 	-				COR. LOT	
	H. E.	Gilbert	• •			PO	5569	9				REV. CON) .
	t's address					P 0.		ZON	Ë		ومطاحب فالكاف الأبا	LOT SIZE	
	12136	Keswick	.			N.	Holl	YWO	od			Ir	reg.
CERT	ARCH.					STATE L		PHO					
······································		,,,,,,,,,,,,,,,,,,,,,,,,,,,,,,,,,,,,,	**************************************	ر العموادي و المساورة المساورة و	سنومن برجي السراة إلى الاردن الأكار وراحاته اد								
7. LIC. E	NGR.					STATE L	ICENSE	OHQ	NE			REAR AL	LEY
			·		مين يون شروا البران اليواد الأنفيز في السوارية اللاجمار							SIDE ALL	.EY
. CONTR	<u></u>					STATE L	ICENSE	PHO	NE		نيي المبنية الاستبات	BLDG LI	
	Owner	in former all the state of the			-								
T. CONTR	ACTOR'S ADD	RESS			1	P:0.		ZON	E			AFFIDAVI	TS
- C176 6	NE MEN SINA												,
		STORIES	IEIGHT	NO. OF E	XISTING B	JILDÍNG:	S ON LOT	AND	USE			BLDG. AR	EA
MATER EXT. W	MALLS: W	TUCCO MET		RETE	ROOF CONST.	CONC		TEEL THER	ROOF	ING	f'	SPRINKLI REQ'D.	·
1	and the same of th	<u> </u>	And the second s		<u> </u>			2 7 7 8 4 4 % 	DIŞT	uçt		SPECIFIE	D
VALIDATION	1	Keswicl				CASH	IER'S US	E ONL	Y	• 14.	•	· · · · · · · · · · · · · · · · · · ·	
TVOE	1671		MAR-26	71	168	Ul	\ 	A		7	CE		2.00
TYPE	GROUP	MAX. OGC	MAR-26	57	168	0.2		A .		4			400
					100	UL	·····		·····	<u>.</u>			6.00
C. OF O. ISSUED)												
INSPECTOR,		1/1/12	DC Z	10	.P.C.			11.5		17			
	DONE	Jan and Market and Mar	22.6	Q			600	I.F.	<u>.</u>	V	.S.	C/0	
	VIOW TO INC	LUDE ALL FIXED	10	60		1					T	DWELL.	
EQUIP!	SE PROPOSED	BUILDING.) 100 -		ľ						UNITS	
	The state of the s					VA	LIATION	APRINC	VEO	'		PARKING	
							JA					SPACES	~2_
				(1177-4-17-18-18)	والمنافقة والمنافقة المنافئة والمنافئة والمنافقة والمنافقة	AP	PLICATIO	N CHE	CKED			GUEST	
i certif	u that in do	ing the work	سمندلانه وأقروه	1-to-sunts.	A millional		1		7 / 14 14			ROOMS	
emplov ar	av metsom in	n violation of	the taher	Code of	ATT CATA	. Di	ANS CHE		,	, 		CIL C MARS	
of Califor	mia relatino	to workme	uje comber	restion !	increases marginal	` ' "	MAD AUC	WALL	A. S. C.			FILE WIT	***************************************
				ISBLINES :	ii isurançe	1	POPPAG			 ,			
		Clio		1		1	RRECTION	VER	IFIED			CONT. IN	5P.
	THE	E II	Lest	4		سينيار	1			مد واستوار الخدم		~	**
		J.	SIGNED			PL/	727	ROYED	•			Ord.	No.
This F	orm When	Properly V	lidated i-	e Dave	aje sa R.		MU	77	<u> </u>	T.		97.4	49
the Work	Described.	e e e e e e e e e e e e e e e e e e e		- ·		· · · · A	PLICATIO	N. APPI	ROYED				پورن الشخر با خادران ۱ ۲۰۰۰ بست ۲۰۰۰ بس و ۲۰۰۰
									_	.ø			
ر المراجع المراجع المراجع المراجع المراجع المراج	ر در آرسان در این در استان در این در استان در این در ا مراجع در در در این						Mo	up	er		f		

10NS: 2. Plet Plan Required on Back of Original,

Form B-95a

CITY OF LOS ANGELES

Certificate of Occupancy

NOTE: Any change of use or occupancy must be approved by the Department of Building and Safety.

Issued

December 9, 1957

Address of Building

12136 Keswick St.

Permit No. and Year

LA67149/57

This certifies that, so far as ascertained by or made known to the undersigned, the building at above address complies with the applicable requirements of the Municipal Code, as follows: Ch. 1, as to permitted uses; Ch. 9, Arts. 1, 3, 4, and 5; and with applicable requirements of State Housing Act,—for following occupancies:

1 Story, Type V, 19'x21' Garage, accessory to R-1 occupancy.



G. E. MORRIS,
Superintendent of Building

By...James...B....Cochrene.gk



06019 - 20000 - 02369

Plan Check #: B06VN12749

Printed: 09/07/06 01:49 PM

Event Code:

Bldg-Demolition 1 or 2 Family Dwelling Plan Check at Counter Plan Check

City of Los Angeles - Department of Building and Safety

APPLICATION FOR INSPECTION TO DEMOLISH BUILDING OR STRUCTURE

Ready to Issue Last Status: Status Date: 09/07/2006

I. TRACT

TR 11339

BLOCK

LOT(s)

25

COUNTY MAP REF #

M B 256-11/12

PARCEL ID # (PIN #) 186B165 35

2. ASSESSOR PARCEL#

| 2307 - 013 - 010

3. PARCEL INFORMATION

Council District - 6

Area Planning Commission - North Valley LADBS Branch Office - VN

Census Tract - 1210.20 District Map - 186B165

Energy Zone - 9

Certified Neighborhood Council - North Hollywood Nort Near Source Zone Distance - 3 Community Plan Area - Sun Valley - La Tuna Canyon

Thomas Brothers Map Grid - 532-G3

ZONE(S): R1-1/

) permit

ines.

i requi

, N

4. DOCUMENTS

ORD - ORD-97449

5. CHECKLIST ITEMS

Sewer Cap - Permit Required

PROPERTY OWNER, TENANT, APPLICANT INFORMATION

Owner(s):

Kimiaei Llc

9801 Rincon Ave

ARLETA CA 91331

Tenant:

Applicant: (Relationship: Owner-Bldr)

Hamid Reisi - Owner-Builder

(818) 581-1837

7.EXISTING USE

PROPOSED USE

(01) Dwelling - Single Family (23) Demolition

(07) Garage - Private

8. DESCRIPTION OF WORK

DEMO (E) SFD W/ ATT GARAGE _ CLEAR LOT DPI# Z 1772

9. # Bldgs on Site & Use:

10. APPLICATION PROCESSING INFORMATION

BLDG. PC By: Dawn McNulty OK for Cashier: Dawn McNulty DAS PC By: Coord. OK:

Signature:

Date:

11. PROJECT VALUATION & FEE INFORMATION Final Fee Period

Permit Valuation: PC Valuation: \$2,200

FINAL TOTAL Bldg-Demolition 101.44 Permit Fee Subtotal Bldg-Demolition 67.50 Plumbing 17.55 Plan Check Subtotal Bldg-Demolitio 0.00

E.Q. Instrumentation 0.50 O.S. Surcharge 1.71 Sys. Surcharge 5.13 Planning Surcharge 4.05

Permit Issuing Fee Permit Fee-Single Inspection Flag

Planning Surcharge Misc Fee

Sewer Cap ID: Total Bond(s) Due:

5.00

0.00

12. ATTACHMENTS

Demo Pro-Inspection Plot Plan

For information and/or inspection requests originating within LA County,

Call toll-free (888) LA4BUILD (524-2845)

Outside LA Epupy to the 17t3) 482-0800; or visit www.ladbs-Stef et u

For Cashier's Use Only 6 16/437 09/0W/04:031902369

DEMO PERMIT PLUMBING PERMIT RES EI RESIDENTIAL ONE STOP SURCH SYSTEMS DEVT FEE CITY PLANNING SURCH

MISCELLANEOUS

\$0.50 \$1.71 \$5.13 \$4.05 \$5.00

\$67.50

\$17.55

Total Due: Credit Card:

\$101.44 \$101.44

CI6VN 04809



3. STRUCTURE INVENTORY (Note: Numeric measurement data in the format "number / number" implies "change in numeric value / total resulting nu	meric value") 06019 - 20000 - 02369
P) Floor Area (ZC): -2192 Sqft / 0 Sqft P) Dwelling Unit: -1 Units / 0 Units P) R3 Occ. Group: -1792 Sqft / 0 Sqft P) U1 Occ. Group: -400 Sqft / 0 Sqft	
	In the event that any box (i.e. 1-16) is filled to capacity, it is possible that additional information has been captured electronically and could not be printed due to space restrictions. Nevertheless, the information printed exceeds that required by Section 19825 of the Health and Safety Code of the State of California.
15. Building Relocated From:	
16. CONTRACTOR, ARCHITECT, & ENGINEER NAME ADDRESS (O), Owner-Builder, , , , , , , , , , , , , , , , , , ,	<u>CLASS LICENSE# PHONE #</u> 0 8185811837
PERMIT EXPIRATION/REFUNDS: This permit expires two years after the date of the permit issuance. This permit will also expire period of 180 days (Sec. 98.0602 LAMC). Claims for refund of fees paid must be filed within one year from the date of expiration LAMC). The permittee may be entitled to reimbursement of permit fees if the Department fails to conduct an inspection within 60 minutes.	i for permits granted by LADBS (Sec. 22.12 & 22.13
I hereby affirm under penalty of perjury that I am exempt from the Contractors' State License Law for the following reason (Sectice Any city or county which requires a permit to construct, alter, improve, demolish, or repair any structure, prior to its issuance, also signed statement that he or she is licensed pursuant to the provisions of the Contractors License Law (Chapter 9 (commencing with Professions Code) or that he or she is exempt therefrom and the basis for the alleged exemption. Any violation of Section 7031.5 a civil penalty of not more than five hundred dollars (\$500).): (is not intended or offered for sale or improves thereon, and who does such work e. If, however, the building or improvement is ove for the purpose of sale).
18. WORKERS' COMPENSATION DECLARATION	
I hereby affirm, under penalty of perjury, one of the following declarations: () I have and will maintain a certificate of consent to self insure for workers' compensation, as provided for by Section 3700 of which this permit is issued.	the Labor Code, for the performance of the work for
() I have and will maintain workers' compensation insurance, as required by Section 3700 of the Labor Code, for the performant workers' compensation insurance carrier and policy number are: Policy Number:	
() I certify that in the performance of the work for which this permit is issued, I shall not employ any person in any manner so a laws of California, and agree that if I should become subject to the workers' compensation provisions of Section 3700 of the	as to become subject to the workers' compensation
provisions. WARNING: FAILURE TO SECURE WORKERS' COMPENSATION COVERAGE IS UNLAWFUL, AND SHALL SUBJECT AND CIVIL FINES UP TO ONE HUNDRED THOUSAND DOLLARS (\$100,000), IN ADDITION TO THE COST OF COMPIN SECTION 3706 OF THE LABOR CODE, INTEREST, AND ATTORNEY'S FEES.	AN EMPLOYER TO CRIMINAL PENALTIES ENSATION, DAMAGES AS PROVIDED FOR
19. ASBESTOS REMOVAL DECLARATION / LEAD HAZARD WARNI I certify that notification of asbestos removal is either not applicable or has been submitted to the AQMD or EPA as per section 19827.5 of (909) 396-2336 and the notification form at www.aqmd.gov . Lead safe construction practices are required when doing repairs that disturb p section 6716 and 6717 of the Labor Code. Information is available at Health Services for LA County at (800) 524-5323 or the State of Calif	the Health and Safety Code. Information is available at aint in pre-1978 buildings due to the presence of lead per
20. FINAL DECLARATION	
I certify that I have read this application INCLUDING THE ABOVE DECLARATIONS and state that the above information INCLUDING comply with all city and county ordinances and state laws relating to building construction, and hereby authorize representatives of this city purposes. I realize that this permit is an application for inspection and that it does not approve or authorize the work specified herein, and it comply with any applicable law. Furthermore, neither the City of Los Angeles nor any board, department officer, or employee thereof, mak performance or results of any work described herein, nor the condition of the property nor the soil upon which such work is performed. I fur work will not destroy or unreasonably interfere with any access or utility easement belonging to others and located on my property, but in the with such easement, a substitute easement(s) satisfactory to the holder(s) of the easement will be provided (Sec. 91.0106.4.3.4 LAMC).	to enter upon the above-mentioned property for inspection to does not authorize or permit any violation or failure to see any warranty, nor shall be responsible for the other affirm under penalty of perjury, that the proposed
By signing below, I certify that: (1) I accept all the declarations above namely the Owner-Builder Declaration, Workers' Compensation Declaration, Asbestos Remova Declaration; and (2) This permit is being obtained with the consent of the legal owner of the property.	al Declaration / Lead Hazard Warning and Final
	7_06 Downer Dauthorized Agent nanage V Kimiaer LLC

Permit Application #:

06019 - 20000 - 02369

Bldg-Demolition

1 or 2 Family Dwelling

Plan Check

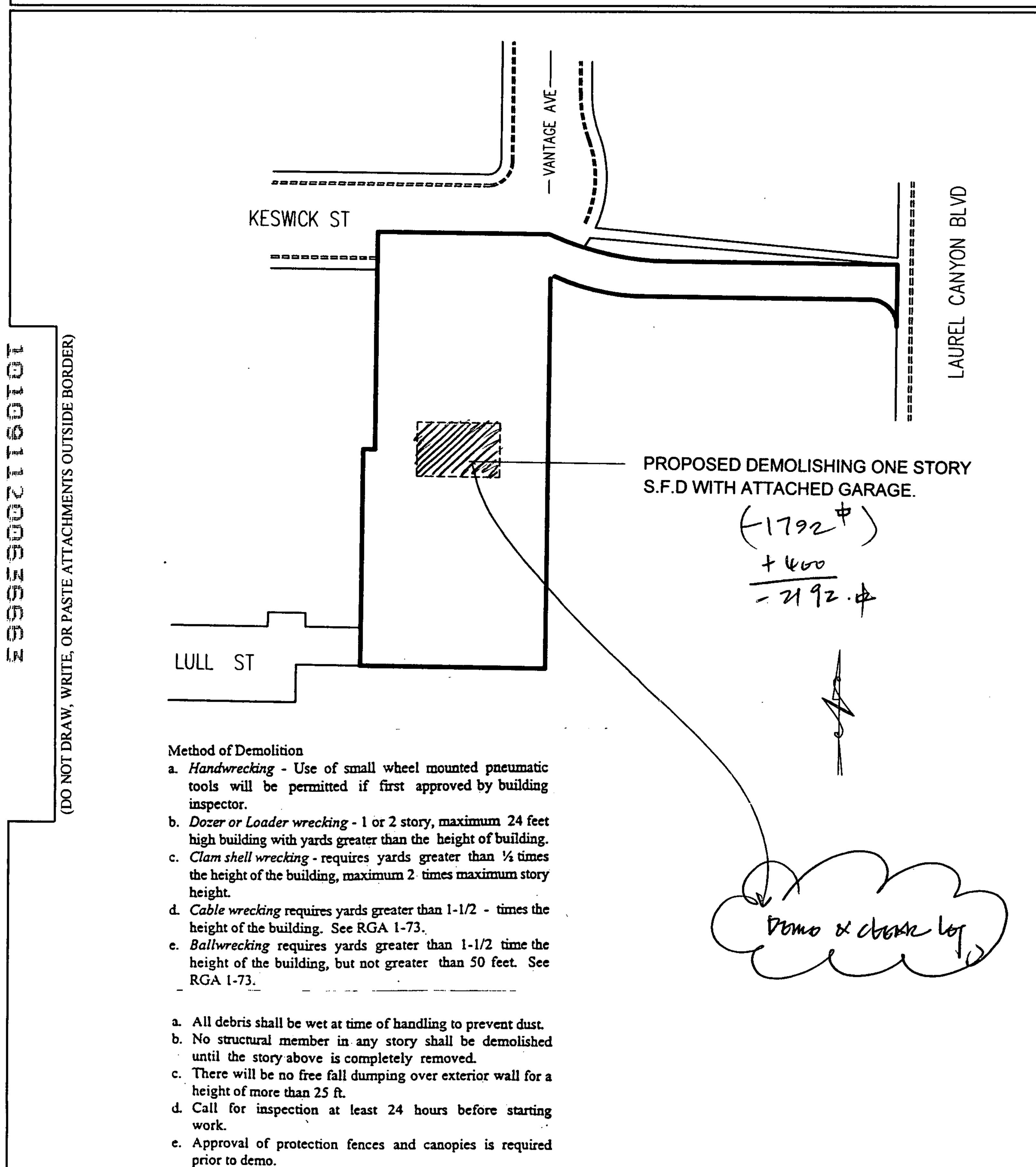
City of Los Angeles - Department of Building and Safety

Plan Check #: B06VN12749
Initiating Office: VAN NUYS

Printed on: 09/07/06

13:36:11

PLOT PLAN ATTACHMENT



f. All basement fills shall be clean and uniform.



DEPARTMENT OF BUILDING AND SAFETY

Pre-Demolition Checklist

Job Address: 12136 W. Keswick St

Type: Residential (BMI) Plan Check No.: Z1772 # of Bldgs to Demo:1

Council District: 6 Census Tract: 1210.20

Description of Work: Demolish (E) Sfd W/Garage

Inspector / Phone:* Richard Myers 818 374-1170

Inspection Date:

09/05/2006

Inspection Status:* Complete

as of

09/05/2006

PLOT PLAN OK as provided

SEWER INFORMATION:	Unknown
SEWER CAP:	Required
PEDESTRIAN PROTECTION:	Fence

BUILDING INFORMATION							
	Building #1	Building #2	Building #3	Building #4			
Basement	No						
Ext Wall Construction	Stucco			•			
No. of Stories	1			•			
Height (ft)	15'						
Type of Construction	V						

ADDITIONAL COMMENTS

Ok to issue demolition permit



Plan Check #: X11VN15307

Printed: 09/2 I/11 12:05 PM

11016 - 20000 - 18666

Event Code:

Bldg-Alter/Repair or 2 Family Dwelling **Express Permit**

City of Los Angeles - Department of Building and Safety

APPLICATION FOR BUILDING PERMIT AND CERTIFICATE OF OCCUPANCY

Last Status: Ready to Issue Status Date: 09/21/2011

L TRACT TR 11339

1:15

 $f_{\rm MLC}^{\rm CQC}$

 $\|\cdot\|_{L^2}$

113

1, 1

1

1.5

1,11

 $A_{r,r}^{\mathrm{obs}}$

 $A_{ij}^{O}(2)$

No Plan Check

BLOCK LOT(s) 25

COUNTY MAP REF# ARB M B 256-11/12

PARCEL ID # (PIN #) 186B165 35

2. ASSESSOR PARCEL# 2307 - 013 - 010

3. PARCEL INFORMATION

Area Planning Commission - North Valley

LADBS Branch Office - VN Council District - 6

Census Tract - 1210.20 District Map - 186B165

Energy Zone - 9

Certified Neighborhood Council - North Hollywood Nort Near Source Zone Distance - 2.9 Community Plan Area - Sun Valley - La Tuna Canyon

Thomas Brothers Map Grid - 532-G3

zones(s): (T)(Q)R3-1 / R1-1 /

4. DOCUMENTS

ZI - ZI-2374 Los Angeles State Enterpris ORD - ORD-97449

ORD - ORD-101256 ORD - ORD-163807

CPC - CPC-1987-566-BL

ORD - ORD-178447

CDBG - SEZ-Los Angeles State Enterpr BMO - Yes

5. CHECKLIST ITEMS

Std. Work Descr - Seismic Gas Shut Off Valve

6. PROPERTY OWNER, TENANT, APPLICANT INFORMATION

Owner(s):

Kimiaci Llc

9801 Rincon Av

ARLETA, CA 91331

Tenant:

Applicant: (Relationship: Owner-Bldr)

(01) Dwelling - Single Family

- Owner-Builder

7. EXISTING USE

PROPOSED USE

8. DESCRIPTION OF WORK

Fire damage repair for residential building only (maximum 10% of replacement cost of building). "COMPLY WITH DEPARTMENT ORDER effective date 09/21/2011. PERMIT WILL EXPIRE 30 DAYS FROM ISSUANCE DATE.

For inspection requests, call toll-free (888) LA4BUILD (524-2845).

(866) 4LACITY (452-2489). Outside LA County, call (213) 473-3231.

Outside LA County, call (213) 482-0000 or request inspections via

www.ladbs.org. To speak to a Call Center agent, call 311 or

9. # Bldgs on Site & Use: SFD

10. APPLICATION PROCESSING INFORMATION

BLDG. PC By: OK for Cashier:/Lori Amantiff

DAS PC By: Coord. OK:

Signature:

Date:

For Cashier's Use Only

W/O #: 11618666

IL PROJECT VALUATION & FEE INFORMATION Final Fee Period Permit Valuation: 20,000.00 PC Valuation; FINAL TOTAL Bldg-Alter/Repair 384.05 Permit Fee Subtotal Bldg-Alter/Re 290.00 Fire Hydrant Refuse-To-Pay E.Q. Instrumentation 2.00 O.S. Surcharge 6.38 Sys. Surcharge 19.14 19.02 Planning Surcharge 10.00 Planning Surcharge Misc Fee Planning Gen Plan Maint Surcharg 9.51 State Green Building Surcharge 1.00 Permit Issuing Fee 27.00

Total Bond(s) Due:


12. ATTACHMENTS

Sewer Cap ID:

Owner-Builder Declaration




13. STRUCTURE INVENTORY (Note: Numeric measurement data in the format "number / number" implies "change in numeric value / total resulting	g numeric value")	11016 -	20000 - 18666
13. STRUCTURE INVENTORY (Note: Numeric measurement data in the format "number" number implies "change in numeric value / total resulting			
	In the event that any	box (i.e. 1-16) is	filled to capacity, it is
	possible that additional electronically and controls		
	restrictions. Neverthe that required by sec	neless the informat	ion printed exceeds
	Code of the State of		
	· · · · · · · · · · · · · · · · · · ·		
15. BUILDING RELOCATED FROM:	CLASS	LICENSE #	PHONE #
16. CONTRACTOR, ARCHITECT & ENGINEER NAME ADDRESS (O) Owner-Builder	<u> </u>	0	
And a felicine and in the partition of t	evnire if no construc	tion work is perfor	rmed for a continuous
PERMIT EXPIRATION/REFUNDS: This permit expires two years after the date of the permit issuance. This permit will also period of 180 days (Sec. 98.0602 LAMC). Claims for refund of fees paid must be filed within one year from the date of expiration of the permit issuance. This permit will also period of 180 days (Sec. 98.0602 LAMC). Claims for refund of fees paid must be filed within one year from the date of expiration of the permit issuance.	on for permits granted	by Ladbs (Sec	22.12 & 22.13
LAMC). The permittee may be entitled to reimbursement of permit fees if the Department fails to conduct an inspection within 60	days of receiving a r	equest for final ins	spection (HS 17931).
AT CHANGE DECLADATION			
17. OWNER-BUILDER DECLARATION I hereby affirm under penalty of perjury that I am exempt from the Contractors' State License Law for the following real	ason (Section 7031.5	Business and Prof	fessions Code: Any
city or county which requires a permit to construct, alter, improve, demolish, or repair any structure, prior to its issuance, also receive that he or she is licensed pursuant to the provisions of the Contractors License Law (Chapter 9 (commencing with Section 7000)	quires the applicant to	or such permit to in	te a signed statement
or she is exempt therefrom and the basis for the alleged exemption. Any violation of Section 7031.5 by any applicant for a perm	it subjects the applica	ent to a civil penalt	y of not more than five
hundred dollars (\$500).):			7044 5
1, as the owner of the property or my employees with wages as their sole compensation, will do the work, and the structure is <u>Professions Code:</u> The Contractors License Law does not apply to an owner of property who builds or improves thereon, and	s not intended or offe I who does such work	red for sale <u>(Sec.</u> <u>7</u> c himself or herself	f or through his or her
own employees, provided that such improvements are not intended or offered for sale. If, however, the building or improvements	ent is sold within one	year from complet	tion, the owner-builder
will have the burden of proving that he or she did not build or imrove for the purpose of sale).			
OR () I, as the owner of the property, am exclusively contracting with licensed contractors to construct the project (Sec. 7044, Busi does not apply to an owner of property who builds or improves thereon, and who contracts for such projects with a contractor	ness and Professions or(s) licensed pursuan	Code: The Contractors	ctors License Law s License Law.)
18, WORKERS' COMPENSATION DECLARATION			
I hereby affirm, under penalty of perjury, one of the following declarations:			
() I have and will maintain a certificate of consent to self insure for workers' compensation, as provided for by Section 3700 of this permit is issued.			
I have and will maintain workers' compensation insurance, as required by Section 3700 of the Labor Code, for the performan compensation insurance carrier and policy number are:	ice of the work for wh	nich this permit is i	issued. My workers'
Carrier: Policy	y Number:		<u></u> _
() I certify that in the performance of the work for which this permit is issued, I shall not employ any person in any manner so a California, and agree that if I should become subject to the workers' compensation provisions of Section 3700 of the Labor C	s to become subject to Code, I shall forthwith	to the workers' con comply with those	npensation laws of e provisions.
WARNING: FAILURE TO SECURE WORKERS' COMPENSATION COVERAGE IS UNLAWFUL, AND SHALL SUBJECT	CT AN EMPLOYER	TO CRIMINAL P	ENALTIES AND
CIVIL FINES UP TO ONE HUNDRED THOUSAND DOLLARS (\$100,000), IN ADDITION TO THE COST OF COMPENS 3706 OF THE LABOR CODE, INTEREST, AND ATTORNEY'S FEES.	SATION, DAMAGE	S AS FROVIDED	FOR IN SECTION
19. ASBESTOS REMOVAL DECLARATION / LEAD HAZARD WARNING I certify that notification of asbestos removal is either not applicable or has been submitted to the AQMD or EPA as per section 19827.5 of the	ne Health and Safety	Code. Information	is available at
(909) 396-2336 and the notification form at www.aqmd.gov . Lead safe construction practices are required when doing repairs that disturb pair 6716 and 6717 of the Labor Code. Information is available at Health Services for LA County at (800) 524-5323 or the State of California at (400) 524-5323.	int in pre-1978 buildii	ngs due to the pres	ence of lead per section
20. FINAL DECLARATION I certify that I have read this application INCLUDING THE ABOVE DECLARATIONS and state that the above information INCLUDI	NG THE ABOVE D	ECLARATIONS	S is correct. I agree to
comply with all city and county ordinances and state laws relating to building construction, and hereby authorize representatives of this city to	to enter upon the abor	ve-mentionea prop	erty for inspection
purposes. I realize that this permit is an application for inspection and that it does not approve or authorize the work specified herein, and it with any applicable law. Furthermore, neither the City of Los Angeles nor any board, department officer, or employee thereof, make any wa	rranty, nor shall be re	esponsible for the p	performance or results of
any work described herein, nor the condition of the property nor the soil upon which such work is performed. I further affirm under penalty of unreasonably interfere with any access or utility easement belonging to others and located on my property, but in the event such work does of	of perjury, that the pro-	oposea work will il	ioi desiroy oi
substitute easement(s) satisfactory to the holder(s) of the easement will be provided (Sec. 91.0106.4.3.4 LAMC).		•	
By signing below, I certify that:			
(1) I accept all the declarations above namely the Owner-Builder Declaration, Workers' Compensation Declaration, Asbestos Removal D	eclaration / Lead Haz	zard Warning, and	Final
		-	
Declaration; and (2) This permit is being obtained with the consent of the legal owner of the property. Date:			
Print Name:		Owner	Authorized Agent



NOTICE TO PROPERTY OWNER FOR OWNER-BUILDER PERMITS


CHANGES IN STATE LAW (Assembly Bill No. 2335) REGARDING "OWNER-BUILDER" PERMITS

Due to a change by the Contractors State Licensing Board (CSLB) regarding Owner-Builder permits, the City of Los Angeles Department of Building and Safety (LADBS) will modify the permit issuing process to comply with State Assembly Bill (AB) No. 2335. Beginning January 2, 2009, a "Notification to Property Owner" with an "Owner's Acknowledgment Verification of Information" form will have to be provided by LADBS to the building owner for all Owner-Builder permits. The building owner will have to read and initial each statement to signify that he/she understands and verifies the information noted and sign at the end of the form. The form must be collected by the permit issuing staff for microfilming, after executing (initialed and signed) by the owner prior to issuing the permit.



NOTICE TO PROPERTY OWNER

Dear Property Owner:
An application for a building permit has been submitted in your name listing yourself as the builder of the property improvements specified at:
We are providing you with an Owner-Builder Acknowledgment and Information Verification Form to make you aware of your responsibilities and possible risk you may incur by having this permit issued in you name as the Owner-Builder. We will not issue a building permit until you have read, initialed you understanding of each provision, signed, and returned this form to us at our official address indicated. At agent of the owner cannot execute this notice unless you, the property owner, obtain the prior approve of the permitting authority.



433

10.3

The second

OWNER'S ACKNOWLEDGMENT AND VERIFICATION OF INFORMATION

(OWNER-BUILDER DECLARATION)

Application Number:		000	-18100
Project Address:	12/36	h,	KESW6K

DIRECTIONS: Read and initial each statement below to signify you understand or verify this information.

1. I understand a frequent practice of unlicensed persons is to have the property owner obtain an "Owner-Builder" building permit that erroneously implies that the property owner is providing his or her own labor and material personally. I, as an Owner-Builder, may be held liable and subject to serious financial risk for any injuries sustained by an unlicensed person and his or her employees while working on my property. My homeowner's insurance may not provide coverage for those injuries. I am willfully acting as an Owner-Builder and am aware of the limits of my insurance coverage for injuries to workers on my property.

2. I understand building permits are not required to be signed by property owners unless they are responsible for the construction and are not hiring a licensed Contractor to assume this responsibility.

3. I understand as an "Owner-Builder" I am the responsible party of record on the permit. I understand that I may protect myself from potential financial risk by hiring a licensed Contractor and having the permit filed in his or her name instead of my own.

4. I understand Contractors are required by law to be licensed and bonded in California and to list

Her license numbers on permits and contracts.

Contractors, and the total value of my construction is at least five hundred dollars (\$500), including labor and materials, I may be considered an "employer" under state and federal law.

6. I understand if I am considered an "employer" under state and federal law, I must register with the state and federal government, withhold payroll taxes, provide workers' compensation disability insurance, and contribute to unemployment compensation for each "employee." I also understand my failure to abide by these laws may subject me to serious financial risk.

7. I understand under California Contractors' State License Law, an Owner-Builder who builds singleamily residential structures cannot legally build them with the intent to offer them for sale, unless all work is performed by licensed subcontractors and the number of structures does not exceed four within any calendar year, or all of the work is performed under contract with

allidensed general building Contractor.

8. I understand as an Owner-Builder if I sell the property for which this permit is issued, I may be held liable for any financial or personal injuries sustained by any subsequent owner(s) that result from any latent

construction defects in the workmanship or materials.

9. I understand I may obtain more information regarding my obligations as an "employer" from the Internal Revenue Service, the United States Small. Business Administration, the California Department of Benefit Payments, and the California Division of Industrial Accidents. I also understand I may contact the California Contractors' State License Board (CSLB) at 1-800-321-CSLB (2752) or www.cslb.ca.gov for more information about licensed contractors.

Page 3 of 4

As a covered entity under Tille II of the Americans with Disabilities Act, the City of Los Angeles does not discriminate on the basis of disability and, upon request, will provide reasonable accommodation to ensure equal access to its programs, services and activities. For efficient handling of information internally and in the internet, conversion to this new format of code related and administrative information bulletins including MGD and RGA that were previously issued will allow flexibility and timely distribution of information to the public.



OWNER'S ACKNOWLEDGMENT AND VERIFICATION OF INFORMATION

(OWNER-BUILDER DECLARATION, cont.)

Application Number:
Project Address: 12/36 Kelswick
10. I am aware of and consent to an Owner-Builder building permit applied for in my name, and understand that I am the party legally and financially responsible for proposed construction activity at following address:
11. I agree that, as the party legally and financially responsible for this proposed construction activity, will abide by all applicable laws and requirements that govern Owner-Builders as well as employers. 12. I agree to notify the issuer of this form immediately of any additions, deletions, or changes to any of the information I have provided on this form. Licensed contractors are regulated by laws designed to protect the public. If you contract with someone who does not have a license, the Contractors' State License Board may be unable to assist you with any financial loss you may sustain as a result of a complaint. Your only remedy against unlicensed Contractors may be in civil court. It is also important for you to understand that if an unlicensed Contractor or employee of that individual or firm is injured while working on your property, you may be held liable for damages. If you obtain a permit as Owner-Builder and wish to hire Contractors, you will be responsible for verifying whether or not those Contractors are properly licensed and the status of their workers' compensation insurance coverage. Before a building permit can be issued, this form must be completed and signed by the property
owner and returned to the agency responsible for issuing the permit. Note: A copy of the property owner's driver's license, form notarization, or other verification acceptable to
the agency is required to be presented when the permit is issued to verify the property owner's signature.
Owner's Name: All Callott
Signature of property owner
SEC. 3. Section 19830 of the Health and Safety Code is repealed. SEC. 4. Section 19831 of the Health and Safety Code is repealed. SEC. 5. Section 19832 of the Health and Safety Code is repealed.



Plan Check #: X11VN15271

Event Code:

11016 - 20000 - 18629

Printed: 09/21/11 09:13 AM

Bldg-Alter/Repair

1 or 2 Family Dwelling

Express Permit No Plan Check

City of Los Angeles - Department of Building and Safety

APPLICATION FOR BUILDING PERMIT AND CERTIFICATE OF OCCUPANCY

Last Status: Ready to Issue

Status Date: 09/21/2011

L TRACT TR 11339 **BLOCK** LOT(s)

ARB

COUNTY MAP REF # M B 256-11/12

PARCEL ID # (PIN #) 186B165 35

2. ASSESSOR PARCEL # 2307 - 013 - 010

3. PARCEL INFORMATION

Area Planning Commission - North Valley

LADBS Branch Office - VN Council District - 6

Census Tract - 1210.20 District Map - 186B165 Energy Zone - 9

Near Source Zone Distance - 3 Thomas Brothers Map Grid - 532-G3

Certified Neighborhood Council - North Hollywood Nort. Lot Size - IRR Community Plan Area - Sun Valley - La Tuna Canyon

Lot Type - Flag

zones(s): R1-1 /

[nd

1

40

p ch

्रिया होते

IJ4

कर्त्व

4. DOCUMENTS

ORD - ORD-97449

5. CHECKLIST ITEMS

Std. Work Descr - Seismic Gas Shut Off Valve

6. PROPERTY OWNER. TENANT. APPLICANT INFORMATION

Owner(s):

Kimiaei Llc

9801 Rincon Ave

ARLETA CA 91331

Tenant:

Applicant: (Relationship: Owner-Bldr)

Owner-Builder

7. EXISTING USE (01) Dwelling - Single Family **PROPOSED USE**

8. DESCRIPTION OF WORK

Complete work done under previously expired permit 07010-20000-01415. 90% percent determined by inspection. "COMPLY WITH DEPARTMENT ORDER completed as effective date 04/14/2011. PERMIT WILL EXPIRE 30 DAYS FROM ISSUANCE DATE.

For inspection requests, call toll-free (888) LA4BUILD (524-2845).

(866) 4LACITY (452-2489). Outside LA County, call (213) 473-3231.

Outside LA County, call (213) 482-0000 or request inspections via

www.ladbs.org. To speak to a Call Center agent, call 311 or

grafie to amino in the confidence may amino to the graph of the confidence of the co

2. # Bldgs on Site & Use: SFD

10. APPLICATION PROCESSING INFORMATION

BLDG. PC By: OK for Cashier Lori Amanti DAS PC By:

Signature:

Coord. OK:

Date:

For Cashier's Use Only

W/O #: 11618629

11. PROJECT VALUATION & FEE INFORMATION Final Fee Period Permit Valuation: 33,300.00 PC Valuation: 27.00 FINAL TOTAL Bldg-Alter/Repair 747.32 Permit Issuing Fee Permit Fee Subtotal Bldg-Alter/Re 374.00 97.24 Electrical 48.62 HVAC 97.24 Plumbing Fire Hydrant Refuse-To-Pay 3.33 E.Q. Instrumentation 12.95 O.S. Surcharge 38.85 Sys. Surcharge 24.06 Planning Surcharge Planning Surcharge Misc Fee 10.00 Planning Gen Plan Maint Surcharg 12.03 State Green Building Surcharge 2.00 Sewer Cap ID: Total Bond(s) Due:

12. ATTACHMENTS

13. STRUCTURE INVENTORY (Note: Numeric measurement data in the format "number / number" implies "change in numeric value / total resulting	ng numeric value")	11016 -	- 20000 - 18629
	•		
14. APPLICATION COMMENTS:	In the event that an possible that addition		filled to capacity, it is as been captured
** Approved Seismic Gas Shut-Off valve may be required. **	electronically and crestrictions. Nevert	ould not be printed	due to space
	that required by sec Code of the State of	ction 19825 of the l	
	Code of the State of	i Camorina.	
15. BUILDING RELOCATED FROM:			
16. CONTRACTOR, ARCHITECT & ENGINEER NAME ADDRESS (O) Owner-Builder	CLASS	LICENSE # 0	PHONE #
(O) Owner-Dunger			
	· · · · · · · · · · · · · · · · · · ·		
PERMIT EXPIRATION/REFUNDS: This permit expires two years after the date of the permit issuance. This permit will also period of 180 days (Sec. 98.0602 LAMC). Claims for refund of fees paid must be filed within one year from the date of expirations.	ion for permits granted	I by LADBS (Sec.	22.12 & 22.13
LAMC). The permittee may be entitled to reimbursement of permit fees if the Department fails to conduct an inpection within 60	0 days of receiving a	request for final ins	spection (HS 17951).
17 OWNED DILLI DED DECLADATION		<u> </u>	
17. OWNER-BUILDER DECLARATION I hereby affirm under penalty of perjury that I am exempt from the Contractors' State License Law for the following re	eason (Section 7031.5	Business and Pro	fessions Code; Any
city or county which requires a permit to construct, alter, improve, demolish, or repair any structure, prior to its issuance, also re that he or she is licensed pursuant to the provisions of the Contractors License Law (Chapter 9 (commencing with Section 7000)	equires the applicant for a point of the sequence of the seque	or such permit to fi Business and Profe	le a signed statement ssions Code) or that he
or she is exempt therefrom and the basis for the alleged exemption. Any violation of Section 7031.5 by any applicant for a perm	nit subjects the applica	ant to a civil penalt	y of not more than five
hundred dollars (\$500).): (_) I, as the owner of the property, or my employees with wages as their sole compensation, will do the work, and the structure in t	is not intended or offe	red for sale (Sec. 7	7044. Business and
Professions Code: The Contractors License Law does not apply to an owner of property who builds or improves thereon, and	d who does such work	c himself or herself	for through his or her
own employees, provided that such improvements are not intended or offered for sale. If, however, the building or improvement will have the burden of proving that he opsite did not build or improve for the purpose of sale).	nem is sold within one	year from comple	non, me owner-bunder
OR			
I, as the owner of the property, am exclusively contracting with licensed contractors to construct the project (Sec. 7044, Bus does not apply to an owner of property who builds or improves thereon, and who contracts for such projects with a contractor	siness and Professions or(s) licensed pursuan	Code: The Contractors t to the Contractors	ctors License Law s License Law.)
18. WORKERS' COMPENSATION DECLARATION			
I hereby affirm, under penalty of perjury, one of the following declarations:			
() I have and will maintain a certificate of consent to self insure for workers' compensation, as provided for by Section 3700 of this permit is issued.	the Labor Code, for t	he performance of	the work for which
(_) I have and will maintain workers' compensation insurance, as required by Section 3700 of the Labor Code, for the performance	nce of the work for wl	nich this permit is i	ssued. My workers'
compensation insurance carrier and policy number are:		•	•
Carrier: Polic	ey Number:	···	
() I certify that in the performance of the work for which this permit is issued, I shall not employ any person in any manner so a	as to become subject (to the workers' con	npensation laws of
California, and agree that if I should become subject to the workers' compensation provisions of Section 3700 of the Labor Course and the course and the course of the Labor Course and the course of the Labor Course and the course of the course of the course of the Labor Course of the course of t			
WARNING: FAILURE TO SECURE WORKERS' COMPENSATION COVERAGE IS UNLAWFUL, AND SHALL SUBJECTIVIL FINES UP TO ONE HUNDRED THOUSAND DOLLARS (\$100,000), IN ADDITION TO THE COST OF COMPENS	SATION, DAMAGE	S AS PROVIDED	FOR IN SECTION
3706 OF THE LABOR CODE, INTEREST, AND ATTORNEY'S FEES.			
19. ASBESTOS REMOVAL DECLARATION / LEAD HAZARD WARNING		-	
I certify that notification of asbestos removal is either not applicable or has been submitted to the AQMD or EPA as per section 19827.5 of the (909) 396-2336 and the notification form at www.aqmd.gov . Lead safe construction practices are required when doing repairs that disturb pa	iint in pre-1978 buildii	igs due to the prese	ence of lead per section
6716 and 6717 of the Labor Code. Information is available at Health Services for LA County at (800) 524-5323 or the State of California at ((800) 597-5323 or <u>ww</u>	w.dhs.ca,gov/child	ilead.
20. FINAL DECLARATION			
I certify that I have read this application INCLUDING THE ABOVE DECLARATIONS and state that the above information INCLUDI comply with all city and county ordinances and state laws relating to building construction, and hereby authorize representatives of this city	to enter upon the above	ve-mentioned prope	erty for inspection
purposes. I realize that this permit is an application for inspection and that it does not approve or authorize the work specified herein, and it with any applicable law. Furthermore, neither the City of Los Angeles nor any board, department officer, or employee thereof, make any wa	does not auhorize or p	permit any violation	n or failure to comply
any work described herein, nor the condition of the property nor the soil upon which such work is performed. I further affirm under penalty	of perjury, that the pro	oposed work will n	ot destroy or
unreasonably interfere with any access or utility easement belonging to others and located on my property, but in the event such work does of substitute easement(s) satisfactory to the holder(s) of the easement will be provided (Sec. 91.0106.4.3.4 LAMC).	acouty of mileasonau	., miorioro with su	
By signing below, I certify that:			
(1) I accept all the declarations above namely the Owner-Builder Declaration, Workers' Compensation Declaration, Asbestos Removal D	Declaration / Lead Haz	ard Warning, and	Final
Declaration; and			
(2) This permit is being obtained with the consent of the legal owner of the property.		-	
Print Name: Sign: Sign: Date:		Owner	Authorized Agent



11016 - 20000 - 18627 Plan Check #: X11VN15270

Printed: 09/21/11 09:16 AM

Event Code:

Bldg-Alter/Repair 1 or 2 Family Dwelling

City of Los Angeles - Department of Building and Safety

APPLICATION FOR BUILDING PERMIT AND CERTIFICATE OF OCCUPANCY

Last Status: Ready to Issue

Status Date: 09/21/2011

L TRACT TR 11339

Express Permit

No Plan Check

BLOCK LOT(s)

25

PARCEL ID # (PIN #)

3. PARCEL INFORMATION Area Planning Commission - North Valley

LADBS Branch Office - VN

Council District - 6

Certified Neighborhood Council - North Hollywood Nort Lot Size - IRR Community Plan Area - Sun Valley - La Tuna Canyon

Census Tract - 1210.20 District Map - 186B165

Energy Zone - 9

Lot Type - Flag

Near Source Zone Distance - 3 Thomas Brothers Map Grid - 532-G3

zones(s): R1-1 /

1

\$:: \$

 $\prod_{i \in \mathcal{I}_{k}} \mathcal{I}_{k}$

 $\{\gamma_i\}$

P.J

 \int_{DG}^{DG}

1:10

1. 163

1.IV

99

4. DOCUMENTS

ORD - ORD-97449

5. CHECKLIST ITEMS

Std. Work Descr - Seismic Gas Shut Off Valve

6. PROPERTY OWNER, TENANT, APPLICANT INFORMATION

Owner(s):

Kimiaei Llc

9801 Rincon Ave

ARLETA CA 91331

Tenant:

Applicant: (Relationship: Owner-Bldr)

(01) Dwelling - Single Family

OK for Cashier: L'ori Amapti

- Owner-Builder

7. EXISTING USE

PROPOSED USE

8. DESCRIPTION OF WORK

Complete work done under previously expired permit 07010-20000-00217. 90% percent determined by inspection. "COMPLY WITH DEPARTMENT ORDER completed as effective date 04/14/2011. PERMIT WILL EXPIRE 30 DAYS FROM ISSUANCE DATE.

For inspection requests, call toll-free (888) LA4BUILD (524-2845).

(866) 4LACITY (452-2489). Outside LA County, call (213) 473-3231.

Outside LA County, call (213) 482-0000 or request inspections via

www.ladbs.org. To speak to a Call Center agent, call 311 or

9. # Bldgs on Site & Use:

10. APPLICATION PROCESSING INFORMATION

BLDG. PC By:

Total Bond(s) Due:

Signature:

DAS PC By: Coord. OK:

Date:

For Cashier's Use Only

W/O #: 11618627

11. PROJECT VALUATION & FEE INFORMATION Final Fee Period Permit Valuation: 33,300.00 PC Valuation: 27.00 FINAL TOTAL Bldg-Alter/Repair 747.32 Permit Issuing Fee Permit Fee Subtotal Bldg-Alter/Re 374.00 97.24 Electrical 48.62 HVAC 97.24 Plumbing Fire Hydrant Refuse-To-Pay E.Q. Instrumentation 3.33 12.95 O.S. Surcharge 38.85 Sys. Surcharge Planning Surcharge 24.06 Planning Surcharge Misc Fee 10.00 Planning Gen Plan Maint Surcharg 12.03 State Green Building Surcharge 2.00 Sewer Cap ID:

12. ATTACHMENTS

COUNTY MAP REF # M B 256-11/12

186B165 35

2. ASSESSOR PARCEL # 2307 - 013 - 010

13. STRUCTURE INVENTORY (Note: Numeric measurement data in the format "number / number"	implies "change in numeric value / total resulting	numeric value")	11016 -	20000 - 18627
14. APPLICATION COMMENTS:		-		filled to capacity, it is
** Approved Seismic Gas Shut-Off Valve may be required. **		possible that additional electronically and correstrictions. Neverth	ould not be printed	due to space
		that required by sect Code of the State of	tion 19825 of the F	•
15 DILL DING DELOCATED EDOM.			· · · · · · · · · · · · · · · · · · ·	
15. BUILDING RELOCATED FROM: 16. CONTRACTOR, ARCHITECT & ENGINEER NAME ADDRESS		CLASS	LICENSE #	PHONE #
(O) Owner-Builder			0	
PERMIT EXPIRATION/REFUNDS: This permit expires two years after the date	of the permit issuance. This permit will also	expire if no construct	tion work is perfor	med for a continuous
period of 180 days (Sec. 98.0602 LAMC). Claims for refund of fees paid must be fit LAMC). The permittee may be entitled to reimbursement of permit fees if the Depart	ed within one year from the date of expiration	n for permits granted	by LADBS (Sec. 2	22.12 & 22.13
17 OWN	ED DUU DED DECLADATION			
I hereby affirm under penalty of perjury that I am exempt from the Contracto	ER-BUILDER DECLARATION rs' State License Law for the following rea in any atmosphere, prior to its issuance, also rea	son (Section 7031.5.	Business and Prof	e a signed statement
city or county which requires a permit to construct, alter, improve, demolish, or repart that he or she is licensed pursuant to the provisions of the Contractors License Law or she is exempt therefrom and the basis for the alleged exemption. Any violation of hundred dollars (\$500).):	(Chapter 9 (commencing with Section 7000)	of Division 3 of the E	Business and Profes	ssions Code) or that he
I, as the owner of the property, or my employees with wages as their sole competer of the Professions Code: The Contractors License Law does not apply to an owner of power own employees, provided that such improvements are not intended or offered for	roperty who builds or improves thereon, and	who does such work	himself or herself	or through his or her
will have the burden of proving that he or she did not build or imrove for the pur	pose of sale).			
() I, as the owner of the property, an exclusively contracting with licensed contraction does not apply to an owner of property who builds or improves thereon, and who	ors to construct the project (Sec. 7044, Busing contracts for such projects with a contractor	ess and Professions ((s) licensed pursuant	Code: The Contractors	tors License Law License Law.)
$\sqrt{\cdot}$	COMPENSATION DECLARATION			
I hereby affirm, under penalty of perjury, one of the following declarations: () I have and will maintain a certificate of consent to self insure for workers' competitive this permit is issued.	ensation, as provided for by Section 3700 of the	he Labor Code, for th	ne performance of	the work for which
I have and will maintain workers' compensation insurance, as required by Section compensation insurance carrier and policy number are:	n 3700 of the Labor Code, for the performance	e of the work for wh	ich this permit is is	ssued. My workers'
Carrier:	Policy	Number:		
(_) I certify that in the performance of the work for which this permit is issued, I shat California, and agree that if I should become subject to the workers' compensation	all not employ any person in any manner so as on provisions of Section 3700 of the Labor Co	to become subject to ode, I shall forthwith	o the workers' com comply with those	pensation laws of provisions.
WARNING: FAILURE TO SECURE WORKERS' COMPENSATION COVERAGE CIVIL FINES UP TO ONE HUNDRED THOUSAND DOLLARS (\$100,000), IN 3706 OF THE LABOR CODE, INTEREST, AND ATTORNEY'S FEES.	GE IS UNLAWFUL, AND SHALL SUBJECT ADDITION TO THE COST OF COMPENS.	T AN EMPLOYER T ATION, DAMAGES	TO CRIMINAL PE S AS PROVIDED	ENALTIES AND FOR IN SECTION
	LARATION / LEAD HAZARD WARNING	11 141 1 C C C	Sada Information i	a available of
I certify that notification of asbestos removal is either not applicable or has been submitted to the (909) 396-2336 and the notification form at www.aqmd.gov . Lead safe construction practices are 6716 and 6717 of the Labor Code. Information is available at Health Services for LA County at (required when doing repairs that disturb pain	it in pre-1978 buildin	igs due to the prese	ence of lead per section
20. FINAL I certify that I have read this application INCLUDING THE ABOVE DECLARATIONS and	L DECLARATION state that the above information INCL LIDIN	IC THE AROVE D	ECLARATIONS	is correct. Lagree to
comply with all city and county ordinances and state laws relating to building construction, and purposes. I realize that this permit is an application for inspection and that it does not approve of with any applicable law. Furthermore, neither the City of Los Angeles nor any board, department any work described herein, nor the condition of the property nor the soil upon which such work unreasonably interfere with any access or utility easement belonging to others and located on my substitute easement(s) satisfactory to the holder(s) of the easement will be provided (Sec. 91.016).	hereby authorize representatives of this city to r authorize the work specified herein, and it do t officer, or employee thereof, make any want is performed. I further affirm under penalty of property, but in the event such work does do	enter upon the above oes not auhorize or pranty, nor shall be rest perjury, that the pro	e-mentioned proper ermit any violation sponsible for the peoposed work will no	erty for inspection or failure to comply erformance or results of ot destroy or
By signing below, I certify that:				
(1) I accept all the declarations above namely the Owner-Builder Declaration, Workers' Com Declaration; and	pensation Declaration, Asbestos Removal De	eclaration / Lead Haza	ard Warning, and I	Final
(2) This permit is being obtained with the consent of the legal owner of the property.				
Print Name: Sign:	Date:		Owner	Authorized Agent



07010 - 20003 - 01415

Plan Check #: X09VN01549

Printed: 02/03/09 01:45 PM

Event Code:

Bldg-Alter/Repair 1 or 2 Family Dwelling

City of Los Angeles - Department of Building and Safety

Express Permit No Plan Check

APPLICATION FOR BUILDING PERMIT AND CERTIFICATE OF OCCUPANCY

Ready to Issue Last Status:

02/03/2009 Status Date:

1. TRACT TR 11339 **BLOCK**

LOT(s) 25

COUNTY MAP REF # <u>ARB</u>

M B 256-11/12

PARCEL ID # (PIN #) 186B165 35

2. ASSESSOR PARCEL, # 2307 - 013 - 010

3. PARCEL INFORMATION

Area Planning Commission - North Valley

Community Plan Area - Sun Valley - La Tuna Canyon

LADBS Branch Office - VN Council District - 6

Census Tract - 1210.20 District Map - 186B165

Energy Zone - 9 Certified Neighborhood Council - North Hollywood Nort Lot Size - IRR

Lot Type - Flag

Near Source Zone Distance - 3 Thomas Brothers Map Grid - 532-G3

ZONE(S): R] - [/

4. DOCUMENTS

ORD - ORD-97449

5. CHECKLIST ITEMS

6. PROPERTY OWNER, TENANT, APPLICANT INFORMATION

Owner(s) Kimiaei Llc

9801 Rincon Ave

ARLETA CA 91331

Tenant

Applicant (Relationship Owner-Bldr)

(23) Accessory Living Quarters

Nedhat Nayel - Owner-Builder

(310) 951-1600

\$2,00

\$14.00

\$704.38

\$704.38

7.EXISTING USE

PROPOSED USE

8. DESCRIPTION OF WORK

SUPPLEMENTAL PERMIT TO COMPLETE WORK DONE UNDER PERMIT NUMBER 07010 20000 01415 (90% COMPLETE).

9. # Bldgs on Site & Use: 2 OF 2: ACCESS. LIVING QUARTERS (\$333,000)

10. APPLICATION PROCESSING INFORMATION

BLDG. PC By:

DAS PC By:

OK for Cashier: Kenneth Kinter

Coord. OK:

Signature:

Date: 2 2 0 9

11. PROJECT VALUATION & FEE INFORMATION Final Fee Period Permit Valuation: \$33,000 PC Valuation:

FINAL TOTAL Bldg-Alter/Repair 704.38 Permit Fee-Single Inspection Flag Permit Fee Subtotal Bldg-Alter/Repa 368.00 95.68 Electrical 47.84 HVAC 95.68 Plumbing Fire Hydrant Refuse-To-Pay E.Q. Instrumentation 3.30

12.49 O.S. Surcharge 37.47 Sys. Surcharge 22.92 Planning Surcharge 5.00 Planning Surcharge Misc Fee

Green Building Fee Permit Issuing Fee

Total Bond(s) Due:

2.00

14.00

12. ATTACHMENTS

Sewer Cap ID:

For inspection requests, call toll-free (888) LA4BUILD (524-2845). Outside LA County, call (213) 482-0000 or request Inspections via

www.ladbs.org. To speak to a Call Center agent call 31 1 or - 6 - 6 (866) 4LACITY (452-2489) Dutside LA County, call (213) 473-32313715

For Cashier's Use Only W/0 #: 71001415

BUILDING PERMIT-RES \$338.00 ELECTRICAL PERMIT RES

\$75,48 HIG/REF PMI RES 547.84 PLUMBING PERMIT RES 995.68 El RESIDENTIAL \$3,30 ONE STOP SURCH 912.49 SYSTEMS DEVT FEE \$37,47 CITY PLANNING SURCH \$22.92 MISCELLANEOUS \$5,00

P070102000301415FN

GREEN BUILDING FEE

BUILDING PLAN CHECK

Total Due: Carry Over TO Tran# 234225#

POPUNEISIE

STRUCTURE INVENTORY (Note: Numeric measurement data in the format "number / number" implies "change in numeric value / total resulting number / number / number / implies "change in numeric value / total resulting number / number / number / number / implies "change in numeric value / total resulting number / number / number / number / number / number / implies "change in numeric value / total resulting number / num	umeric value") 070	010 - 20003 - 0141
Approved Scisinic Gas Shut-Off Varve may be required.	In the event that any box (i.e. 1 is possible that additional informal electronically and could not be restrictions. Nevertheless, the interest exceeds that required by Section Safety Code of the State of Cal	mation has been captured printed due to space nformation printed on 19825 of the Health and
5. Building Relocated From:		
6. CONTRACTOR, ARCHITECT, & ENGINEER NAME ADDRESS O), Owner-Builder, , , ,	CLASS LICENSE# 0	PHONE # 3109511600
PERMIT EXPIRATION/REFUNDS: This permit expires two years after the date of the permit issuance. This permit will also expire period of 180 days (Sec. 98.0602 LAMC). Claims for refund of fees paid must be filed within one year from the date of expiration LAMC). The permittee may be entitled to reimbursement of permit fees if the Department fails to conduct an inspection within 60	for permits granted by LADBS (Sec. 22.12 & 22.13
17. OWNER-BUILDER DECLARATION I hereby affirm under penalty of perjury that I am exempt from the Contractors' State License Law for the following reason (Section Any city or county which requires a permit to construct, alter, improve, demolish, or repair any structure, prior to its issuance, also signed statement that he or she is licensed pursuant to the provisions of the Contractors License Law (Chapter 9 (commencing with Professions Code) or that he or she is exempt therefrom and the basis for the alleged exemption. Any violation of Section 7031.5 Is a civil penalty of not more than five hundred dollars (\$500).): (A1, as the owner of the property, or my employees with wages as their sole compensation, will do the work, and the structure is (Sec. 7044, Business & Professions Code: The Contractors License Law does not apply to an owner of property who builds of himself or herself or through his or her own employees, provided that such improvements are not intended or offered for sale sold within one year from completion, the owner-builder will have the burden of proving that he or she did not build or improvention.	requires the applicant for such perhaps the Section 7000) of Division 3 of the by any applicant for a permit subject or improves thereon, and who does the limits of the building or improve the build	ermit to file a he Business and ects the applicant to s such work
I, as the owner of the property, am exclusively contracting with licensed contractors to construct the project (Sec. 7044, Busin Law does not apply to an owner of property who builds or improves thereon, and who contracts for such projects with a contractor License Law.)		
I hereby affirm, under penalty of perjury, one of the following declarations: () I have and will maintain a certificate of consent to self insure for workers' compensation, as provided for by Section 3700 of the which this permit is issued. () I have and will maintain workers' compensation insurance, as required by Section 3700 of the Labor Code, for the performance workers' compensation insurance carrier and policy number are:		
Carrier:Policy Number:	-	
Certify that in the performance of the work for which this permit is issued, I shall not employ any person in any manner so as laws of California, and agree that if I should become subject to the workers' compensation provisions of Section 3700 of the I provisions. WARNING: FAILURE TO SECURE WORKERS' COMPENSATION COVERAGE IS UNLAWFUL, AND SHALL SUBJECT A AND CIVIL FINES UP TO ONE HUNDRED THOUSAND DOLLARS (\$100,000), IN ADDITION TO THE COST OF COMPENSATION SECTION 3706 OF THE LABOR CODE, INTEREST, AND ATTORNEY'S FEES.	Labor Code, I shall forthwith com AN EMPLOYER TO CRIMINAL	ply with those PENALTIES
19. ASBESTOS REMOVAL DECLARATION / LEAD HAZARD WARNING I certify that notification of asbestos removal is either not applicable or has been submitted to the AQMD or EPA as per section 19827.5 of the (909) 396-2336 and the notification form at www.aqmd.gov . Lead safe construction practices are required when doing repairs that disturb pair section 6716 and 6717 of the Labor Code. Information is avaiable at Health Services for LA County at (800) 524-5323 or the State of Californation.	ne Health and Safety Code. Informint in pre-1978 buildings due to the	e presence of lead per
20. FINAL DECLARATION		
I certify that I have read this application INCLUDING THE ABOVE DECLARATIONS and state that the above information INCLUDING TI comply with all city and county ordinances and state laws relating to building construction, and hereby authorize representatives of this city to purposes. I realize that this permit is an application for inspection and that it does not approve or authorize the work specified herein, and it decomply with any applicable law. Furthermore, neither the City of Los Angeles nor any board, department officer, or employee thereof, make a performance or results of any work described herein, nor the condition of the property nor the soil upon which such work is performed. I furth	enter upon the above-mentioned loes not authorize or permit any vi any warranty, nor shall be respons	property for inspection iolation or failure to sible for the

(2) This permit is being obtained with the consent of the legal owner of the property.

Print Name: MAGINIAU (14) (14) (15)

By signing below, I certify that:

Declaration; and

__ Sign:

with such easement, a substitute easement(s) satisfactory to the holder(s) of the easement will be provided (Sec. 91.0106.4.3.4 LAMC).

work will not destroy or unreasonably interfere with any access or utility easement belonging to others and located on my property, but in the event such work does destroy or unreasonably interfere

(1) I accept all the declarations above namely the Owner-Builder Declaration, Workers' Compensation Declaration, Asbestos Removal Declaration / Lead Hazard Warning and Final

Date: 1 3 - 0 9 | Owner

Authorized Agent



07010 - 20002 - 00217

Plan Check #: X09VN01543

Printed: 02/03/09 01:46 PM

Event Code:

Bldg-Alter/Repair

I or 2 Family Dwelling

Express Permit No Plan Check

City of Los Angeles - Department of Building and Safety

APPLICATION FOR BUILDING PERMIT AND CERTIFICATE OF OCCUPANCY

Ready to Issue Last Status:

02/03/2009 Status Date:

1. TRACT TR 11339 BLQCK

LOT(s) 25

COUNTY MAP REF #

M B 256-11/12

PARCEL ID # (PIN #) 186B165 35

Near Source Zone Distance - 3

Thomas Brothers Map Grid - 532-G3

2. ASSESSOR PARCEL# 2307 - 013 - 010

3. PARCEL INFORMATION

Area Planning Commission - North Valley

LADBS Branch Office - VN District Map - 186B165

Council District - 6

Energy Zone - 9 Certified Neighborhood Council - North Hollywood Nort Lot Size - IRR

Community Plan Area - Sun Valley - La Tuna Canyon

Lot Type - Flag

Census Tract - 1210.20

ZONE(S): R 1-1 /

4. DOCUMENTS

ORD - ORD-97449

5. CHECKLIST ITEMS

6. PROPERTY OWNER, TENANT, APPLICANT INFORMATION

Owner(s):

Kimiaei Llc

9801 Rincon Ave

ARLETA CA 91331

Tenant

Applicant: (Relationship: Owner-Bldr)

- Owner-Builder

PROPOSED USE 7.EXISTING USE

(01) Dwelling - Single Family (23) Accessory Living Quarters 8. DESCRIPTION OF WORK

COMPLETE WORK DONE UNDER PERMIT NO. 07010-20000-00217@ 90%

COMPLETE.

LA Department of Building and Safety VN 09 05 234225 02/03/09 03:49PM

9. # Bldgs on Site & Use: 1 OF 2: SFD (\$333,000)

10. APPLICATION PROCESSING INFORMATION

BLDG. PC By:

OK for Cashier:

Janey Yamamoto

DAS PC By:

Coord. OK:

|Signature: \

Date:

11. PROJECT VALUATION & FEE INFORMATION Final Fee Period

Permit Valuation: \$33,000

PC Valuation:

FINAL TOTAL Bldg-Alter/Repair 704.38 Permit Fee-Single Inspection Flag Permit Fee Subtotal Bldg-Alter/Repa 368.00

95.68 Electrical 47.84 HVAC

95.68 Plumbing Fire Hydrant Refuse-To-Pay

E.Q. Instrumentation 3.30 12.49 O.S. Surcharge

37.47 Sys. Surcharge Planning Surcharge 22.92

5.00 Planning Surcharge Misc Fee Green Building Fee 2.00 Permit Issuing Fee 14.00

Sewer Cap ID:

Total Bond(s) Due:

12. ATTACHMENTS

For inspection requests, call toll-free (888) LA4BUILD (524-2845).

Outside LA County, call-(213) 482-0000 or request Inspections via

www.ladbs.org. Fo speak to a Call Center agent, call 311 or

(866) 4LACITY (452-2489). Outside LA County, call (213) 473-3231.

W/0#: 710002175 33 For Cashier's Use Only ENTIAL ONE STOP SURCE

577 17 SYSTEMS DEVT FEE CITY PLANNING SURCH \$22.92 \$5,00 MISCELLANEOUS \$2.00 GREEN BUILDING FEE BUILDING PLAN CHECK **314,00**

P070102000200217FN

Subtotal:

\$704.38

\$95.68

\$47.84

\$12,49

Carry Over FROM Trans 234224

\$704.38

Lot. Jue:

\$1.708.76

Checka

\$1,408.76

PIELENVELET



13. STRUCTURE INVENTORY (Note: Numeric measurement data in the format "number / number" implies "change in numeric value / total resulting or	umeric value") 07010 - 20002 - 0021
	07010 - 20002 - 0021
14. APPLICATION COMMENTS	
	In the event that any box (i.e. 1-16) is filled to capacity, it is possible that additional information has been captured electronically and could not be printed due to space restrictions. Nevertheless, the information printed exceeds that required by Section 19825 of the Health and Safety Code of the State of California.
15. Building Relocated From:	
16. CONTRACTOR, ARCHITECT, & ENGINEER NAME ADDRESS	CLASS LICENSE# PHONE #
(E) Kamkar, Albert 12340 Santa Monica Blvd 236, Santa Monica, CA 90025 (O), Owner-Builder ,	C38311 0
PERMIT EXPIRATION/REFUNDS: This permit expires two years after the date of the permit issuance. This permit will also expire period of 180 days (Sec. 98.0602 LAMC). Claims for refund of fees paid must be filed within one year from the date of expiration LAMC). The permittee may be entitled to reimbursement of permit fees if the Department fails to conduct an inspection within 60	for permits granted by LADBS (Sec. 22.12 & 22.13
17. OWNER-BUILDER DECLARATION I hereby affirm under penalty of perjury that I am exempt from the Contractors' State License Law for the following reason (Section	n 7031.5 Rusiness and Professions Code:
Any city or county which requires a permit to construct, alter, improve, demolish, or repair any structure, prior to its issuance, also signed statement that he or she is licensed pursuant to the provisions of the Contractors License Law (Chapter 9 (commencing with Professions Code) or that he or she is exempt therefrom and the basis for the alleged exemption. Any violation of Section 7031.5 I a civil penalty of not more than five hundred dollars (\$500).):	requires the applicant for such permit to file a h Section 7000) of Division 3 of the Business and
I, as the owner of the property, or my employees with wages as their sole compensation, will do the work, and the structure is (Sec. 7044 , Business & Professions Code: The Contractors License Law does not apply to an owner of property who builds of himself or herself or through his or her own employees, provided that such improvements are not intended or offered for sale sold within one year from completion, the owner-builder will have the burden of proving that he or she did not build or improvements. OR	or improves thereon, and who does such work If, however, the building or improvement is
(_) I, as the owner of the property, am exclusively contracting with licensed contractors to construct the project (Sec. 7044, Busin Law does not apply to an owner of property who builds or improves thereon, and who contracts for such projects with a contractor License Law.)	ness & Professions Code: The Contractors License ractor(s) licensed pursuant to the Contractors
18. WORKERS' COMPENSATION DECLARATION I hereby affirm, under penalty of perjury, one of the following declarations:	
() I have and will maintain a certificate of consent to self insure for workers' compensation, as provided for by Section 3700 of the which this permit is issued.	he Labor Code, for the performance of the work for
() I have and will maintain workers' compensation insurance, as required by Section 3700 of the Labor Code, for the performance workers' compensation insurance carrier and policy number are:	e of the work for which this permit is issued. My
Carrier:Policy Number:	
(1) I certify that in the performance of the work for which this permit is issued, I shall not employ any person in any manner so as laws of California, and agree that if I should become subject to the workers' compensation provisions of Section 3700 of the I provisions.	to become subject to the workers' compensation abor Code, I shall forthwith comply with those
WARNING: FAILURE TO SECURE WORKERS' COMPENSATION COVERAGE IS UNLAWFUL, AND SHALL SUBJECT A AND CIVIL FINES UP TO ONE HUNDRED THOUSAND DOLLARS (\$100,000), IN ADDITION TO THE COST OF COMPEIN SECTION 3706 OF THE LABOR CODE, INTEREST, AND ATTORNEY'S FEES.	N EMPLOYER TO CRIMINAL PENALTIES NSATION, DAMAGES AS PROVIDED FOR
19. ASBESTOS REMOVAL DECLARATION / LEAD HAZARD WARNIN I certify that notification of asbestos removal is either not applicable or has been submitted to the AQMD or EPA as per section 19827.5 of th (909) 396-2336 and the notification form at www.aqmd.gov . Lead safe construction practices are required when doing repairs that disturb pair section 6716 and 6717 of the Labor Code. Information is available at Health Services for LA County at (800) 524-5323 or the State of California (800) 524-5323.	e Health and Safety Code. Information is available at nt in pre-1978 buildings due to the presence of lead per
20. FINAL DECLARATION	
I certify that I have read this application INCLUDING THE ABOVE DECLARATIONS and state that the above information INCLUDING TI comply with all city and county ordinances and state laws relating to building construction, and hereby authorize representatives of this city to purposes. I realize that this permit is an application for inspection and that it does not approve or authorize the work specified herein, and it does comply with any applicable law. Furthermore, neither the City of Los Angeles nor any board, department officer, or employee thereof, make a performance or results of any work described herein, nor the condition of the property nor the soil upon which such work is performed. I further work will not destroy or unreasonably interfere with any access or utility easement belonging to others and located on my property, but in the with such easement, a substitute easement(s) satisfactory to the holder(s) of the easement will be provided (Sec. 91.0106.4.3.4 LAMC).	enter upon the above-mentioned property for inspection oes not authorize or permit any violation or failure to any warranty, nor shall be responsible for the er affirm under penalty of perjury, that the proposed
By signing below, I certify that: (1) I accept all the declarations above namely the Owner-Builder Declaration, Workers' Compensation Declaration, Asbestos Removal I Declaration; and	Declaration / Lead Hazard Warning and Final
(2) This permit is being obtained with the consent of the legal owner of the property. Print Name: MEDITIAN Sign:	3-04 Owner Authorized Agent

07010 - 20001 - 01415

Last Status:

Printed: 04/26/07 09:48 AM

Event Code:

Bldg-Alter/Repair 1 or 2 Family Dwelling Regular Plan Check Plan Check

City of Los Angeles - Department of Building and Safety APPLICATION FOR BUILDING PERMIT

AND CERTIFICATE OF OCCUPANCY

Ready to Issue Status Date: 04/26/2007

1. TRACT TR 11339 **BLOCK** LOT(s) 25

COUNTY MAP REF # M B 256-11/12

PARCEL ID # (PIN #) 186B165 35

2. ASSESSOR PARCEL# 2307 - 013 - 010

3. PARCEL INFORMATION

Area Planning Commission - North Valley

LADBS Branch Office - VN Council District - 6

Census Tract - 1210.20 District Map - 186B165

Energy Zone - 9 Certified Neighborhood Council - North Hollywood Nort Lot Size - IRR Community Plan Area - Sun Valley - La Tuna Canyon* Lot Type - Flag

Near Source Zone Distance - 3 Thomas Brothers Map Grid - 532-G3

ZONE(S): R1-1/

THE PER

(1)

h made

LH

⟨¢⟩

(41

4

4. DOCUMENTS ORD - ORD-97449

5, CHECKLIST ITEMS

Special Inspect - Anchor Bolts

- Special Inspect - Structural Observation Fabricator Reqd - Shop Welds

Fabricator Reqd - Structural Steel

Combine Elec - Wrk. per 91.107.2.1.1.1 Combine HVAC - Wrk. per 91.107.2.1.1.1 Combine Plumbg - Wrk. per 91.107.2.1.1.1

PROPERTY OWNER, TENANT, APPLICANT INFORMATION

Owner(s):

Kimiaei Llc

9801 Rincon Ave

ARLETA CA 91331

Tenant:

Applicant: (Relationship: Agent for Owner)

Dennis Salazar -

18700 Sherman Wy

RESEDA 91325

(818) 609-8480

7.EXISTING USE

PROPOSED USE

14.00

(23) Accessory Living Quarters

8. DESCRIPTION OF WORK

SUPPLEMENTAL PERMIT FOR ORIGINAL PERMIT #: 07010-20000-01415 (CHANGE FROM RAISED FLOOR TO SLAB-ON-GRADE FOUNDATION) - ACCESSORY LIVING QUARTERS

9, # Bldgs on Site & Use: 2 OF 2: ACCESS. LIVING QUARTERS (\$333,000)

10, APPLICATION PROCESSING INFORMATION

BLDG. PC By: Jennifer Lee OK for Cashier: Jennifer Lee DAS PC By: Coord. OK:

Signature:

Date:

11. PROJECT VALUATION & FEE INFORMATION Final Fee Period PC Valuation: \$301 Permit Valuation: \$301

184.52 FINAL TOTAL Bldg-New 143.00 Permit Fee Subtotal Bldg-New **Energy Surcharge** 0.00 Fire Hydrant Refuse-To-Pay 0.50 E.Q. Instrumentation 3.15 O.S. Surcharge 9.45 Sys. Surcharge 9.42 Planning Surcharge Planning Surcharge Misc Fee 5.00

Sewer Cap ID:

Permit Issuing Fee

Total Bond(s) Due:

12, ATTACHMENTS

Plot Plan

For information and/or inspection requests originating within LA County,

Call toll-free (888) LA4BUILD (524-2845)

Outside LA County, call (213) 482-0000 or visit www.ladbs.org

For Cashier's Use Only 160217 04/26/70#:0571001415

BUILDING PERMIT-RES	\$143.00
EI RESIDENTIAL	OC O
BUILDING PLAN CHECK	\$14.00
ONE STOP SURCH	93.35
SYSTEMS DEVT FEE	\$9.45
CITY PLANNING SURCH	\$9.42
MISCELLANEOUS	\$5.00

5184.52 Total Due: 5184 02 Carry Over TO Tran# 160218:

> 112594



13. STRUCTURE INVENTORY (Note: Numeric measuremen	t data in the format "number / number" implies	"change in numeric value / total resulting	numeric value")	07010 - 20001 - 01415
(P) Floor Area (ZC): +4044 Sqft / 4044 Sqft (P) Height (ZC): +30.5 Feet / 30.5 Feet (P) Length: +76.08 Feet / 76.08 Feet (P) Stories: +2 Stories / 2 Stories (P) Width: +35.33 Feet / 35.33 Feet (P) Wood (Plywood, OSB, etc.)Shearwall (P) R3 Occ. Group: +4044 Sqft / 4044 Sqft (P) U1 Occ. Group: +400 Sqft / 400 Sqft (P) Parking Req'd for Bldg (Auto+Bicycle): +2 St (P) Provided Standard for Bldg: +2 Stalls / 2 Stall		Footing Frame/Sheathing		
14. APPLICATION COMMENTS			is possible that addition electronically and could restrictions. Nevertheles	ex (i.e. 1-16) is filled to capacity, it had information has been captured in not be printed due to space ss, the information printed by Section 19825 of the Health and e of California.
15. Building Relocated From:				
16. CONTRACTOR, ARCHITECT, & ENGINEER NAME (E) Kamkar, Albert (O), Owner-Builder	ADDRESS 12340 Santa Monica Blvd 236, ,	Santa Monica, CA 90025	CLASS LICENSE# C38311 0	PHONE #
PERMIT EXPIRATION/REFUNDS: This per period of 180 days (Sec. 98.0602 LAMC). C LAMC). The permittee may be entitled to re-	claims for refund of fees paid must be filed wi	ithin one year from the date of expiration	on for permits granted by LA	ADBS (Sec. 22.12 & 22.13
himself or herself or through his or her sold within one year from completion, to the OR () I, as the owner of the property, am exclusion.	I am exempt from the Contractors' State Lice of construct, alter, improve, demolish, or repairsuant to the provisions of the Contractors Liet therefrom and the basis for the alleged exent dollars (\$500).):	ir any structure, prior to its issuance, also icense Law (Chapter 9 (commencing want prior). Any violation of Section 7031 ion, will do the work, and the structure oply to an owner of property who builds ments are not intended or offered for salving that he or she did not build or import to construct the project (Sec. 7044, Buston construct the project (Sec. 7044) construct the pro	is not intended or offered for improves thereon, and wale. If, however, the building rove for the purpose of sale)	such permit to file a n 3 of the Business and nit subjects the applicant to or sale who does such work g or improvement is The Contractors License
I hereby affirm, under penalty of perjury, one	e of the following declarations:	1PENSATION DECLARATION		
which this permit is issued.	ensation insurance, as required by Section 370			
Carrier:	and policy number are.	Policy Number:	-	
I certify that in the performance of the w	THOUSAND DOLLARS (\$100,000), IN A	t employ any person in any manner so a sation provisions of Section 3700 of the NLAWFUL, AND SHALL SUBJECT	as to become subject to the set Labor Code, I shall forthwill AN EMPLOYER TO CRIN	ith comply with those MINAL PENALTIES
I certify that notification of asbestos removal is either notification form at www.aqmd section 6716 and 6717 of the Labor Code. Information	ot applicable or has been submitted to the AQ <u>.gov</u> . Lead safe construction practices are req	uired when doing repairs that disturb p	the Health and Safety Code.	ue to the presence of lead per
		DECLARATION		
I certify that I have read this application INCLUDING To comply with all city and county ordinances and state law purposes. I realize that this permit is an application for comply with any applicable law. Furthermore, neither the performance or results of any work described herein, no work will not destroy or unreasonably interfere with any with such easement, a substitute easement(s) satisfactory	vs relating to building construction, and herebinspection and that it does not approve or author City of Los Angeles nor any board, departs the condition of the property nor the soil upon access or utility easement belonging to other	y authorize representatives of this city horize the work specified herein, and it ment officer, or employee thereof, make on which such work is performed. I furth and located on my property, but in the	to enter upon the above-mendoes not authorize or permine any warranty, nor shall be ther affirm under penalty of	t any violation or failure to responsible for the periury, that the proposed
By signing below, I certify that: (1) I accept all the declarations above namely the Declaration; and (2) This permit is being obtained with the consent		nsation Declaration, Asbestos Remova	Declaration / Lead Hazard	Warning and Final wher Authorized Agent

12136 W Keswick St

Permit Application #: 07010 - 20001 - 01415

Bldg-New 1 or 2 Family Dwelling

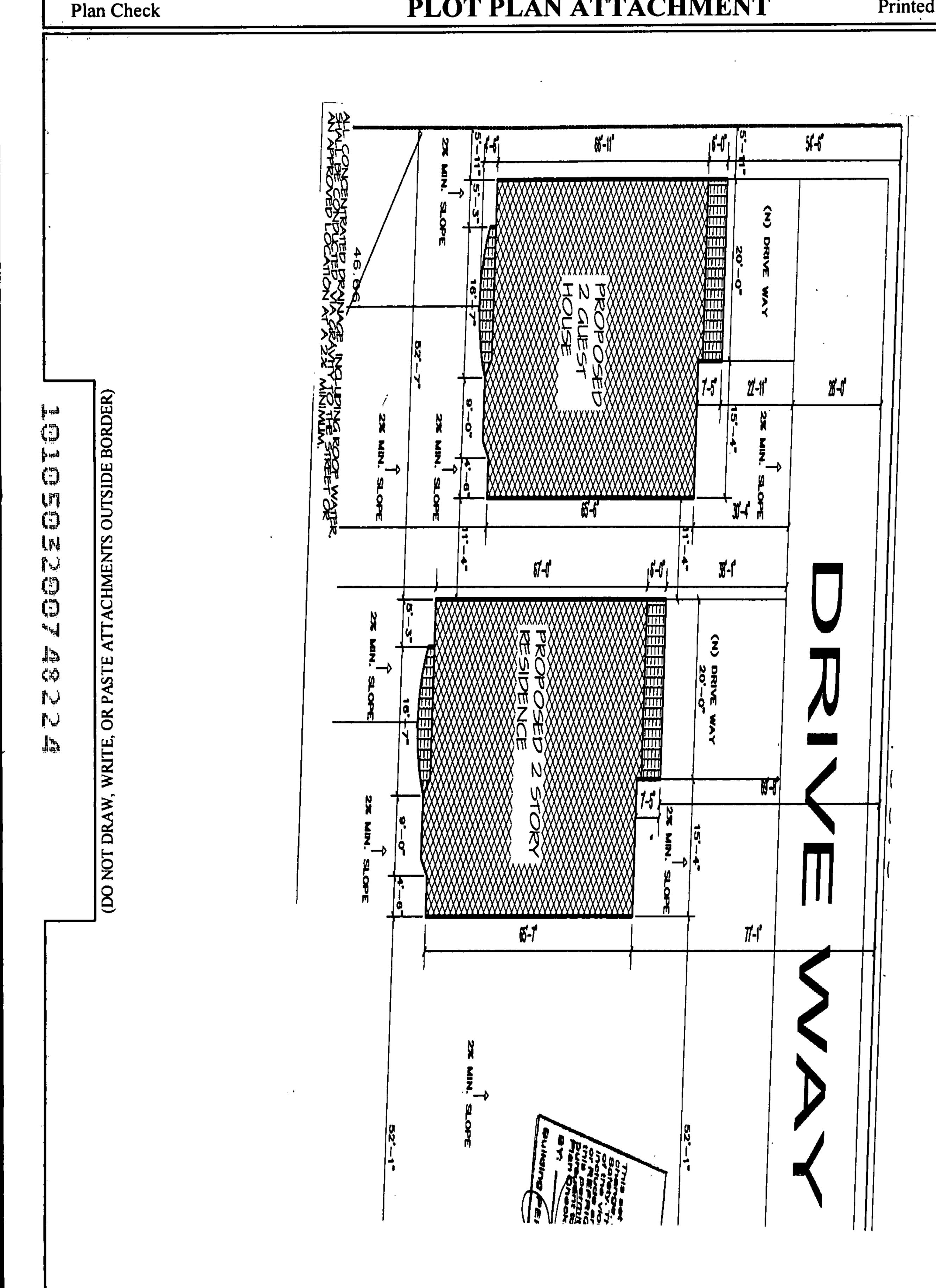
City of Los Angeles - Department of Building and Safety

Plan Check #: B07VN00697 Initiating Office: VAN NUYS

Printed on: 04/26/07

09:32:28

PLOT PLAN ATTACHMENT





07010 - 20001 - 00217

Plan Check #: B07VN00697

Printed: 04/26/07 09:47 AM

Event Code:

Bldg-Alter/Repair 1 or 2 Family Dwelling Regular Plan Check

City of Los Angeles - Department of Building and Safety

APPLICATION FOR BUILDING PERMIT AND CERTIFICATE OF OCCUPANCY

Last Status:

Ready to Issue

Status Date:

04/26/2007

<u>1. TRACT</u> TR 11339

Plan Check

BLOCK LOT(s) 25

COUNTY MAP REF #

M B 256-11/12

PARCEL ID # (PIN #) 186B165 35

2. ASSESSOR PARCEL # 2307 - 013 - 010

3. PARCEL INFORMATION

Area Planning Commission - North Valley

Census Tract - 1210.20 District Map - 186B165 Near Source Zone Distance - 3 Thomas Brothers Map Grid - 532-G3

Council District - 6

LADBS Branch Office - VN

Energy Zone - 9

Certified Neighborhood Council - North Hollywood Nort Lot Size - IRR Community Plan Area - Sun Valley - La Tuna Canyon Lot Type - Flag

ZONE(S): R1-1/

i rand

F1 172-3

M

()

C)

*

4. DOCUMENTS

ORD - ORD-97449

5. CHECKLIST ITEMS

Special Inspect - Anchor Bolts

Fabricator Reqd - Structural Steel

Combine Elec - Wrk. per 91.107.2.1.1.1

Combine HVAC - Wrk. per 91.107.2.1.1.1

Combine Plumbg - Wrk. per 91.107.2.1.1.1

Special Inspect - Structural Observation Fabricator Reqd - Shop Welds

6. PROPERTY OWNER, TENANT, APPLICANT INFORMATION

Owner(s):

Kimiaei Llc

9801 Rincon Ave

ARLETA CA 91331

Tenant:

Applicant: (Relationship: Agent for Owner)

(01) Dwelling - Single Family

Dennis Salazar -

18700 Sherman Wy

RESEDA 91325

(818) 609-8480

7.EXISTING USE

PROPOSED USE

8. DESCRIPTION OF WORK

SUPPLEMENTAL PERMIT FOR ORIGINAL PERMIT #: 07010-20000-00217 (CHANGE FROM RAISED FLOOR TO SLAB-ON-GRADE FOUNDATION) - SFD

9. # Bldgs on Site & Use: 1 OF 2: SFD (\$333,000)

10, APPLICATION PROCESSING INFORMATION

BLDG. PC By: Jennifer Lee OK for Cashier: Jennifer Lee

Coord. OK:

Signature:

Date:

11. PROJECT VALUA	CTION &	<u>FEE INFORMATI</u>	<u>ØN</u> Final	Fee Period
Permit Valuati	<u>on:</u> \$	3 01		PC Va
	1			

FINAL TOTAL Bldg-New 184.52 Permit Fee Subtotal Bldg-New 143.00 **Energy Surcharge** Fire Hydrant Refuse-To-Pay 0.00 E.Q. Instrumentation 0.50 O.S. Surcharge 3.15 Sys. Surcharge 9.45

Planning Surcharge 9.42 Planning Surcharge Misc Fee 5.00 Permit Issuing Fee 14.00

Sewer Cap ID:

12. ATTACHMENTS Plot Plan

'aluation: \$301

DAS PC By:

Total Bond(s) Due:

For information and/or inspection requests originating within LA County, Call toll-free (888) LA4BUILD (524-2845)

Outside LA County, call (213) 482-0000 or visit www.ladbs.org

For Cashier's Use Only Ment of BUILD W/0#1071000217

BUILDING PERMIT-RES	9143.00
EI RESIDENTIAL	\$0.50
BUTLDING PLAN CHECK	\$14.0C
ONE STOP SURCH	53-15
SYSTEMS DEVT FEE	S9.45
CITY PLANNING SURCH	\$9.42
MISCELLANEOUS	\$5.00

Subtotals

5184.52

Carry Over FROM Tran# 160217

Total Due: Credit Card:

9369 UA 5369,04

\$184.52

12596



13. STRUCTURE INVENTORY (Note: Numeric measurement data	in the format "number / number" implies "change in numeric value / total resulting	numeric value") 07010 - 20001 - 00217
(P) Floor Area (ZC): +4046 Sqft / 4046 Sqft (P) Height (ZC): +30.5 Feet / 30.5 Feet (P) Length: +76.08 Feet / 76.08 Feet (P) Stories: +2 Stories / 2 Stories (P) Width: +35.33 Feet / 35.33 Feet (P) Wood (Plywood, OSB, etc.)Shearwall (P) R3 Occ. Group: +4046 Sqft / 4046 Sqft (P) U1 Occ. Group: +400 Sqft / 400 Sqft (P) Parking Req'd for Bldg (Auto+Bicycle): +2 Stalls / (P) Provided Standard for Bldg: +2 Stalls / 2 Stalls	 (P) Type V-N Construction (P) Floor Construction - Concrete Slab on Grade (P) Foundation - Continuous Footing (P) Roof Construction - Wood Frame/Sheathing (P) Wall Construction - Wood Stud 	
14. APPLICATION COMMENTS		In the event that any box (i.e. 1-16) is filled to capacity, it is possible that additional information has been captured electronically and could not be printed due to space restrictions. Nevertheless, the information printed exceeds that required by Section 19825 of the Health and Safety Code of the State of California.
15, Building Relocated From:		
	PRESS 340 Santa Monica, CA 90025 ,	CLASS LICENSE# PHONE # C38311 0
period of 180 days (Sec. 98.0602 LAMC). Claims	expires two years after the date of the permit issuance. This permit will also expire sometimes of fees paid must be filed within one year from the date of expirate rement of permit fees if the Department fails to conduct an inspection within	ion for permits granted by LADBS (Sec. 22.12 & 22.13
Any city or county which requires a permit to consigned statement that he or she is licensed pursual Professions Code) or that he or she is exempt the a civil penalty of not more than five hundred dollar I, as the owner of the property, or my employ (Sec. 7044, Business & Professions Code: Thinself or herself or through his or her own sold within one year from completion, the owner of the property, am exclusive	exempt from the Contractors' State License Law for the following reason (Secustruct, alter, improve, demolish, or repair any structure, prior to its issuance, and to the provisions of the Contractors License Law (Chapter 9 (commencing version and the basis for the alleged exemption. Any violation of Section 7031 ars (\$500).): The Contractors License Law does not apply to an owner of property who build employees, provided that such improvements are not intended or offered for swner-builder will have the burden of proving that he or she did not build or imply contracting with licensed contractors to construct the project (Sec. 7044, But who builds or improves thereon, and who contracts for such projects with a contractor of the such project of the such projects with a contractor of the su	also requires the applicant for such permit to file a with Section 7000) of Division 3 of the Business and .5 by any applicant for a permit subjects the applicant to e is not intended or offered for sale ds or improves thereon, and who does such work sale. If, however, the building or improvement is prove for the purpose of sale).
I hereby affirm, under penalty of perjury, one of t	18. WORKERS' COMPENSATION DECLARATION he following declarations:	
	ent to self insure for workers' compensation, as provided for by Section 3700	of the Labor Code, for the performance of the work for
() I have and will maintain workers' compensation insurance carrier and	ion insurance, as required by Section 3700 of the Labor Code, for the perform policy number are:	ance of the work for which this permit is issued. My
Carrier:	Policy Numbe	f:
laws of California, and agree that if I should provisions.	for which this permit is issued, I shall not employ any person in any manner so become subject to the workers' compensation provisions of Section 3700 of the COMPENSATION COVERAGE IS UNLAWFUL, AND SHALL SUBJECT	he Labor Code, I shall forthwith comply with those
AND CIVIL FINES UP TO ONE HUNDRED TH IN SECTION 3706 OF THE LABOR CODE, IN	OUSAND DOLLARS (\$100,000), IN ADDITION TO THE COST OF COMFEREST, AND ATTORNEY'S FEES.	PENSATION, DAMAGES AS PROVIDED FOR
(909) 396-2336 and the notification form at www.aqmd.gov	19. ASBESTOS REMOVAL DECLARATION / LEAD HAZARD WARD plicable or has been submitted to the AQMD or EPA as per section 19827.5 of Lead safe construction practices are required when doing repairs that disturb value at Health Services for LA County at (800) 524-5323 or the State of Cal	of the Health and Safety Code. Information is available at paint in pre-1978 buildings due to the presence of lead per
comply with all city and county ordinances and state laws repurposes. I realize that this permit is an application for inspector comply with any applicable law. Furthermore, neither the C performance or results of any work described herein, nor the work will not destroy or unreasonably interfere with any acc	20. FINAL DECLARATION ABOVE DECLARATIONS and state that the above information INCLUDING lating to building construction, and hereby authorize representatives of this cit ection and that it does not approve or authorize the work specified herein, and ity of Los Angeles nor any board, department officer, or employee thereof, may condition of the property nor the soil upon which such work is performed. I feess or utility easement belonging to others and located on my property, but in the holder(s) of the easement will be provided (Sec. 91.0106.4.3.4 LAMC).	y to enter upon the above-mentioned property for inspection it does not authorize or permit any violation or failure to ke any warranty, nor shall be responsible for the urther affirm under penalty of perjury, that the proposed
By signing below, I certify that: (1) I accept all the declarations above namely the Own Declaration; and (2) This permit is being obtained with the consent of the Print Name: [Application of the Declaration of the Decla	ner-Builder Declaration, Workers' Compensation Declaration, Asbestos Remove ne legal owner of the property. Sign: Date: 4	val Declaration / Lead Hazard Warning and Final 26-07 Owner Authorized Agent

12136-W Keswick St

1 or 2 Family Dwelling

Permit Application #:

07010 - 20001 - 00217

Bldg-Alter/Repair

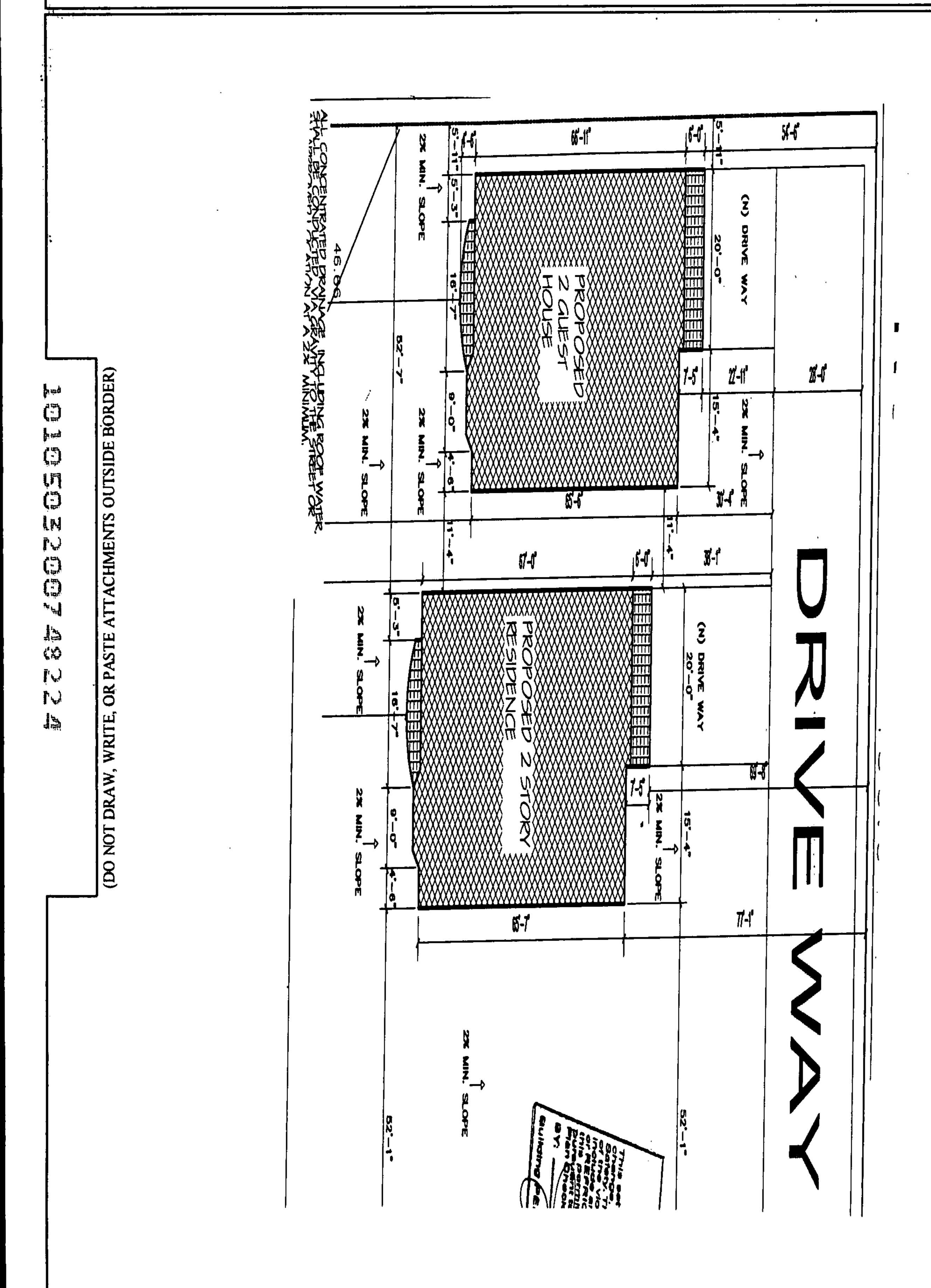
City of Los Angeles - Department of Building and Safety

Plan Check #: B07VN00697
Initiating Office: VAN NUYS

Plan Check

PLOT PLAN ATTACHMENT

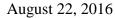
Printed on: 04/26/07 09:47:36



R5022

APPENDIX IV

Agency Inquiry and Response Letters





CE Job No.EV0816-3452 Fax No. (818) 717-6526

Department of Toxic Substances Control 9211 Oakdale Avenue Chatsworth, California 91311-6505

Attention: Joan/Vivian

Re: File Review Request

12136 West Keswick Street, North Hollywood, CA 91605

California Environmental is requesting to review any files you may have for the above referenced property under the Public Records Act. The case number of the site is unknown. We would like to review this file as soon as possible. If no file is found, please provide a written statement to greg@calenviro.com or via fax 818-991-1544.

Your timeliness in this important matter is appreciated.

Should you have any questions, please contact me at (818) 991-1542.

Respectfully,

Gregory H. Buensuceso Project Manager



Matthew Rodriquez
Secretary for
Environmental Protection



ances Control

Edmund G. Brown Jr.

Barbara A. Lee, Director 9211 Oakdale Avenue Chatsworth, California 91311

August 24, 2016

Mr. Gregory H. Buensuceso California Environmental 30423 Canwood Street, Suite 208 Agoura Hills, CA 91301

12136 West Keswick Street, North Hollywood, CA 91605 PR3-082216-07

Dear Mr. Buensuceso:

We have received your Public Records Act Request for records from the Department of Toxic Substances Control.

After a thorough review of our files we have found that no such records exist at this office pertaining to the site/facility referenced above.

We would like to inform you about EnviroStor, a database that provides information and documents on over 5,000 DTSC cleanup sites. EnviroStor can be accessed at: http://www.envirostor.dtsc.ca.gov/public. Also, a computer is available in the Central Files of each DTSC Regional Office for use by community members to view EnviroStor.

If you have any questions, would like further information regarding your request or would like an appointment to visit Chatsworth's Central Files, please contact me at (818) 717-6521.

Sincerely,

Robert Hardison/cs

Robert Harden

Regional Records Coordinator

LOS ANGELES FIRE DEPARTMENT UNDERGROUND TANKS REQUEST FOR FIRE PREVENTION RECORDS ADDRESS: 200 NORTH MAIN ST., 17TH FLR.RM.1700

NEW OFFICE# - 213-978-3700 NEW EMAIL lafd.usttestnotify@lacity.org

PLEASE GIVE US 7 TO 10 BUSINESS DAYS TO HONOR YOUR REQUEST.

ONE ADDRESS ONLY - PER SHEET **◆** COMPLETE THIS BOX. ONE FOR EACH PROPERTY CONCERNED **◆**

1	
NAME OF REQUESTER (PLEASE PRINT): Greg	g Buensuceso greg@calenviro.com
REPRESENTING (COMPANY NAME):Cali	fornia Environmental
SIGNATURE:	DATE: 08 / 22 / 2016
DRIVER LIC NO:	EXP:
ADDRESS FOR WHICH RECORDS ARE REQUEST	ED: 12136 West Keswick Street
	North Hollywood, CA 91605
REASON FOR REQUEST: Phase I Envir	conmental Site Assessment
FOR OFFICE USE ONLY:	16 TH FL, Rm. 1620, 200 N. MAIN (REV CODE #3887
REVIEW ONLY (NO COPIES)	
REVIEW ONLY (NO COPIES) REQUEST COPIES	
_	
REQUEST COPIES NUMBER OF	
NUMBER OF PAGES:	
REQUEST COPIES NUMBER OF PAGES:	

PUBLIC HEALTH INVESTIGATION CUSTODIAN OF RECORDS REQUEST FOR PUBLIC RECORDS

TEL (323) 890-7806 FAX (323) 728-0217

Complete the Custodian of Records Request for Public Records Form in blue or black ink, or type. If you have any questions about completing the form or requesting Hazardous Materials reports call (323) 890-7806.

Submit your request to Public Health Investigation, Custodian of Records Office to Fax Number (323) 728-0217, Email to phicor@ph.lacounty.gov, or mail to:

Public Health Investigation 5555 Ferguson Drive Suite 120-04 Commerce, CA 90022

*Required Information

*Required Information								
REQUESTOR INFORMATIO	N							
Name *		Gregory Buensuceso						
Address *		30423 Canwood Street, Suite 208						
City *		Agoura Hills						
State *		CA						
Zip *		91301						
Telephone No. *		(818) 991-1542						
Fax No.		(818) 991-1544						
Website/Email		greg@calenviro.com						
CONTACT PERSON INFORM	MAT	TION (If different from Requ	iesto	er)				
Name								
Telephone No.								
DELIVERY OF RECORDS (I)	f diff	ferent from Requestor)						
Address								
City								
Zip								
RECORD INFORMATION T	ype (of Record * (Choose only on	e pe	r request)	1			
ENVIRONMENTAL HEALT	ГН	ENVIRONMENTAL		HEALTH HAZARDO	US			
DISTRICT SURVEILLANCE	Œ	HEALTH PROTECTIO	N	MATERIALS		ALL OTHERS		
Apartment, Condo, Home					~			
Inspections		Beaches		CalARP		Animal Bite Report		
Apartment, Condo, Home and								
Institution Lead Inspections		Landfills		Emergency Response		Medical Marijuana ID		
Food Borne Outbreak		Public Swimming Pools		Hazmat Site Inspections	<u>/</u>			
Food Poisoning		Recycled Water		Hazmat Site Mitigation	'			
Food Vehicles	<u> </u>	Residential Pools						
Motels and Hotel Inspection	Ш	Septic Tanks						
Retail Food Inspection	<u> </u>	Sewage						
Schools and Day Care								
Inspection	\vdash	Water Wells						
Street Vendor								
Other Type of Record:	~	UST, Haz Waste Gene	arat	or Haz Materials				
omer Type of Record.	~	OOT, HAZ WASIE GENE	Jiai	or, riaz iviateriais				
REQUEST INFORMATION (A	Duan	ide as much information no	.a:L1	(a)				
	rrov	iae as much injormation pos	SSIDI	e)				
Incident Date/Time								
Incident/Food Borne								
Illness/Outbreak Summary No.								
Type of Disease								
Inspector Name (If known) Incident Location								
Owner Name								
0 111101 11111111								
Victim/Patient/Complainant Name								
Date of Birth	\vdash							
Medical Record No.	\vdash							
Location of Records								
Site/Street Address	\vdash	12136 West Keswi	ck	Street				
Site/City		North Hollywood, CA						
Site/Zip		91605						
Site, Zip	1	0.1000						



CYNTHIA A. HARDING, M.P.H.
Interim Director

JEFFREY D. GUNZENHAUSER, M.D., M.P.H. Interim Health Officer

Public Health Investigation Administration

Chief, Public Health Investigation

\$555 Ferguson Drive, Suite 120-04 Commerce, California 90022 TEL (323) 890-7801 • FAX (323) 728-0217

www.publichealth.lacounty.gov

August 24, 2016

CAL ENVIRO

30423 Canwood St., Ste. 208

Agoura Hills, CA 91301

RE: 12136 WEST KESWICK ST, NORTH HOLLYWOOD, CA 91605

I the undersigned, being the Custodian or the Keeper of Records, certify that a thorough search for the records you requested was carried out under my direction and control.

This search revealed no records.

It should be understood that this does not mean that the records you requested do not exist. It is possible that such records may be misfiled; exist under another spelling, another name, or under another classification. However, with the information furnished to our office, and to the best of our knowledge, no records were located.

If you have any questions regarding your request, please contact our office at (323) 890-7806.

\$incerely,

Jorge Perez, Deputy Health Officer

Public Health Investigation

COR ID No.165582

14B1 - NO Records Form Revised 3/15/13



BOARD OF SUPERVISORS

Hilda Soliş First District

Mark Ridley-Thomas Second District

Shelle Kuehl Third District

Don Knabe Fourth District

Michael D. Antonovich Fifth District

California



August 22, 2016

Via Email Only: <u>RB4-PublicRecords@waterboards.ca.gov</u>

CE Job No.EV0816-3452

Los Angeles Regional Water Quality Control Board Attention: Laura Gallardo 320 W. 4th St. Suite 200, Los Angeles, CA 90013

UST File Review, Site Clean-up Program File Review, SLIC 2 Unit File Review

Re: File Review for 12136 West Keswick Street, North Hollywood, CA 91605

I am requesting to review any UST, Site Clean-up Program (former SLIC) Unit, and SLIC 2 (former WIP) files you may have for the above referenced site. At your earliest convenience, please contact the undersigned and advise when an appointment to review the files is possible. If no file is found, please provide a written statement to greg@calenviro.com or via fax 818-991-1544.

Thank you for your assistance,

Gregory H. Buensuceso Project Manager Subject: RE: Records Request/Tracking No 2016082205

From: WB-RB4-PublicRecords < RB4-PublicRecords@waterboards.ca.gov>

Date: 9/1/2016 3:40 PM

To: Greg Buensuceso <greg@calenviro.com>

CC: "Gallardo, Laura@Waterboards" <Laura.Gallardo@waterboards.ca.gov>

The Regional Board has reviewed its files and has concluded that it does not have any records that are responsive to your request.

From: Greg Buensuceso [mailto:greg@calenviro.com]

Sent: Monday, August 22, 2016 10:35 AM

To: WB-RB4-PublicRecords **Subject:** Records Request

Please see the attached Records Request Letter.

Thanks,

Gregory H. Buensuceso

Staff Geologist | California Environmental 30423 Canwood St., Suite 208 Agoura Hills, CA 91301 Office: 818.991.1542 | Cell: 805.341.6538

-Attachments:

3452.RWQCB.request.pdf

61.6 KB

1 of 1 9/2/2016 9:23 AM

APPENDIX V

EDR Radius Map with GeoCheck

Keswick Street Park 12136 W. Keswick Street North Hollywood, CA 91605

Inquiry Number: 4707196.2s

August 22, 2016

The EDR Radius Map™ Report with GeoCheck®



6 Armstrong Road, 4th floor Shelton, CT 06484 Toll Free: 800.352.0050 www.edrnet.com

TABLE OF CONTENTS

SECTION	PAGE
Executive Summary	ES1
Overview Map	. 2
Detail Map.	
Map Findings Summary.	 4
Map Findings.	8
Orphan Summary	126
Government Records Searched/Data Currency Tracking.	GR-1
GEOCHECK ADDENDUM	
Physical Setting Source Addendum	A-1
Physical Setting Source Summary	A-2
Physical Setting Source Map	A-8
Physical Setting Source Map Findings.	A-9
Physical Setting Source Records Searched.	PSGR-1

Thank you for your business.Please contact EDR at 1-800-352-0050 with any questions or comments.

Disclaimer - Copyright and Trademark Notice

This Report contains certain information obtained from a variety of public and other sources reasonably available to Environmental Data Resources, Inc. It cannot be concluded from this Report that coverage information for the target and surrounding properties does not exist from other sources. NO WARRANTY EXPRESSED OR IMPLIED, IS MADE WHATSOEVER IN CONNECTION WITH THIS REPORT. ENVIRONMENTAL DATA RESOURCES, INC. SPECIFICALLY DISCLAIMS THE MAKING OF ANY SUCH WARRANTIES, INCLUDING WITHOUT LIMITATION, MERCHANTABILITY OR FITNESS FOR A PARTICULAR USE OR PURPOSE. ALL RISK IS ASSUMED BY THE USER. IN NO EVENT SHALL ENVIRONMENTAL DATA RESOURCES, INC. BE LIABLE TO ANYONE, WHETHER ARISING OUT OF ERRORS OR OMISSIONS, NEGLIGENCE, ACCIDENT OR ANY OTHER CAUSE, FOR ANY LOSS OF DAMAGE, INCLUDING, WITHOUT LIMITATION, SPECIAL, INCIDENTAL, CONSEQUENTIAL, OR EXEMPLARY DAMAGES. ANY LIABILITY ON THE PART OF ENVIRONMENTAL DATA RESOURCES, INC. IS STRICTLY LIMITED TO A REFUND OF THE AMOUNT PAID FOR THIS REPORT. Purchaser accepts this Report "AS IS". Any analyses, estimates, ratings, environmental risk levels or risk codes provided in this Report are provided for illustrative purposes only, and are not intended to provide, nor should they be interpreted as providing any facts regarding, or prediction or forecast of, any environmental risk for any property. Only a Phase I Environmental Site Assessment performed by an environmental professional can provide information regarding the environmental risk for any property. Additionally, the information provided in this Report is not to be construed as legal advice.

Copyright 2016 by Environmental Data Resources, Inc. All rights reserved. Reproduction in any media or format, in whole or in part, of any report or map of Environmental Data Resources, Inc., or its affiliates, is prohibited without prior written permission.

EDR and its logos (including Sanborn and Sanborn Map) are trademarks of Environmental Data Resources, Inc. or its affiliates. All other trademarks used herein are the property of their respective owners.

A search of available environmental records was conducted by Environmental Data Resources, Inc (EDR). The report was designed to assist parties seeking to meet the search requirements of EPA's Standards and Practices for All Appropriate Inquiries (40 CFR Part 312), the ASTM Standard Practice for Environmental Site Assessments (E 1527-13) or custom requirements developed for the evaluation of environmental risk associated with a parcel of real estate.

TARGET PROPERTY INFORMATION

ADDRESS

12136 W. KESWICK STREET NORTH HOLLYWOOD, CA 91605

COORDINATES

Latitude (North): 34.2099050 - 34° 12' 35.65" Longitude (West): 118.3977470 - 118° 23' 51.88"

Universal Tranverse Mercator: Zone 11 UTM X (Meters): 371231.8 UTM Y (Meters): 3786118.2

Elevation: 785 ft. above sea level

USGS TOPOGRAPHIC MAP ASSOCIATED WITH TARGET PROPERTY

Target Property Map: 5630789 VAN NUYS, CA

Version Date: 2012

AERIAL PHOTOGRAPHY IN THIS REPORT

Portions of Photo from: 20140515 Source: USDA

MAPPED SITES SUMMARY

Target Property Address: 12136 W. KESWICK STREET NORTH HOLLYWOOD, CA 91605

Click on Map ID to see full detail.

MAP ID	SITE NAME	ADDRESS	DATABASE ACRONYMS	RELATIVE ELEVATION	DIST (ft. & mi.) DIRECTION
Reg	SAN FERNANDO VALLEY	NORTH HOLLYWOOD WELI	L NPL, SEMS, US ENG CONTROLS, US INST CONTROL,	Same	1 ft.
A1	ROBERT H YAMANE	12147 SATICOY ST	SWEEPS UST, CA FID UST	Lower	145, 0.027, SSW
A2		12109 SATICOY ST	EDR Hist Cleaner	Lower	313, 0.059, South
A3		12107 SATICOY ST	EDR Hist Cleaner	Lower	315, 0.060, South
A4		12120 SATICOY ST	EDR Hist Cleaner	Lower	350, 0.066, South
B5		7600 LAUREL CANYON	EDR Hist Auto	Lower	439, 0.083, SE
B6		7601 LAUREL CANYON	EDR Hist Auto	Lower	443, 0.084, SE
7	KAISER PERMANENTE RE	11668 SHERMAN WAY	RCRA-LQG, LUST, FINDS, ENF, HIST CORTESE, ECHO	Lower	477, 0.090, SSW
8	PEDRO A SOTELO PAM T	12252 LULL ST	RCRA NonGen / NLR	Lower	698, 0.132, WSW
9	KORENSTEIN ELEMENTAR	7650 N BEN AVE	RCRA-LQG	Lower	779, 0.148, East
10	N AND Y AUTO REPAIR	7503 LAUREL CYN	RCRA-SQG, FINDS, ECHO	Lower	950, 0.180, SSE
C11	ARCO SERVICE STATION	7441 LAUREL CANYON B	UST	Lower	1271, 0.241, SSE
C12	VARDKES ODADJIAN	7441 LAUREL CANYON B	SWEEPS UST, HIST UST, CA FID UST	Lower	1271, 0.241, SSE
C13	LAUREL SHEET MERAL	7440 LAUREL CYN. BLV	WIP	Lower	1309, 0.248, SSE
D14	UNOCAL #4245	7955 LAUREL CANYON B	LUST, SWEEPS UST	Higher	1817, 0.344, North
D15	UNOCAL #4245	7955 LAUREL CNYN	HIST CORTESE	Higher	1817, 0.344, North
D16	UNOCAL #4245	7955 LAUREL CANYON B	LUST, HIST UST	Higher	1817, 0.344, North
17	VRC-HEWITT DISPOSAL	7245 LAUREL CANYON R	WMUDS/SWAT	Lower	1944, 0.368, South
D18	G E RECYCLING CO INC	8008 LAUREL CANYON B	SWRCY	Higher	1963, 0.372, North
E19	HEWITT PIT LANDFILL	7361 LAUREL CYN. ROA	SWF/LF	Lower	2155, 0.408, SSW
E20	HEWITT LANDFILL	7361 LAUREL CANYON R	SWF/LF, SLIC, DEED	Lower	2155, 0.408, SSW
21	ELECTROMATIC INC.	7351 RADFORD AVE.	SLIC, ENF, WIP	Lower	2354, 0.446, SE
22	NICKEL SOLUTION RECY	11940 SHERMAN ROAD	ENVIROSTOR	Lower	3038, 0.575, SSE
23	ELECTROFILM INC	7116 LAUREL CANYON B	ENVIROSTOR, HWP	Lower	3379, 0.640, South
24	F & H PLATING CO.	12023 VOSE STREET	ENVIROSTOR, SLIC, EMI, ENF, WIP	Lower	3998, 0.757, South
25	ARMINTA STREET ELEME	11530 STRATHERN STRE	ENVIROSTOR, SCH	Higher	4649, 0.880, ENE

TARGET PROPERTY SEARCH RESULTS

The target property was not listed in any of the databases searched by EDR.

DATABASES WITH NO MAPPED SITES

No mapped sites were found in EDR's search of available ("reasonably ascertainable ") government records either on the target property or within the search radius around the target property for the following databases:

STANDARD ENVIRONMENTAL RECORDS

Federal NPL site list	
Proposed NPLNPL LIENS	Proposed National Priority List Sites Federal Superfund Liens
Federal Delisted NPL site lis	et .
Delisted NPL	National Priority List Deletions
Federal CERCLIS list	
FEDERAL FACILITY	Federal Facility Site Information listing
Federal CERCLIS NFRAP sit	te list
SEMS-ARCHIVE	Superfund Enterprise Management System Archive
Federal RCRA CORRACTS f	acilities list
CORRACTS	Corrective Action Report
Federal RCRA non-CORRAC	CTS TSD facilities list
RCRA-TSDF	RCRA - Treatment, Storage and Disposal
Federal RCRA generators lis	st .
RCRA-CESQG	RCRA - Conditionally Exempt Small Quantity Generator
Federal institutional control	s / engineering controls registries
	Land Use Control Information System
Federal ERNS list	
ERNS	Emergency Response Notification System
State- and tribal - equivalent	s NPI
RESPONSE	

State and	l tribal	leaking	storage	tank	lists
-----------	----------	---------	---------	------	-------

INDIAN LUST..... Leaking Underground Storage Tanks on Indian Land

State and tribal registered storage tank lists

FEMA UST...... Underground Storage Tank Listing

State and tribal voluntary cleanup sites

..... Voluntary Cleanup Program Properties INDIAN VCP..... Voluntary Cleanup Priority Listing

State and tribal Brownfields sites

BROWNFIELDS..... Considered Brownfieds Sites Listing

ADDITIONAL ENVIRONMENTAL RECORDS

Local Brownfield lists

US BROWNFIELDS..... A Listing of Brownfields Sites

Local Lists of Landfill / Solid Waste Disposal Sites

HAULERS...... Registered Waste Tire Haulers Listing

INDIAN ODI...... Report on the Status of Open Dumps on Indian Lands

Local Lists of Hazardous waste / Contaminated Sites

AOCONCERN...... San Gabriel Valley Areas of Concern

US HIST CDL..... Delisted National Clandestine Laboratory Register

SCH_____School Property Evaluation Program

CDL..... Clandestine Drug Labs

Toxic Pits...... Toxic Pits Cleanup Act Sites

US CDL...... National Clandestine Laboratory Register

Local Land Records

LIENS..... Environmental Liens Listing LIENS 2..... CERCLA Lien Information

Records of Emergency Release Reports

HMIRS_____ Hazardous Materials Information Reporting System CHMIRS..... California Hazardous Material Incident Report System

LDS..... Land Disposal Sites Listing MCS..... Military Cleanup Sites Listing SPILLS 90 data from FirstSearch

Other Ascertainable Records

FUDS....... Formerly Used Defense Sites DOD....... Department of Defense Sites

SCRD DRYCLEANERS...... State Coalition for Remediation of Drycleaners Listing

US FIN ASSUR..... Financial Assurance Information

EPA WATCH LIST..... EPA WATCH LIST

2020 COR ACTION 2020 Corrective Action Program List

TSCA..... Toxic Substances Control Act

TRIS...... Toxic Chemical Release Inventory System

RAATS...... RCRA Administrative Action Tracking System

PADS..... PCB Activity Database System

Act)/TSCA (Toxic Substances Control Act)
MLTS______ Material Licensing Tracking System

COAL ASH DOE..... Steam-Electric Plant Operation Data
COAL ASH EPA..... Coal Combustion Residues Surface Impoundments List

PCB TRANSFORMER...... PCB Transformer Registration Database

RADINFO...... Radiation Information Database

HIST FTTS..... FIFRA/TSCA Tracking System Administrative Case Listing

DOT OPS...... Incident and Accident Data INDIAN RESERV...... Indian Reservations

FUSRAP..... Formerly Utilized Sites Remedial Action Program

UMTRA..... Uranium Mill Tailings Sites

LEAD SMELTERS..... Lead Smelter Sites

US AIRS...... Aerometric Information Retrieval System Facility Subsystem

US MINES_____ Mines Master Index File UXO_____ Unexploded Ordnance Sites

DOCKET HWC..... Hazardous Waste Compliance Docket Listing

CA BOND EXP. PLAN______Bond Expenditure Plan CUPA Listings______CUPA Resources List DRYCLEANERS______Cleaner Facilities EMI______Emissions Inventory Data

ENF..... Enforcement Action Listing

Financial Assurance Information Listing

HAZNET..... Facility and Manifest Data LOS ANGELES CO. HMS... HMS: Street Number List

HWT...... Registered Hazardous Waste Transporter Database

MINES..... Mines Site Location Listing

MWMP..... Medical Waste Management Program Listing

UIC......UIC Listing

WASTEWATER PITS...... Oil Wastewater Pits Listing WDS...... Waste Discharge System

FUELS PROGRAM..... EPA Fuels Program Registered Listing

EDR HIGH RISK HISTORICAL RECORDS

EDR Exclusive Records

EDR MGP..... EDR Proprietary Manufactured Gas Plants

EDR RECOVERED GOVERNMENT ARCHIVES

Exclusive Recovered Govt. Archives

RGA LF	Recovered Government Archive Solid Waste Facilities List
RGA LUST	Recovered Government Archive Leaking Underground Storage Tank

SURROUNDING SITES: SEARCH RESULTS

Surrounding sites were identified in the following databases.

Elevations have been determined from the USGS Digital Elevation Model and should be evaluated on a relative (not an absolute) basis. Relative elevation information between sites of close proximity should be field verified. Sites with an elevation equal to or higher than the target property have been differentiated below from sites with an elevation lower than the target property.

Page numbers and map identification numbers refer to the EDR Radius Map report where detailed data on individual sites can be reviewed.

Sites listed in **bold italics** are in multiple databases.

Unmappable (orphan) sites are not considered in the foregoing analysis.

STANDARD ENVIRONMENTAL RECORDS

Federal NPL site list

NPL: Also known as Superfund, the National Priority List database is a subset of CERCLIS and identifies over 1,200 sites for priority cleanup under the Superfund program. The source of this database is the U.S. EPA.

A review of the NPL list, as provided by EDR, and dated 03/07/2016 has revealed that there is 1 NPL site within approximately 1 mile of the target property.

Equal/Higher Elevation	Address	Direction / Distance	Map ID	Page
SAN FERNANDO VALLEY	NORTH HOLLYWOOD WELL	0 - 1/8 (0.000 mi.)	0	8

Federal CERCLIS list

SEMS: SEMS (Superfund Enterprise Management System) tracks hazardous waste sites, potentially hazardous waste sites, and remedial activities performed in support of EPA's Superfund Program across the United States. The list was formerly know as CERCLIS, renamed to SEMS by the EPA in 2015. The list contains data on potentially hazardous waste sites that have been reported to the USEPA by states, municipalities, private companies and private persons, pursuant to Section 103 of the Comprehensive Environmental Response, Compensation, and Liability Act (CERCLA). This dataset also contains sites which are either proposed to or on the National Priorities List (NPL) and the sites which are in the screening and assessment phase for possible inclusion on the NPL.

A review of the SEMS list, as provided by EDR, and dated 03/07/2016 has revealed that there is 1 SEMS site within approximately 0.5 miles of the target property.

Equal/Higher Elevation	Address	Direction / Distance	Map ID	Page
SAN FERNANDO VALLEY	NORTH HOLLYWOOD WELL	0 - 1/8 (0.000 mi.)	0	8

Federal RCRA generators list

RCRA-LQG: RCRAInfo is EPA's comprehensive information system, providing access to data supporting the Resource Conservation and Recovery Act (RCRA) of 1976 and the Hazardous and Solid Waste Amendments (HSWA) of 1984. The database includes selective information on sites which generate, transport, store, treat and/or dispose of hazardous waste as defined by the Resource Conservation and Recovery Act (RCRA). Large quantity generators (LQGs) generate over 1,000 kilograms (kg) of hazardous waste, or over 1 kg of acutely hazardous waste per month.

A review of the RCRA-LQG list, as provided by EDR, and dated 12/09/2015 has revealed that there are 2 RCRA-LQG sites within approximately 0.25 miles of the target property.

Lower Elevation	Address	Direction / Distance	Map ID	Page
KAISER PERMANENTE RE	11668 SHERMAN WAY	SSW 0 - 1/8 (0.090 mi.)	7	<i>7</i> 9
KORENSTEIN ELEMENTAR	7650 N BEN AVE	E 1/8 - 1/4 (0.148 mi.)	9	93

RCRA-SQG: RCRAInfo is EPA's comprehensive information system, providing access to data supporting the Resource Conservation and Recovery Act (RCRA) of 1976 and the Hazardous and Solid Waste Amendments (HSWA) of 1984. The database includes selective information on sites which generate, transport, store, treat and/or dispose of hazardous waste as defined by the Resource Conservation and Recovery Act (RCRA). Small quantity generators (SQGs) generate between 100 kg and 1,000 kg of hazardous waste per month.

A review of the RCRA-SQG list, as provided by EDR, and dated 12/09/2015 has revealed that there is 1 RCRA-SQG site within approximately 0.25 miles of the target property.

Lower Elevation	Address	Direction / Distance	Map ID	Page
N AND Y AUTO REPAIR	7503 LAUREL CYN	SSE 1/8 - 1/4 (0.180 mi.)	10	94

Federal institutional controls / engineering controls registries

US ENG CONTROLS: A listing of sites with engineering controls in place.

A review of the US ENG CONTROLS list, as provided by EDR, and dated 09/10/2015 has revealed that there is 1 US ENG CONTROLS site within approximately 0.5 miles of the target property.

Equal/Higher Elevation	Address	Direction / Distance	Map ID	Page
SAN FERNANDO VALLEY	NORTH HOLLYWOOD WELL	0 - 1/8 (0.000 mi.)	0	8

US INST CONTROL: A listing of sites with institutional controls in place. Institutional controls include administrative measures, such as groundwater use restrictions, construction restrictions, property use restrictions, and post remediation care requirements intended to prevent exposure to contaminants remaining on site. Deed restrictions are generally required as part of the institutional controls.

A review of the US INST CONTROL list, as provided by EDR, and dated 09/10/2015 has revealed that there is 1 US INST CONTROL site within approximately 0.5 miles of the target property.

Equal/Higher Elevation	Address	Direction / Distance	Map ID	Page
SAN FERNANDO VALLEY	NORTH HOLLYWOOD WELL	0 - 1/8 (0.000 mi.)	0	8

State- and tribal - equivalent CERCLIS

ENVIROSTOR: The Department of Toxic Substances Control's (DTSC's) Site Mitigation and Brownfields Reuse Program's (SMBRP's) EnviroStor database identifes sites that have known contamination or sites for which there may be reasons to investigate further. The database includes the following site types: Federal Superfund sites (National Priorities List (NPL)); State Response, including Military Facilities and State Superfund; Voluntary Cleanup; and School sites. EnviroStor provides similar information to the information that was available in CalSites, and provides additional site information, including, but not limited to, identification of formerly-contaminated properties that have been released for reuse, properties where environmental deed restrictions have been recorded to prevent inappropriate land uses, and risk characterization information that is used to assess potential impacts to public health and the environment at contaminated sites.

A review of the ENVIROSTOR list, as provided by EDR, and dated 05/02/2016 has revealed that there are 5 ENVIROSTOR sites within approximately 1 mile of the target property.

Equal/Higher Elevation	Address	Direction / Distance	Map ID	Page
SAN FERNANDO VALLEY Facility Id: 19990011 Status: Active	NORTH HOLLYWOOD WELL	0 - 1/8 (0.000 mi.)	0	8
ARMINTA STREET ELEME Facility Id: 19820037 Status: No Further Action	11530 STRATHERN STRE	ENE 1/2 - 1 (0.880 mi.)	25	122
Lower Elevation	Address	Direction / Distance	Map ID	Page
NICKEL SOLUTION RECY Facility Id: 19290292 Status: Refer: Other Agency	11940 SHERMAN ROAD	SSE 1/2 - 1 (0.575 mi.)	22	110
ELECTROFILM INC Facility Id: 80001639 Status: * Inactive	7116 LAUREL CANYON B	S 1/2 - 1 (0.640 mi.)	23	111
F & H PLATING CO. Facility Id: 71002334 Status: Refer: Other Agency	12023 VOSE STREET	S 1/2 - 1 (0.757 mi.)	24	113

State and tribal landfill and/or solid waste disposal site lists

SWF/LF: The Solid Waste Facilities/Landfill Sites records typically contain an inventory of solid waste disposal facilities or landfills in a particular state. The data come from the Integrated Waste Management Board's Solid Waste Information System (SWIS) database.

A review of the SWF/LF list, as provided by EDR, has revealed that there are 2 SWF/LF sites within approximately 0.5 miles of the target property.

Lower Elevation	Address	Direction / Distance	Map ID	Page
HEWITT PIT LANDFILL Database: SWF/LF (SWIS), Date of G Facility ID: 19-AR-0007 Facility ID: 19-AR-1240 Operational Status: Closed Operational Status: Active Regulation Status: Unpermitted Regulation Status: Notification	7361 LAUREL CYN. ROA overnment Version: 05/16/2016	SSW 1/4 - 1/2 (0.408 mi.)	E19	105
HEWITT LANDFILL Database: LOS ANGELES CO. LF, Da Site ID: 1961 Status: Closed	7361 LAUREL CANYON R ate of Government Version: 04/18/20	SSW 1/4 - 1/2 (0.408 mi.) 016	E20	106

State and tribal leaking storage tank lists

LUST: The Leaking Underground Storage Tank Incident Reports contain an inventory of reported leaking underground storage tank incidents. The data come from the State Water Resources Control Board Leaking Underground Storage Tank Information System.

A review of the LUST list, as provided by EDR, has revealed that there are 3 LUST sites within approximately 0.5 miles of the target property.

Equal/Higher Elevation	Address	Direction / Distance	Map ID	Page
UNOCAL #4245 Database: LUST REG 4, Date of G Facility Id: 916056807 Status: Case Closed Global ID: T0603702582	7955 LAUREL CANYON B overnment Version: 09/07/2004	N 1/4 - 1/2 (0.344 mi.)	D14	98
UNOCAL #4245 Database: LUST, Date of Governm Status: Completed - Case Closed Global Id: T0603702582	7955 LAUREL CANYON B ent Version: 06/13/2016	N 1/4 - 1/2 (0.344 mi.)	D16	101
Lower Elevation	Address	Direction / Distance	Map ID	Page
KAISER PERMANENTE RE Database: LUST, Date of Governm		SSW 0 - 1/8 (0.090 mi.)	7	79

Patabase: LUST REG 4, Date of Government Version: 09/07/2004

Status: Completed - Case Closed

Facility Id: 916057070

Status: Case Closed Global Id: T0603702593 Global ID: T0603702593

SLIC: SLIC Region comes from the California Regional Water Quality Control Board.

A review of the SLIC list, as provided by EDR, has revealed that there are 2 SLIC sites within approximately 0.5 miles of the target property.

Lower Elevation	Address	Direction / Distance	Map ID	Page
HEWITT LANDFILL	7361 LAUREL CANYON R	SSW 1/4 - 1/2 (0.408 mi.)	E20	106
Database: SLIC, Date of Gover	nment Version: 06/13/2016			
Facility Status: Open - Assessn	nent & Interim Remedial Action			
Global Id: T10000004448				
ELECTROMATIC INC.	7351 RADFORD AVE.	SE 1/4 - 1/2 (0.446 mi.)	21	108
Database: SLIC, Date of Gover	nment Version: 06/13/2016	•		
Facility Status: Open - Site Ass	essment			
Global Id: SL603799034				

State and tribal registered storage tank lists

UST: The Underground Storage Tank database contains registered USTs. USTs are regulated under Subtitle I of the Resource Conservation and Recovery Act (RCRA). The data come from the State Water Resources Control Board's Hazardous Substance Storage Container Database.

A review of the UST list, as provided by EDR, has revealed that there is 1 UST site within approximately 0.25 miles of the target property.

Page
16

ADDITIONAL ENVIRONMENTAL RECORDS

Local Lists of Landfill / Solid Waste Disposal Sites

WMUDS/SWAT: The Waste Management Unit Database System is used for program tracking and inventory of waste management units. The source is the State Water Resources Control Board.

A review of the WMUDS/SWAT list, as provided by EDR, and dated 04/01/2000 has revealed that there is 1 WMUDS/SWAT site within approximately 0.5 miles of the target property.

Lower Elevation	Address	Direction / Distance	Map ID	Page
VRC-HEWITT DISPOSAL	7245 LAUREL CANYON R	S 1/4 - 1/2 (0.368 mi.)	17	103

SWRCY: A listing of recycling facilities in California.

A review of the SWRCY list, as provided by EDR, and dated 06/13/2016 has revealed that there is 1 SWRCY site within approximately 0.5 miles of the target property.

Equal/Higher Elevation	Address	Direction / Distance	Map ID	Page
G E RECYCLING CO INC Cert Id: RC14854	8008 LAUREL CANYON B	N 1/4 - 1/2 (0.372 mi.)	D18	104

Local Lists of Hazardous waste / Contaminated Sites

HIST Cal-Sites: Formerly known as ASPIS, this database contains both known and potential hazardous substance sites. The source is the California Department of Toxic Substance Control. No longer updated by the state agency. It has been replaced by ENVIROSTOR.

A review of the HIST Cal-Sites list, as provided by EDR, and dated 08/08/2005 has revealed that there is 1 HIST Cal-Sites site within approximately 1 mile of the target property.

Equal/Higher Elevation	Address	Direction / Distance	Map ID	Page
SAN FERNANDO VALLEY	NORTH HOLLYWOOD WELL	0 - 1/8 (0.000 mi.)	0	8

Local Lists of Registered Storage Tanks

SWEEPS UST: Statewide Environmental Evaluation and Planning System. This underground storage tank listing was updated and maintained by a company contacted by the SWRCB in the early 1990's. The listing is no longer updated or maintained. The local agency is the contact for more information on a site on the SWEEPS list.

A review of the SWEEPS UST list, as provided by EDR, and dated 06/01/1994 has revealed that there are 2 SWEEPS UST sites within approximately 0.25 miles of the target property.

Lower Elevation	Address	Direction / Distance	Map ID	Page
ROBERT H YAMANE Comp Number: 5691	12147 SATICOY ST	SSW 0 - 1/8 (0.027 mi.)	A1	77
VARDKES ODADJIAN Status: A Tank Status: A Comp Number: 384	7441 LAUREL CANYON B	SSE 1/8 - 1/4 (0.241 mi.)	C12	96

HIST UST: Historical UST Registered Database.

A review of the HIST UST list, as provided by EDR, and dated 10/15/1990 has revealed that there is 1 HIST UST site within approximately 0.25 miles of the target property.

Lower Elevation	Address	Direction / Distance	Map ID	Page
VARDKES ODADJIAN	7441 LAUREL CANYON B	SSE 1/8 - 1/4 (0.241 mi.)	C12	96

CA FID UST: The Facility Inventory Database contains active and inactive underground storage tank locations. The source is the State Water Resource Control Board.

A review of the CA FID UST list, as provided by EDR, and dated 10/31/1994 has revealed that there are 2 CA FID UST sites within approximately 0.25 miles of the target property.

Lower Elevation	Address	Direction / Distance	Map ID	Page
ROBERT H YAMANE Facility Id: 19054452 Status: I	12147 SATICOY ST	SSW 0 - 1/8 (0.027 mi.)	A1	77
VARDKES ODADJIAN Facility Id: 19055304 Status: A	7441 LAUREL CANYON B	SSE 1/8 - 1/4 (0.241 mi.)	C12	96

Local Land Records

DEED: The use of recorded land use restrictions is one of the methods the DTSC uses to protect the public from unsafe exposures to hazardous substances and wastes .

A review of the DEED list, as provided by EDR, and dated 06/06/2016 has revealed that there is 1 DEED site within approximately 0.5 miles of the target property.

Lower Elevation	Address	Direction / Distance	Map ID	Page
HEWITT LANDFILL	7361 LAUREL CANYON R	SSW 1/4 - 1/2 (0.408 mi.)	E20	106
Status: OPEN - ASSE	SSMENT & INTERIM REMEDIAL ACTION			
Envirostor ID: T10000	004448			

Other Ascertainable Records

RCRA NonGen / NLR: RCRAInfo is EPA's comprehensive information system, providing access to data supporting the Resource Conservation and Recovery Act (RCRA) of 1976 and the Hazardous and Solid Waste Amendments (HSWA) of 1984. The database includes selective information on sites which generate, transport, store, treat and/or dispose of hazardous waste as defined by the Resource Conservation and Recovery Act (RCRA). Non-Generators do not presently generate hazardous waste.

A review of the RCRA NonGen / NLR list, as provided by EDR, and dated 12/09/2015 has revealed that there is 1 RCRA NonGen / NLR site within approximately 0.25 miles of the target property.

Lower Elevation	Address	Direction / Distance	Map ID	Page
PEDRO A SOTELO PAM T	12252 LULL ST	WSW 1/8 - 1/4 (0.132 mi.)	8	91

ROD: Record of Decision. ROD documents mandate a permanent remedy at an NPL (Superfund) site containing technical and health information to aid the cleanup.

A review of the ROD list, as provided by EDR, and dated 11/25/2013 has revealed that there is 1 ROD site within approximately 1 mile of the target property.

Equal/Higher Elevation	Address	Direction / Distance	Map ID	Page
SAN FERNANDO VALLEY	NORTH HOLLYWOOD WELL	0 - 1/8 (0.000 mi.)	0	8

PRP: A listing of verified Potentially Responsible Parties

A review of the PRP list, as provided by EDR, and dated 10/25/2013 has revealed that there is 1 PRP site within approximately 0.001 miles of the target property.

Equal/Higher Elevation	Address	Direction / Distance	Map ID	Page
SAN FERNANDO VALLEY	NORTH HOLLYWOOD WELL	0 - 1/8 (0.000 mi.)	0	8

ICIS: The Integrated Compliance Information System (ICIS) supports the information needs of the national enforcement and compliance program as well as the unique needs of the National Pollutant Discharge Elimination System (NPDES) program.

A review of the ICIS list, as provided by EDR, and dated 01/23/2015 has revealed that there is 1 ICIS site within approximately 0.001 miles of the target property.

Equal/Higher Elevation	Address	Direction / Distance	Map ID	Page
SAN FERNANDO VALLEY	NORTH HOLLYWOOD WELL	0 - 1/8 (0.000 mi.)	0	8

CONSENT: Major Legal settlements that establish responsibility and standards for cleanup at NPL (superfund) sites. Released periodically by U.S. District Courts after settlement by parties to litigation matters.

A review of the CONSENT list, as provided by EDR, and dated 12/31/2014 has revealed that there is 1 CONSENT site within approximately 1 mile of the target property.

Equal/Higher Elevation	Address	Direction / Distance	Map ID	Page
SAN FERNANDO VALLEY	NORTH HOLLYWOOD WELL	0 - 1/8 (0.000 mi.)	0	8

FINDS: The Facility Index System contains both facility information and "pointers" to other sources of information that contain more detail. These include: RCRIS; Permit Compliance System (PCS); Aerometric Information Retrieval System (AIRS); FATES (FIFRA [Federal Insecticide Fungicide Rodenticide Act] and TSCA Enforcement System, FTTS [FIFRA/TSCA Tracking System]; CERCLIS; DOCKET (Enforcement Docket used to manage and track information on civil judicial enforcement cases for all environmental statutes); Federal Underground Injection Control (FURS); Federal Reporting Data System (FRDS); Surface Impoundments (SIA); TSCA Chemicals in Commerce Information System (CICS); PADS; RCRA-J (medical waste transporters/disposers); TRIS; and TSCA. The source of this database is the U.S. EPA/NTIS.

A review of the FINDS list, as provided by EDR, and dated 07/20/2015 has revealed that there is 1 FINDS site within approximately 0.001 miles of the target property.

Equal/Higher Elevation	Address	Direction / Distance	Map ID	Page
SAN FERNANDO VALLEY	NORTH HOLLYWOOD WELL	0 - 1/8 (0.000 mi.)	0	8

Cortese: The sites for the list are designated by the State Water Resource Control Board (LUST), the Integrated Waste Board (SWF/LS), and the Department of Toxic Substances Control (Cal-Sites).

A review of the Cortese list, as provided by EDR, and dated 06/27/2016 has revealed that there is 1 Cortese site within approximately 0.5 miles of the target property.

Equal/Higher Elevation	Address	Direction / Distance	Map ID	Page
SAN FERNANDO VALLEY Envirostor Id: 19990011 Cleanup Status: ACTIVE	NORTH HOLLYWOOD WELL	0 - 1/8 (0.000 mi.)	0	8

HIST CORTESE: The sites for the list are designated by the State Water Resource Control Board [LUST], the Integrated Waste Board [SWF/LS], and the Department of Toxic Substances Control [CALSITES]. This listing is no longer updated by the state agency.

A review of the HIST CORTESE list, as provided by EDR, and dated 04/01/2001 has revealed that there are 2 HIST CORTESE sites within approximately 0.5 miles of the target property.

Equal/Higher Elevation	Address	Direction / Distance	Map ID	Page
UNOCAL #4245 Reg ld: 916056807	7955 LAUREL CNYN	N 1/4 - 1/2 (0.344 mi.)	D15	101
Lower Elevation	Address	Direction / Distance	Map ID	Page
KAISER PERMANENTE RE Reg ld: 916057070	11668 SHERMAN WAY	SSW 0 - 1/8 (0.090 mi.)	7	79

HWP: Detailed information on permitted hazardous waste facilities and corrective action ("cleanups") tracked in EnviroStor.

A review of the HWP list, as provided by EDR, and dated 05/23/2016 has revealed that there is 1 HWP site within approximately 1 mile of the target property.

Lower Elevation	Address	Direction / Distance	Map ID	Page
ELECTROFILM INC EPA Id: CAD009545344 Cleanup Status: PROTECTIVE FILER	7116 LAUREL CANYON B	S 1/2 - 1 (0.640 mi.)	23	111

WIP: Well Investigation Program case in the San Gabriel and San Fernando Valley area.

A review of the WIP list, as provided by EDR, and dated 07/03/2009 has revealed that there is 1 WIP site within approximately 0.25 miles of the target property.

Lower Elevation	Address	Direction / Distance	Map ID	Page
LAUREL SHEET MERAL	7440 LAUREL CYN. BLV	SSE 1/8 - 1/4 (0.248 mi.)	C13	98
Facility Status: Historical				

ECHO: ECHO provides integrated compliance and enforcement information for about 800,000 regulated facilities nationwide.

A review of the ECHO list, as provided by EDR, and dated 09/20/2015 has revealed that there is 1 ECHO site within approximately 0.001 miles of the target property.

Equal/Higher Elevation	Address	Direction / Distance	Map ID	Page
SAN FERNANDO VALLEY	NORTH HOLLYWOOD WELL	0 - 1/8 (0.000 mi.)	0	8

EDR HIGH RISK HISTORICAL RECORDS

EDR Exclusive Records

EDR Hist Auto: EDR has searched selected national collections of business directories and has collected listings of potential gas station/filling station/service station sites that were available to EDR researchers. EDR's review was limited to those categories of sources that might, in EDR's opinion, include gas station/filling station/service station establishments. The categories reviewed included, but were not limited to gas, gas station, gasoline station, filling station, auto, automobile repair, auto service station, service station, etc. This database falls within a category of information EDR classifies as "High Risk Historical Records", or HRHR. EDR's HRHR effort presents unique and sometimes proprietary data about past sites and operations that typically create environmental concerns, but may not show up in current government records searches.

A review of the EDR Hist Auto list, as provided by EDR, has revealed that there are 2 EDR Hist Auto sites within approximately 0.125 miles of the target property.

Lower Elevation	Address	Direction / Distance	Map ID	Page
Not reported	7600 LAUREL CANYON	SE 0 - 1/8 (0.083 mi.)	B5	79
Not reported	7601 LAUREL CANYON	SE 0 - 1/8 (0.084 mi.)	B6	79

EDR Hist Cleaner: EDR has searched selected national collections of business directories and has collected listings of potential dry cleaner sites that were available to EDR researchers. EDR's review was limited to those categories of sources that might, in EDR's opinion, include dry cleaning establishments. The categories reviewed included, but were not limited to dry cleaners, cleaners, laundry, laundromat, cleaning/laundry, wash & dry etc. This database falls within a category of information EDR classifies as "High Risk Historical Records", or HRHR. EDR's HRHR effort presents unique and sometimes proprietary data about past sites and operations that typically create environmental concerns, but may not show up in current government records searches.

A review of the EDR Hist Cleaner list, as provided by EDR, has revealed that there are 3 EDR Hist Cleaner sites within approximately 0.125 miles of the target property.

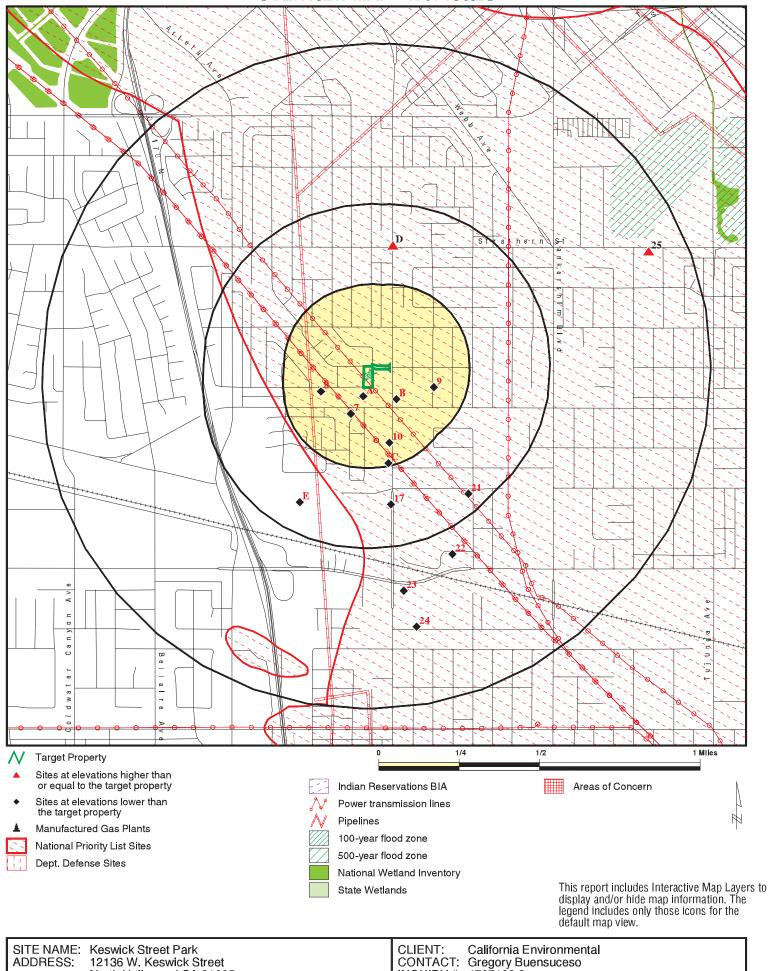
Lower Elevation	Address	Direction / Distance	Map ID	Page
Not reported	12109 SATICOY ST	S 0 - 1/8 (0.059 mi.)	A2	78
Not reported	12107 SATICOY ST	S 0 - 1/8 (0.060 mi.)	A3	78
Not reported	12120 SATICOY ST	S 0 - 1/8 (0.066 mi.)	A4	78

Due to poor or inadequate address information, the following sites were not mapped. Count: 1 records.

Site Name Database(s)

VALLEY REGION ES #7 SITE 14, 56400 ENVIROSTOR, SCH

OVERVIEW MAP - 4707196.2S



North Hollywood CA 91605

34.209905 / 118.397747

LAT/LONG:

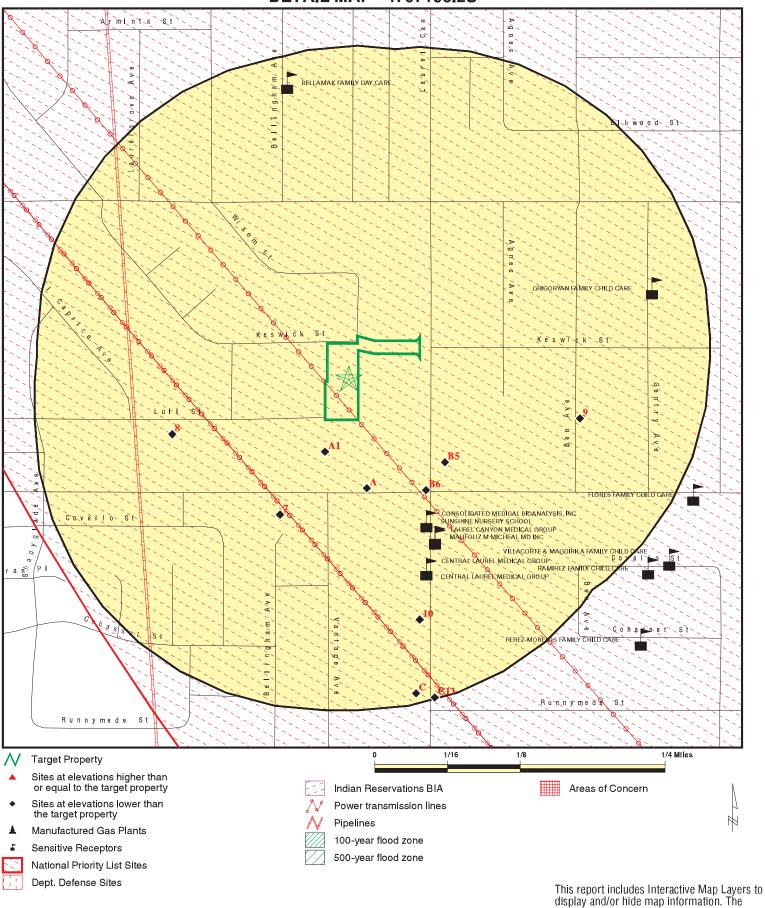
August 22, 2016 5:47 pm

Copyright © 2016 EDR, Inc. © 2015 TomTom Rel. 2015.

INQUIRY#: 4707196.2s

DATE:

DETAIL MAP - 4707196.2S



 SITE NAME:
 Keswick Street Park
 CLIENT:

 ADDRESS:
 12136 W. Keswick Street
 CONTACT:

 North Hollywood CA 91605
 INQUIRY #:

 LAT/LONG:
 34.209905 / 118.397747
 DATE:

display and/or hide map information. The legend includes only those icons for the default map view.

CLIENT: California Environmental CONTACT: Gregory Buensuceso

INQUIRY #: 4707196.2s DATE: August 22, 2016 5:48 pm

Database	Search Distance (Miles)	Target Property	< 1/8	1/8 - 1/4	1/4 - 1/2	1/2 - 1	> 1	Total Plotted	
STANDARD ENVIRONMEN	TAL RECORDS								
Federal NPL site list									
NPL Proposed NPL NPL LIENS	1.000 1.000 0.001		1 0 0	0 0 NR	0 0 NR	0 0 NR	NR NR NR	1 0 0	
Federal Delisted NPL sit	te list								
Delisted NPL	1.000		0	0	0	0	NR	0	
Federal CERCLIS list									
FEDERAL FACILITY SEMS	0.500 0.500		0 1	0 0	0 0	NR NR	NR NR	0 1	
Federal CERCLIS NFRA	P site list								
SEMS-ARCHIVE	0.500		0	0	0	NR	NR	0	
Federal RCRA CORRACTS facilities list									
CORRACTS	1.000		0	0	0	0	NR	0	
Federal RCRA non-COR	RACTS TSD f	acilities list							
RCRA-TSDF	0.500		0	0	0	NR	NR	0	
Federal RCRA generator	rs list								
RCRA-LQG RCRA-SQG RCRA-CESQG	0.250 0.250 0.250		1 0 0	1 1 0	NR NR NR	NR NR NR	NR NR NR	2 1 0	
Federal institutional controls / engineering controls registries									
LUCIS	0.500		0	0	0	NR	NR	0	
US ENG CONTROLS US INST CONTROL	0.500 0.500		1 1	0 0	0 0	NR NR	NR NR	1 1	
Federal ERNS list									
ERNS	0.001		0	NR	NR	NR	NR	0	
State- and tribal - equiva	alent NPL								
RESPONSE	1.000		0	0	0	0	NR	0	
State- and tribal - equivalent CERCLIS									
ENVIROSTOR	1.000		1	0	0	4	NR	5	
State and tribal landfill and/or solid waste disposal site lists									
SWF/LF	0.500		0	0	2	NR	NR	2	
State and tribal leaking	storage tank l	ists							
LUST	0.500		1	0	2	NR	NR	3	

Database	Search Distance (Miles)	Target Property	< 1/8	1/8 - 1/4	1/4 - 1/2	1/2 - 1	> 1	Total Plotted	
INDIAN LUST SLIC	0.500 0.500		0	0	0 2	NR NR	NR NR	0 2	
State and tribal registere	d storage tai	nk lists							
FEMA UST UST AST INDIAN UST	0.250 0.250 0.250 0.250		0 0 0 0	0 1 0 0	NR NR NR NR	NR NR NR NR	NR NR NR NR	0 1 0 0	
State and tribal voluntary	/ cleanup site	es							
VCP INDIAN VCP	0.500 0.500		0 0	0 0	0 0	NR NR	NR NR	0 0	
State and tribal Brownfie									
BROWNFIELDS	0.500		0	0	0	NR	NR	0	
ADDITIONAL ENVIRONMEN	TAL RECORD	<u>s</u>							
Local Brownfield lists									
US BROWNFIELDS	0.500		0	0	0	NR	NR	0	
Local Lists of Landfill / S Waste Disposal Sites	olid								
WMUDS/SWAT SWRCY HAULERS INDIAN ODI ODI DEBRIS REGION 9	0.500 0.500 0.001 0.500 0.500 0.500		0 0 0 0 0	0 0 NR 0 0	1 1 NR 0 0	NR NR NR NR NR	NR NR NR NR NR	1 1 0 0 0 0	
Local Lists of Hazardous waste / Contaminated Sites									
AOCONCERN US HIST CDL HIST Cal-Sites SCH CDL Toxic Pits US CDL	1.000 0.001 1.000 0.250 0.001 1.000 0.001		0 0 1 0 0 0	0 NR 0 0 NR 0 NR	0 NR 0 NR NR 0 NR	0 NR 0 NR NR 0 NR	NR NR NR NR NR NR	0 0 1 0 0 0	
Local Lists of Registered	l Storage Tar	nks							
SWEEPS UST HIST UST CA FID UST	0.250 0.250 0.250		1 0 1	1 1 1	NR NR NR	NR NR NR	NR NR NR	2 1 2	
Local Land Records									
LIENS LIENS 2 DEED	0.001 0.001 0.500		0 0 0	NR NR 0	NR NR 1	NR NR NR	NR NR NR	0 0 1	
Records of Emergency Release Reports									
HMIRS	0.001		0	NR	NR	NR	NR	0	

Database	Search Distance (Miles)	Target Property	< 1/8	1/8 - 1/4	1/4 - 1/2	<u>1/2 - 1</u>	<u>> 1</u>	Total Plotted
CHMIRS	0.001		0	NR	NR	NR	NR	0
LDS	0.001		0	NR	NR	NR	NR	0
MCS	0.001		0	NR	NR	NR	NR	0
SPILLS 90	0.001		0	NR	NR	NR	NR	0
Other Ascertainable Reco	ords							
RCRA NonGen / NLR	0.250		0	1	NR	NR	NR	1
FUDS	1.000		0	0	0	0	NR	0
DOD	1.000		0	0	0	0	NR	0
SCRD DRYCLEANERS	0.500		0	0	0	NR	NR	0
US FIN ASSUR	0.001		0	NR	NR	NR	NR	0
EPA WATCH LIST	0.001		0	NR	NR	NR	NR	0
2020 COR ACTION	0.250		0	0	NR	NR	NR	0
TSCA	0.001		0	NR	NR	NR	NR	0
TRIS	0.001		0	NR	NR	NR	NR	0
SSTS	0.001		0	NR	NR	NR	NR	0
ROD	1.000		1	0	0	0	NR	1
RMP	0.001		0	NR NR	NR NR	NR NR	NR	0
RAATS PRP	0.001 0.001		0 1	NR NR	NR NR	NR NR	NR NR	0 1
PADS	0.001		0	NR	NR	NR	NR	0
ICIS	0.001		1	NR	NR	NR	NR	1
FTTS	0.001		Ó	NR	NR	NR	NR	Ö
MLTS	0.001		Ö	NR	NR	NR	NR	0
COAL ASH DOE	0.001		Ö	NR	NR	NR	NR	Ö
COAL ASH EPA	0.500		Ö	0	0	NR	NR	Ö
PCB TRANSFORMER	0.001		0	NR	NR	NR	NR	0
RADINFO	0.001		0	NR	NR	NR	NR	0
HIST FTTS	0.001		0	NR	NR	NR	NR	0
DOT OPS	0.001		0	NR	NR	NR	NR	0
CONSENT	1.000		1	0	0	0	NR	1
INDIAN RESERV	0.001		0	NR	NR	NR	NR	0
FUSRAP	1.000		0	0	0	0	NR	0
UMTRA	0.500		0	0	0	NR	NR	0
LEAD SMELTERS	0.001		0	NR	NR	NR	NR	0
US AIRS US MINES	0.001		0	NR	NR NR	NR NR	NR	0
FINDS	0.250 0.001		0 1	0 NR	NR NR	NR NR	NR NR	0 1
UXO	1.000		0	0	0	0	NR	0
DOCKET HWC	0.001		0	NR	NR	NR	NR	0
CA BOND EXP. PLAN	1.000		0	0	0	0	NR	0
Cortese	0.500		1	Ő	ő	NR	NR	1
CUPA Listings	0.250		0	Ö	NR	NR	NR	Ô
DRYCLEANERS	0.250		0	0	NR	NR	NR	0
EMI	0.001		0	NR	NR	NR	NR	0
ENF	0.001		0	NR	NR	NR	NR	0
Financial Assurance	0.001		0	NR	NR	NR	NR	0
HAZNET	0.001		0	NR	NR	NR	NR	0
HIST CORTESE	0.500		1	0	1	NR	NR	2
LOS ANGELES CO. HMS	0.001		0	NR	NR	NR	NR	0
HWP	1.000		0	0	0	1	NR	1

	Search Distance	Target						Total
Database	(Miles)	Property	< 1/8	1/8 - 1/4	1/4 - 1/2	1/2 - 1	> 1	Plotted
HWT	0.250		0	0	NR	NR	NR	0
MINES	0.001		0	NR	NR	NR	NR	ő
MWMP	0.250		Ö	0	NR	NR	NR	Ö
NPDES	0.001		0	NR	NR	NR	NR	0
PEST LIC	0.001		0	NR	NR	NR	NR	0
PROC	0.500		0	0	0	NR	NR	0
Notify 65	1.000		0	0	0	0	NR	0
LA Co. Site Mitigation	0.001		0	NR	NR	NR	NR	0
UIC	0.001		0	NR	NR	NR	NR	0
WASTEWATER PITS	0.500		0	0	0	NR	NR	0
WDS	0.001		0	NR	NR	NR	NR	0
WIP	0.250		0	1	NR	NR	NR	1
ECHO	0.001		1	NR	NR	NR	NR	1
FUELS PROGRAM	0.250		0	0	NR	NR	NR	0
EDR HIGH RISK HISTORICA	AL RECORDS							
EDR Exclusive Records								
EDR MGP	1.000		0	0	0	0	NR	0
EDR Hist Auto	0.125		2	NR	NR	NR	NR	2
EDR Hist Cleaner	0.125		3	NR	NR	NR	NR	3
EDR RECOVERED GOVERNMENT ARCHIVES								
Exclusive Recovered Govt. Archives								
RGA LF	0.001		0	NR	NR	NR	NR	0
RGA LUST	0.001		0	NR	NR	NR	NR	0
- Totals		0	23	8	10	5	0	46

NOTES:

TP = Target Property

NR = Not Requested at this Search Distance

Sites may be listed in more than one database

MAP FINDINGS Map ID

Direction Distance

1 ft.

EDR ID Number Elevation Site Database(s) **EPA ID Number**

NPL SAN FERNANDO VALLEY (AREA 1) Region NORTH HOLLYWOOD WELLFIELD AREA

< 1/8

NORTH HOLLYWOOD, CA 91601

US ENG CONTROLS US INST CONTROL ENVIROSTOR HIST Cal-Sites ROD **PRP** ICIS CONSENT **FINDS** Cortese **ECHO**

SEMS

1000709322

CAD980894893

NPL:

EPA ID: CAD980894893

Cerclis ID: 902251 EPA Region: 9 Federal: Ν

Final Date: 1986-06-10 00:00:00 Site Score: 42.2400000000000002 34.18999999999998 Latitude:

Longitude: -118.3514

Category Details:

NPL Status: Currently on the Final NPL Category Description: Depth To Aquifer-<= 10 Feet

Category Value:

NPL Status: Currently on the Final NPL

Category Description: Distance To Nearest Population-> 0 And <= 1/4 Mile

Category Value: 10

Site Details:

Site Name: SAN FERNANDO VALLEY (AREA 1)

Site Status: Final Site Zip: 91601

Site City: NORTH HOLLYWOOD

Site State: CA Federal Site: No

LOS ANGELES Site County:

EPA Region: 09 Date Proposed: 10/15/84 Date Deleted: Not reported 06/10/86 Date Finalized:

Substance Details:

NPL Status: Currently on the Final NPL

Substance ID: Not reported Not reported Substance: Not reported CAS #: Pathway: Not reported Scoring: Not reported

NPL Status: Currently on the Final NPL

U044 Substance ID:

CHLOROFORM Substance:

CAS #: 67-66-3 Map ID MAP FINDINGS

Direction Distance Elevation

Site Database(s) EPA ID Number

SAN FERNANDO VALLEY (AREA 1) (Continued)

1000709322

EDR ID Number

Pathway: GROUND WATER PATHWAY

Scoring: 4

NPL Status: Currently on the Final NPL

Substance ID: U210

Substance: TETRACHLOROETHENE

CAS #: 127-18-4

Pathway: GROUND WATER PATHWAY

Scoring: 2

NPL Status: Currently on the Final NPL

Substance ID: U211

Substance: CARBON TETRACHLORIDE

CAS #: 56-23-5

Pathway: GROUND WATER PATHWAY

Scoring:

NPL Status: Currently on the Final NPL

Substance ID: U228

Substance: TRICHLOROETHYLENE (TCE)

CAS #: 79-01-6

Pathway: GROUND WATER PATHWAY

Scoring: 2

Summary Details:

Conditions at proposal October 15, 1984): San Fernando Valley Area I) is an area of contaminated ground water in the vicinity of the North Hollywood section of the City of Los Angeles, Los Angeles County, California. This area is part of the San Fernando Valley Basin, a natural underground reservoir that represents an important source of drinking water for at least 3 million people in the Los Angeles metropolitan area. The contaminated ground water, which underlies an area of approximately 5,156 acres, contains trichloroethylene TCE) and perchloroethylene PCE), and to a lesser extent, carbon tetrachloride and chloroform, according to analyses conducted by the California Department of Health Services, as well as numerous local government agencies. The State s recommended drinking water guideline for TCE and PCE 5 and 4 parts per billion respectively) are exceeded in a number of public wells in this area. To alleviate this contamination, wells are eithertaken out of service or blended with water from clean sources to ensure that the public receives water with TCE/PCE concentrations below the State s guidelines. Status June 10, 1986): EPA and the Los Angeles Department of Water and Power are entering into a cooperative agreement for a remedial investigation of the San Fernando Valley Basin and a feasibility study targeted at Area 1, the most contaminated area. The RI is scheduled to begin in early 1986.

Site Status Details:

NPL Status: Final
Proposed Date: 10/15/1984
Final Date: 06/10/1986
Deleted Date: Not reported

Narratives Details:

NPL Name: SAN FERNANDO VALLEY (AREA 1)

City: NORTH HOLLYWOOD

State: CA

Map ID MAP FINDINGS

Direction Distance

Elevation Site Database(s) EPA ID Number

SAN FERNANDO VALLEY (AREA 1) (Continued)

1000709322

EDR ID Number

SEMS:

 Site ID:
 902251

 EPA ID:
 CAD980894893

Federal Facility: N

NPL: Currently on the Final NPL

Non NPL Status: Not reported

Following information was gathered from the prior CERCLIS update completed in 10/2013:

 Site ID:
 0902251

 EPA ID:
 CAD980894893

 Facility County:
 LOS ANGELES

Short Name: SAN FERNANDO VALLEY (AREA

 Congressional District:
 28

 IFMS ID:
 0959

 SMSA Number:
 4480

 USGC Hydro Unit:
 18070105

Federal Facility: Not a Federal Facility

DMNSN Number: 9336.00000

Site Orphan Flag: N

RCRA ID: Not reported USGS Quadrangle: Not reported Site Init By Prog: Not reported NFRAP Flag: Not reported Parent ID: Not reported

RST Code: I
EPA Region: 09
Classification: Wells
Site Settings Code: UR

NPL Status: Currently on the Final NPL

DMNSN Unit Code: **ACRE** RBRAC Code: Not reported RResp Fed Agency Code: Not reported Non NPL Status: Not reported Non NPL Status Date: // Site Fips Code: 06037 CC Concurrence Date: 11 CC Concurrence FY: Not reported

CC Concurrence FY: Not reported Alias EPA ID: Not reported Site FUDS Flag: Not reported

CERCLIS Site Contact Name(s):

 Contact ID:
 13002702.00000

 Contact Name:
 Zizi Searles

 Contact Tel:
 (415) 972-3178

Contact Title: Remedial Project Manager (RPM)

Contact Email: Not reported

 Contact ID:
 13003854.00000

 Contact Name:
 Leslie Ramirez

 Contact Tel:
 (415) 972-3978

Contact Title: Site Assessment Manager (SAM)

Contact Email: Not reported

 Contact ID:
 13003858.00000

 Contact Name:
 Sharon Murray

 Contact Tel:
 (415) 972-4250

Map ID MAP FINDINGS

Direction Distance

EDR ID Number Elevation Site Database(s) **EPA ID Number**

SAN FERNANDO VALLEY (AREA 1) (Continued)

1000709322

Contact Title: Site Assessment Manager (SAM)

Contact Email: Not reported

Contact ID: 13004003.00000 Contact Name: Carl Brickner Contact Tel: Not reported

Contact Title: Site Assessment Manager (SAM)

Contact Email: Not reported

Contact ID: 13002904.00000 Contact Name: Lisa Hanusiak Contact Tel: (415) 972-3152

Contact Title: Remedial Project Manager (RPM)

Contact Email: Not reported

Contact ID: 13002785.00000 Contact Name: Kelly Manheimer (415) 972-3290 Contact Tel:

Contact Title: Remedial Project Manager (RPM)

Contact Email: Not reported

Contact ID: 13004928.00000 Contact Name: Jamev Watt Contact Tel: (415) 972-3175

Contact Title: Remedial Project Manager (RPM)

Contact Email: Not reported

CERCLIS Site Alias Name(s):

Alias ID: 101

Alias Name: SAN FERNANDO VALLEY- N HOLLYWOOD WELLFLD

Alias Address: Not reported

NORTH HOLLYWOOD & BURBANK, CA 91600

Alias ID:

NORTH HOLLYWOOD OPERABLE UNIT Alias Name:

Alias Address: Not reported CA Alias ID: 301

Alias Name: **BURBANK OPERABLE UNIT**

Alias Address: Not reported

CA

Alias ID: 302

Alias Name: SAN FERNANDO VALLEY (AREA 1) Alias Address: NORTH HOLLYWOOD WELLFIELD AREA

NORTH HOLLYWOOD, CA 91601

Alias ID: 303

SAN FERNANDO VALLEY (AREA 1) Alias Name: Alias Address: NORTH HOLLYWOOD WELLFIELD AREA

LOS ANGELES, CA 91601

Alias ID: 201 Alias ID: 301

Alias Comments: OPERABLE UNIT 1* BURBANK WELL FIELD IN VICINITY OF BURBANK AIRPORT &

FACILITY.

OPERABLE UNIT 2.

BURBANK/LOCKHEED OPERABLE UNIT.

Site Description: The North Hollywood-Burbank Well Field is located within the North Hollywood

National Priorities List (NPL) Site, which is one of four NPL sites in the San Fernando Valley. It is also located in the San Fernando Valley Groundwater

Site

MAP FINDINGS

Database(s)

SAN FERNANDO VALLEY (AREA 1) (Continued)

1000709322

EDR ID Number

EPA ID Number

Basin. The sites were proposed for inclusion on the NPL because of the discovery of trichloroethylene and other volatile organic contaminants (VOCs) in the groundwater. The San Fernando Valley Groundwater Basin comprises 112,000 acres of valley fill situated among the Coastal Ranges within the Los Angeles metropolitan area. The area is used for residential, commercial, and industrial purposes. Groundwater from the basin is distributed by various municipalities and water districts to the residents of the metropolitan area. The Los Angeles Department of Water and Power (DWP) operates the North Hollywood-Burbank Well Field to provide drinking water to the residents of the City of Los Angeles, located to the south of the San Fernando Valley. The San Fernando Groundwater Basin can provide drinking water for approximately 500,000 people residing in the San Fernando Valley and Los Angeles. In times of water shortages, the groundwater shortage can be drawn upon to supply about one million people. It is also an important source of water for the Cities of Burbank, Glendale, and San Fernando. The North Hollywood Operable Unit (NHOU) is one of two geographically-defined operable units within the San Fernando Valley (SFV) (Area 1) Superfund Site. The NHOU comprises approximately 4 square miles of contaminated groundwater underlying an area of mixed industrial, commercial, and residential land use in the community of North Hollywood (a district of the City of Los Angeles). The NHOU is approximately 15 miles north of downtown Los Angeles and immediately west of the City of Burbank, and has approximate Site boundaries of Sun Valley and Interstate 5 to the north. State Highway 170 and Lankershim Boulevard to the west, the Burbank Airport to the east, and Burbank Boulevard to the south. The EPA is the lead agency for the current and planned future groundwater remedial activities at the NHOU. The EPA's response activities at the NHOU are and have been conducted under the authority established in the federal Superfund law, the Comprehensive Environmental Response, Compensation, and Liability Act (CERCLA), as amended, 42 U.S.C. Section 9601 et seq. The lead state agency is the California Department of Toxic Substances Control (DTSC). The Los Angeles Regional Water Quality Control Board (RWQCB) has provided and continues to provide substantial support, particularly with the investigation and cleanup of sources of contamination in the SFV. The expected source of cleanup monies for the NHOU is an enforcement settlement with the Potentially Responsible Parties (PRPs). Prior to World War II, most land in the SFV was occupied by farms, orchards, and ranchland. By 1949, after the war, nearly all the land in Burbank and North Hollywood was occupied by housing developments, industrial facilities, retail establishments, and the Burbank Airport. Accompanying these land use changes in the 1940s was a substantial increase in population and groundwater withdrawals from the SFV. In the 1950s, the North Hollywood, Erwin, Whitnall, and Verdugo Well Fields were constructed by the Los Angeles Department of Water and Power (LADWP) in the North Hollywood area to meet the increasing demand for water. In 1968, groundwater withdrawals from the SFV were reduced to achieve "safe yield" from the basin, and more surface water was imported to the basin from external sources. In 1979, industrial contamination was found in groundwater in the San Gabriel Valley (to the east of the SFV), prompting the California Department of Public Health (CDPH; formerly the California Department of Health Services) to request that all major water providers in the region, including those in the SFV, sample and analyze groundwater for potential industrial contaminants. Trichloroethylene (TCE) and tetrachloroethylene (PCE) were consistently detected in a large number of production wells in the SFV at concentrations greater than Federal and State Maximum Contaminant Levels (MCLs) for drinking water. TCE and PCE were widely used in the San Fernando Valley starting in the 1940s for dry cleaning and for degreasing machinery. Disposal was not well regulated at that time, and releases volatile organic compound (VOC)-contaminated groundwater that extends from the NHOU to the southeast. To replace wells within the NHOU

Site

MAP FINDINGS

Database(s)

EDR ID Number EPA ID Number

SAN FERNANDO VALLEY (AREA 1) (Continued)

1000709322

area contaminated by TCE and PCE, and to provide more operational flexibility for groundwater recharge and pumping in the SFV, LADWP constructed the Rinaldi-Toluca Well Field in 1988 and 1989, and the Tujunga Well Field in 1993. Based on the significant levels of groundwater contamination present in the SFV and the impact of that contamination on numerous municipal water supply wells, EPA added four SFV Sites to the National Priorities List (NPL) in 1986 and defined them as areas of regional groundwater contamination. Three of the four Sites (Areas 1, 2 and 4) are contiguous areas within whose boundaries are well fields that serve the water supply systems for the cities of Los Angeles, Burbank and Glendale. There is a large, continuous plume of groundwater contamination that runs through these three Sites. The fourth Site, Area 3, lies in the Verdugo basin, a geographically separate area of the eastern San Fernando Valley. In the SFV Area 1 Site, located at the upgradient end of the contaminated groundwater plume, the selection and implementation of the initial interim remedy - the Existing NHOU Extraction and Treatment System for the LADWP's North Hollywood well field was given fast-track status because of the potential for contamination to spread to other well fields and areas of uncontaminated groundwater. In 1986, LADWP completed the Operable Unit Feasibility Study for the North Hollywood Well Field Area of the North Hollywood-Burbank NPL Site, which was the basis for selection and implementation of the Existing NHOU Extraction and Treatment System. The 1987 Record of Decision (ROD) for the Site selected the Existing NHOU Extraction and Treatment System as an interim groundwater containment remedy. In 1989. LADWP constructed the Existing NHOU Extraction and Treatment System with financial support from EPA. The Existing NHOU Extraction and Treatment System consists of eight groundwater extraction wells (NHE-1 through NHE-8), an air-stripping treatment system to remove VOCs from the extracted groundwater, activated carbon filters to remove VOCs from the air stream, and ancillary equipment. The treated groundwater is discharged into an LADWP blending facility where it is combined with water from other sources before entering the LADWP water supply system. The Existing NHOU Extraction and Treatment System commenced operation in December 1989 and remains in operation today. In 1989, EPA issued a ROD for the Burbank OU (BOU) of the SFV Area 1 Site. That ROD also selected an interim remedy (containment) for the VOC-contaminated groundwater within the Burbank area, where ten of the city's water supply wells had been shut down due to contamination. The BOU remedy, which provides treated water for the City of Burbank's water supply system, began operation in 1996 and remains in operation to this day. OU01 1991 ESD: In June 1986, the United States Environmental Protection Agency (EPA) evaluated the threat posed by a number of well fields within the San Fernando and Verdugo Groundwater Basins, and designated them as National Priorities List (NPL) hazardous substance sites. Industrial chemicals had been detected in groundwater from these areas. Although four sites in the basin were listed on the NPL, EPA and DWP are managing the investigation of the four sites and the adjacent area as a single project consistent with the Comprehensive Environmental Response, Compensation and Liability Act (CERCLA) Section 104(d)(4). The San Fernando Valley Groundwater Basin (SFVGB) has historically been, and continues to be, an important source of drinking water for the Los Angeles metropolitan area, including the unincorporated area of La Cresenta, and the cities of Burbank, Glendale, and San Fernando. The groundwater basin provides these communities with enough water to serve approximately 600,000 residents. Groundwater from the SFVGB is used for residential, commercial, and industrial purposes, and is especially important during years of drought. The groundwater that has become contaminated is difficult to replace. The current water supply from surface water may not always be available in the future because of periodic drought conditions and state and federal water rights issues. The Burbank Operable Unit (OU) was developed to address the areal extent of groundwater

Site

MAP FINDINGS

Datab

EDR ID Number Database(s) EPA ID Number

SAN FERNANDO VALLEY (AREA 1) (Continued)

1000709322

contamination that is presently generally located in the area of the Burbank Well Field and including any areas to which the groundwater contamination migrates. The Site is part of the SFV Area 1 (North Hollywood) NPL site and includes an area beyond that originally designated as SFV Area 1. The City of Burbank's production wells have been shut down because the water they produce contained trichloroethylene (TCE) and perchloroethylene (PCE) in concentrations exceeding state and federal maximum contaminant levels (MCLs). Consequently, the City of Burbank now purchases 100 percent of its water, which is imported supply, from the Metropolitan Water District of Southern California (MWD). On June 30, 1989, the U.S. Environmental Protection Agency (EPA) signed a Record of Decision (ROD) for the San Fernando Valley (SFV) Area 1 - Burbank Operable Unit (Burbank OU). The Burbank OU is the second OU, but is named OU03 at the SFV Area 1 NPL site. The purpose of this Explanation of Significant Differences (ESD) is to explain the significant differences between the interim remedial action originally selected in the 1989 ROD and the interim remedy which will be implemented at the Site. EPA is issuing this ESD in order to take into account technical data received after the ROD was signed in June of 1989 and to clarify any ambiguities regarding the selected remedy. An Explanation of Significant Differences addressing OU01 the San Fernando Site was completed in November, 1990. Operable Unit 3: The following gives a brief background of the Burbank Operable unit (OU) and a short summary of the remedy selected in the Record of Decision (ROD) and modified by Explanation of Significant Differences (ESD) 1. Further background information can be found in the ROD (dated June 30, 1989), and in ESD1 (dated November 20, 1990), as well as in other documents in the Burbank OU Administrative Record. In June 1986, the U.S. Environmental Protection Agency (EPA) evaluated the threat posed by groundwater contamination at a number of water supply wellfields within the San Fernando Valley and Verdugo groundwater basins. The chief contaminants of concern are trichloroethylene (TCE) and perchloroethylene (PCE). As a result of its investigation, EPA designated four wellfield areas as National Priorities List (NPL) sites. EPA is managing the four sites as a single project consistent with the Comprehensive Environmental Response, Compensation, and Liability Act (CERCLA) Section 104(d)(4). The San Fernando Valley Groundwater Basin has historically been an important source of drinking water for the Los Angeles metropolitan area, including the City of Burbank. The groundwater basin provides enough water to serve approximately 600,000 residents. Groundwater extracted from the basin is especially important during years of drought. Due to contamination by volatile organic chemicals (VOC), including TCE and PCE, beneficial use of the groundwater resource has been partially lost. Surface water supplies have replaced the lost resource, but are costly, and may not be available in the future due to periodic drought conditions and the potential for changing water rights policy. The Burbank OU is located within the San Fernando Valley groundwater basin and encompasses wellfields which were operated by the City of Burbank prior to being shut down as a result of contamination. The Burbank OU was specifically developed to address this areal extent of groundwater contamination. The City of Burbank's production wells have been shut down since the early 1980s because of the presence of TCE and PCE in concentrations exceeding federal and state Maximum Contaminant Levels (MCL). Consequently, the city purchases close to one hundred percent of its water from the Metropolitan Water District of Southern California, which supplies surface water imported from outside the San Fernando basin. (The city does operate a granular activated carbon groundwater extraction and treatment plant during parts of the year, but the contribution of this plant toward meeting the overall water demand is small). On June 30, 1989, EPA signed a Record of Decision (ROD) for the San Fernando Valley Area 1 Superfund Site, Burbank Operable Unit OU, On November 21, 1990, EPA signed an Explanation of Significant Differences (ESD1)

Site

MAP FINDINGS

Database(s)

EDR ID Number EPA ID Number

SAN FERNANDO VALLEY (AREA 1) (Continued)

1000709322

modifying the interim remedial action selected in the ROD. A second ESD addressing the Burbank Operable Unit (Operable Unit 3) at the San Fernando Valley (Area 1) site was completed in February 1997. In December 1992, a remedial investigation (RI) for the SFV groundwater basin, including installation and subsequent regular monitoring of 84 groundwater wells, was completed under a cooperative agreement between EPA and the LADWP. The RI was conducted to evaluate the groundwater quality throughout the SFV basin and assist in identifying the best treatment method(s) and optimal locations to install groundwater treatment systems to address the SFV groundwater contamination EPA listed the SFV Sites as groundwater only, with the intent to focus on addressing the regional groundwater contamination, with an agreement with the state agencies to address the sources. From the late 1980s to late 1990s, EPA provided funds to RWQCB to conduct assessments of facilities in the SFV to determine the extent of solvent usage and to assess past and current chemical handling, storage, and disposal practices. These investigations were conducted pursuant to RWQCB's Well Investigation Program and resulted in source remediation activities under RWQCB oversight at several facilities within the SFV, including two within the NHOU. Source investigations and remediation activities are currently in progress under the lead of RWQCB and DTSC. In 1993, 1998, 2003, and 2008, EPA conducted five-year reviews (as required by CERCLA) to evaluate the protectiveness of the NHOU interim remedy. The Third NHOU Five-Year Review reported that the TCE and PCE groundwater plume that the remedy was designed to capture was migrating vertically and laterally beyond the remedy's zone of hydraulic control. This conclusion was based largely on EPA's evaluation of the current NHOU groundwater conditions and LADWP findings in the Draft Evaluation of the North Hollywood Operable Unit and Options to Enhance Its Effectiveness. The Final Evaluation of the North Hollywood Operable Unit and Options to Enhance Its Effectiveness also raised concerns regarding detections of total chromium and hexavalent chromium in extraction well NHE-2 of the NHOU interim remedy. Well NHE-2 is located just a short distance from the former Bendix facility, one of the major VOC sources in the NHOU. In July 2006, after a year of unusually high rainfall and rising groundwater levels in the SFV, the total chromium concentration detected at NHOU extraction well NHE-2 began to increase. Chromium was used in the metal plating and aerospace industry (metal fabrication), as well as for corrosion inhibition in industrial cooling towers, from the 1940s through the 1980s. It was also used extensively at the former Bendix facility. In 2007, the elevated concentrations of chromium at well NHE-2 caused total chromium concentrations in the combined NHOU treatment system effluent to exceed 30 micrograms per liter (ug/L) (60 percent of the state MCL). As a result, CDPH advised LADWP to shut down well NHE-2 or divert the water produced by the well to a nonpotable use. Chromium concentrations at this well have subsequently ranged from approximately 280 to 440 ug/L. In addition, 1, 4-dioxane was detected at well NHE-2 during 2007 and 2008 at concentrations ranging from 4 to 7 ug/L. There is no MCL for 1, 4-dioxane, but the CDPH notification level for 1, 4-dioxane is 3 ug/L. Extraction well NHE-2 remained shut down until September 2008, when the installation of a wellhead VOC treatment unit and modification of the discharge piping were completed, which allowed this well to return to service. The NHE-2 effluent, which still contains elevated levels of chromium, is currently discharged to the Los Angeles Bureau of Sanitation sewer system. This work was conducted by Honeywell International (a corporate successor to Bendix) as an interim measure, pursuant to a Cleanup and Abatement Order (CAO) from RWQCB that requires Honeywell to clean up the chromium contamination and to restore lost water caused by the shut down of well NHE-2. A long-term wellhead treatment system for well NHE-2, including treatment for chromium and, if necessary, 1,4-dioxane, to meet drinking water standards is expected to be implemented pursuant to the RWQCB

Map ID Direction Distance Elevation

Site

MAP FINDINGS

Database(s)

SAN FERNANDO VALLEY (AREA 1) (Continued)

1000709322

EDR ID Number

EPA ID Number

CAO prior to the implementation of the NHOU Second Interim Remedy. Following construction and start up of the Existing NHOU Extraction and Treatment System, EPA issued general and special notice letters to PRPs. In 1996 and 1997, EPA reached two separate settlements with PRPs in which the settling parties agreed to pay EPA's past costs and fund operation of the Existing NHOU Extraction and Treatment System for the remainder of its fifteen-year term. In 2008, when the funds collected pursuant to the 1996 and 1997 settlements were close to being exhausted, EPA entered into an administrative order on consent with a number of parties from 1996 and 1997 settlements and issued a unilateral administrative order to the remaining viable parties in order to secure funding to continue operating the Existing NHOU Extraction and Treatment System until the Second Interim Remedy is constructed and operational. In preparation for the selection and implementation of the Second Interim Remedy, EPA has conducted additional PRP search activity. The RWQCB has issued CAOs to two parties in the NHOU. In December 1987, Lockheed was issued a CAO directing it to remediate contaminated soil and groundwater at Plant B-1 (in the BOU) and to complete a comprehensive Site assessment at all of Lockheed's other Burbank Airport facilities, including Plants B5 and C1 (in the NHOU), to determine the sources and extent of soil and groundwater contamination. The RWQCB issued a CAO in February 2003 to Honeywell International, Inc., for VOC and chromium contamination in groundwater at the former Bendix facility in North Hollywood. This CAO was amended in April 2007 to include investigation and mitigation of emerging contaminants at the former Bendix facility and to address elevated chromium concentrations at NHOU extraction well NHE-2. The land use in the SFV Area 1 Site, including the NHOU, consists of mixed residential, industrial, and commercial use. The SFV is fully developed and land uses in the NHOU are not expected to change significantly in the next 20 years or longer. The SFV groundwater basin is an important source of drinking water for the Los Angeles metropolitan area, including the cities of Los Angeles, Glendale, Burbank, and San Fernando. The SFV is located in the Upper Los Angeles River Area (ULARA), which is under adjudicated water rights regulated by the ULARA Watermaster. Through court action in 1975, the City of Los Angeles was granted rights to all groundwater in the San Fernando Basin that is derived from precipitation within ULARA. There are a number of production well fields in the eastern SFV, including six LADWP well fields located in or near the NHOU. The output from the existing NHOU remedy accounts for approximately 1 to 2 percent of LADWP's total extraction from the SFV groundwater basin. The need for drinking water development in the eastern SFV, including the NHOU, is expected to increase over the next 20 years as restrictions on importing water to Southern California increase and imported water becomes more expensive. An Interim ROD addressing Operable Unit 4 was completed in September 2009.

CERCLIS Assessment History:

Action Code: 001

Action: DISCOVERY

Date Started: //
Date Completed: 12/01/83
Priority Level: Not reported
Operable Unit: SITEWIDE

Primary Responsibility: State, Fund Financed

Planning Status: Not reported Urgency Indicator: Not reported Action Anomaly: Not reported

Action Code: 001

Direction Distance

Elevation Site Database(s) EPA ID Number

SAN FERNANDO VALLEY (AREA 1) (Continued)

1000709322

EDR ID Number

Action: HAZARD RANKING SYSTEM PACKAGE

Date Started: / /
Date Completed: 04/01/84
Priority Level: Not reported
Operable Unit: SITEWIDE

Primary Responsibility: State, Fund Financed

Planning Status: Not reported Urgency Indicator: Not reported Action Anomaly: Not reported

Action Code: 001

Action: SITE INSPECTION

Date Started: / /
Date Completed: 04/01/84

Priority Level: Higher priority for further assessment

Operable Unit: SITEWIDE

Primary Responsibility: State, Fund Financed

Planning Status: Not reported Urgency Indicator: Not reported Action Anomaly: Not reported

Action Code: 001

Action: PRELIMINARY ASSESSMENT

Date Started: / /

Date Completed: 04/01/84

Priority Level: Higher priority for further assessment

Operable Unit: SITEWIDE

Primary Responsibility: State, Fund Financed

Planning Status: Not reported Urgency Indicator: Not reported Action Anomaly: Not reported

Action Code: 001

Action: PROPOSAL TO NATIONAL PRIORITIES LIST

Date Started: / /
Date Completed: 10/15/84
Priority Level: Not reported
Operable Unit: SITEWIDE

Primary Responsibility: EPA Fund-Financed Planning Status: Not reported

Urgency Indicator: Not reported Action Anomaly: Not reported

Action Code: 001

Action: NATIONAL PRIORITIES LIST RESPONSIBLE PARTY SEARCH

Date Started: 09/30/84
Date Completed: 08/15/85
Priority Level: Not reported
Operable Unit: SITEWIDE

Primary Responsibility: Federal Enforcement

Planning Status: Not reported Urgency Indicator: Not reported Action Anomaly: Not reported

Direction Distance

Elevation Site Database(s) EPA ID Number

SAN FERNANDO VALLEY (AREA 1) (Continued)

1000709322

EDR ID Number

Action Code: 001

Action: FINAL LISTING ON NATIONAL PRIORITIES LIST

Date Started: / /

Date Completed: 06/10/86
Priority Level: Not reported
Operable Unit: SITEWIDE
Primary Responsibility: EPA Fund-Financed

Planning Status: Not reported Urgency Indicator: Not reported Action Anomaly: Not reported

Action Code: 001

Action: COMBINED REMEDIAL INVESTIGATION/FEASIBILITY STUDY

Date Started: 08/16/85
Date Completed: 09/24/87
Priority Level: Not reported

Operable Unit: NORTH HOLLYWOOD Primary Responsibility: State, Fund Financed

Planning Status: Primary
Urgency Indicator: Not reported
Action Anomaly: Not reported

Action Code: 001

Action: REMEDIAL DESIGN

Date Started: 04/01/87
Date Completed: 09/24/87
Priority Level: Not reported

Operable Unit: NORTH HOLLYWOOD
Primary Responsibility: State, Fund Financed

Planning Status: Primary
Urgency Indicator: Not reported
Action Anomaly: Not reported

Action Code: 003

Action: RECORD OF DECISION

Date Started: / /
Date Completed: 09/24/87
Priority Level: Not reported

Operable Unit: NORTH HOLLYWOOD
Primary Responsibility: EPA Fund-Financed

Planning Status: Primary
Urgency Indicator: Not reported
Action Anomaly: Not reported

Action Code: 003

Action: Notice Letters Issued

Date Started:

Date Completed: 08/24/88
Priority Level: Not reported
Operable Unit: SITEWIDE

Primary Responsibility: EPA Fund-Financed
Planning Status: Not reported
Urgency Indicator: Not reported
Action Anomaly: Not reported

Direction Distance

Elevation Site Database(s) EPA ID Number

SAN FERNANDO VALLEY (AREA 1) (Continued)

1000709322

EDR ID Number

Action Code: 002

Action: Notice Letters Issued

Date Started: / /
Date Completed: 04/13/89
Priority Level: Not reported
Operable Unit: SITEWIDE

Primary Responsibility: EPA Fund-Financed Planning Status: Not reported Urgency Indicator: Not reported Action Anomaly: Not reported

Action Code: 003

Action: COMBINED REMEDIAL INVESTIGATION/FEASIBILITY STUDY

Date Started: 01/15/88
Date Completed: 06/30/89
Priority Level: Not reported
Operable Unit: BURBANK

Primary Responsibility: State, Fund Financed

Planning Status: Primary
Urgency Indicator: Not reported
Action Anomaly: Not reported

Action Code: 001

Action: Special Notice Issued

Date Started: / /

Date Completed: 06/30/89
Priority Level: Not reported
Operable Unit: SITEWIDE

Primary Responsibility: Federal Enforcement
Planning Status: Not reported
Urgency Indicator: Not reported
Action Anomaly: Not reported

Action Code: 002

Action: RECORD OF DECISION

Date Started: / /
Date Completed: 06/30/89
Priority Level: Not reported
Operable Unit: BURBANK

Primary Responsibility: EPA Fund-Financed

Planning Status: Primary
Urgency Indicator: Not reported
Action Anomaly: Not reported

Action Code: 002

Action: Special Notice Issued

Date Started: /

Date Completed: 05/04/90
Priority Level: Not reported
Operable Unit: SITEWIDE

Primary Responsibility: Federal Enforcement

Planning Status: Not reported Urgency Indicator: Not reported Action Anomaly: Not reported

Direction Distance Elevation

ation Site Database(s) EPA ID Number

SAN FERNANDO VALLEY (AREA 1) (Continued)

1000709322

EDR ID Number

Action Code: 001

Action: REMOVAL ASSESSMENT

Date Started: 08/29/90
Date Completed: 08/29/90
Priority Level: Not reported
Operable Unit: BURBANK

Primary Responsibility: EPA Fund-Financed

Planning Status: Primary
Urgency Indicator: Not reported
Action Anomaly: Not reported

Action Code: 001

Action: UNILATERAL ADMIN ORDER

Date Started: / /
Date Completed: 08/30/90
Priority Level: Not reported
Operable Unit: SITEWIDE

Primary Responsibility: Federal Enforcement

Planning Status: Primary
Urgency Indicator: Not reported
Action Anomaly: Not reported

Action Code: 001

Action: Notice Letters Issued

Date Started: / /

Date Completed: 08/30/90
Priority Level: Not reported
Operable Unit: SITEWIDE

Primary Responsibility: Federal Enforcement

Planning Status: Not reported Urgency Indicator: Not reported Action Anomaly: Not reported

Action Code: 001

Action: Explanation Of Significant Differences

Date Started: / /
Date Completed: 11/12/90
Priority Level: Not reported
Operable Unit: BURBANK
Primary Responsibility: Not reported
Planning Status: Not reported
Urgency Indicator: Not reported
Action Anomaly: Not reported

Action Code: 003

Action: Special Notice Issued

Date Started: /

Date Completed: 11/20/90
Priority Level: Not reported
Operable Unit: SITEWIDE

Primary Responsibility: Federal Enforcement

Planning Status: Not reported Urgency Indicator: Not reported Action Anomaly: Not reported

Direction Distance

Elevation Site Database(s) EPA ID Number

SAN FERNANDO VALLEY (AREA 1) (Continued)

1000709322

EDR ID Number

Action Code: 001

Action: REMEDIAL DESIGN/REMEDIAL ACTION NEGOTIATIONS

Date Started: 05/04/89
Date Completed: 03/28/91
Priority Level: Not reported
Operable Unit: SITEWIDE

Primary Responsibility: Federal Enforcement

Planning Status: Primary
Urgency Indicator: Not reported
Action Anomaly: Not reported

Action Code: 001
Action: REMOVAL
Date Started: 08/27/90
Date Completed: 05/23/91
Priority Level: Cleaned up
Operable Unit: BURBANK

Primary Responsibility: EPA Fund-Financed

Planning Status: Primary
Urgency Indicator: Time Critical
Action Anomaly: Not reported

Action Code: 001

Action: REMOVAL COMMUNITY RELATIONS

Date Started: 09/11/90
Date Completed: 05/23/91
Priority Level: Not reported
Operable Unit: BURBANK

Primary Responsibility: EPA Fund-Financed Planning Status: Not reported Urgency Indicator: Not reported Action Anomaly: EPA Fund-Financed Not reported

Action Code: 002

Action: REMOVAL ASSESSMENT

Date Started: 06/17/91
Date Completed: 06/17/91
Priority Level: Not reported
Operable Unit: BURBANK

Primary Responsibility: EPA Fund-Financed

Planning Status: Primary
Urgency Indicator: Not reported
Action Anomaly: Not reported

Action Code: 001

Action: REMEDIAL ACTION

Date Started: 08/06/87
Date Completed: 09/04/91
Priority Level: Not reported

Operable Unit: NORTH HOLLYWOOD Primary Responsibility: State, Fund Financed

Planning Status: Primary
Urgency Indicator: Not reported
Action Anomaly: Not reported

Direction Distance

Elevation Site Database(s) EPA ID Number

SAN FERNANDO VALLEY (AREA 1) (Continued)

1000709322

EDR ID Number

Action Code: 003

Action: NATIONAL PRIORITIES LIST RESPONSIBLE PARTY SEARCH

Date Started: 08/16/90
Date Completed: 09/30/91
Priority Level: Not reported
Operable Unit: SITEWIDE

Primary Responsibility: Federal Enforcement

Planning Status: Primary
Urgency Indicator: Not reported
Action Anomaly: Not reported

Action Code: 001

Action: CONSENT DECREE

Date Started: 03/28/91
Date Completed: 03/25/92
Priority Level: Not reported
Operable Unit: SITEWIDE

Primary Responsibility: Federal Enforcement

Planning Status: Primary
Urgency Indicator: Not reported
Action Anomaly: Not reported

Action Code: 002

Action: UNILATERAL ADMIN ORDER

Date Started: / /

Date Completed: 03/26/92
Priority Level: Not reported
Operable Unit: SITEWIDE

Primary Responsibility: Federal Enforcement

Planning Status: Primary
Urgency Indicator: Not reported
Action Anomaly: Not reported

Action Code: 001

Action: RISK/HEALTH ASSESSMENT

Date Started: / /
Date Completed: 12/15/92
Priority Level: Not reported
Operable Unit: BASINWIDE

Primary Responsibility: State, Fund Financed

Planning Status: Not reported Urgency Indicator: Not reported Action Anomaly: Not reported

Action Code: 001

Action: ECOLOGICAL RISK ASSESSMENT

Date Started: //
Date Completed: 12/15/92
Priority Level: Not reported
Operable Unit: BASINWIDE

Primary Responsibility: State, Fund Financed

Planning Status: Not reported Urgency Indicator: Not reported

MAP FINDINGS Map ID

Direction Distance

EDR ID Number Elevation Site Database(s) **EPA ID Number**

SAN FERNANDO VALLEY (AREA 1) (Continued)

1000709322

Action Anomaly: Not reported

Action Code: 001

Action: PREPARATION OF COST DOCUMENT PACKAGE

Date Started: Date Completed: 06/17/93 Priority Level: Not reported Operable Unit: SITEWIDE

Primary Responsibility: Federal Enforcement

Planning Status: Primary Urgency Indicator: Not reported Action Anomaly: Not reported

Action Code:

Action: NATIONAL PRIORITIES LIST RESPONSIBLE PARTY SEARCH

Date Started: 09/25/89 06/30/93 Date Completed: Priority Level: Not reported **SITEWIDE** Operable Unit:

Primary Responsibility: Federal Enforcement

Planning Status: Primary Urgency Indicator: Not reported Action Anomaly: Not reported

Action Code: 001

FIVE-YEAR REVIEW Action:

Date Started: 07/08/93 07/08/93 Date Completed: Not reported Priority Level:

Operable Unit: NORTH HOLLYWOOD Primary Responsibility: **EPA Fund-Financed**

Planning Status: Primary Urgency Indicator: Not reported Not reported Action Anomaly:

Action Code: 001

POTENTIALLY RESPONSIBLE PARTY REMEDIAL DESIGN Action:

Date Started: 03/25/92 Date Completed: 11/22/93 Priority Level: Not reported Operable Unit: **BURBANK** Primary Responsibility: Responsible Party

Planning Status: Primary Urgency Indicator: Not reported Action Anomaly: **Phased Completion**

Action Code: 003

POTENTIALLY RESPONSIBLE PARTY REMEDIAL DESIGN Action:

07/27/92 Date Started: Date Completed: 11/22/93 Not reported Priority Level: Operable Unit: **BURBANK** Primary Responsibility: Responsible Party

Planning Status: Primary Urgency Indicator: Not reported

Direction Distance

Elevation Site Database(s) EPA ID Number

SAN FERNANDO VALLEY (AREA 1) (Continued)

1000709322

EDR ID Number

Action Anomaly: Not reported

Action Code: 003

Action: UNILATERAL ADMIN ORDER

Date Started: / /
Date Completed: 02/18/94
Priority Level: Not reported
Operable Unit: SITEWIDE

Primary Responsibility: Federal Enforcement

Planning Status: Primary
Urgency Indicator: Not reported
Action Anomaly: Not reported

Action Code: 002

Action: PREPARATION OF COST DOCUMENT PACKAGE

Date Started: 03/24/94
Date Completed: 06/24/94
Priority Level: Not reported
Operable Unit: SITEWIDE

Primary Responsibility: Federal Enforcement

Planning Status: Not reported Urgency Indicator: Not reported Action Anomaly: Not reported

Action Code: 001

Action: POTENTIALLY RESPONSIBLE PARTY REMEDIAL INVESTIGATION

02/18/94 Date Started: 09/09/94 Date Completed: Priority Level: Not reported Operable Unit: **BASINWIDE** Primary Responsibility: Responsible Party Planning Status: Not reported Not reported Urgency Indicator: Not reported Action Anomaly:

Action Code: 001

Action: POTENTIALLY RESPONSIBLE PARTY REMEDIAL INVESTIGATION/FEASIBILITY

STUDY

Date Started: 02/18/94
Date Completed: 09/09/94
Priority Level: Not reported
Operable Unit: BASINWIDE
Primary Responsibility: Responsible Party

Planning Status: Primary
Urgency Indicator: Not reported
Action Anomaly: Not reported

Action Code: 003

Action: PREPARATION OF COST DOCUMENT PACKAGE

Date Started: 09/04/94
Date Completed: 02/13/95
Priority Level: Not reported
Operable Unit: SITEWIDE

Direction Distance Elevation

on Site Database(s) EPA ID Number

SAN FERNANDO VALLEY (AREA 1) (Continued)

1000709322

EDR ID Number

Primary Responsibility: Federal Enforcement

Planning Status: Not reported Urgency Indicator: Not reported Action Anomaly: Not reported

Action Code: 004

Action: PREPARATION OF COST DOCUMENT PACKAGE

Date Started: 10/17/95
Date Completed: 01/26/96
Priority Level: Not reported
Operable Unit: SITEWIDE

Primary Responsibility: Federal Enforcement

Planning Status: Primary
Urgency Indicator: Not reported
Action Anomaly: Not reported

Action Code: 003

Action: Lodged By DOJ

Date Started: / /
Date Completed: 02/21/96
Priority Level: Not reported
Operable Unit: SITEWIDE

Primary Responsibility: Federal Enforcement

Planning Status: Not reported Urgency Indicator: Not reported Action Anomaly: Not reported

Action Code: 001

Action: Lodged By DOJ

Date Started: / /
Date Completed: 03/14/96
Priority Level: Not reported
Operable Unit: SITEWIDE

Primary Responsibility: Federal Enforcement

Planning Status: Not reported Urgency Indicator: Not reported Action Anomaly: Not reported

Action Code: 005

Action: CONSENT DECREE

Date Started: 01/02/96
Date Completed: 07/01/96
Priority Level: Not reported
Operable Unit: SITEWIDE

Primary Responsibility: Federal Enforcement

Planning Status: Primary
Urgency Indicator: Not reported
Action Anomaly: Not reported

Action Code: 004

Action: CONSENT DECREE

Date Started: 02/12/96
Date Completed: 08/01/96
Priority Level: Not reported

Direction Distance Elevation

tion Site Database(s) EPA ID Number

SAN FERNANDO VALLEY (AREA 1) (Continued)

1000709322

EDR ID Number

Operable Unit: SITEWIDE

Primary Responsibility: Federal Enforcement

Planning Status: Primary
Urgency Indicator: Not reported
Action Anomaly: Not reported

Action Code: 001

Action: SECTION 107 LITIGATION

Date Started: 03/19/93
Date Completed: 01/14/97
Priority Level: Not reported
Operable Unit: SITEWIDE

Primary Responsibility: Federal Enforcement

Planning Status: Primary
Urgency Indicator: Not reported
Action Anomaly: Not reported

Action Code: 001

Action: COST RECOVERY NEGOTIATIONS

Date Started: 07/16/93
Date Completed: 01/14/97
Priority Level: Not reported
Operable Unit: SITEWIDE

Primary Responsibility: Federal Enforcement

Planning Status: Primary
Urgency Indicator: Not reported
Action Anomaly: Not reported

Action Code: 002

Action: Explanation Of Significant Differences

Date Started: / /
Date Completed: 02/12/97
Priority Level: Not reported
Operable Unit: BURBANK
Primary Responsibility: Not reported
Planning Status: Not reported
Urgency Indicator: Not reported
Action Anomaly: Not reported

Action Code: 002

Action: Lodged By DOJ

Date Started: / /
Date Completed: 02/18/97
Priority Level: Not reported
Operable Unit: SITEWIDE

Primary Responsibility: Federal Enforcement

Planning Status: Not reported Urgency Indicator: Not reported Action Anomaly: Not reported

Action Code: 004

Action: Lodged By DOJ

Date Started: / /

Direction Distance Elevation

Site Database(s) EPA ID Number

SAN FERNANDO VALLEY (AREA 1) (Continued)

1000709322

EDR ID Number

Date Completed: 02/18/97
Priority Level: Not reported
Operable Unit: SITEWIDE

Primary Responsibility: Federal Enforcement
Planning Status: Not reported
Urgency Indicator: Not reported
Action Anomaly: Not reported

Action Code: 006

Action: CONSENT DECREE

Date Started: 01/14/97
Date Completed: 05/14/97
Priority Level: Not reported
Operable Unit: SITEWIDE

Primary Responsibility: Federal Enforcement

Planning Status: Primary
Urgency Indicator: Not reported
Action Anomaly: Not reported

Action Code: 007

Action: CONSENT DECREE

Date Started:

Date Completed: 05/14/97
Priority Level: Not reported
Operable Unit: SITEWIDE

Primary Responsibility: Federal Enforcement

Planning Status: Not reported Urgency Indicator: Not reported Action Anomaly: Not reported

Action Code: 002

Action: REMEDIAL DESIGN/REMEDIAL ACTION NEGOTIATIONS

Date Started: 05/04/94
Date Completed: 08/07/97
Priority Level: Not reported
Operable Unit: SITEWIDE

Primary Responsibility: Federal Enforcement

Planning Status: Primary
Urgency Indicator: Not reported
Action Anomaly: Not reported

Action Code: 002

Action: POTENTIALLY RESPONSIBLE PARTY REMEDIAL DESIGN

Date Started: 03/25/92
Date Completed: 09/30/97
Priority Level: Not reported
Operable Unit: BURBANK
Primary Responsibility: Responsible Party

Planning Status: Primary
Urgency Indicator: Not reported
Action Anomaly: Phased Start

Action Code: 005

Action: Lodged By DOJ

MAP FINDINGS Map ID

Direction Distance

Elevation Site Database(s) **EPA ID Number**

SAN FERNANDO VALLEY (AREA 1) (Continued)

1000709322

EDR ID Number

Date Started: // Date Completed: 03/17/98

Priority Level: Not reported Operable Unit: SITEWIDE

Primary Responsibility: Federal Enforcement

Planning Status: Not reported Urgency Indicator: Not reported Action Anomaly: Not reported

Action Code: 002

CONSENT DECREE Action:

08/07/97 Date Started: Date Completed: 06/22/98 Priority Level: Not reported Operable Unit: **SITEWIDE**

Primary Responsibility: Federal Enforcement

Planning Status: Primary Urgency Indicator: Not reported Not reported Action Anomaly:

Action Code: 001

Action: ADMINISTRATIVE ORDER ON CONSENT

Date Started:

// Date Completed: 06/30/98 Priority Level: Not reported Operable Unit: **SITEWIDE**

Primary Responsibility: Federal Enforcement

Planning Status: Not reported Urgency Indicator: Not reported Action Anomaly: Not reported

Action Code: 002

FIVE-YEAR REVIEW Action:

Date Started: Date Completed: 08/17/98 Priority Level: Not reported

NORTH HOLLYWOOD Operable Unit: Primary Responsibility: **EPA Fund-Financed**

Planning Status: Primary Urgency Indicator: Not reported Not reported Action Anomaly:

Action Code:

ADMINISTRATIVE ORDER ON CONSENT Action:

Date Started: //

Date Completed: 12/30/98 Priority Level: Not reported SITEWIDE Operable Unit:

Primary Responsibility: Federal Enforcement

Planning Status: Not reported Urgency Indicator: Not reported Action Anomaly: Not reported

Direction Distance Elevation

evation Site Database(s) EPA ID Number

SAN FERNANDO VALLEY (AREA 1) (Continued)

EDR ID Number

1000709322

Action Code: 001

Action: LONG TERM RESPONSE ACTION

Date Started: 12/01/89
Date Completed: 12/01/99
Priority Level: Not reported

Operable Unit: NORTH HOLLYWOOD Primary Responsibility: State, Fund Financed

Planning Status: Primary
Urgency Indicator: Not reported
Action Anomaly: Not reported

Action Code: 003

Action: FIVE-YEAR REVIEW

Date Started: 06/20/03
Date Completed: 09/30/03
Priority Level: Not reported

Operable Unit: NORTH HOLLYWOOD
Primary Responsibility: EPA Fund-Financed

Planning Status: Primary
Urgency Indicator: Not reported
Action Anomaly: Not reported

Action Code: 005

Action: FIVE-YEAR REVIEW

Date Started: 04/15/04
Date Completed: 09/30/04
Priority Level: Not reported
Operable Unit: BURBANK

Primary Responsibility: EPA Fund-Financed
Planning Status: Not reported
Urgency Indicator: Not reported
Action Anomaly: Not reported

Action Code: 004

Action: UNILATERAL ADMIN ORDER

Date Started: / /
Date Completed: 03/29/07
Priority Level: Not reported

Operable Unit: NORTH HOLLYWOOD Primary Responsibility: Federal Enforcement

Planning Status: Not reported Urgency Indicator: Not reported Action Anomaly: Not reported

Action Code: 00

Action: Notice of Intent by All Parties

Date Started: //

Date Completed: 03/29/07
Priority Level: Not reported

Operable Unit: NORTH HOLLYWOOD

Primary Responsibility: Not reported Planning Status: Not reported Urgency Indicator: Not reported Action Anomaly: Not reported

Direction Distance

Elevation Site Database(s) EPA ID Number

SAN FERNANDO VALLEY (AREA 1) (Continued)

1000709322

EDR ID Number

Action Code: 003

Action: ADMINISTRATIVE ORDER ON CONSENT

Date Started: / /

Date Completed: 09/16/08
Priority Level: Not reported

Operable Unit: NORTH HOLLYWOOD Primary Responsibility: Federal Enforcement

Planning Status: Not reported Urgency Indicator: Not reported Action Anomaly: Not reported

Action Code: 001

Action: NEGOTIATION (GENERIC)

Date Started: / /
Date Completed: 09/16/08
Priority Level: Not reported

Operable Unit: NORTH HOLLYWOOD Primary Responsibility: Federal Enforcement

Planning Status: Not reported Urgency Indicator: Not reported Action Anomaly: Not reported

Action Code: 005

Action: UNILATERAL ADMIN ORDER

Date Started: / /

Date Completed: 09/18/08
Priority Level: Not reported

Operable Unit: NORTH HOLLYWOOD Primary Responsibility: Federal Enforcement

Planning Status: Not reported Urgency Indicator: Not reported Action Anomaly: Not reported

Action Code: 004

Action: FIVE-YEAR REVIEW

Date Started: 04/24/08
Date Completed: 09/30/08
Priority Level: Not reported
Operable Unit: SITEWIDE

Primary Responsibility: EPA Fund-Financed Planning Status: Not reported Urgency Indicator: Not reported Action Anomaly: EPA Fund-Financed Not reported

Action Code: 001

Action: FEASIBILITY STUDY

Date Started: 01/23/06
Date Completed: 09/30/09
Priority Level: Not reported

Operable Unit: NORTH HOLLYWOOD 2ND REMEDY

Primary Responsibility: EPA Fund-Financed

Planning Status: Primary
Urgency Indicator: Not reported
Action Anomaly: Not reported

Direction Distance

Elevation Site Database(s) EPA ID Number

SAN FERNANDO VALLEY (AREA 1) (Continued)

Action Code: 004

Action: RECORD OF DECISION

Date Started: / /

Date Completed: 09/30/09
Priority Level: Not reported

Operable Unit: NORTH HOLLYWOOD 2ND REMEDY

Primary Responsibility: EPA Fund-Financed Planning Status: Not reported Urgency Indicator: Not reported Action Anomaly: Not reported

Action Code: 004

Action: ADMINISTRATIVE ORDER ON CONSENT

Date Started: / /
Date Completed: 12/29/09
Priority Level: Not reported

Operable Unit: NORTH HOLLYWOOD 2ND REMEDY

Primary Responsibility: Federal Enforcement

Planning Status: Not reported Urgency Indicator: Not reported Action Anomaly: Not reported

Action Code: 001

Action: CLAIM IN BANKRUPTCY PROCEEDING

Date Started: 07/02/09
Date Completed: 04/23/10
Priority Level: Not reported
Operable Unit: BURBANK

Primary Responsibility: Federal Enforcement

Planning Status: Not reported Urgency Indicator: Not reported Action Anomaly: Not reported

Action Code: 004

Action: Special Notice Issued

Date Started: / /
Date Completed: 07/01/10
Priority Level: Not reported

Operable Unit: NORTH HOLLYWOOD 2ND REMEDY

Primary Responsibility: Federal Enforcement
Planning Status: Not reported

Not reported

Urgency Indicator: Not reported Action Anomaly: Not reported

Action Code: 004

Action: REMEDIAL DESIGN/REMEDIAL ACTION NEGOTIATIONS

Date Started: 07/01/10
Date Completed: 02/14/11
Priority Level: Not reported

Operable Unit: NORTH HOLLYWOOD 2ND REMEDY

Primary Responsibility: Federal Enforcement

Planning Status: Not reported Urgency Indicator: Not reported

EDR ID Number

1000709322

Direction Distance Elevation

evation Site Database(s) EPA ID Number

SAN FERNANDO VALLEY (AREA 1) (Continued)

1000709322

EDR ID Number

Action Anomaly: Not reported

Action Code: 005

Action: ADMINISTRATIVE ORDER ON CONSENT

Date Started: / /
Date Completed: 02/14/11
Priority Level: Not reported

Operable Unit: NORTH HOLLYWOOD 2ND REMEDY

Primary Responsibility: Federal Enforcement

Planning Status: Not reported Urgency Indicator: Not reported Action Anomaly: Not reported

Action Code: 006

Action: ADMINISTRATIVE ORDER ON CONSENT

Date Started: / /
Date Completed: 11/16/11
Priority Level: Not reported

Operable Unit: NORTH HOLLYWOOD Primary Responsibility: Federal Enforcement

Planning Status: Not reported Urgency Indicator: Not reported Action Anomaly: Not reported

Action Code: 002

Action: NEGOTIATION (GENERIC)

Date Started: / /
Date Completed: 11/16/11
Priority Level: Not reported

Operable Unit: NORTH HOLLYWOOD Primary Responsibility: Federal Enforcement

Planning Status: Not reported Urgency Indicator: Not reported Action Anomaly: Not reported

Action Code: 007

Action: ADMINISTRATIVE ORDER ON CONSENT

Date Started: / /
Date Completed: 12/06/11
Priority Level: Not reported

Operable Unit: NORTH HOLLYWOOD Primary Responsibility: Federal Enforcement

Planning Status: Not reported Urgency Indicator: Not reported Action Anomaly: Not reported

Action Code: 003

Action: NEGOTIATION (GENERIC)

Date Started: //
Date Completed: 12/06/11
Priority Level: Not reported

Operable Unit: NORTH HOLLYWOOD Primary Responsibility: Federal Enforcement

Direction Distance

Elevation Site Database(s) EPA ID Number

SAN FERNANDO VALLEY (AREA 1) (Continued)

1000709322

EDR ID Number

Planning Status: Not reported Urgency Indicator: Not reported Action Anomaly: Not reported

Action Code: 005

Action: NATIONAL PRIORITIES LIST RESPONSIBLE PARTY SEARCH

Date Started: 09/08/04
Date Completed: 04/26/12
Priority Level: Not reported

Operable Unit: NORTH HOLLYWOOD Primary Responsibility: Federal Enforcement

Planning Status: Not reported Urgency Indicator: Not reported

Action Anomaly: Other Completion Anomaly

Action Code: 008

Action: ADMINISTRATIVE ORDER ON CONSENT

Date Started: //
Date Completed: 03/01/13
Priority Level: Not reported

Operable Unit: NORTH HOLLYWOOD 2ND REMEDY

Primary Responsibility: Federal Enforcement
Planning Status: Not reported
Urgency Indicator: Not reported
Action Anomaly: Not reported

Action Code: 009

Action: ADMINISTRATIVE ORDER ON CONSENT

Date Started: //
Date Completed: 08/06/13
Priority Level: Not reported

Operable Unit: NORTH HOLLYWOOD 2ND REMEDY

Primary Responsibility: Federal Enforcement

Planning Status: Not reported Urgency Indicator: Not reported Action Anomaly: Not reported

Action Code: 002

Action: COMBINED REMEDIAL INVESTIGATION/FEASIBILITY STUDY

Date Started: 08/16/85 Date Completed: / /

Priority Level: Not reported
Operable Unit: BASINWIDE
Primary Responsibility: EPA Fund-Financed

Planning Status: Primary
Urgency Indicator: Not reported
Action Anomaly: Not reported

Action Code: 001

Action: TECHNICAL ASSISTANCE

Date Started: 09/30/85
Date Completed: //

Priority Level: Not reported
Operable Unit: BASINWIDE
Primary Responsibility: EPA Fund-Financed

Direction Distance

Elevation Site Database(s) EPA ID Number

SAN FERNANDO VALLEY (AREA 1) (Continued)

1000709322

EDR ID Number

Planning Status: Primary
Urgency Indicator: Not reported
Action Anomaly: Not reported

Action Code: 002

Action: POTENTIALLY RESPONSIBLE PARTY REMEDIAL ACTION

Date Started: 11/22/93
Date Completed: //

Priority Level:
Operable Unit:
Primary Responsibility:
Not reported
BURBANK
Responsible Party

Planning Status: Primary
Urgency Indicator: Not reported
Action Anomaly: Phased Completion

Action Code: 001

Action: POTENTIALLY RESPONSIBLE PARTY REMEDIAL ACTION

Date Started: 11/22/93
Date Completed: //

Priority Level:
Operable Unit:
Primary Responsibility:
Planning Status:
Not reported
BURBANK
Responsible Party
Primary

Urgency Indicator: Not reported
Action Anomaly: Phased Completion

Action Code: 003

Action: POTENTIALLY RESPONSIBLE PARTY REMEDIAL ACTION

Date Started: 09/30/97 Date Completed: / /

Priority Level:
Operable Unit:
Primary Responsibility:
Not reported
BURBANK
Responsible Party

Planning Status: Primary

Urgency Indicator: Long Term Action
Action Anomaly: Phased Start

Action Code: 001

Action: OPERATIONS AND MAINTENANCE

Date Started: 12/01/99
Date Completed: / /

Priority Level: Not reported

Operable Unit:
Primary Responsibility:
Planning Status:
Urgency Indicator:
Action Anomaly:
NORTH HOLLYWOOD
Responsible Party
Not reported
Not reported
Not reported

Action Code: 006

Action: POTENTIALLY RESPONSIBLE PARTY REMEDIAL DESIGN

Date Started: 02/14/11
Date Completed: / /
Priority Level: Not reported

Operable Unit: NORTH HOLLYWOOD 2ND REMEDY

Primary Responsibility: Responsible Party

Direction Distance

Elevation Site Database(s) EPA ID Number

SAN FERNANDO VALLEY (AREA 1) (Continued)

1000709322

EDR ID Number

Planning Status: Primary
Urgency Indicator: Not reported
Action Anomaly: Not reported

Action Code: 002

Action: REMEDIAL DESIGN

Date Started: 03/01/13
Date Completed: / /

Priority Level: Not reported

Operable Unit: NORTH HOLLYWOOD 2ND REMEDY

Primary Responsibility: EPA Fund-Financed

Planning Status: Not reported Urgency Indicator: Not reported Action Anomaly: Not reported

Federal Register Details:

Fed Register Date: 06/10/86 Fed Register Volume: 51 Page Number: 21054

Fed Register Date: 10/15/84 Fed Register Volume: 49 Page Number: 40320

US ENG CONTROLS:

EPA ID: CAD980894893 Site ID: 0902251

Name: SAN FERNANDO VALLEY (AREA 1)
Address: NORTH HOLLYWOOD WELLFIELD AREA

NORTH HOLLYWOOD, CA 91601

EPA Region: 09

County: LOS ANGELES
Event Code: Not reported
Actual Date: 09/30/2009
Contact Name: Not reported
Contact Phone and Ext: Not reported
Latitude: Not reported
Longitude: Not reported

Action ID: 001

Action Name: Explanation Of Significant Differences

Action Completion date: 11/12/1990

Operable Unit: 03

Contaminated Media: Groundwater Engineering Control: Reinjection Contact Name: Not reported Contact Phone and Ext: Not reported Latitude: Not reported Longitude: Not reported

Action ID: 001

Action Name: Explanation Of Significant Differences

Action Completion date: 11/12/1990

Operable Unit: 03

Contaminated Media: Groundwater

Direction Distance Elevation

on Site Database(s) EPA ID Number

SAN FERNANDO VALLEY (AREA 1) (Continued)

1000709322

EDR ID Number

Engineering Control: Treatment, (N.O.S.)
Contact Name: Not reported
Contact Phone and Ext: Not reported
Latitude: Not reported
Longitude: Not reported

Action ID: 002

Action Name: Explanation Of Significant Differences

Action Completion date: 02/12/1997 Operable Unit: 03

Contaminated Media: Groundwater

Engineering Control: Non-fundamental change (ESD)

Contact Name: Not reported
Contact Phone and Ext: Not reported
Latitude: Not reported
Longitude: Not reported

Action ID: 002

Action Name: RECORD OF DECISION

Action Completion date: 06/30/1989

Operable Unit: 03

Contaminated Media : Groundwater
Engineering Control: Air Stripping
Contact Name: Not reported
Contact Phone and Ext: Not reported
Latitude: Not reported
Longitude: Not reported

Action ID: 002

Action Name: RECORD OF DECISION

Action Completion date: 06/30/1989

Operable Unit: 03

Contaminated Media : Groundwater
Engineering Control: Extraction
Contact Name: Not reported
Contact Phone and Ext: Not reported
Latitude: Not reported
Longitude: Not reported

Action ID: 002

Action Name: RECORD OF DECISION

Action Completion date: 06/30/1989

Operable Unit: 03

Contaminated Media: Groundwater

Engineering Control: Reuse as Drinking Water

Contact Name: Not reported Contact Phone and Ext: Not reported Latitude: Not reported Longitude: Not reported

Action ID: 002

Action Name: RECORD OF DECISION

Action Completion date: 06/30/1989

Operable Unit: 03

Contaminated Media : Groundwater
Engineering Control: Treatment, (N.O.S.)
Contact Name: Not reported

Direction Distance

Elevation Site Database(s) EPA ID Number

SAN FERNANDO VALLEY (AREA 1) (Continued)

1000709322

EDR ID Number

Contact Phone and Ext: Not reported Latitude: Not reported Longitude: Not reported

Action ID: 003

Action Name: RECORD OF DECISION

Action Completion date: 09/24/1987

Operable Unit: 02
Contaminated Media: Groundwater
Engineering Control: Aeration
Contact Name: Not reported
Contact Phone and Ext: Not reported
Latitude: Not reported
Longitude: Not reported

Action ID: 003

Action Name: RECORD OF DECISION

Action Completion date: 09/24/1987

Operable Unit: 02

Contaminated Media : Groundwater
Engineering Control: Carbon Adsorption
Contact Name: Not reported
Contact Phone and Ext: Not reported
Latitude: Not reported
Longitude: Not reported

Action ID: 003

Action Name: RECORD OF DECISION

Action Completion date: 09/24/1987

Operable Unit: 02

Contaminated Media: Groundwater

Engineering Control: Containment, (N.O.S.)

Contact Name: Not reported Contact Phone and Ext: Not reported Latitude: Not reported Longitude: Not reported

Action ID: 003

Action Name: RECORD OF DECISION

Action Completion date: 09/24/1987

Operable Unit: 02

Contaminated Media: Groundwater Engineering Control: Discharge Contact Name: Not reported Contact Phone and Ext: Not reported Latitude: Not reported Longitude: Not reported

Action ID: 003

Action Name: RECORD OF DECISION

Action Completion date: 09/24/1987 Operable Unit: 02

Contaminated Media : Groundwater
Engineering Control: Extraction
Contact Name: Not reported
Contact Phone and Ext: Not reported
Latitude: Not reported

Direction Distance

Elevation Site Database(s) EPA ID Number

SAN FERNANDO VALLEY (AREA 1) (Continued)

1000709322

EDR ID Number

Longitude: Not reported

Action ID: 004

Action Name: RECORD OF DECISION

Action Completion date: 09/30/2009

Operable Unit: 04

Contaminated Media : Groundwater
Engineering Control: Air Stripping
Contact Name: Not reported
Contact Phone and Ext: Not reported
Latitude: Not reported
Longitude: Not reported

Action ID: 004

Action Name: RECORD OF DECISION

Action Completion date: 09/30/2009

Operable Unit: 04

Contaminated Media : Groundwater
Engineering Control: Extraction
Contact Name: Not reported
Contact Phone and Ext: Not reported
Latitude: Not reported
Longitude: Not reported

Action ID: 004

Action Name: RECORD OF DECISION

Action Completion date: 09/30/2009

Operable Unit: 04

Contaminated Media : Groundwater
Engineering Control: Filtration
Contact Name: Not reported
Contact Phone and Ext: Not reported
Latitude: Not reported
Longitude: Not reported

Action ID: 004

Action Name: RECORD OF DECISION

Action Completion date: 09/30/2009

Operable Unit: 04

Contaminated Media : Groundwater
Engineering Control: Ion Exchange
Contact Name: Not reported
Contact Phone and Ext: Not reported
Latitude: Not reported
Longitude: Not reported

Action ID: 004

Action Name: RECORD OF DECISION

Action Completion date: 09/30/2009 Operable Unit: 04 Contaminated Media : Groundwater

Engineering Control: Liquid Phase Carbon Adsorption

Contact Name: Not reported
Contact Phone and Ext: Not reported
Latitude: Not reported
Longitude: Not reported

Direction Distance

Elevation Site Database(s) EPA ID Number

SAN FERNANDO VALLEY (AREA 1) (Continued)

1000709322

EDR ID Number

Action ID: 004

Action Name: RECORD OF DECISION

Action Completion date: 09/30/2009 Operable Unit: 04

Contact Name:
Contact Phone and Ext:
Contact

Action ID: 004

Action Name: RECORD OF DECISION

Action Completion date: 09/30/2009

Operable Unit: 04

Contaminated Media : Groundwater Engineering Control: Well Head Treatment

Contact Name: Not reported Contact Phone and Ext: Not reported Latitude: Not reported Longitude: Not reported

US INST CONTROL:

EPA ID: CAD980894893

Site ID: 0902251

Name: SAN FERNANDO VALLEY (AREA 1)

Action Name: RECORD OF DECISION

Address: NORTH HOLLYWOOD WELLFIELD AREA

NORTH HOLLYWOOD, CA 91601

EPA Region: 09

County: LOS ANGELES Event Code: Not reported

Inst. Control: Groundwater use/well drilling regulation Actual Date: 09/30/2009

Actual Date: 09/30/2009
Complet. Date: 09/30/2009
Operable Unit: 04
Contaminated Media: Groundwater
Contact Name: Not reported
Contact Phone and Ext: Not reported
Latitude: Not reported
Longitude: Not reported

ENVIROSTOR:

 Facility ID:
 19990011

 Status:
 Active

 Status Date:
 05/15/1996

 Site Code:
 300287

Site Type: Federal Superfund
Site Type Detailed: State Response or NPL

Acres: 5254 NPL: YES

Regulatory Agencies: SMBRP, RWQCB 4 - Los Angeles, US EPA

Lead Agency: US EPA
Program Manager: Tedd Yargeau
Supervisor: Javier Hinojosa

MAP FINDINGS Map ID

Direction Distance

Elevation Site Database(s) **EPA ID Number**

SAN FERNANDO VALLEY (AREA 1) (Continued)

1000709322

EDR ID Number

Division Branch: Cleanup Chatsworth

Assembly: 39 Senate: 18

Special Program: Not reported

Restricted Use: NO

Confirmed COC:

Site Mgmt Req: NONE SPECIFIED Funding: Responsible Party

Latitude: 34.1875 -118.3838 Longitude: APN: NONE SPECIFIED

AEROSPACE MANUFACTURING/MAINTENANCE, MACHINE SHOP, MANUFACTURING -Past Use:

METAL, METAL FINISHING, METAL PLATING - CHROME, METAL PLATING -

OTHER, RESEARCH - AEROSPACE

Potential COC: Tetrachloroethylene (PCE 1,1,1-Trichloroethane (TCA

Trichloroethylene (TCE Chromium III Chromium VI Tetrachloroethylene (PCE 1,1,1-Trichloroethane (TCA

Trichloroethylene (TCE Chromium III Chromium VI

Potential Description: AQUI, SOIL Alias Name: **BURBANK OU** Alias Type: Alternate Name

Alias Name: NORTH HOLLYWOOD OUFS

Alternate Name Alias Type:

Alias Name: SAN FERNANDO VALLEY GW BASIN AREA 1

Alias Type: Alternate Name Alias Name: CAD980894893 Alias Type: **CERCLIS ID** Alias Name: 110009267961 Alias Type: EPA (FRS#) Alias Name: P31031 Alias Type: **PCode** 300126 Alias Name:

Alias Type: Project Code (Site Code)

Alias Name: 300173

Alias Type: Project Code (Site Code)

300287 Alias Name:

Project Code (Site Code) Alias Type:

Alias Name: 19990011

Alias Type: **Envirostor ID Number**

Completed Info:

PROJECT WIDE Completed Area Name: Completed Sub Area Name: Not reported Completed Document Type: Consent Order Completed Date: 06/24/1997

Comments: A second partial Consent Decree, dated June 24, 1997, requires

reimbursement to the State by Lockheed-Martin of certain past costs

and annual billing for future site specific response costs.

PROJECT WIDE Completed Area Name: Completed Sub Area Name: Not reported Completed Document Type: Consent Order Completed Date: 05/14/1997

Comments: The second partial consent decree to recover DTSC's past cost is

signed on May 14, 1997. This also concludes the litigation for the

interim remedy at the North Hollywood OU.

Completed Area Name: PROJECT WIDE Completed Sub Area Name: Not reported

Direction Distance

Elevation Site Database(s) EPA ID Number

SAN FERNANDO VALLEY (AREA 1) (Continued)

1000709322

EDR ID Number

Completed Document Type: Consent Order Completed Date: 08/01/1996

Comments: The first partial consent decree is entered by the Federal District

court on August 1, 1996.

Completed Area Name: PROJECT WIDE Completed Sub Area Name: Not reported

Completed Document Type: 5 Year Review Reports

Completed Date: 08/17/1998

Comments: A second 5-year review of remedial activities is conducted at the

North Hollywood OU (NHOU) and covers operations from 1993 thru 1997. The purpose was to evaluate whether the NH Interim Remedy achieved

the objectives specified in the ROD. The findings of the 5-year review are that the objectives of the ROD have been met.

Completed Area Name: PROJECT WIDE Completed Sub Area Name: Not reported

Completed Document Type: Design/Implementation Workplan

Completed Date: 11/17/1997 Comments: Not reported

Completed Area Name: PROJECT WIDE Completed Sub Area Name: Not reported

Completed Document Type: Design/Implementation Workplan

Completed Date: 03/31/1997 Comments: Not reported

Completed Area Name: PROJECT WIDE Completed Sub Area Name: Not reported

Completed Document Type: Public Participation Plan / Community Relations Plan

Completed Date: 04/30/1990 Comments: Not reported

Completed Area Name: PROJECT WIDE Completed Sub Area Name: Not reported

Completed Document Type: Remedial Investigation / Feasibility Study

Completed Date: 06/30/1989
Comments: Not reported

Completed Area Name: PROJECT WIDE
Completed Sub Area Name: Not reported
Completed Document Type: Remedial Action Plan

Completed Date: 06/30/1989 Comments: Not reported

Completed Area Name: PROJECT WIDE Completed Sub Area Name: Not reported

Completed Document Type: Removal Action Completion Report

Completed Date: 03/31/1989
Comments: Not reported

Completed Area Name: PROJECT WIDE Completed Sub Area Name: Not reported

Completed Document Type: Remedial Investigation / Feasibility Study

Completed Date: 09/30/1987 Comments: Not reported

Direction Distance

Elevation Site Database(s) EPA ID Number

SAN FERNANDO VALLEY (AREA 1) (Continued)

1000709322

EDR ID Number

Completed Area Name: PROJECT WIDE
Completed Sub Area Name: Not reported
Completed Document Type: Monitoring Report
Completed Date: 07/08/2008
Comments: Not reported

Completed Area Name: PROJECT WIDE Completed Sub Area Name: Not reported

Completed Document Type: Feasibility Study Report

Completed Date: 01/08/2009

Comments: DTSCs letter with comments on Focussed Feasibility Study document for

North Hollywood Operable Unit, San Fernando Valley Area 1 was sent

out.

Completed Area Name: PROJECT WIDE Completed Sub Area Name: Not reported

Completed Document Type: Record of Decision - Interim

Completed Date: 09/28/2009 Comments: Not reported

Future Area Name: Not reported Future Sub Area Name: Not reported Not reported Future Document Type: Future Due Date: Not reported Schedule Area Name: Not reported Schedule Sub Area Name: Not reported Schedule Document Type: Not reported Schedule Due Date: Not reported Schedule Revised Date: Not reported

Calsite:

Region: GLENDALE Facility ID: 19990011 Facility Type: NPJF

Type: NPL SITE, JOINT STATE/FEDERAL-FUNDED

Branch: SA

Branch Name: SO CAL - GLENDALE

File Name: Not reported State Senate District: 05151996

Status: ANNUAL WORKPLAN (AWP) - ACTIVE SITE Status Name: ANNUAL WORKPLAN - ACTIVE SITE Lead Agency: ENVIRONMENTAL PROTECTION AGENCY

NPL: Listed SIC Code: 99

SIC Name: NONCLASSIFIABLE ESTABLISHMENTS

Access: Not reported Cortese: Not reported

Hazardous Ranking Score:

Date Site Hazard Ranked:

Groundwater Contamination:

Staff Member Responsible for Site:

Supervisor Responsible for Site:

Not reported

TYARGEAU

Not reported

Region Water Control Board: LA

Region Water Control Board Name: LOS ANGELES Lat/Long Direction: Not reported Lat/Long (dms): 0 0 0 / 0 0 0 Lat/long Method: Not reported

MAP FINDINGS Map ID

Direction Distance

Elevation Site Database(s) **EPA ID Number**

SAN FERNANDO VALLEY (AREA 1) (Continued)

1000709322

EDR ID Number

Lat/Long Description: Not reported

State Assembly District Code: 43 State Senate District Code: 20 Facility ID: 19990011 Activity: **RAP**

Activity Name: REMEDIAL ACTION PLAN / RECORD OF DECISION

AWP Code: NH Proposed Budget:

AWP Completion Date: Not reported Revised Due Date: Not reported 09301987 Comments Date:

Est Person-Yrs to complete:

Estimated Size: Not reported Request to Delete Activity: Not reported Activity Status: **AWP**

Definition of Status: ANNUAL WORKPLAN - ACTIVE SITE

Liquids Removed (Gals): 0 Liquids Treated (Gals): 0

Action Included Capping: Not reported Well Decommissioned: Not reported Action Included Fencing: Not reported Removal Action Certification: Not reported **Activity Comments:** Not reported

For Commercial Reuse: For Industrial Reuse: 0 For Residential Reuse: 0 Unknown Type: 0 Facility ID: 19990011 Activity: **RIFS**

REMEDIAL INVESTIGATION / FEASIBILITY STUDY Activity Name:

AWP Code: NH Proposed Budget:

AWP Completion Date: Not reported Not reported Revised Due Date: 09301987 Comments Date:

Est Person-Yrs to complete:

Not reported Estimated Size: Request to Delete Activity: Not reported Activity Status: **AWP**

ANNUAL WORKPLAN - ACTIVE SITE Definition of Status:

Liquids Removed (Gals): 0 Liquids Treated (Gals): 0

Action Included Capping: Not reported Not reported Well Decommissioned: Action Included Fencing: Not reported Removal Action Certification: Not reported **Activity Comments:** Not reported

For Commercial Reuse: 0 For Industrial Reuse: 0 For Residential Reuse: 0 Unknown Type: 0 Facility ID: 19990011

Activity: RA

Activity Name: REMOVAL ACTION AWP Code: NH Proposed Budget:

AWP Completion Date: Not reported

Direction Distance Elevation

nce EDR ID Number ation Site Database(s) EPA ID Number

SAN FERNANDO VALLEY (AREA 1) (Continued)

1000709322

Revised Due Date: Not reported Comments Date: 03311989 Est Person-Yrs to complete: 0

Estimated Size: Not reported Request to Delete Activity: Not reported Activity Status: AWP

Definition of Status: ANNUAL WORKPLAN - ACTIVE SITE

Liquids Removed (Gals): 0 Liquids Treated (Gals): 0

Action Included Capping:

Well Decommissioned:

Action Included Fencing:

Removal Action Certification:

Activity Comments:

Not reported

Not reported

Not reported

For Commercial Reuse: 0
For Industrial Reuse: 0
For Residential Reuse: 0
Unknown Type: 0

Facility ID: 19990011 Activity: RAP

Activity Name: REMEDIAL ACTION PLAN / RECORD OF DECISION

AWP Code: B Proposed Budget: 0

AWP Completion Date: Not reported Revised Due Date: Not reported Comments Date: 06301989

Est Person-Yrs to complete:

Estimated Size: Not reported Request to Delete Activity: Not reported Activity Status: AWP

Definition of Status: ANNUAL WORKPLAN - ACTIVE SITE

Liquids Removed (Gals): 0
Liquids Treated (Gals): 0

Action Included Capping:

Well Decommissioned:

Action Included Fencing:

Removal Action Certification:

Activity Comments:

Not reported

Not reported

Not reported

For Commercial Reuse: 0
For Industrial Reuse: 0
For Residential Reuse: 0
Unknown Type: 0

Facility ID: 19990011 Activity: RIFS

Activity Name: REMEDIAL INVESTIGATION / FEASIBILITY STUDY

AWP Code: B Proposed Budget: 0

AWP Completion Date:

Revised Due Date:

Comments Date:

St Person-Yrs to complete:

Not reported
Not reported
06301989

Est Person-Yrs to complete:

0

Estimated Size: Not reported Request to Delete Activity: Not reported

Activity Status: AWP

Definition of Status: ANNUAL WORKPLAN - ACTIVE SITE

Liquids Removed (Gals): 0 Liquids Treated (Gals): 0

Direction Distance Elevation

Site Database(s) EPA ID Number

SAN FERNANDO VALLEY (AREA 1) (Continued)

1000709322

EDR ID Number

Action Included Capping:

Well Decommissioned:

Action Included Fencing:

Removal Action Certification:

Activity Comments:

Not reported

Not reported

Not reported

Not reported

 For Commercial Reuse:
 0

 For Industrial Reuse:
 0

 For Residential Reuse:
 0

 Unknown Type:
 0

 Facility ID:
 19990011

 Activity:
 PPP

Activity Name: PUBLIC PARTICIPATION PLAN

AWP Code: Not reported

Proposed Budget: 0

AWP Completion Date: Not reported Revised Due Date: Not reported Comments Date: 04301990

Est Person-Yrs to complete: 0

Estimated Size: Not reported Request to Delete Activity: Not reported

Activity Status: AWP

Definition of Status: ANNUAL WORKPLAN - ACTIVE SITE

Liquids Removed (Gals): 0 Liquids Treated (Gals): 0

Action Included Capping:

Well Decommissioned:

Action Included Fencing:

Removal Action Certification:

Activity Comments:

Not reported

Not reported

Not reported

For Commercial Reuse: 0 For Industrial Reuse: 0 For Residential Reuse: 0 Unknown Type: 0 Facility ID: 19990011 Activity: DES Activity Name: **DESIGN** AWP Code: B-PH1 Proposed Budget:

AWP Completion Date:

Revised Due Date:

Comments Date:

Est Person-Yrs to complete:

Estimated Size:

Not reported
Not reported
03311997
0330000

X

Request to Delete Activity: Not reported Activity Status: AWP

Definition of Status: ANNUAL WORKPLAN - ACTIVE SITE

Liquids Removed (Gals): 0 Liquids Treated (Gals): 0

Action Included Capping:

Well Decommissioned:

Action Included Fencing:

Removal Action Certification:

Activity Comments:

Not reported

Not reported

Not reported

For Commercial Reuse: 0
For Industrial Reuse: 0
For Residential Reuse: 0
Unknown Type: 0

Direction Distance Elevation

ation Site Database(s) EPA ID Number

SAN FERNANDO VALLEY (AREA 1) (Continued)

1000709322

EDR ID Number

Facility ID: 19990011 Activity: COST

Activity Name: COST RECOVERY

AWP Code: NH1/1
Proposed Budget: 0

AWP Completion Date: Not reported Revised Due Date: Not reported Comments Date: 09041996

Est Person-Yrs to complete: 0 Estimated Size: X

Request to Delete Activity: Not reported Activity Status: AWP

Definition of Status: ANNUAL WORKPLAN - ACTIVE SITE

Liquids Removed (Gals): 0 Liquids Treated (Gals): 0

Action Included Capping:

Well Decommissioned:

Action Included Fencing:

Removal Action Certification:

Activity Comments:

Not reported

Not reported

Not reported

 For Commercial Reuse:
 0

 For Industrial Reuse:
 0

 For Residential Reuse:
 0

 Unknown Type:
 0

 Facility ID:
 19990011

 Activity:
 OM

Activity Name: OPERATION & MAINTENANCE

AWP Code: NH OU
Proposed Budget: 0
AWP Completion Date: 06302009
Revised Due Date: Not reported
Comments Date: Not reported

Est Person-Yrs to complete: 0
Estimated Size: M

Request to Delete Activity: Not reported Activity Status: AWP

Definition of Status: ANNUAL WORKPLAN - ACTIVE SITE

Liquids Removed (Gals): 0 Liquids Treated (Gals): 0

Action Included Capping:

Well Decommissioned:

Action Included Fencing:

Removal Action Certification:

Activity Comments:

Not reported

Not reported

Not reported

Not reported

 For Commercial Reuse:
 0

 For Industrial Reuse:
 0

 For Residential Reuse:
 0

 Unknown Type:
 0

 Facility ID:
 19990011

 Activity:
 COST

Activity Name: COST RECOVERY

AWP Code: NH2/1 Proposed Budget: 0

AWP Completion Date: Not reported Revised Due Date: Not reported Comments Date: 06201997

Est Person-Yrs to complete:

MAP FINDINGS Map ID

Direction Distance Elevation

Site Database(s) **EPA ID Number**

SAN FERNANDO VALLEY (AREA 1) (Continued)

1000709322

EDR ID Number

Estimated Size: Not reported Request to Delete Activity: Not reported Activity Status: AWP

Definition of Status: ANNUAL WORKPLAN - ACTIVE SITE

Liquids Removed (Gals): 0 Liquids Treated (Gals): 0

Action Included Capping: Not reported Not reported Well Decommissioned: Action Included Fencing: Not reported Removal Action Certification: Not reported **Activity Comments:** Not reported

For Commercial Reuse: 0 For Industrial Reuse: 0 For Residential Reuse: 0 Unknown Type: 0

Facility ID: 19990011 Activity: DES Activity Name: **DESIGN** AWP Code: B-PH2 Proposed Budget: 0

AWP Completion Date: Not reported Revised Due Date: Not reported Comments Date: 11171997 Est Person-Yrs to complete: Estimated Size: Not reported Not reported Request to Delete Activity:

Activity Status: AWP

Definition of Status: ANNUAL WORKPLAN - ACTIVE SITE

Liquids Removed (Gals): Liquids Treated (Gals): 0

Action Included Capping: Not reported Well Decommissioned: Not reported Action Included Fencing: Not reported Removal Action Certification: Not reported Not reported **Activity Comments:**

For Commercial Reuse: 0 For Industrial Reuse: 0 For Residential Reuse: 0 Unknown Type: 0

19990011 Facility ID: Activity: ORDER

Activity Name: I/SE, IORSE, FFA, FFSRA, VCA, EA

AWP Code: CSNH1 Proposed Budget:

AWP Completion Date: Not reported Revised Due Date: Not reported Comments Date: 08011996

Est Person-Yrs to complete:

Estimated Size: Not reported Request to Delete Activity: Not reported

Activity Status:

Definition of Status: ANNUAL WORKPLAN - ACTIVE SITE

0 Liquids Removed (Gals): Liquids Treated (Gals): 0

Action Included Capping: Not reported Well Decommissioned: Not reported Action Included Fencing: Not reported

Direction Distance Elevation

vation Site Database(s) EPA ID Number

SAN FERNANDO VALLEY (AREA 1) (Continued)

1000709322

EDR ID Number

Removal Action Certification: Not reported Activity Comments: Not reported

 For Commercial Reuse:
 0

 For Industrial Reuse:
 0

 For Residential Reuse:
 0

 Unknown Type:
 0

 Facility ID:
 19990011

 Activity:
 ORDER

Activity Name: I/SE, IORSE, FFA, FFSRA, VCA, EA

AWP Code: CSNH2 Proposed Budget: 0

AWP Completion Date:

Revised Due Date:

Comments Date:

Est Person-Yrs to complete:

Not reported
Not reported
05141997

05141997

Estimated Size: Not reported Request to Delete Activity: Not reported Activity Status: AWP

Definition of Status: ANNUAL WORKPLAN - ACTIVE SITE

Liquids Removed (Gals): 0
Liquids Treated (Gals): 0

Action Included Capping:

Well Decommissioned:

Action Included Fencing:

Removal Action Certification:

Activity Comments:

Not reported

Not reported

Not reported

 For Commercial Reuse:
 0

 For Industrial Reuse:
 0

 For Residential Reuse:
 0

 Unknown Type:
 0

 Facility ID:
 19990011

 Activity:
 ORDER

Activity Name: I/SE, IORSE, FFA, FFSRA, VCA, EA

AWP Code: CD-B2 Proposed Budget: 0

AWP Completion Date: Not reported
Revised Due Date: Not reported
Comments Date: 06241997

Fot Percent Virtin complete: 0

Est Person-Yrs to complete: 0

Estimated Size: Not reported Request to Delete Activity: Not reported Activity Status: AWP

Definition of Status: ANNUAL WORKPLAN - ACTIVE SITE

Liquids Removed (Gals): 0 Liquids Treated (Gals): 0

Action Included Capping:

Well Decommissioned:

Action Included Fencing:

Removal Action Certification:

Activity Comments:

Not reported

Not reported

Not reported

For Commercial Reuse: 0
For Industrial Reuse: 0
For Residential Reuse: 0
Unknown Type: 0
Facility ID: 19990011
Activity: 5YEAR

Activity Name: FIVE-YEAR REVIEW REQUIRED BY CERCLA

Map ID MAP FINDINGS
Direction

Distance Elevation Site

on Site Database(s) EPA ID Number

SAN FERNANDO VALLEY (AREA 1) (Continued)

AWP Code: NH OU Proposed Budget: 0

AWP Completion Date: Not reported Revised Due Date: Not reported Comments Date: 08171998

Est Person-Yrs to complete: 0

Estimated Size: Not reported Request to Delete Activity: Not reported Activity Status: AWP

Definition of Status: ANNUAL WORKPLAN - ACTIVE SITE

Liquids Removed (Gals): 0 Liquids Treated (Gals): 0

Action Included Capping:

Well Decommissioned:

Action Included Fencing:

Removal Action Certification:

Activity Comments:

Not reported

Not reported

Not reported

Not reported

Not reported

For Commercial Reuse: 0
For Industrial Reuse: 0
For Residential Reuse: 0
Unknown Type: 0

Alternate Address: NORTH HOLLYWOOD AREA
Alternate City,St,Zip: NORTH HOLLYWOOD, CA 91606

Alternate Address: NORTH HOLLYWOOD WELLFIELD AREA LOS ANGELES, CA 91601

Alternate Address: BURBANK

Alternate City, St, Zip: BURBANK, CA 91502

Background Info: The San Fernando

The San Fernando Valley Ground Water Basin (SFVGWB) is located within the Upper Los Angeles River Area, and consists of the eastern portion of the San Fernando Valley and the entire Verdugo Basin. The SFVGWB encompasses approximately 112,000 acres of alluvial valley fill deposits and provides enough water to serve approximately 600,000 residents. The Basin is bounded on the north and the northwest by the Santa Susana Mountains, on the northeast by the San Gabriel Mountains, on the west by the Simi Hills and on the south by the Santa Monica Mountains. The San Fernando Valley Study area includes four National Priorities List (NPL) sites. They are:

Area #1 - North Hollywood NPL Site covers 9336 acres in the eastern part of the San Fernando Valley. The site has been divided into the North Hollywood Operable Unit(OU) and the Burbank OU.

Area #2 - Crystal Springs NPL Site covers 3975 acres located southeast of the North Hollywood NPL site and is in the cities of Glendale and Los Angeles.

Area #3 - Verdugo NPL Site covers 2673 acres in the eastern part of the SF Valley and is located in and adjacent to La Crescenta in the Verdugo Mountains.

Area #4 - the Pollock NPL Site covers 1635 acres in the southeastern part of the San Fernando Valley and is located in and adjacent to the cities of Los Angeles and Glendale.

Groundwater contamination in the SFVGWB is linked to prewar, postwar, and current industrialization in the San Fernando Valley.

The primary contaminants of concern are the volatile organic compounds (VOCs) trichloroethylene (TCE) and tetrachloroethylene (PCE). These compounds have been and/or are being used in many

1000709322

EDR ID Number

Map ID Direction Distance Elevation

Site

MAP FINDINGS

Database(s)

EDR ID Number EPA ID Number

SAN FERNANDO VALLEY (AREA 1) (Continued)

1000709322

San Fernando Valley industries, such as aeronautical, automotive dry cleaning, and metal plating. These solvents have found their way to the groundwater basin as a result of both past and improper use, storage and disposal practices. The SFVGWB Superfund sites, added to the NPL in 1986, are areas where groundwater from wells have been found to contain VOCs above the state and federal drinking water standards. Groundwater contamination in numerous wells have been so severe with TCE and PCE that these wells have essentially been put out of commission. Exposure of receptors to contaminants can possibly occur through ingestion of contaminated drinking water, inhalation of VOC vapors released from the contaminated water as in taking showers, and dermal exposure as in washing or bathing. However, with the strict regulatory control over water quality by the State's Department of Health, Office of Drinking Water (ODW), the RWQCB, and other agencies, residents are assured that the water they consume is safe and that no one is drinking water which contains concentrations of contaminants above regulatory standards. Federal, state, and local agencies have been conducting investigations and cleanup of contaminated groundwater in the San Fernando Valley since contamination was discovered in 1979. These activities involve measuring the extent of contamination, developing and implementing cleanup remedies, and identifying responsible parties. EPA provided oversight of the basinwide Remedial Investigation (RI) of groundwater contamination conducted by the Los Angeles Department of Water and Power (LADWP). The RI objectives were to collect lithological and water quality data and information regarding basin operations for the eastern SF and Verdugo basins; develop a regional characterization of geology, hydrology, hydrogeology and the nature and extent of groundwater contamination within the eastern and Verdugo basins; study fate and transport of compounds in the environment; identify Applicable or Relevant and Appropriate Requirements; (ARAR's) and evaluate the potential risk to human health and the environment. The Remedial Investigation of the SFVGWB was divided into two phases.

Phase I activities have included vertical profile borings and installation of monitoring wells to obtain preliminary contamination information. Monitoring wells have been installed as follows: 34 in North Hollywood (Area #1); 29 in Crystal Springs (Area #2); 7 in Verdugo (Area #3); and 17 in Pollock (Area #4).

Information obtained from Phase I investigation activities identified the need for several operable units. Operable Unit is a federal term which is similar to the State's definition of a removal action.

Phase II activities consist of a basinwide remedial investigation conducted by the LADWP. Remedial Actions (RAs):

North Hollywood (Area #1) -- Two RAs were identified for Area #1, the North Hollywood OU and the Burbank OU.

A Record of Decision (ROD) for the North Hollywood RA was signed in September 1987, selecting groundwater extraction and treatment (air stripping) of 2,000 gallons per minute (gpm) of contaminated water as an interim remedy. This RA was constructed with funding from EPA and the State and has been treating

Direction Distance Elevation

Site Database(s) EPA ID Number

SAN FERNANDO VALLEY (AREA 1) (Continued)

1000709322

EDR ID Number

contaminated groundwater since March 1989. This facility is located at 11845 Vose Street in the N. Hollywood section of Los Angeles.

A ROD for the Burbank OU was signed in June 1989, again selecting groundwater extraction and treatment of about 12,000 gpm of contaminated water. Phase I of the Burbank OU began operations in January 1996 treating groundwater at a rate of 6,000 gpm. Phase II began operations in May 1998 adding an additional 3,000 gpm to the Burbank OU's treatment canacity.

Crystal Springs (Area #2) -- LADWP has completed a focused RI/FS for this proposed RA. The Glendale OU has been separated into a North OU and a South OU based on the amount of contamination and the facilities contributing to the GW contamination. A ROD for each OU was signed on June 18, 1993 designating groundwater extraction and treatment as the interim remeday. The PRPs have formed a group and combined the RA efforts for each OU into one document. The selected alternative is GW extraction and treatment. The Glendale OU began operations in September 2000.

Verdugo and Pollock (Areas #3 and #4) --

Currently no RAs have been identified for Area #3 or for Area #4. In October 2003 US EPA proposed No Remedial Action for Verdugo Basin (Area #3).

Another contaminant of concern, hexavalent chromium, has been identified in the San Fernando Valley Groundwater

EPA and the RWQCB are currently dentifying potential sources of contamination and pursuing PRPs that may be responsible for contaminating groundwater. As these PRPs are identified, individual site investigations and mitigation activities will be pursued. Enforceable agreements and orders will be

implemented at numerous specific potential source sites within the Basin by RWQCB and DTSC

01011984

Comments: Groundwater contaminated with TCE and PCE is discovered.

Comments Date: 01011984

Comments Date:

Comments: Site covers approximately 5254 acres.

Comments Date: 04141996

Comments: Consent Decree between EPA, DTSC and settling PRPs lodged

Comments Date: 04141996

Comments: with the court. Negotiations with non-settling PRPs

Comments Date: 04141996 Comments: continue. Comments Date: 04241994

Comments: The U.S. EPA is in the process of recovering costs from

Comments Date: 04241994

Comments: the PRPs. DOJ is pursuing the cost recovery for DTSC.

Comments Date: 04241994

Comments: The cooperative PRPs are willing to settle if they are

Comments Date: 04241994

Comments: guaranteed contribution protection from the non-settling

Comments Date: 04241994

Comments: PRPs (so that they cannot be named as a party to the

Comments Date: 04241994

Comments: suit by the non-settling PRPs). DTSC is providing

Comments Date: 04241994

Direction Distance

Elevation Site Database(s) EPA ID Number

SAN FERNANDO VALLEY (AREA 1) (Continued)

1000709322

EDR ID Number

Comments: documentation to DOJ (i.e. timesheets) to determine

Comments Date: 04241994

Comments: staff time charged to the project. EPA is pursuing

Comments Date: 04241994

Comments: legal action against the non-settling PRPs to recover

Comments Date: 04241994

Comments: costs of past and future oversight.

Comments Date: 05022002

Comments: EPA issues fine against Lockheed Martin for 1.37 million for

Comments Date: 05022002

Comments: Force Majeure claim on Burbank Operable Unit.

Comments Date: 05131998

Comments: 11/17/97-The phase 2 design adds an additional well (wp-180)

Comments Date: 05131998

Comments: and pipeline for extraction and treatment at the Burbank

Comments Date: 05131998

Comments: operable unit. This adds an additional 3,000 gpm to the treatmen

Comments Date: 05131998

Comments: system. Additional amendments to the design include changing the

Comments Date: 05131998

Comments: Liquid Phase Granular Activated Carbon (LPGAC) bed system from an

Comments Date: 05131998

Comments: upflow to a downflow configuration, and the addition of a LPGAC

Comments Date: 05131998

Comments: backflush filtration system for continuous backflush to the

Comments Date: 05131998

Comments: plant's storm drain discharge.

Comments Date: 05141997

Comments: The second partial consent decree to recover DTSC's past cost is

Comments Date: 05141997

Comments: signed on May 14, 1997. This also concludes the litigation for

Comments Date: 05141997

Comments: the interim remedy at the North Hollywood OU.

Comments Date: 06201997

Comments: DTSC recovers costs in accordance with the Second Partial

Comments Date: 06201997

Comments: Consent Decree for the interim remedy at the NHOU. Two

Comments Date: 06201997

Comments: additional payments are due by 5/14/98 and and 5/14/99.

Comments Date: 06241997

Comments: A second partial Consent Decree, dated June 24, 1997, requires

Comments Date: 06241997

Comments: reimbursement to the State by Lockheed-Martin of certain past

Comments Date: 06241997

Comments: costs and annual billing for future site specific response costs.

Comments Date: 08011996

Comments: The first partial consent decree is entered by the Federal

Comments Date: 08011996

Comments: District court on August 1, 1996.

Comments Date: 08171998

Comments: A second 5-year review of remedial activities is conducted at

Comments Date: 08171998

Comments: the North Hollywood OU (NHOU) and covers operations from 1993

Comments Date: 08171998

Comments: thru 1997. The purpose was to evaluate whether the NH Interim

Comments Date: 08171998

Comments: Remedy achieved the objectives specified in the ROD. The

Direction Distance

Elevation Site Database(s) EPA ID Number

SAN FERNANDO VALLEY (AREA 1) (Continued)

1000709322

EDR ID Number

Comments Date: 08171998

Comments: findings of the 5-year review are that the objectives of the

Comments Date: 08171998

Comments: ROD have been met.

Comments Date: 09041996

Comments: Costs are recovered by DTSC in accordance with the First

Comments Date: 09041996

Comments: Partial Consent Decree for interim remedial action at the North

Comments Date: 09041996

Comments: Hollywood OU (NHOU). An additional payment is due by 08/01/97.

Comments Date: 09202001

Comments: The facility has been operating continuously with six water

Comments Date: 09202001

Comments: supply wells on line. This past quarter approximately 175

Comments Date: 09202001

Comments: million gallons of water was treated down to non-detect levels

Comments Date: 09202001 Comments: of contamination. Comments Date: 12191999

Comments: Negotiating new state superfund contract between U.S. EPA, DTSC,

Comments Date: 12191999

Comments: and the Los Angeles Department of Water and Power to provide for

Comments Date: 12191999

Comments: continued funding of operation and maintenance of the NHOU.

ID Name: CALSTARS CODE

ID Value: 300127

ID Name: CALSTARS CODE

ID Value: 300126

ID Name: BEP DATABASE PCODE

ID Value: P31031

Alternate Name: SAN FERNANDO VALLEY GW BASIN AREA 1NORTH HOLLYWOOD OUFSSAN FERNANDO VALLEY

(AREA 1)BURBANK OU

Special Programs Code: MSCA

Special Programs Name: MULTI-SITE COOPERATIVE AGREEMENT

ROD:

Full-text of USEPA Record of Decision(s) is available from EDR.

PRP:

PRP name: 2L SCREEN PRINTING CO.

A-H PLATING, INC. ACCESSORY PLATING

ADLER SCREW PRODUCTS INC.

AEROQUIP CORP. AEROQUIP CORP.

AIRPORT GROUP INTERNATIONAL, INC. AIRPORT GROUP INTERNATIONAL, INC.

ALLIED SIGNAL ALLIED SIGNAL

ANTONINI FAMILY TRUST

B.J. GRINDING
BARRON ANODIZING
BASINGER B TRUST
BASINGER C TRUST
BENDIX CORP.
BENDIX CORP.

Direction Distance

Elevation **EPA ID Number** Site Database(s)

SAN FERNANDO VALLEY (AREA 1) (Continued)

1000709322

EDR ID Number

CALIFORNIA CAR HIKERS SERVICES, INC.

CALMAT CO. CALMAT CO. CALMAT CO. CALMAT CO.

CEBALLOS, MR. CHUCK

CHASE, STUART

COOKE FAMILY TRUST (AMENDED) COOKE FAMILY TRUST (AMENDED) COOKE FAMILY TRUST (AMENDED) CRANE COMPANY/HYDRO-AIRE DIVISION CRANE COMPANY/HYDRO-AIRE DIVISION

DE KING SCREW PRODUCTS **DELTRON ENGINEERING** DYNAMIC PLATING, INC.

ELLISON, LEON

ERIK AND ELSE BRUUN-ANDERSEN TRUST ERIK AND ELSE BRUUN-ANDERSEN TRUST FLEETWOOD MACHINE PRODUCTS, INC. FLEETWOOD MACHINE PRODUCTS, INC. FLEETWOOD MACHINE PRODUCTS, INC.

FRANK GUERRORO

HASKEL. INC.

HAWKER PACIFIC CORPORATION HAWKER PACIFIC CORPORATION HAWKER PACIFIC CORPORATION

HAYWARD ASSOC, LLC

HONEYWELL INTERNATIONAL, INC. HONEYWELL INTERNATIONAL, INC. HONEYWELL INTERNATIONAL, INC. HONEYWELL INTERNATIONAL, INC.

JANCO CORPORATION JANCO CORPORATION JOHNSON, CHAD KAHR BEARING KAHR BEARING LA AGCO SALES

LAWRENCE ENGINEERING AND SUPPLY CO. LOCKHEED AERONAUTICAL SYSTEMS LOCKHEED AERONAUTICAL SYSTEMS LOCKHEED AERONAUTICAL SYSTEMS LOCKHEED AERONAUTICAL SYSTEMS LOCKHEED AERONAUTICAL SYSTEMS

Click this hyperlink while viewing on your computer to access 45 additional PRP: record(s) in the EDR Site Report.

ICIS:

Enforcement Action ID: 09-2013-2511 FRS ID: 110009267961 Program ID: FRS 110009267961

Action Name: NHOU AOC FOR RECOVERY OF RESPONSE COSTS

NORTH HOLLYWOOD WELLFIELD AREA NORTH HOLLYWOOD WELLFIELD AREA NORTH Full Address:

HOLLYWOOD CA 91601

State: California

Facility Name: SAN FERNANDO VALLEY (AREA 1) NORTH HOLLYWOOD WELLFIELD AREA Facility Address:

MAP FINDINGS Map ID

Direction Distance

Elevation Site **EPA ID Number** Database(s)

SAN FERNANDO VALLEY (AREA 1) (Continued)

1000709322

EDR ID Number

NORTH HOLLYWOOD, CA 91601

CERCLA 122h Agrmt For Cost Recovery Enforcement Action Type:

Facility County: LOS ANGELES

EPA Region #:

Enforcement Action ID: 09-2013-2511 FRS ID: 110009267961

Program ID: CERCLIS CAD980894893

Action Name: NHOU AOC FOR RECOVERY OF RESPONSE COSTS

Full Address: NORTH HOLLYWOOD WELLFIELD AREA NORTH HOLLYWOOD WELLFIELD AREA NORTH

HOLLYWOOD CA 91601

California State:

SAN FERNANDO VALLEY (AREA 1) Facility Name: Facility Address: NORTH HOLLYWOOD WELLFIELD AREA

NORTH HOLLYWOOD, CA 91601

Enforcement Action Type: CERCLA 122h Agrmt For Cost Recovery

Facility County: LOS ANGELES

EPA Region #:

Enforcement Action ID: 09-2013-2511 FRS ID: 110009267961

Program ID: DTSC-ENVIROSTOR 19990011

Action Name: NHOU AOC FOR RECOVERY OF RESPONSE COSTS

Full Address: NORTH HOLLYWOOD WELLFIELD AREA NORTH HOLLYWOOD WELLFIELD AREA NORTH

HOLLYWOOD CA 91601

State: California

Facility Name: SAN FERNANDO VALLEY (AREA 1) Facility Address: NORTH HOLLYWOOD WELLFIELD AREA NORTH HOLLYWOOD, CA 91601

Enforcement Action Type: CERCLA 122h Agrmt For Cost Recovery

LOS ANGELES Facility County:

EPA Region #:

Enforcement Action ID: 09-2013-2511 FRS ID: 110009267961

Program ID: CERCLIS CAD980894893

Action Name: NHOU AOC FOR RECOVERY OF RESPONSE COSTS

Full Address: NORTH HOLLYWOOD WELLFIELD AREA NORTH HOLLYWOOD WELLFIELD AREA NORTH

HOLLYWOOD CA 91601

California State:

Facility Name: SAN FERNANDO VALLEY (AREA 1) Facility Address: NORTH HOLLYWOOD WELLFIELD AREA

NORTH HOLLYWOOD, CA 91601

Enforcement Action Type: CERCLA 107L Filing Of Lien

Facility County: LOS ANGELES

EPA Region #:

Enforcement Action ID: 09-2013-2511 FRS ID: 110009267961

Program ID: DTSC-ENVIROSTOR 19990011

Action Name: NHOU AOC FOR RECOVERY OF RESPONSE COSTS

Full Address: NORTH HOLLYWOOD WELLFIELD AREA NORTH HOLLYWOOD WELLFIELD AREA NORTH

HOLLYWOOD CA 91601

State: California

Facility Name: SAN FERNANDO VALLEY (AREA 1) Facility Address: NORTH HOLLYWOOD WELLFIELD AREA

NORTH HOLLYWOOD, CA 91601

Direction Distance

Elevation Site Database(s) EPA ID Number

SAN FERNANDO VALLEY (AREA 1) (Continued)

1000709322

EDR ID Number

Enforcement Action Type: CERCLA 107L Filing Of Lien

Facility County: LOS ANGELES

EPA Region #:

Enforcement Action ID: 09-2013-2511
FRS ID: 110009267961
Program ID: FRS 110009267961

Action Name: NHOU AOC FOR RECOVERY OF RESPONSE COSTS

Full Address: NORTH HOLLYWOOD WELLFIELD AREA NORTH HOLLYWOOD WELLFIELD AREA NORTH

HOLLYWOOD CA 91601

State: California

Facility Name: SAN FERNANDO VALLEY (AREA 1)
Facility Address: NORTH HOLLYWOOD WELLFIELD AREA

NORTH HOLLYWOOD, CA 91601

Enforcement Action Type: CERCLA 107L Filing Of Lien

Facility County: LOS ANGELES

EPA Region #: 9

Enforcement Action ID: 09-2013-2508 FRS ID: 110009267961

Program ID: CERCLIS CAD980894893

Action Name: NHOU AOC FOR HONEYWELL NHE-2 RD

Full Address: NORTH HOLLYWOOD WELLFIELD AREA NORTH HOLLYWOOD WELLFIELD AREA NORTH

HOLLYWOOD CA 91601

State: California

Facility Name: SAN FERNANDO VALLEY (AREA 1)
Facility Address: NORTH HOLLYWOOD WELLFIELD AREA

NORTH HOLLYWOOD, CA 91601

Enforcement Action Type: CERCLA 122h Agrmt For Cost Recovery

Facility County: LOS ANGELES

EPA Region #: 9

Enforcement Action ID: 09-2013-2508 FRS ID: 110009267961

Program ID: DTSC-ENVIROSTOR 19990011

Action Name: NHOU AOC FOR HONEYWELL NHE-2 RD

Full Address: NORTH HOLLYWOOD WELLFIELD AREA NORTH HOLLYWOOD WELLFIELD AREA NORTH

HOLLYWOOD CA 91601

State: California

Facility Name: SAN FERNANDO VALLEY (AREA 1)
Facility Address: NORTH HOLLYWOOD WELLFIELD AREA

NORTH HOLLYWOOD, CA 91601

Enforcement Action Type: CERCLA 104E5A AO For Access And/Or Info

Facility County: LOS ANGELES

EPA Region #: 9

Enforcement Action ID: 09-2013-2508 FRS ID: 110009267961

Program ID: CERCLIS CAD980894893

Action Name: NHOU AOC FOR HONEYWELL NHE-2 RD

Full Address: NORTH HOLLYWOOD WELLFIELD AREA NORTH HOLLYWOOD WELLFIELD AREA NORTH

HOLLYWOOD CA 91601

State: California

Facility Name: SAN FERNANDO VALLEY (AREA 1)
Facility Address: NORTH HOLLYWOOD WELLFIELD AREA

NORTH HOLLYWOOD, CA 91601

Enforcement Action Type: CERCLA 104E5A AO For Access And/Or Info

Direction Distance

Elevation Site Database(s) EPA ID Number

SAN FERNANDO VALLEY (AREA 1) (Continued)

Facility County: LOS ANGELES

EPA Region #: 9

Enforcement Action ID: 09-2013-2508 FRS ID: 110009267961 Program ID: FRS 110009267961

Action Name: NHOU AOC FOR HONEYWELL NHE-2 RD

Full Address: NORTH HOLLYWOOD WELLFIELD AREA NORTH HOLLYWOOD WELLFIELD AREA NORTH

HOLLYWOOD CA 91601

State: California

Facility Name: SAN FERNANDO VALLEY (AREA 1)
Facility Address: NORTH HOLLYWOOD WELLFIELD AREA
NORTH HOLLYWOOD, CA 91601

NORTH HOLLTWOOD, CA 91601

Enforcement Action Type: CERCLA 104E5A AO For Access And/Or Info

Facility County: LOS ANGELES

EPA Region #: 9

Enforcement Action ID: 09-2013-2508 FRS ID: 110009267961

Program ID: CERCLIS CAD980894893

Action Name: NHOU AOC FOR HONEYWELL NHE-2 RD

Full Address: NORTH HOLLYWOOD WELLFIELD AREA NORTH HOLLYWOOD WELLFIELD AREA NORTH

HOLLYWOOD CA 91601

State: California

Facility Name: SAN FERNANDO VALLEY (AREA 1)
Facility Address: NORTH HOLLYWOOD WELLFIELD AREA
NORTH HOLLYWOOD, CA 91601

Enforcement Action Type: CERCLA 106 AO For Resp Action/Imm Haz

Facility County: LOS ANGELES

EPA Region #: 9

Enforcement Action ID: 09-2013-2508 FRS ID: 110009267961

Program ID: T10009267961

Program ID: DTSC-ENVIROSTOR 19990011

Action Name: NHOU AOC FOR HONEYWELL NHE-2 RD

Full Address: NORTH HOLLYWOOD WELLFIELD AREA NORTH HOLLYWOOD WELLFIELD AREA NORTH

HOLLYWOOD CA 91601

State: California

Facility Name: SAN FERNANDO VALLEY (AREA 1)
Facility Address: NORTH HOLLYWOOD WELLFIELD AREA

NORTH HOLLYWOOD, CA 91601

Enforcement Action Type: CERCLA 122h Agrmt For Cost Recovery

Facility County: LOS ANGELES

EPA Region #: 9

Enforcement Action ID: 09-2013-2508 FRS ID: 110009267961 Program ID: FRS 110009267961

Action Name: NHOU AOC FOR HONEYWELL NHE-2 RD

Full Address: NORTH HOLLYWOOD WELLFIELD AREA NORTH HOLLYWOOD WELLFIELD AREA NORTH

HOLLYWOOD CA 91601

State: California

Facility Name: SAN FERNANDO VALLEY (AREA 1)
Facility Address: NORTH HOLLYWOOD WELLFIELD AREA

NORTH HOLLYWOOD, CA 91601

Enforcement Action Type: CERCLA 122h Agrmt For Cost Recovery

Facility County: LOS ANGELES

EDR ID Number

1000709322

Direction Distance

Elevation Site Database(s) EPA ID Number

SAN FERNANDO VALLEY (AREA 1) (Continued)

1000709322

EDR ID Number

EPA Region #: 9

Enforcement Action ID: 09-2013-2508 FRS ID: 110009267961 Program ID: FRS 110009267961

Action Name: NHOU AOC FOR HONEYWELL NHE-2 RD

Full Address: NORTH HOLLYWOOD WELLFIELD AREA NORTH HOLLYWOOD WELLFIELD AREA NORTH

HOLLYWOOD CA 91601

State: California

Facility Name: SAN FERNANDO VALLEY (AREA 1)
Facility Address: NORTH HOLLYWOOD WELLFIELD AREA

NORTH HOLLYWOOD, CA 91601

Enforcement Action Type: CERCLA 107L Filing Of Lien

Facility County: LOS ANGELES

EPA Region #: 9

Enforcement Action ID: 09-2013-2508 FRS ID: 110009267961

Program ID: DTSC-ENVIROSTOR 19990011

Action Name: NHOU AOC FOR HONEYWELL NHE-2 RD

Full Address: NORTH HOLLYWOOD WELLFIELD AREA NORTH HOLLYWOOD WELLFIELD AREA NORTH

HOLLYWOOD CA 91601

State: California

Facility Name: SAN FERNANDO VALLEY (AREA 1)
Facility Address: NORTH HOLLYWOOD WELLFIELD AREA

NORTH HOLLYWOOD, CA 91601
Type: CERCLA 107L Filing Of Lien

Enforcement Action Type: CERCLA 107L Fili Facility County: LOS ANGELES

EPA Region #: 9

Enforcement Action ID: 09-2013-2508 FRS ID: 110009267961

Program ID: CERCLIS CAD980894893

Action Name: NHOU AOC FOR HONEYWELL NHE-2 RD

Full Address: NORTH HOLLYWOOD WELLFIELD AREA NORTH HOLLYWOOD WELLFIELD AREA NORTH

HOLLYWOOD CA 91601

State: California

Facility Name: SAN FERNANDO VALLEY (AREA 1)
Facility Address: NORTH HOLLYWOOD WELLFIELD AREA

NORTH HOLLYWOOD, CA 91601

Enforcement Action Type: CERCLA 107L Filing Of Lien

Facility County: LOS ANGELES

EPA Region #: 9

Enforcement Action ID: 09-2013-2508 FRS ID: 09-2013-2508

Program ID: DTSC-ENVIROSTOR 19990011

Action Name: NHOU AOC FOR HONEYWELL NHE-2 RD

Full Address: NORTH HOLLYWOOD WELLFIELD AREA NORTH HOLLYWOOD WELLFIELD AREA NORTH

HOLLYWOOD CA 91601

State: California

Facility Name: SAN FERNANDO VALLEY (AREA 1)
Facility Address: NORTH HOLLYWOOD WELLFIELD AREA

NORTH HOLLYWOOD, CA 91601

Enforcement Action Type: CERCLA 106 AO For Resp Action/Imm Haz

Facility County: LOS ANGELES

EPA Region #: 9

Direction Distance

Elevation Site Database(s) EPA ID Number

SAN FERNANDO VALLEY (AREA 1) (Continued)

1000709322

EDR ID Number

Enforcement Action ID: 09-2013-2508
FRS ID: 110009267961
Program ID: FRS 110009267961

Action Name: NHOU AOC FOR HONEYWELL NHE-2 RD

Full Address: NORTH HOLLYWOOD WELLFIELD AREA NORTH HOLLYWOOD WELLFIELD AREA NORTH

HOLLYWOOD CA 91601

State: California

Facility Name: SAN FERNANDO VALLEY (AREA 1)
Facility Address: NORTH HOLLYWOOD WELLFIELD AREA

NORTH HOLLYWOOD, CA 91601

Enforcement Action Type: CERCLA 106 AO For Resp Action/Imm Haz

Facility County: LOS ANGELES

EPA Region #: 9

Enforcement Action ID: 09-2012-2501 FRS ID: 110009267961

Program ID: CERCLIS CAD980894893

Action Name: NHOU AOC WITH WASTE MGMT FOR COST RECOVERY AND CIVIL PENALTY

Full Address: NORTH HOLLYWOOD WELLFIELD AREA NORTH HOLLYWOOD WELLFIELD AREA NORTH

HOLLYWOOD CA 91601

State: California

Facility Name: SAN FERNANDO VALLEY (AREA 1)
Facility Address: NORTH HOLLYWOOD WELLFIELD AREA
NORTH HOLLYWOOD, CA 91601

Enforcement Action Type: CERCLA 122h Agrmt For Cost Recovery

Facility County: LOS ANGELES

EPA Region #: 9

Enforcement Action ID: 09-2012-2501 FRS ID: 110009267961

Program ID: DTSC-ENVIROSTOR 19990011

Action Name: NHOU AOC WITH WASTE MGMT FOR COST RECOVERY AND CIVIL PENALTY

Full Address: NORTH HOLLYWOOD WELLFIELD AREA NORTH HOLLYWOOD WELLFIELD AREA NORTH

HOLLYWOOD CA 91601

State: California

Facility Name: SAN FERNANDO VALLEY (AREA 1)
Facility Address: NORTH HOLLYWOOD WELLFIELD AREA

NORTH HOLLYWOOD, CA 91601

Enforcement Action Type: CERCLA 122h Agrmt For Cost Recovery

Facility County: LOS ANGELES

EPA Region #: 9

Enforcement Action ID: 09-2012-2501
FRS ID: 110009267961
Program ID: FRS 110009267961

Action Name: NHOU AOC WITH WASTE MGMT FOR COST RECOVERY AND CIVIL PENALTY

Full Address: NORTH HOLLYWOOD WELLFIELD AREA NORTH HOLLYWOOD WELLFIELD AREA NORTH

HOLLYWOOD CA 91601

State: California

Facility Name: SAN FERNANDO VALLEY (AREA 1)
Facility Address: NORTH HOLLYWOOD WELLFIELD AREA

NORTH HOLLYWOOD, CA 91601

Enforcement Action Type: CERCLA 122h Agrmt For Cost Recovery

Facility County: LOS ANGELES

EPA Region #: 9

Enforcement Action ID: 09-2012-2500

Direction Distance

Elevation Site Database(s) EPA ID Number

SAN FERNANDO VALLEY (AREA 1) (Continued)

1000709322

EDR ID Number

FRS ID: 110009267961 Program ID: FRS 110009267961

Action Name: NHOU AOC WITH PICK-YOUR-PART FOR RECOVERY OF RESPONSE COSTS AND

PAYMENT OF CIVIL PENALTY

Full Address: NORTH HOLLYWOOD WELLFIELD AREA NORTH HOLLYWOOD WELLFIELD AREA NORTH

HOLLYWOOD CA 91601

State: California

Facility Name: SAN FERNANDO VALLEY (AREA 1)
Facility Address: NORTH HOLLYWOOD WELLFIELD AREA

NORTH HOLLYWOOD, CA 91601

Enforcement Action Type: CERCLA 122h Agrmt For Cost Recovery

Facility County: LOS ANGELES

EPA Region #: 9

Enforcement Action ID: 09-2012-2500 FRS ID: 110009267961

Program ID: DTSC-ENVIROSTOR 19990011

Action Name: NHOU AOC WITH PICK-YOUR-PART FOR RECOVERY OF RESPONSE COSTS AND

PAYMENT OF CIVIL PENALTY

Full Address: NORTH HOLLYWOOD WELLFIELD AREA NORTH HOLLYWOOD WELLFIELD AREA NORTH

HOLLYWOOD CA 91601

State: California

Facility Name: SAN FERNANDO VALLEY (AREA 1)
Facility Address: NORTH HOLLYWOOD WELLFIELD AREA
NORTH HOLLYWOOD, CA 91601

Enforcement Action Type: CERCLA 122h Agrmt For Cost Recovery

Facility County: LOS ANGELES

EPA Region #: 9

Enforcement Action ID: 09-2012-2500 FRS ID: 110009267961

Program ID: CERCLIS CAD980894893

Action Name: NHOU AOC WITH PICK-YOUR-PART FOR RECOVERY OF RESPONSE COSTS AND

PAYMENT OF CIVIL PENALTY

Full Address: NORTH HOLLYWOOD WELLFIELD AREA NORTH HOLLYWOOD WELLFIELD AREA NORTH

HOLLYWOOD CA 91601

State: California

Facility Name: SAN FERNANDO VALLEY (AREA 1)
Facility Address: NORTH HOLLYWOOD CA 21601

NORTH HOLLYWOOD, CA 91601

Enforcement Action Type: CERCLA 122h Agrmt For Cost Recovery

Facility County: LOS ANGELES

EPA Region #: 9

Enforcement Action ID: 09-2012-2500 FRS ID: 110009267961

Program ID: DTSC-ENVIROSTOR 19990011

Action Name: NHOU AOC WITH PICK-YOUR-PART FOR RECOVERY OF RESPONSE COSTS AND

PAYMENT OF CIVIL PENALTY

Full Address: NORTH HOLLYWOOD WELLFIELD AREA NORTH HOLLYWOOD WELLFIELD AREA NORTH

HOLLYWOOD CA 91601

State: California

Facility Name: SAN FERNANDO VALLEY (AREA 1)
Facility Address: NORTH HOLLYWOOD WELLFIELD AREA

NORTH HOLLYWOOD, CA 91601

Enforcement Action Type: CERCLA 106 AO For Resp Action/Imm Haz

Facility County: LOS ANGELES

MAP FINDINGS Map ID

Direction Distance

Elevation Site Database(s) **EPA ID Number**

SAN FERNANDO VALLEY (AREA 1) (Continued)

1000709322

EDR ID Number

EPA Region #: 9

Enforcement Action ID: 09-2012-2500 110009267961 FRS ID:

Program ID: CERCLIS CAD980894893

NHOU AOC WITH PICK-YOUR-PART FOR RECOVERY OF RESPONSE COSTS AND Action Name:

PAYMENT OF CIVIL PENALTY

Full Address: NORTH HOLLYWOOD WELLFIELD AREA NORTH HOLLYWOOD WELLFIELD AREA NORTH

HOLLYWOOD CA 91601

State: California

SAN FERNANDO VALLEY (AREA 1) Facility Name: NORTH HOLLYWOOD WELLFIELD AREA Facility Address:

NORTH HOLLYWOOD, CA 91601

Enforcement Action Type: CERCLA 106 AO For Resp Action/Imm Haz

Facility County: LOS ANGELES

EPA Region #:

Enforcement Action ID: 09-2012-2500 FRS ID: 110009267961 Program ID: FRS 110009267961

Action Name: NHOU AOC WITH PICK-YOUR-PART FOR RECOVERY OF RESPONSE COSTS AND

PAYMENT OF CIVIL PENALTY

Full Address: NORTH HOLLYWOOD WELLFIELD AREA NORTH HOLLYWOOD WELLFIELD AREA NORTH

HOLLYWOOD CA 91601

State: California

Facility Name: SAN FERNANDO VALLEY (AREA 1) NORTH HOLLYWOOD WELLFIELD AREA Facility Address:

NORTH HOLLYWOOD, CA 91601

Enforcement Action Type: CERCLA 106 AO For Resp Action/Imm Haz

Facility County: LOS ANGELES

EPA Region #:

Enforcement Action ID: 09-2011-2509 FRS ID: 110009267961

Program ID: CERCLIS CAD980894893

Action Name: NORTH HOLLYWOOD OPERABLE UNIT AOC FOR RD

Full Address: NORTH HOLLYWOOD WELLFIELD AREA NORTH HOLLYWOOD WELLFIELD AREA NORTH

HOLLYWOOD CA 91601

State: California

Facility Name: SAN FERNANDO VALLEY (AREA 1) Facility Address: NORTH HOLLYWOOD WELLFIELD AREA

NORTH HOLLYWOOD, CA 91601 CERCLA 122A/104A Agrmt For RI/FS

Facility County: LOS ANGELES

EPA Region #: 9

Enforcement Action Type:

Enforcement Action ID: 09-2011-2509 FRS ID: 110009267961

Program ID: DTSC-ENVIROSTOR 19990011

Action Name: NORTH HOLLYWOOD OPERABLE UNIT AOC FOR RD

NORTH HOLLYWOOD WELLFIELD AREA NORTH HOLLYWOOD WELLFIELD AREA NORTH Full Address:

HOLLYWOOD CA 91601

State: California

Facility Name: SAN FERNANDO VALLEY (AREA 1) NORTH HOLLYWOOD WELLFIELD AREA Facility Address:

NORTH HOLLYWOOD, CA 91601

Enforcement Action Type: CERCLA 122A/104A Agrmt For RI/FS

Direction Distance

Elevation Site Database(s) EPA ID Number

SAN FERNANDO VALLEY (AREA 1) (Continued)

Facility County: LOS ANGELES

EPA Region #: 9

Enforcement Action ID: 09-2011-2509
FRS ID: 110009267961
Program ID: FRS 110009267961

Action Name: NORTH HOLLYWOOD OPERABLE UNIT AOC FOR RD

Full Address: NORTH HOLLYWOOD WELLFIELD AREA NORTH HOLLYWOOD WELLFIELD AREA NORTH

HOLLYWOOD CA 91601

State: California

Facility Name: SAN FERNANDO VALLEY (AREA 1)
Facility Address: NORTH HOLLYWOOD WELLFIELD AREA

NORTH HOLLYWOOD, CA 91601

Enforcement Action Type: CERCLA 122A/104A Agrmt For RI/FS

Facility County: LOS ANGELES

EPA Region #: 9

Enforcement Action ID: 09-2011-2500 FRS ID: 110009267961

Program ID: DTSC-ENVIROSTOR 19990011

Action Name: ACCESS ORDER TO LOS ANGELES BYPRODUCTS CO.

Full Address: NORTH HOLLYWOOD WELLFIELD AREA NORTH HOLLYWOOD WELLFIELD AREA NORTH

HOLLYWOOD CA 91601

State: California

Facility Name: SAN FERNANDO VALLEY (AREA 1)
Facility Address: NORTH HOLLYWOOD WELLFIELD AREA

NORTH HOLLYWOOD, CA 91601

Enforcement Action Type: CERCLA 104E5A AO For Access And/Or Info

Facility County: LOS ANGELES

EPA Region #: 9

Enforcement Action ID: 09-2011-2500 FRS ID: 110009267961 Program ID: FRS 110009267961

Action Name: ACCESS ORDER TO LOS ANGELES BYPRODUCTS CO.

Full Address: NORTH HOLLYWOOD WELLFIELD AREA NORTH HOLLYWOOD WELLFIELD AREA NORTH

HOLLYWOOD CA 91601

State: California

Facility Name: SAN FERNANDO VALLEY (AREA 1)
Facility Address: NORTH HOLLYWOOD WELLFIELD AREA

NORTH HOLLYWOOD, CA 91601

Enforcement Action Type: CERCLA 104E5A AO For Access And/Or Info

Facility County: LOS ANGELES

EPA Region #: 9

Enforcement Action ID: 09-2011-2500 FRS ID: 110009267961

Program ID: CERCLIS CAD980894893

Action Name: ACCESS ORDER TO LOS ANGELES BYPRODUCTS CO.

Full Address: NORTH HOLLYWOOD WELLFIELD AREA NORTH HOLLYWOOD WELLFIELD AREA NORTH

HOLLYWOOD CA 91601

State: California

Facility Name: SAN FERNANDO VALLEY (AREA 1)
Facility Address: NORTH HOLLYWOOD WELLFIELD AREA

NORTH HOLLYWOOD, CA 91601

Enforcement Action Type: CERCLA 104E5A AO For Access And/Or Info

Facility County: LOS ANGELES

EDR ID Number

1000709322

Direction Distance

Elevation Site Database(s) EPA ID Number

SAN FERNANDO VALLEY (AREA 1) (Continued)

1000709322

EDR ID Number

EPA Region #: 9

Enforcement Action ID: 09-2010-2519 FRS ID: 110009267961

Program ID: CERCLIS CAD980894893
Action Name: LYONDELL BANKRUPTCY (NC)

Full Address: NORTH HOLLYWOOD WELLFIELD AREA NORTH HOLLYWOOD WELLFIELD AREA NORTH

HOLLYWOOD CA 91601

State: California

Facility Name: SAN FERNANDO VALLEY (AREA 1)
Facility Address: NORTH HOLLYWOOD WELLFIELD AREA

NORTH HOLLYWOOD, CA 91601

Enforcement Action Type: Bankruptcy
Facility County: LOS ANGELES

EPA Region #: 9

Enforcement Action ID: 09-2010-2519 FRS ID: 110009267961

Program ID: DTSC-ENVIROSTOR 19990011
Action Name: LYONDELL BANKRUPTCY (NC)

Full Address: NORTH HOLLYWOOD WELLFIELD AREA NORTH HOLLYWOOD WELLFIELD AREA NORTH

HOLLYWOOD CA 91601

State: California

Facility Name: SAN FERNANDO VALLEY (AREA 1)
Facility Address: NORTH HOLLYWOOD WELLFIELD AREA

NORTH HOLLYWOOD, CA 91601

Enforcement Action Type: Bankruptcy
Facility County: LOS ANGELES

EPA Region #: 9

Enforcement Action ID: 09-2010-2519
FRS ID: 110009267961
Program ID: FRS 110009267961

Action Name: LYONDELL BANKRUPTCY (NC)

Full Address: NORTH HOLLYWOOD WELLFIELD AREA NORTH HOLLYWOOD WELLFIELD AREA NORTH

HOLLYWOOD CA 91601

State: California

Facility Name: SAN FERNANDO VALLEY (AREA 1)
Facility Address: NORTH HOLLYWOOD WELLFIELD AREA

NORTH HOLLYWOOD, CA 91601

Enforcement Action Type: Bankruptcy
Facility County: LOS ANGELES

EPA Region #: 9

Enforcement Action ID: 09-2010-2505 FRS ID: 09-2010-2505 110009267961

Program ID: CERCLIS CAD980894893

Action Name: NORTH HOLLYWOOD AO FOR RI WITH HONEYWELL INTL INC

Full Address: NORTH HOLLYWOOD WELLFIELD AREA NORTH HOLLYWOOD WELLFIELD AREA NORTH

HOLLYWOOD CA 91601

State: California

Facility Name: SAN FERNANDO VALLEY (AREA 1)
Facility Address: NORTH HOLLYWOOD WELLFIELD AREA

NORTH HOLLYWOOD, CA 91601

Enforcement Action Type: CERCLA 122A/104A Agrmt For RI/FS

Facility County: LOS ANGELES

EPA Region #: 9

Direction Distance

Elevation Site Database(s) EPA ID Number

SAN FERNANDO VALLEY (AREA 1) (Continued)

1000709322

EDR ID Number

Enforcement Action ID: 09-2010-2505
FRS ID: 110009267961
Program ID: FRS 110009267961

Action Name: NORTH HOLLYWOOD AO FOR RI WITH HONEYWELL INTL INC

Full Address: NORTH HOLLYWOOD WELLFIELD AREA NORTH HOLLYWOOD WELLFIELD AREA NORTH

HOLLYWOOD CA 91601

State: California

Facility Name: SAN FERNANDO VALLEY (AREA 1)
Facility Address: NORTH HOLLYWOOD WELLFIELD AREA

NORTH HOLLYWOOD, CA 91601

Enforcement Action Type: CERCLA 122A/104A Agrmt For RI/FS

Facility County: LOS ANGELES

EPA Region #: 9

Enforcement Action ID: 09-2010-2505 FRS ID: 110009267961

Program ID: DTSC-ENVIROSTOR 19990011

Action Name: NORTH HOLLYWOOD AO FOR RI WITH HONEYWELL INTL INC

Full Address: NORTH HOLLYWOOD WELLFIELD AREA NORTH HOLLYWOOD WELLFIELD AREA NORTH

HOLLYWOOD CA 91601

State: California

Facility Name: SAN FERNANDO VALLEY (AREA 1)
Facility Address: NORTH HOLLYWOOD WELLFIELD AREA
NORTH HOLLYWOOD, CA 91601

Enforcement Action Type: CERCLA 122A/104A Agrmt For RI/FS

Facility County: LOS ANGELES

EPA Region #: 9

Enforcement Action ID: 09-2008-2527
FRS ID: 110009267961
Program ID: FRS 110009267961

Action Name: NORTH HOLLYWOOD 106A ORDER FOR GROUNDWATER

Full Address: NORTH HOLLYWOOD WELLFIELD AREA NORTH HOLLYWOOD WELLFIELD AREA NORTH

HOLLYWOOD CA 91601

State: California

Facility Name: SAN FERNANDO VALLEY (AREA 1)
Facility Address: NORTH HOLLYWOOD WELLFIELD AREA

NORTH HOLLYWOOD, CA 91601

Enforcement Action Type: CERCLA 106 AO For Resp Action/Imm Haz

Facility County: LOS ANGELES

EPA Region #: 9

Enforcement Action ID: 09-2008-2527 FRS ID: 110009267961

Program ID: DTSC-ENVIROSTOR 19990011

Action Name: NORTH HOLLYWOOD 106A ORDER FOR GROUNDWATER

Full Address: NORTH HOLLYWOOD WELLFIELD AREA NORTH HOLLYWOOD WELLFIELD AREA NORTH

HOLLYWOOD CA 91601

State: California

Facility Name: SAN FERNANDO VALLEY (AREA 1)
Facility Address: NORTH HOLLYWOOD WELLFIELD AREA
NORTH HOLLYWOOD, CA 91601

Enforcement Action Type: CERCLA 106 AO For Resp Action/Imm Haz

Facility County: LOS ANGELES

EPA Region #: 9

Enforcement Action ID: 09-2008-2527

Direction Distance

Elevation Site Database(s) EPA ID Number

SAN FERNANDO VALLEY (AREA 1) (Continued)

1000709322

EDR ID Number

FRS ID: 110009267961

Program ID: CERCLIS CAD980894893

Action Name: NORTH HOLLYWOOD 106A ORDER FOR GROUNDWATER

Full Address: NORTH HOLLYWOOD WELLFIELD AREA NORTH HOLLYWOOD WELLFIELD AREA NORTH

HOLLYWOOD CA 91601

State: California

Facility Name: SAN FERNANDO VALLEY (AREA 1)
Facility Address: NORTH HOLLYWOOD WELLFIELD AREA

NORTH HOLLYWOOD, CA 91601

Enforcement Action Type: CERCLA 106 AO For Resp Action/Imm Haz

Facility County: LOS ANGELES

EPA Region #: 9

Enforcement Action ID: 09-2008-2521
FRS ID: 110009267961
Program ID: FRS 110009267961

Action Name: SAN FERNANDO AREA 1 122H AOC W/ HONEYWELL, LOCKHEED

Full Address: NORTH HOLLYWOOD WELLFIELD AREA NORTH HOLLYWOOD WELLFIELD AREA NORTH

HOLLYWOOD CA 91601

State: California

Facility Name: SAN FERNANDO VALLEY (AREA 1)
Facility Address: NORTH HOLLYWOOD WELLFIELD AREA

NORTH HOLLYWOOD, CA 91601

Enforcement Action Type: CERCLA 122h Agrmt For Cost Recovery

Facility County: LOS ANGELES

EPA Region #: 9

Enforcement Action ID: 09-2008-2521 FRS ID: 110009267961

Program ID: DTSC-ENVIROSTOR 19990011

Action Name: SAN FERNANDO AREA 1 122H AOC W/ HONEYWELL, LOCKHEED

Full Address: NORTH HOLLYWOOD WELLFIELD AREA NORTH HOLLYWOOD WELLFIELD AREA NORTH

HOLLYWOOD CA 91601

State: California

Facility Name: SAN FERNANDO VALLEY (AREA 1)
Facility Address: NORTH HOLLYWOOD WELLFIELD AREA

NORTH HOLLYWOOD, CA 91601

Enforcement Action Type: CERCLA 122h Agrmt For Cost Recovery

Facility County: LOS ANGELES

EPA Region #: 9

Enforcement Action ID: 09-2008-2521 FRS ID: 110009267961

Program ID: CERCLIS CAD980894893

Action Name: SAN FERNANDO AREA 1 122H AOC W/ HONEYWELL, LOCKHEED

Full Address: NORTH HOLLYWOOD WELLFIELD AREA NORTH HOLLYWOOD WELLFIELD AREA NORTH

HOLLYWOOD CA 91601

State: California

Facility Name: SAN FERNANDO VALLEY (AREA 1)
Facility Address: NORTH HOLLYWOOD WELLFIELD AREA

NORTH HOLLYWOOD, CA 91601

Enforcement Action Type: CERCLA 122h Agrmt For Cost Recovery

Facility County: LOS ANGELES

EPA Region #: 9

Enforcement Action ID: 09-1997-0172 FRS ID: 110009267961

Direction Distance

Elevation Site Database(s) EPA ID Number

SAN FERNANDO VALLEY (AREA 1) (Continued)

1000709322

EDR ID Number

Program ID: FRS 110009267961 Action Name: LOCKHEED MARTIN

Full Address: NORTH HOLLYWOOD WELLFIELD AREA NORTH HOLLYWOOD WELLFIELD AREA NORTH

HOLLYWOOD CA 91601

State: California

Facility Name: SAN FERNANDO VALLEY (AREA 1)
Facility Address: NORTH HOLLYWOOD WELLFIELD AREA

NORTH HOLLYWOOD, CA 91601

Enforcement Action Type: Civil Judicial Action Facility County: LOS ANGELES

EPA Region #: 9

Enforcement Action ID: 09-1997-0172 FRS ID: 110009267961

Program ID: CERCLIS CAD980894893
Action Name: LOCKHEED MARTIN

Full Address: NORTH HOLLYWOOD WELLFIELD AREA NORTH HOLLYWOOD WELLFIELD AREA NORTH

HOLLYWOOD CA 91601

State: California

Facility Name: SAN FERNANDO VALLEY (AREA 1)
Facility Address: NORTH HOLLYWOOD WELLFIELD AREA

NORTH HOLLYWOOD, CA 91601

Enforcement Action Type: Civil Judicial Action Facility County: LOS ANGELES

EPA Region #: 9

Enforcement Action ID: 09-1997-0172 FRS ID: 110009267961

Program ID: DTSC-ENVIROSTOR 19990011

Action Name: LOCKHEED MARTIN

Full Address: NORTH HOLLYWOOD WELLFIELD AREA NORTH HOLLYWOOD WELLFIELD AREA NORTH

HOLLYWOOD CA 91601

State: California

Facility Name: SAN FERNANDO VALLEY (AREA 1)
Facility Address: NORTH HOLLYWOOD WELLFIELD AREA

NORTH HOLLYWOOD, CA 91601

Enforcement Action Type: Civil Judicial Action Facility County: LOS ANGELES

EPA Region #: 9

Enforcement Action ID: 09-1997-0015 FRS ID: 110009267961

Program ID: CERCLIS CAD980894893

Action Name: SAN FERNANDO GLENDALE (NORTH AND SOUTH)

Full Address: NORTH HOLLYWOOD WELLFIELD AREA NORTH HOLLYWOOD WELLFIELD AREA NORTH

HOLLYWOOD CA 91601

State: California

Facility Name: SAN FERNANDO VALLEY (AREA 1)
Facility Address: NORTH HOLLYWOOD WELLFIELD AREA

NORTH HOLLYWOOD, CA 91601

Enforcement Action Type: Civil Judicial Action Facility County: LOS ANGELES

EPA Region #: 9

Enforcement Action ID: 09-1997-0015 FRS ID: 110009267961

Program ID: DTSC-ENVIROSTOR 19990011

Direction Distance

Elevation Site Database(s) EPA ID Number

SAN FERNANDO VALLEY (AREA 1) (Continued)

1000709322

EDR ID Number

Action Name: SAN FERNANDO GLENDALE (NORTH AND SOUTH)

Full Address: NORTH HOLLYWOOD WELLFIELD AREA NORTH HOLLYWOOD WELLFIELD AREA NORTH

HOLLYWOOD CA 91601

State: California

Facility Name: SAN FERNANDO VALLEY (AREA 1)
Facility Address: NORTH HOLLYWOOD WELLFIELD AREA

NORTH HOLLYWOOD, CA 91601

Enforcement Action Type: Civil Judicial Action Facility County: LOS ANGELES

EPA Region #: 9

Enforcement Action ID: 09-1997-0015 FRS ID: 110009267961 Program ID: FRS 110009267961

Action Name: SAN FERNANDO GLENDALE (NORTH AND SOUTH)

Full Address: NORTH HOLLYWOOD WELLFIELD AREA NORTH HOLLYWOOD WELLFIELD AREA NORTH

HOLLYWOOD CA 91601

State: California

Facility Name: SAN FERNANDO VALLEY (AREA 1)
Facility Address: NORTH HOLLYWOOD WELLFIELD AREA

NORTH HOLLYWOOD, CA 91601

Enforcement Action Type: Civil Judicial Action Facility County: LOS ANGELES

EPA Region #: 9

Enforcement Action ID: 09-1997-0014
FRS ID: 110009267961
Program ID: FRS 110009267961

Action Name: SAN FERNANDO, GLENDALE

Full Address: NORTH HOLLYWOOD WELLFIELD AREA NORTH HOLLYWOOD WELLFIELD AREA NORTH

HOLLYWOOD CA 91601

State: California

Facility Name: SAN FERNANDO VALLEY (AREA 1)
Facility Address: NORTH HOLLYWOOD WELLFIELD AREA

NORTH HOLLYWOOD, CA 91601

Enforcement Action Type: CERCLA 106 AO For Resp Action/Imm Haz

Facility County: LOS ANGELES

EPA Region #: 9

Enforcement Action ID: 09-1997-0014 FRS ID: 110009267961

Program ID: DTSC-ENVIROSTOR 19990011
Action Name: SAN FERNANDO, GLENDALE

Full Address: NORTH HOLLYWOOD WELLFIELD AREA NORTH HOLLYWOOD WELLFIELD AREA NORTH

HOLLYWOOD CA 91601

State: California

Facility Name: SAN FERNANDO VALLEY (AREA 1)
Facility Address: NORTH HOLLYWOOD WELLFIELD AREA
NORTH HOLLYWOOD, CA 91601

Enforcement Action Type: CERCLA 106 AO For Resp Action/Imm Haz

Facility County: LOS ANGELES

EPA Region #: 9

Enforcement Action ID: 09-1997-0014 FRS ID: 110009267961

Program ID: CERCLIS CAD980894893
Action Name: SAN FERNANDO, GLENDALE

Direction Distance

Elevation Site Database(s) EPA ID Number

SAN FERNANDO VALLEY (AREA 1) (Continued)

1000709322

EDR ID Number

Full Address: NORTH HOLLYWOOD WELLFIELD AREA NORTH HOLLYWOOD WELLFIELD AREA NORTH

HOLLYWOOD CA 91601

State: California

Facility Name: SAN FERNANDO VALLEY (AREA 1)
Facility Address: NORTH HOLLYWOOD WELLFIELD AREA

NORTH HOLLYWOOD, CA 91601

Enforcement Action Type: CERCLA 106 AO For Resp Action/Imm Haz

Facility County: LOS ANGELES

EPA Region #: 9

Enforcement Action ID: 09-1993-0010
FRS ID: 110009267961
Program ID: FRS 110009267961

Action Name: ALLIED-SIGNAL INCORPORATED

Full Address: NORTH HOLLYWOOD WELLFIELD AREA NORTH HOLLYWOOD WELLFIELD AREA NORTH

HOLLYWOOD CA 91601

State: California

Facility Name: SAN FERNANDO VALLEY (AREA 1)
Facility Address: NORTH HOLLYWOOD WELLFIELD AREA

NORTH HOLLYWOOD, CA 91601

Enforcement Action Type: Civil Judicial Action Facility County: LOS ANGELES

EPA Region #: 9

Enforcement Action ID: 09-1993-0010 FRS ID: 110009267961

Program ID: CERCLIS CAD980894893
Action Name: ALLIED-SIGNAL INCORPORATED

Full Address: NORTH HOLLYWOOD WELLFIELD AREA NORTH HOLLYWOOD WELLFIELD AREA NORTH

HOLLYWOOD CA 91601

State: California

Facility Name: SAN FERNANDO VALLEY (AREA 1)
Facility Address: NORTH HOLLYWOOD WELLFIELD AREA

NORTH HOLLYWOOD, CA 91601

Enforcement Action Type: Civil Judicial Action Facility County: LOS ANGELES

EPA Region #: 9

Enforcement Action ID: 09-1993-0010 FRS ID: 110009267961

Program ID: DTSC-ENVIROSTOR 19990011
Action Name: ALLIED-SIGNAL INCORPORATED

Full Address: NORTH HOLLYWOOD WELLFIELD AREA NORTH HOLLYWOOD WELLFIELD AREA NORTH

HOLLYWOOD CA 91601

State: California

Facility Name: SAN FERNANDO VALLEY (AREA 1)
Facility Address: NORTH HOLLYWOOD WELLFIELD AREA

NORTH HOLLYWOOD, CA 91601

Enforcement Action Type: Civil Judicial Action Facility County: LOS ANGELES

EPA Region #: 9

Enforcement Action ID: 09-1991-0016 FRS ID: 110009267961

Program ID: CERCLIS CAD980894893
Action Name: CITY OF BURBANK

Full Address: NORTH HOLLYWOOD WELLFIELD AREA NORTH HOLLYWOOD WELLFIELD AREA NORTH

Direction Distance

Elevation Site Database(s) EPA ID Number

SAN FERNANDO VALLEY (AREA 1) (Continued)

1000709322

EDR ID Number

HOLLYWOOD CA 91601

State: California

Facility Name: SAN FERNANDO VALLEY (AREA 1)
Facility Address: NORTH HOLLYWOOD WELLFIELD AREA

NORTH HOLLYWOOD, CA 91601

Enforcement Action Type: Civil Judicial Action Facility County: LOS ANGELES

EPA Region #: 9

Enforcement Action ID: 09-1991-0016 FRS ID: 110009267961

Program ID: DTSC-ENVIROSTOR 19990011

Action Name: CITY OF BURBANK

Full Address: NORTH HOLLYWOOD WELLFIELD AREA NORTH HOLLYWOOD WELLFIELD AREA NORTH

HOLLYWOOD CA 91601

State: California

Facility Name: SAN FERNANDO VALLEY (AREA 1)
Facility Address: NORTH HOLLYWOOD WELLFIELD AREA

NORTH HOLLYWOOD, CA 91601

Enforcement Action Type: Civil Judicial Action Facility County: LOS ANGELES

EPA Region #: 9

Enforcement Action ID: 09-1991-0016
FRS ID: 110009267961
Program ID: FRS 110009267961
Action Name: CITY OF BURBANK

Full Address: NORTH HOLLYWOOD WELLFIELD AREA NORTH HOLLYWOOD WELLFIELD AREA NORTH

HOLLYWOOD CA 91601

State: California

Facility Name: SAN FERNANDO VALLEY (AREA 1)
Facility Address: NORTH HOLLYWOOD WELLFIELD AREA

NORTH HOLLYWOOD, CA 91601

Enforcement Action Type: Civil Judicial Action Facility County: LOS ANGELES

EPA Region #: 9

Program ID: CERCLIS CAD980894893

Facility Name: SAN FERNANDO VALLEY (AREA 1)
Address: NORTH HOLLYWOOD WELLFIELD AREA

Tribal Indicator: N Fed Facility: No

NAIC Code: Not reported SIC Code: Not reported

Program ID: DTSC-ENVIROSTOR 19990011
Facility Name: SAN FERNANDO VALLEY (AREA 1)
Address: NORTH HOLLYWOOD WELLFIELD AREA

Tribal Indicator: N Fed Facility: No

NAIC Code: Not reported SIC Code: Not reported

Program ID: FRS 110009267961

Facility Name: SAN FERNANDO VALLEY (AREA 1)
Address: NORTH HOLLYWOOD WELLFIELD AREA

MAP FINDINGS Map ID

Direction Distance

EDR ID Number Elevation Site Database(s) **EPA ID Number**

SAN FERNANDO VALLEY (AREA 1) (Continued)

1000709322

Tribal Indicator: Ν Fed Facility: No

NAIC Code: Not reported SIC Code: Not reported

CERCLIS CAD980894893 Program ID:

Facility Name: SAN FERNANDO VALLEY (AREA 1) NORTH HOLLYWOOD WELLFIELD AREA Address:

Tribal Indicator: Ν Fed Facility: No

NAIC Code: Not reported SIC Code: Not reported

Program ID: DTSC-ENVIROSTOR 19990011 Facility Name: SAN FERNANDO VALLEY (AREA 1) NORTH HOLLYWOOD WELLFIELD AREA Address:

Tribal Indicator: Ν Fed Facility: No

NAIC Code: Not reported SIC Code: Not reported

Program ID: FRS 110009267961

Facility Name: SAN FERNANDO VALLEY (AREA 1) Address: NORTH HOLLYWOOD WELLFIELD AREA

Tribal Indicator: Ν Fed Facility: No

NAIC Code: Not reported SIC Code: Not reported

CERCLIS CAD980894893 Program ID:

Facility Name: SAN FERNANDO VALLEY (AREA 1) Address: NORTH HOLLYWOOD WELLFIELD AREA

Tribal Indicator: Fed Facility: No

NAIC Code: Not reported SIC Code: Not reported

Program ID: DTSC-ENVIROSTOR 19990011 Facility Name: SAN FERNANDO VALLEY (AREA 1) NORTH HOLLYWOOD WELLFIELD AREA Address:

Tribal Indicator: Ν Fed Facility: No

NAIC Code: Not reported SIC Code: Not reported

FRS 110009267961 Program ID:

Facility Name: SAN FERNANDO VALLEY (AREA 1) NORTH HOLLYWOOD WELLFIELD AREA Address:

Tribal Indicator: Ν Fed Facility: No

NAIC Code: Not reported SIC Code: Not reported

CERCLIS CAD980894893 Program ID:

SAN FERNANDO VALLEY (AREA 1) Facility Name: Address: NORTH HOLLYWOOD WELLFIELD AREA

Tribal Indicator: Ν

MAP FINDINGS Map ID

Direction Distance

EDR ID Number Elevation Site Database(s) **EPA ID Number**

SAN FERNANDO VALLEY (AREA 1) (Continued)

1000709322

Fed Facility: No

NAIC Code: Not reported SIC Code: Not reported

Program ID: DTSC-ENVIROSTOR 19990011 Facility Name: SAN FERNANDO VALLEY (AREA 1) Address: NORTH HOLLYWOOD WELLFIELD AREA

Tribal Indicator: Fed Facility: No

NAIC Code: Not reported SIC Code: Not reported

Program ID: FRS 110009267961

Facility Name: SAN FERNANDO VALLEY (AREA 1) Address: NORTH HOLLYWOOD WELLFIELD AREA

Tribal Indicator: Fed Facility: No

NAIC Code: Not reported SIC Code: Not reported

Program ID: CERCLIS CAD980894893

SAN FERNANDO VALLEY (AREA 1) Facility Name: Address: NORTH HOLLYWOOD WELLFIELD AREA

Tribal Indicator: Ν Fed Facility: No

NAIC Code: Not reported SIC Code: Not reported

DTSC-ENVIROSTOR 19990011 Program ID: SAN FERNANDO VALLEY (AREA 1) Facility Name: Address: NORTH HOLLYWOOD WELLFIELD AREA

Tribal Indicator: Ν Fed Facility: No

NAIC Code: Not reported SIC Code: Not reported

Program ID: FRS 110009267961

Facility Name: SAN FERNANDO VALLEY (AREA 1) NORTH HOLLYWOOD WELLFIELD AREA Address:

Tribal Indicator: Ν Fed Facility: No

NAIC Code: Not reported SIC Code: Not reported

CERCLIS CAD980894893 Program ID:

Facility Name: SAN FERNANDO VALLEY (AREA 1) Address: NORTH HOLLYWOOD WELLFIELD AREA

Tribal Indicator: Fed Facility: No

NAIC Code: Not reported SIC Code: Not reported

Program ID: DTSC-ENVIROSTOR 19990011 Facility Name: SAN FERNANDO VALLEY (AREA 1) NORTH HOLLYWOOD WELLFIELD AREA Address:

Tribal Indicator: Fed Facility: No

Direction Distance

Elevation Site Database(s) EPA ID Number

SAN FERNANDO VALLEY (AREA 1) (Continued)

1000709322

EDR ID Number

NAIC Code: Not reported SIC Code: Not reported

Program ID: FRS 110009267961

Facility Name: SAN FERNANDO VALLEY (AREA 1)
Address: NORTH HOLLYWOOD WELLFIELD AREA

Tribal Indicator: N Fed Facility: No

NAIC Code: Not reported SIC Code: Not reported

Program ID: CERCLIS CAD980894893

Facility Name: SAN FERNANDO VALLEY (AREA 1)
Address: NORTH HOLLYWOOD WELLFIELD AREA

Tribal Indicator: N Fed Facility: No

NAIC Code: Not reported SIC Code: Not reported

Program ID: DTSC-ENVIROSTOR 19990011
Facility Name: SAN FERNANDO VALLEY (AREA 1)
Address: NORTH HOLLYWOOD WELLFIELD AREA

Tribal Indicator: N Fed Facility: No

NAIC Code: Not reported SIC Code: Not reported

Program ID: FRS 110009267961

Facility Name: SAN FERNANDO VALLEY (AREA 1)
Address: NORTH HOLLYWOOD WELLFIELD AREA

Tribal Indicator: N Fed Facility: No

NAIC Code: Not reported SIC Code: Not reported

Program ID: CERCLIS CAD980894893

Facility Name: SAN FERNANDO VALLEY (AREA 1)
Address: NORTH HOLLYWOOD WELLFIELD AREA

Tribal Indicator: N Fed Facility: No

NAIC Code: Not reported SIC Code: Not reported

Program ID: DTSC-ENVIROSTOR 19990011
Facility Name: SAN FERNANDO VALLEY (AREA 1)
Address: NORTH HOLLYWOOD WELLFIELD AREA

Tribal Indicator: N Fed Facility: No

NAIC Code: Not reported SIC Code: Not reported

Program ID: FRS 110009267961

Facility Name: SAN FERNANDO VALLEY (AREA 1)
Address: NORTH HOLLYWOOD WELLFIELD AREA

Tribal Indicator: N Fed Facility: No

NAIC Code: Not reported

Direction Distance

Elevation Site Database(s) EPA ID Number

SAN FERNANDO VALLEY (AREA 1) (Continued)

1000709322

EDR ID Number

SIC Code: Not reported

Program ID: CERCLIS CAD980894893

Facility Name: SAN FERNANDO VALLEY (AREA 1)
Address: NORTH HOLLYWOOD WELLFIELD AREA

Tribal Indicator: N Fed Facility: No

NAIC Code: Not reported SIC Code: Not reported

Program ID: DTSC-ENVIROSTOR 19990011
Facility Name: SAN FERNANDO VALLEY (AREA 1)
Address: NORTH HOLLYWOOD WELLFIELD AREA

Tribal Indicator: N Fed Facility: No

NAIC Code: Not reported SIC Code: Not reported

Program ID: FRS 110009267961

Facility Name: SAN FERNANDO VALLEY (AREA 1)
Address: NORTH HOLLYWOOD WELLFIELD AREA

Tribal Indicator: N Fed Facility: No

NAIC Code: Not reported SIC Code: Not reported

Program ID: CERCLIS CAD980894893

Facility Name: SAN FERNANDO VALLEY (AREA 1)
Address: NORTH HOLLYWOOD WELLFIELD AREA

Tribal Indicator: N Fed Facility: No

NAIC Code: Not reported SIC Code: Not reported

Program ID: DTSC-ENVIROSTOR 19990011
Facility Name: SAN FERNANDO VALLEY (AREA 1)
Address: NORTH HOLLYWOOD WELLFIELD AREA

Tribal Indicator: N Fed Facility: No

NAIC Code: Not reported SIC Code: Not reported

Program ID: FRS 110009267961

Facility Name: SAN FERNANDO VALLEY (AREA 1)
Address: NORTH HOLLYWOOD WELLFIELD AREA

Tribal Indicator: N Fed Facility: No

NAIC Code: Not reported SIC Code: Not reported

Program ID: CERCLIS CAD980894893

Facility Name: SAN FERNANDO VALLEY (AREA 1)
Address: NORTH HOLLYWOOD WELLFIELD AREA

Tribal Indicator: N Fed Facility: No

NAIC Code: Not reported SIC Code: Not reported

Direction Distance

Elevation Site Database(s) EPA ID Number

SAN FERNANDO VALLEY (AREA 1) (Continued)

1000709322

EDR ID Number

Program ID: DTSC-ENVIROSTOR 19990011
Facility Name: SAN FERNANDO VALLEY (AREA 1)
Address: NORTH HOLLYWOOD WELLFIELD AREA

Tribal Indicator: N Fed Facility: No

NAIC Code: Not reported SIC Code: Not reported

Program ID: FRS 110009267961

Facility Name: SAN FERNANDO VALLEY (AREA 1)
Address: NORTH HOLLYWOOD WELLFIELD AREA

Tribal Indicator: N Fed Facility: No

NAIC Code: Not reported SIC Code: Not reported

Program ID: CERCLIS CAD980894893

Facility Name: SAN FERNANDO VALLEY (AREA 1)
Address: NORTH HOLLYWOOD WELLFIELD AREA

Tribal Indicator: N Fed Facility: No

NAIC Code: Not reported SIC Code: Not reported

Program ID: DTSC-ENVIROSTOR 19990011
Facility Name: SAN FERNANDO VALLEY (AREA 1)
Address: NORTH HOLLYWOOD WELLFIELD AREA

Tribal Indicator: N Fed Facility: No

NAIC Code: Not reported SIC Code: Not reported

Program ID: FRS 110009267961

Facility Name: SAN FERNANDO VALLEY (AREA 1)
Address: NORTH HOLLYWOOD WELLFIELD AREA

Tribal Indicator: N Fed Facility: No

NAIC Code: Not reported SIC Code: Not reported

Program ID: CERCLIS CAD980894893

Facility Name: SAN FERNANDO VALLEY (AREA 1)
Address: NORTH HOLLYWOOD WELLFIELD AREA

Tribal Indicator: N Fed Facility: No

NAIC Code: Not reported SIC Code: Not reported

Program ID: DTSC-ENVIROSTOR 19990011
Facility Name: SAN FERNANDO VALLEY (AREA 1)
Address: NORTH HOLLYWOOD WELLFIELD AREA

Tribal Indicator: N Fed Facility: No

NAIC Code: Not reported SIC Code: Not reported

Program ID: FRS 110009267961

Direction Distance

Elevation Site Database(s) EPA ID Number

SAN FERNANDO VALLEY (AREA 1) (Continued)

1000709322

EDR ID Number

Facility Name: SAN FERNANDO VALLEY (AREA 1)
Address: NORTH HOLLYWOOD WELLFIELD AREA

Tribal Indicator: N Fed Facility: No

NAIC Code: Not reported SIC Code: Not reported

Program ID: CERCLIS CAD980894893

Facility Name: SAN FERNANDO VALLEY (AREA 1)
Address: NORTH HOLLYWOOD WELLFIELD AREA

Tribal Indicator: N Fed Facility: No

NAIC Code: Not reported SIC Code: Not reported

Program ID: DTSC-ENVIROSTOR 19990011
Facility Name: SAN FERNANDO VALLEY (AREA 1)
Address: NORTH HOLLYWOOD WELLFIELD AREA

Tribal Indicator: N Fed Facility: No

NAIC Code: Not reported SIC Code: Not reported

Program ID: FRS 110009267961

Facility Name: SAN FERNANDO VALLEY (AREA 1)
Address: NORTH HOLLYWOOD WELLFIELD AREA

Tribal Indicator: N Fed Facility: No

NAIC Code: Not reported SIC Code: Not reported

Program ID: CERCLIS CAD980894893

Facility Name: SAN FERNANDO VALLEY (AREA 1)
Address: NORTH HOLLYWOOD WELLFIELD AREA

Tribal Indicator: N Fed Facility: No

NAIC Code: Not reported SIC Code: Not reported

Program ID: DTSC-ENVIROSTOR 19990011
Facility Name: SAN FERNANDO VALLEY (AREA 1)
Address: NORTH HOLLYWOOD WELLFIELD AREA

Tribal Indicator: N Fed Facility: No

NAIC Code: Not reported SIC Code: Not reported

Program ID: FRS 110009267961

Facility Name: SAN FERNANDO VALLEY (AREA 1)
Address: NORTH HOLLYWOOD WELLFIELD AREA

Tribal Indicator: N Fed Facility: No

NAIC Code: Not reported SIC Code: Not reported

CONSENT:

EPA ID: CAD980894893

Direction Distance Elevation

on Site Database(s) EPA ID Number

SAN FERNANDO VALLEY (AREA 1) (Continued)

1000709322

EDR ID Number

Site ID: Not reported

Case Title: U.S. V. ALLIED-SIGNAL, ET AL.

Court Num: 93-6490
District: California, Cent
Entered Date: 19970514

Full-text of the consent decree for this site issued by the United States District Court is available from EDR. Contact your EDR Account

Executive.

FINDS:

Registry ID: 110009267961

Environmental Interest/Information System

California Department of Toxic Substances Control EnviroStor System (DTSC-EnviroStor) is an online search and Geographic Information System (GIS) tool for identifying sites that have known contamination or sites for which there may be reasons to investigate further. The EnviroStor database includes the following site types: Federal Superfund sites (National Priorities List (NPL)); State Response, including Military Facilities and State Superfund; Voluntary Cleanup; and School sites.

CERCLIS (Comprehensive Environmental Response, Compensation, and Liability Information System) is the Superfund database that is used to support management in all phases of the Superfund program. The system contains information on all aspects of hazardous waste sites, including an inventory of sites, planned and actual site activities, and financial information.

ICIS (Integrated Compliance Information System) is the Integrated Compliance Information System and provides a database that, when complete, will contain integrated Enforcement and Compliance information across most of EPA's programs. The vision for ICIS is to replace EPA's independent databases that contain Enforcement data with a single repository for that information. Currently, ICIS contains all Federal Administrative and Judicial enforcement actions. This information is maintained in ICIS by EPA in the Regional offices and it Headquarters. A future release of ICIS will replace the Permit Compliance System (PCS) which supports the NPDES and will integrate that information with Federal actions already in the system. ICIS also has the capability to track other activities occurring in the Region that support Compliance and Enforcement programs. These include; Incident Tracking, Compliance Assistance, and Compliance Monitoring.

CORTESE:

Region: CORTESE Envirostor Id: 19990011

Site/Facility Type: FEDERAL SUPERFUND - LISTED

Cleanup Status: ACTIVE Status Date: 05/15/1996

Site Code: 300126, 300173, 300287

Latitude: 34.1875
Longitude: -118.38388
Owner: Not reported

MAP FINDINGS Map ID

Direction Distance

EDR ID Number Elevation Site Database(s) **EPA ID Number**

SAN FERNANDO VALLEY (AREA 1) (Continued)

1000709322

S101586775

N/A

CA FID UST

Enf Type: Not reported Swat R: Not reported Flag: envirostor Order No: Not reported Waste Discharge System No: Not reported Not reported Effective Date: Not reported Region 2: WID Id: Not reported Solid Waste Id No: Not reported Waste Management Uit Name: Not reported

ECHO:

1000709322 Envid: Registry ID: 110009267961

Not reported

DFR URL: http://echo.epa.gov/detailed_facility_report?fid=110009267961

SWEEPS UST Α1 **ROBERT H YAMANE**

SSW 12147 SATICOY ST NORTH HOLLYWOOD, CA 91605 < 1/8

Status:

0.027 mi.

Lower

145 ft. Site 1 of 4 in cluster A

SWEEPS UST: Relative:

Comp Number: 5691 Actual: Number: Not reported 782 ft. Board Of Equalization: Not reported

> Referral Date: Not reported Not reported Action Date: Created Date: Not reported Owner Tank Id: Not reported SWRCB Tank Id: Not reported Not reported Tank Status: Not reported Capacity: Active Date: Not reported Tank Use: Not reported STG: Not reported Content: Not reported Number Of Tanks: Not reported

CA FID UST:

Facility ID: 19054452 Regulated By: UTNKI Regulated ID: Not reported Cortese Code: Not reported Not reported SIC Code: Facility Phone: 2130000000 Mail To: Not reported Mailing Address: 12147 SATICOY ST

Mailing Address 2: Not reported

NORTH HOLLYWOOD 916050000 Mailing City, St, Zip:

Not reported Contact: Not reported Contact Phone: **DUNs Number:** Not reported NPDES Number: Not reported Not reported EPA ID: Comments: Not reported

Direction Distance

EDR ID Number Elevation Site Database(s) **EPA ID Number**

ROBERT H YAMANE (Continued) S101586775

Status: Inactive

A2 EDR Hist Cleaner 1014982336

South 12109 SATICOY ST N/A

< 1/8 NORTH HOLLYWOOD, CA 91605 0.059 mi.

313 ft. Site 2 of 4 in cluster A

EDR Historical Cleaners: Relative: **BEST COIN LAUNDRY** Lower Name:

2003 Year:

Actual: Address: 12109 SATICOY ST 780 ft.

> SCLAR COIN LAUNDRY Name:

Year: 2004

Address: 12109 SATICOY ST

Name: SCLAR COIN LAUNDRY

Year: 2006

12109 SATICOY ST Address:

Name: SCLAR COIN LAUNDRY

Year: 2007

12109 SATICOY ST Address:

Name: SCLAR COIN LAUNDRY

Year: 2009

Address: 12109 SATICOY ST

EDR Hist Cleaner 1014982329 А3

South 12107 SATICOY ST

< 1/8 NORTH HOLLYWOOD, CA 91605

EDR Historical Cleaners:

0.060 mi.

315 ft. Site 3 of 4 in cluster A

Relative: Name: BEST COIN LAUNDRY LLC Lower

Year: 2004

Actual: Address: 12107 SATICOY ST

780 ft.

GARCIAS COIN LAUNDRY Name:

Year: 2007

12107 SATICOY ST Address:

Α4 **EDR Hist Cleaner** 1014982469

South 12120 SATICOY ST

< 1/8 NORTH HOLLYWOOD, CA 91605

0.066 mi.

350 ft. Site 4 of 4 in cluster A

EDR Historical Cleaners: Relative: Name: **BUBBLES LAUNDRYMAT** Lower

> Year: 2005

Actual: 12120 SATICOY ST Address:

779 ft.

N/A

N/A

Direction Distance

Elevation Site Database(s) EPA ID Number

(Continued) 1014982469

Name: BUBBLES LAUNDRYMAT

Year: 2010

Address: 12120 SATICOY ST

Name: BUBBLES LAUNDRYMAT

Year: 2011

Address: 12120 SATICOY ST

Name: BUBBLES LAUNDRYMAT

Year: 2012

Address: 12120 SATICOY ST

B5 EDR Hist Auto 1015627636

SE 7600 LAUREL CANYON BLVD

< 1/8 NORTH HOLLYWOOD, CA 91605

0.083 mi.

439 ft. Site 1 of 2 in cluster B

Relative: EDR Historical Auto Stations:

Lower Name: L & M FOREIGN & DOMESTIC AUTO PARTS

Year: 1999

Actual: Address: 7600 LAUREL CANYON BLVD

780 ft.

Name: L & M FOREIGN & DOMESTIC AUTO

Year: 2010

Address: 7600 LAUREL CANYON BLVD

B6 EDR Hist Auto 1015627705

SE 7601 LAUREL CANYON BLVD N/A
< 1/8 NORTH HOLLYWOOD, CA 91605

0.084 mi.

443 ft. Site 2 of 2 in cluster B

Relative: EDR Historical Auto Stations:

Lower Name: NORTH HOLLYWOOD AUTO ZONE

Year: 2009

Actual: Address: 7601 LAUREL CANYON BLVD

779 ft.

7 KAISER PERMANENTE REGIONAL REFERENCE LAB RCRA-LQG 1000594537 SSW 11668 SHERMAN WAY LUST CAD983583709

< 1/8 NORTH HOLLYWOOD, CA 91605 FINDS

0.090 mi. ENF 477 ft. HIST CORTESE

Relative:

Lower RCRA-LQG:

Actual:

Date form received by agency: 03/01/2014

Facility name: KAISER PERMANENTE REGIONAL REFERENCE LABORATORY

776 ft. Facility address: 11668 SHERMAN WAY

NORTH HOLLYWOOD, CA 91605

EPA ID: CAD983583709
Mailing address: SHERMAN WAY

NORTH HOLLYWOOD, CA 91605

Contact: RICHARD K WEIER Contact address: SHERMAN WAY

EDR ID Number

N/A

Direction Distance Elevation

evation Site Database(s) EPA ID Number

KAISER PERMANENTE REGIONAL REFERENCE LAB (Continued)

1000594537

EDR ID Number

NORTH HOLLYWOOD, CA 91605

Contact country: Not reported (818) 503-7009

Telephone ext.: 7009

Contact email: RICHARD.K.WEIER@KP.ORG

EPA Region: 09 Land type: Private

Classification: Large Quantity Generator

Description: Handler: generates 1,000 kg or more of hazardous waste during any

calendar month; or generates more than 1 kg of acutely hazardous waste during any calendar month; or generates more than 100 kg of any residue or contaminated soil, waste or other debris resulting from the cleanup of a spill, into or on any land or water, of acutely hazardous waste during any calendar month; or generates 1 kg or less of acutely hazardous waste during any calendar month, and accumulates more than 1 kg of acutely hazardous waste at any time; or generates 100 kg or less of any residue or contaminated soil, waste or other debris resulting from the cleanup of a spill, into or on any land or water, of acutely hazardous waste during any calendar month, and accumulates more than

100 kg of that material at any time

Owner/Operator Summary:

Owner/operator name: KAISER FDTN HLTH PLAN

Owner/operator address: NOT REQUIRED

NOT REQUIRED, ME 99999

Owner/operator country: Not reported
Owner/operator telephone: (415) 555-1212
Legal status: Private

Owner/Operator Type: Owner
Owner/Op start date: Not reported
Owner/Op end date: Not reported

Owner/operator name: RAJAN RAMALINGAM Owner/operator address: Not reported

Owner/operator country: Not reported Not reported Not reported Not reported Legal status: Private Owner/Operator Type: Operator Owner/Op start date: 01/01/2013 Owner/Op end date: Not reported

Owner/operator name: KAISER FOUNDATION HEALTH PLAN INC

Owner/operator address: SHERMAN WAY

NORTH HOLLYWOOD, CA 91605

Owner/operator country: Not reported
Owner/operator telephone: (818) 503-6582
Legal status: Private

Owner/Operator Type: Owner
Owner/Op start date: 02/01/1993
Owner/Op end date: Not reported

Handler Activities Summary:

U.S. importer of hazardous waste: No Mixed waste (haz. and radioactive): No Recycler of hazardous waste: No

Direction Distance Elevation

Site EDR ID Number

Database(s) EPA ID Number

KAISER PERMANENTE REGIONAL REFERENCE LAB (Continued)

1000594537

Transporter of hazardous waste: No Treater, storer or disposer of HW: No Underground injection activity: No On-site burner exemption: No Furnace exemption: No Used oil fuel burner: No Used oil processor: No User oil refiner: Nο Used oil fuel marketer to burner: No Used oil Specification marketer: No Used oil transfer facility: No Used oil transporter: No

Waste code: D001

Waste name: IGNITABLE WASTE

Waste code: D002

Waste name: CORROSIVE WASTE

Waste code: D003

. Waste name: REACTIVE WASTE

. Waste code: D004
. Waste name: ARSENIC

Waste code: D007

. Waste name: CHROMIUM

. Waste code: D008 . Waste name: LEAD

. Waste code: D009
. Waste name: MERCURY

Waste code: D011
Waste name: SILVER

Waste code: D022

Waste name: CHLOROFORM

Waste code: F003

. Waste name: THE FOLLOWING SPENT NONHALOGENATED SOLVENTS: XYLENE, ACETONE, ETHYL

ALCOHOL, CYCLOHEXANONE, AND METHANOL; ALL SPENT SOLVENT MIXTURES/BLENDS CONTAINING, BEFORE USE, ONLY THE ABOVE SPENT NONHALOGENATED SOLVENTS; AND ALL SPENT SOLVENT MIXTURES/BLENDS CONTAINING, BEFORE USE, ONE OR MORE OF THE ABOVE NONHALOGENATED SOLVENTS, AND A TOTAL OF TEN PERCENT OR MORE (BY VOLUME) OF ONE OR MORE OF THOSE SOLVENTS LISTED IN F001, F002, F004, AND F005; AND STILL

ACETATE, ETHYL BENZENE, ETHYL ETHER, METHYL ISOBUTYL KETONE, N-BUTYL

BOTTOMS FROM THE RECOVERY OF THESE SPENT SOLVENTS AND SPENT SOLVENT

MIXTURES.

Waste code: U239

. Waste name: BENZENE, DIMETHYL- (I,T) (OR) XYLENE (I)

Historical Generators:

Date form received by agency: 02/21/2013

Map ID MAP FINDINGS
Direction

Distance EDR ID Number
Elevation Site EPA ID Number

KAISER PERMANENTE REGIONAL REFERENCE LAB (Continued)

551

1000594537

Site name: KAISER PERMANENTE REGIONAL REFERENCE LABORATORY

Classification: Large Quantity Generator

Waste code: 214
Waste name: 214
Waste code: 331

Waste name: 331
Waste code: 551

Waste name:

Waste code: 723
Waste name: 723
Waste code: 791

. Waste name: 791

. Waste code: D001

Waste name: IGNITABLE WASTE

. Waste code: D002

Waste name: CORROSIVE WASTE

. Waste code: D003

Waste name: REACTIVE WASTE

. Waste code: D007
. Waste name: CHROMIUM

. Waste code: D009
. Waste name: MERCURY

. Waste code: D011 . Waste name: SILVER

Waste code: D022

Waste name: CHLOROFORM

Waste code: F003

. Waste name: THE FOLLOWING SPENT NONHALOGENATED SOLVENTS: XYLENE, ACETONE, ETHYL ACETATE, ETHYL BENZENE, ETHYL ETHER, METHYL ISOBUTYL KETONE, N-BUTYL

ALCOHOL, CYCLOHEXANONE, AND METHANOL; ALL SPENT SOLVENT MIXTURES/BLENDS CONTAINING, BEFORE USE, ONLY THE ABOVE SPENT NONHALOGENATED SOLVENTS; AND ALL SPENT SOLVENT MIXTURES/BLENDS CONTAINING, BEFORE USE, ONE OR MORE OF THE ABOVE NONHALOGENATED SOLVENTS, AND A TOTAL OF TEN PERCENT OR MORE (BY VOLUME) OF ONE OR MORE OF THOSE SOLVENTS LISTED IN F001, F002, F004, AND F005; AND STILL BOTTOMS FROM THE RECOVERY OF THESE SPENT SOLVENTS AND SPENT SOLVENT

MIXTURES.

Waste code: P098

. Waste name: POTASSIUM CYANIDE (OR) POTASSIUM CYANIDE K(CN)

. Waste code: U170

. Waste name: P-NITROPHENOL (I,T) (OR) PHENOL, 4-NITRO-

Map ID MAP FINDINGS
Direction

Distance EDR ID Number
Elevation Site EDR ID Number
Database(s) EPA ID Number

KAISER PERMANENTE REGIONAL REFERENCE LAB (Continued)

1000594537

. Waste code: U188 . Waste name: PHENOL

Date form received by agency: 03/08/2010

Site name: KAISER PERMANENTE REGIONAL REFERENCE LABORATORY

Classification: Large Quantity Generator

Waste code: 122 Waste name: 122 Waste code: 141 Waste name: 141 Waste code: 214 Waste name: 214 Waste code: 331 Waste name: 331 Waste code: 551 Waste name: 551

Waste code: 723
Waste name: 723

. Waste code: 791 . Waste name: 791

. Waste code: D001

. Waste name: IGNITABLE WASTE

. Waste code: D002

Waste name: CORROSIVE WASTE

. Waste code: D003

Waste name: REACTIVE WASTE

. Waste code: D007
. Waste name: CHROMIUM

Waste code: D011
Waste name: SILVER

Waste code: D022

Waste name: CHLOROFORM

Waste code: F003

Waste name: THE FOLLOWING SPENT NONHALOGENATED SOLVENTS: XYLENE, ACETONE, ETHYL

ACETATE, ETHYL BENZENE, ETHYL ETHER, METHYL ISOBUTYL KETONE, N-BUTYL

ALCOHOL, CYCLOHEXANONE, AND METHANOL; ALL SPENT SOLVENT MIXTURES/BLENDS CONTAINING, BEFORE USE, ONLY THE ABOVE SPENT NONHALOGENATED SOLVENTS; AND ALL SPENT SOLVENT MIXTURES/BLENDS CONTAINING, BEFORE USE, ONE OR MORE OF THE ABOVE NONHALOGENATED SOLVENTS, AND A TOTAL OF TEN PERCENT OR MORE (BY VOLUME) OF ONE OR MORE OF THOSE SOLVENTS LISTED IN F001, F002, F004, AND F005; AND STILL

BOTTOMS FROM THE RECOVERY OF THESE SPENT SOLVENTS AND SPENT SOLVENT

MIXTURES.

Map ID MAP FINDINGS
Direction

Distance EDR ID Number
Elevation Site EDR ID Number
Database(s) EPA ID Number

KAISER PERMANENTE REGIONAL REFERENCE LAB (Continued)

1000594537

. Waste code: P098

. Waste name: POTASSIUM CYANIDE (OR) POTASSIUM CYANIDE K(CN)

Date form received by agency: 02/22/2008

Site name: KAISER PERMANENTE REGIONAL REFERENCE LABORATORY

Classification: Large Quantity Generator

. Waste code: D001

. Waste name: IGNITABLE WASTE

Waste code: D002

. Waste name: CORROSIVE WASTE

. Waste code: D003

Waste name: REACTIVE WASTE

. Waste code: D007 . Waste name: CHROMIUM

. Waste code: D009
. Waste name: MERCURY

. Waste code: D011 . Waste name: SILVER

Waste code: D022

Waste name: CHLOROFORM

Waste code: F003

Waste name: THE FOLLOWING SPENT NONHALOGENATED SOLVENTS: XYLENE, ACETONE, ETHYL

 ${\tt ACETATE, ETHYL \, BENZENE, ETHYL \, ETHER, \, METHYL \, ISOBUTYL \, KETONE, \, N-BUTYL}$

ALCOHOL, CYCLOHEXANONE, AND METHANOL; ALL SPENT SOLVENT MIXTURES/BLENDS CONTAINING, BEFORE USE, ONLY THE ABOVE SPENT NONHALOGENATED SOLVENTS; AND ALL SPENT SOLVENT MIXTURES/BLENDS CONTAINING, BEFORE USE, ONE OR MORE OF THE ABOVE NONHALOGENATED SOLVENTS, AND A TOTAL OF TEN PERCENT OR MORE (BY VOLUME) OF ONE OR MORE OF THOSE SOLVENTS LISTED IN F001, F002, F004, AND F005; AND STILL BOTTOMS FROM THE RECOVERY OF THESE SPENT SOLVENTS AND SPENT SOLVENT

MIXTURES.

Waste code: P098

. Waste name: POTASSIUM CYANIDE (OR) POTASSIUM CYANIDE K(CN)

Date form received by agency: 02/23/2006

Site name: KAISER PERMANENTE REGIONAL REFERENCE LAB

Classification: Large Quantity Generator

Waste code: D001

. Waste name: IGNITABLE WASTE

. Waste code: D002

Waste name: CORROSIVE WASTE

. Waste code: D007
. Waste name: CHROMIUM

. Waste code: D009

Direction Distance

EDR ID Number Elevation **EPA ID Number** Site Database(s)

KAISER PERMANENTE REGIONAL REFERENCE LAB (Continued)

1000594537

Waste name: **MERCURY**

D011 Waste code: Waste name: SILVER

Waste code: F003

THE FOLLOWING SPENT NONHALOGENATED SOLVENTS: XYLENE, ACETONE. ETHYL Waste name:

ACETATE, ETHYL BENZENE, ETHYL ETHER, METHYL ISOBUTYL KETONE, N-BUTYL

ALCOHOL, CYCLOHEXANONE, AND METHANOL; ALL SPENT SOLVENT MIXTURES/BLENDS CONTAINING, BEFORE USE, ONLY THE ABOVE SPENT NONHALOGENATED SOLVENTS; AND ALL SPENT SOLVENT MIXTURES/BLENDS CONTAINING, BEFORE USE, ONE OR MORE OF THE ABOVE NONHALOGENATED SOLVENTS, AND A TOTAL OF TEN PERCENT OR MORE (BY VOLUME) OF ONE OR MORE OF THOSE SOLVENTS LISTED IN F001, F002, F004, AND F005; AND STILL BOTTOMS FROM THE RECOVERY OF THESE SPENT SOLVENTS AND SPENT SOLVENT

MIXTURES.

Waste code: P105

Waste name: SODIUM AZIDE

Date form received by agency: 02/27/2004

Site name: KAISER PERMANENTE REGIONAL REFERENCE LAB

Large Quantity Generator Classification:

Waste code: D001

IGNITABLE WASTE Waste name:

Waste code: D002

CORROSIVE WASTE Waste name:

Waste code: D007 Waste name: CHROMIUM

Waste code: D009 **MERCURY** Waste name:

Waste code: D011 Waste name: SILVER

Waste code: F003

Waste name: THE FOLLOWING SPENT NONHALOGENATED SOLVENTS: XYLENE, ACETONE, ETHYL

ACETATE, ETHYL BENZENE, ETHYL ETHER, METHYL ISOBUTYL KETONE, N-BUTYL ALCOHOL, CYCLOHEXANONE, AND METHANOL; ALL SPENT SOLVENT

MIXTURES/BLENDS CONTAINING, BEFORE USE, ONLY THE ABOVE SPENT NONHALOGENATED SOLVENTS; AND ALL SPENT SOLVENT MIXTURES/BLENDS CONTAINING, BEFORE USE, ONE OR MORE OF THE ABOVE NONHALOGENATED SOLVENTS, AND A TOTAL OF TEN PERCENT OR MORE (BY VOLUME) OF ONE OR MORE OF THOSE SOLVENTS LISTED IN F001, F002, F004, AND F005; AND STILL BOTTOMS FROM THE RECOVERY OF THESE SPENT SOLVENTS AND SPENT SOLVENT

MIXTURES.

Waste code: U151 Waste name: **MERCURY**

Date form received by agency: 02/27/2002

KAISER PERMANENTE REGIONAL LAB Site name:

Classification: Large Quantity Generator

Direction Distance

Elevation Site Database(s) EPA ID Number

KAISER PERMANENTE REGIONAL REFERENCE LAB (Continued)

1000594537

EDR ID Number

Date form received by agency: 10/12/2000

Site name: KAISER PERMANENTE REGIONAL REF LAB

Classification: Large Quantity Generator

Date form received by agency: 03/04/1999

Site name: KAISER PERMANENTE REGIONAL REFERENCE LAB

Classification: Large Quantity Generator

Date form received by agency: 01/28/1998

Site name: KAISER PERMANENTE REGIONAL LAB

Classification: Large Quantity Generator

Date form received by agency: 09/01/1996

Site name: KAISER PERMANENTE REGIONAL LAB

Classification: Large Quantity Generator

Date form received by agency: 04/01/1996

Site name: KAISER PERMANENTE REGIONAL LABORATORY

Classification: Large Quantity Generator

Date form received by agency: 03/30/1994

Site name: KAISER PERMANENTE REGIONAL LAB.

Classification: Large Quantity Generator

Date form received by agency: 06/07/1991

Site name: KAISER PERMANENTE REGIONAL LAB

Classification: Large Quantity Generator

Date form received by agency: 06/07/1991

Site name: KAISER PERMANENTE REGIONAL LAB

Classification: Large Quantity Generator

Facility Has Received Notices of Violations:

Regulation violated: - 262.10-12.A
Area of violation: Generators - General

Date violation determined: 10/22/2002
Date achieved compliance: 03/29/2004
Violation lead agency: EPA

Enforcement action: WRITTEN INFORMAL

Enforcement action date: 02/11/2003
Enf. disposition status: Not reported
Enf. disp. status date: Not reported
Enforcement lead agency: Enforcement lead agency: Enforcement lead agency: Enforcement lead agency: Enforcement

Proposed penalty amount: Not reported Final penalty amount: Not reported Paid penalty amount: Not reported

Regulation violated: - 262.10-12.A
Area of violation: Generators - General

Date violation determined: 10/22/2002
Date achieved compliance: 03/29/2004
Violation lead agency: EPA
Enforcement action: Not reported
Enforcement action date: 02/10/2003

Enforcement action date: 02/10/2003
Enf. disposition status: Not reported
Enf. disp. status date: Not reported

Enforcement lead agency: EPA

Direction Distance

Elevation Site Database(s) EPA ID Number

KAISER PERMANENTE REGIONAL REFERENCE LAB (Continued)

1000594537

EDR ID Number

Proposed penalty amount: Not reported Final penalty amount: Not reported Paid penalty amount: Not reported Not reported

Evaluation Action Summary:

Evaluation date: 09/23/2010

Evaluation: COMPLIANCE EVALUATION INSPECTION ON-SITE

Area of violation: Not reported
Date achieved compliance: Not reported
Evaluation lead agency: State

Evaluation date: 04/06/2007

Evaluation: COMPLIANCE EVALUATION INSPECTION ON-SITE

Area of violation: Not reported
Date achieved compliance: Not reported
Evaluation lead agency: State

Evaluation date: 10/22/2002

Evaluation: COMPLIANCE EVALUATION INSPECTION ON-SITE

Area of violation: Generators - General

Date achieved compliance: 03/29/2004 Evaluation lead agency: EPA

LUST:

 Region:
 STATE

 Global Id:
 T0603702593

 Latitude:
 34.2011776

 Longitude:
 -118.3864422

 Case Type:
 LUST Cleanup Site

 Status:
 Completed - Case Closed

Status Date: 05/05/2003

Lead Agency: LOS ANGELES RWQCB (REGION 4)

Case Worker: JW

Local Agency: LOS ANGELES, CITY OF

RB Case Number: 916057070
LOC Case Number: Not reported
File Location: Not reported
Potential Media Affect: Soil
Potential Contaminants of Concern: Diesel
Site History: Not reported

Click here to access the California GeoTracker records for this facility:

Contact:

Global Id: T0603702593

Contact Type: Regional Board Caseworker

Contact Name: JIMMIE WOO

Organization Name: LOS ANGELES RWQCB (REGION 4)
Address: 320 WEST 4TH STREET, SUITE 200

City: LOS ANGELES

Email: jwoo@waterboards.ca.gov

Phone Number: 2135766600

Global Id: T0603702593

Contact Type: Local Agency Caseworker

Contact Name: ELOY LUNA

Organization Name: LOS ANGELES, CITY OF

Address: 200 North Main Street, Suite 1780

Direction Distance

EDR ID Number Elevation Site Database(s) **EPA ID Number**

KAISER PERMANENTE REGIONAL REFERENCE LAB (Continued)

1000594537

City: LOS ANGELES Email: eloy.luna@lacity.org Phone Number: Not reported

Status History:

T0603702593 Global Id:

Completed - Case Closed Status:

Status Date: 05/05/2003

Global Id: T0603702593

Open - Case Begin Date Status:

12/10/1999 Status Date:

T0603702593 Global Id:

Open - Site Assessment Status:

Status Date: 12/10/1999

Regulatory Activities:

Global Id: T0603702593 Action Type: Other 12/10/1999 Date: Action: Leak Reported

T0603702593 Global Id: Action Type: **RESPONSE** Date: 01/21/2000

Action: Other Report / Document

T0603702593 Global Id: Action Type: **ENFORCEMENT** Date: 12/10/1999

Action: 13267 Requirement

LUST REG 4:

Region: Regional Board: 04

County: Los Angeles Facility Id: 916057070 Status: Case Closed Substance: Diesel Substance Quantity: Not reported Local Case No: Not reported Case Type: Soil

Abatement Method Used at the Site: Not reported

Global ID: T0603702593 W Global ID: Not reported JW Staff: Local Agency: 19050 Cross Street: Not reported **Enforcement Type:** DLLET Date Leak Discovered: Not reported

Date Leak First Reported: 12/10/1999

Date Leak Record Entered: Not reported Date Confirmation Began: 12/10/1999 Date Leak Stopped: Not reported

Distance
Elevation Site

Site Database(s) EPA ID Number

KAISER PERMANENTE REGIONAL REFERENCE LAB (Continued)

1000594537

EDR ID Number

Date Case Last Changed on Database: Not reported Date the Case was Closed: 5/5/2003

How Leak Discovered: Not reported How Leak Stopped: Not reported Cause of Leak: Not reported Leak Source: Not reported Operator: Not reported Water System: Not reported Well Name: Not reported

Approx. Dist To Production Well (ft): 993.83532698556996929107621

Source of Cleanup Funding: Not reported Preliminary Site Assessment Workplan Submitted: 12/10/1999 Preliminary Site Assessment Began: Not reported Pollution Characterization Began: Not reported Remediation Plan Submitted: Not reported Remedial Action Underway: Not reported Not reported Post Remedial Action Monitoring Began: **Enforcement Action Date:** Not reported Historical Max MTBE Date: Not reported Hist Max MTBE Conc in Groundwater: Not reported Hist Max MTBE Conc in Soil: Not reported Significant Interim Remedial Action Taken: Not reported

GW Qualifier: Not reported Soil Qualifier: Not reported Organization: Not reported Owner Contact: Not reported

Responsible Party: MR. ALLAN ZIMMERMAN RP Address: MR. ALLAN ZIMMERMAN WAY

Program: LUST

Lat/Long: 34.2010608 / -1

Local Agency Staff: PEJ

Beneficial Use: Not reported Priority: Not reported Cleanup Fund Id: Not reported Suspended: Not reported Assigned Name: Not reported Summary: Not reported

FINDS:

Registry ID: 110002333332

Environmental Interest/Information System

California Hazardous Waste Tracking System - Datamart (HWTS-DATAMART) provides California with information on hazardous waste shipments for generators, transporters, and treatment, storage, and disposal facilities.

RCRAInfo is a national information system that supports the Resource Conservation and Recovery Act (RCRA) program through the tracking of events and activities related to facilities that generate, transport, and treat, store, or dispose of hazardous waste. RCRAInfo allows RCRA program staff to track the notification, permit, compliance, and corrective action activities required under RCRA.

HAZARDOUS WASTE BIENNIAL REPORTER

Direction Distance Elevation

ration Site Database(s) EPA ID Number

KAISER PERMANENTE REGIONAL REFERENCE LAB (Continued)

1000594537

EDR ID Number

ENF:

Region: 4 Facility Id: 235327

Agency Name: Kaiser Permanente Los Angelas

Place Type: Facility
Place Subtype: Not reported
Facility Type: All other facilities

Agency Type: Privately-Owned Business

Of Agencies:

Place Latitude: 34.20119 Place Longitude: -118.386476 SIC Code 1: Not reported SIC Desc 1: Not reported SIC Code 2: Not reported SIC Desc 2: Not reported SIC Code 3: Not reported SIC Desc 3: Not reported NAICS Code 1: Not reported NAICS Desc 1: Not reported NAICS Code 2: Not reported NAICS Desc 2: Not reported NAICS Code 3: Not reported NAICS Desc 3: Not reported

Of Places:

Source Of Facility: Reg Meas Design Flow: Not reported Threat To Water Quality: Not reported Complexity: Not reported Pretreatment: Not reported Facility Waste Type: Not reported Facility Waste Type 2: Not reported Facility Waste Type 3: Not reported Facility Waste Type 4: Not reported Program: UST Program Category1: **TANKS** Program Category2: **TANKS**

Program Category2: TANKS
Of Programs: 1
WDID: 916057070

Reg Measure Id: 167895
Reg Measure Type: Unregulated

Region: 4

Order #: Not reported Npdes# CA#: Not reported Major-Minor: Not reported Npdes Type: Not reported Not reported Reclamation: Dredge Fill Fee: Not reported 301H: Not reported Application Fee Amt Received: Not reported Never Active Status: Status Date: 02/20/2013 Effective Date: Not reported Not reported Expiration/Review Date: Not reported Termination Date: WDR Review - Amend: Not reported WDR Review - Revise/Renew: Not reported WDR Review - Rescind: Not reported

Direction Distance

EDR ID Number Elevation Site Database(s) **EPA ID Number**

KAISER PERMANENTE REGIONAL REFERENCE LAB (Continued)

1000594537

WDR Review - No Action Required: Not reported WDR Review - Pending: Not reported WDR Review - Planned: Not reported

Status Enrollee: Ν Individual/General:

Fee Code: Not reported Passive Direction/Voice: Enforcement Id(EID): 229595 Region: Order / Resolution Number: NOV

Notice of Violation Enforcement Action Type: Effective Date: 01/31/2000 Adoption/Issuance Date: Not reported Achieve Date: Not reported 01/31/2000 Termination Date: ACL Issuance Date: Not reported EPL Issuance Date: Not reported Status: Historical

Title: Enforcement - 916057070

Description: Notice of Violation sent 1/31/00 for FTS technical report

detailing underground storage tank activities.

Program: UST

Latest Milestone Completion Date: Not reported

Of Programs1:

Total Assessment Amount: \$0.00 Initial Assessed Amount: \$0.00 Liability \$ Amount: \$0.00 Project \$ Amount: \$0.00 Liability \$ Paid: \$0.00 Project \$ Completed: \$0.00 Total \$ Paid/Completed Amount: \$0.00

HIST CORTESE:

CORTESE Region: Facility County Code: 19 LTNKA Reg By: Reg Id: 916057070

ECHO:

Envid: 1000594537 Registry ID: 110002333332

DFR URL: http://echo.epa.gov/detailed_facility_report?fid=110002333332

PEDRO A SOTELO PAM TRUCKING wsw

RCRA NonGen / NLR 1012175863

12252 LULL ST CAR000196642

1/8-1/4

N HOLLYWOOD, CA 91605

0.132 mi. 698 ft.

RCRA NonGen / NLR: Relative:

Date form received by agency: 11/10/2008 Lower

PEDRO A SOTELO PAM TRUCKING Facility name:

Actual: Facility address: 12252 LULL ST

776 ft. N HOLLYWOOD, CA 91605

EPA ID: CAR000196642 PEDRO A SOTELO Contact: Contact address: 12252 LULL ST

Direction Distance

Elevation Site Database(s) EPA ID Number

PEDRO A SOTELO PAM TRUCKING (Continued)

1012175863

EDR ID Number

N HOLLYWOOD, CA 91605

Contact country: US

Contact telephone: 818-335-3759 Contact email: Not reported

EPA Region: 09

Classification: Non-Generator

Description: Handler: Non-Generators do not presently generate hazardous waste

Owner/Operator Summary:

Owner/operator name: PEDRO A SOTELO Owner/operator address: 12252 LULL ST

N HOLLYWOOD, CA 91605

Owner/operator country: US

Owner/operator telephone: Not reported Legal status: Private Owner/Operator Type: Owner Owner/Op start date: 04/12/2001 Owner/Op end date: Not reported

Owner/operator name: PEDRO A SOTELO

Owner/operator address: Not reported

Not reported

Owner/operator country:

Owner/operator telephone:

Legal status:

Owner/Operator Type:

Owner/Op start date:

Owner/Op end date:

Not reported

Not reported

Operator

O4/12/2001

Not reported

Handler Activities Summary:

U.S. importer of hazardous waste: No Mixed waste (haz. and radioactive): No Recycler of hazardous waste: No Transporter of hazardous waste: Yes Treater, storer or disposer of HW: No Underground injection activity: No On-site burner exemption: No Furnace exemption: No Used oil fuel burner: No Used oil processor: No User oil refiner: No Used oil fuel marketer to burner: No Used oil Specification marketer: No Used oil transfer facility: No Used oil transporter: No

Violation Status: No violations found

MAP FINDINGS Map ID Direction

Distance

EDR ID Number Elevation Site **EPA ID Number** Database(s)

KORENSTEIN ELEMENTARY SCHOOL RCRA-LQG 1010313718 CAR000177097

East 7650 N BEN AVE

1/8-1/4 NORTH HOLLYWOOD, CA 91605 0.148 mi.

779 ft.

RCRA-LQG: Relative:

Date form received by agency: 06/14/2012 Lower

Facility name: KORENSTEIN ELEMENTARY SCHOOL

Actual: Facility address: 7650 N BEN AVE 781 ft.

NORTH HOLLYWOOD, CA 91605 EPA ID: CAR000177097

Mailing address: 333 S BEAUDRY AVE

28TH FLOOR

LOS ANGELES, CA 90017

Contact: SOE AUNG

Contact address: 333 S BEAUDRY AVE 28TH FLOOR

LOS ANGELES, CA 90017

Contact country: US

Contact telephone: 213-241-3904

Contact email: SOE.AUNG@LAUSD.NET

EPA Region: 09

Classification: Large Quantity Generator

Description: Handler: generates 1,000 kg or more of hazardous waste during any

> calendar month: or generates more than 1 kg of acutely hazardous waste during any calendar month; or generates more than 100 kg of any residue or contaminated soil, waste or other debris resulting from the cleanup of a spill, into or on any land or water, of acutely hazardous waste during any calendar month; or generates 1 kg or less of acutely hazardous waste during any calendar month, and accumulates more than 1 kg of acutely hazardous waste at any time; or generates 100 kg or less of any residue or contaminated soil, waste or other debris resulting from the cleanup of a spill, into or on any land or water, of acutely hazardous waste during any calendar month, and accumulates more than

100 kg of that material at any time

Owner/Operator Summary:

KORENSTEIN ELEMENTARY SCHOOL Owner/operator name:

Owner/operator address: Not reported Not reported

Owner/operator country: US

Owner/operator telephone: Not reported Legal status: District Owner/Operator Type: Operator Owner/Op start date: 12/27/2006 Owner/Op end date: Not reported

LOS ANGELES UNIFIED SCHOOL DISTRICT Owner/operator name:

Owner/operator address: 333 S BEAUDRY AVE 28TH FLOOR

LOS ANGELES, CA 90017

US Owner/operator country:

Owner/operator telephone: 213-241-3199 Legal status: District Owner/Operator Type: Owner

Owner/Op start date: 12/27/2006 Owner/Op end date: Not reported

Handler Activities Summary:

Direction Distance

EDR ID Number Elevation Site Database(s) **EPA ID Number**

KORENSTEIN ELEMENTARY SCHOOL (Continued)

1010313718

U.S. importer of hazardous waste: No Mixed waste (haz. and radioactive): No Recycler of hazardous waste: No Transporter of hazardous waste: No Treater, storer or disposer of HW: No Underground injection activity: No On-site burner exemption: No Furnace exemption: Nο Used oil fuel burner: No Used oil processor: No User oil refiner: No Used oil fuel marketer to burner: No Used oil Specification marketer: No Used oil transfer facility: No Used oil transporter: No

Waste code: 181 Waste name: 181 D008 Waste code: Waste name: **LEAD**

Historical Generators:

Date form received by agency: 02/11/2008

Site name: LAUSD-VALLEY REGION ELEMENTARY SCHOOL #7

Classification: Large Quantity Generator

Waste code: D001

Waste name: **IGNITABLE WASTE**

D002 Waste code:

Waste name: **CORROSIVE WASTE**

D008 Waste code: Waste name: **LEAD**

Date form received by agency: 08/24/2006

Site name: VALLEY REGION ELEMENTARY SCHOOL NO 7

Large Quantity Generator Classification:

D008 Waste code: Waste name: **LEAD**

Violation Status: No violations found

RCRA-SQG 10 N AND Y AUTO REPAIR 1000820363 SSE **7503 LAUREL CYN FINDS** CAD983663980

1/8-1/4 NORTH HOLLYWOOD, CA 91605 0.180 mi. 950 ft.

RCRA-SQG:

Relative: Date form received by agency: 04/05/1993 Lower

Facility name: N AND Y AUTO REPAIR Facility address: 7503 LAUREL CYN

Actual: 773 ft. NORTH HOLLYWOOD, CA 91605

> EPA ID: CAD983663980

Mailing address: LAUREL CYN **ECHO**

Direction
Distance

Elevation Site Database(s) EPA ID Number

N AND Y AUTO REPAIR (Continued)

1000820363

EDR ID Number

NORTH HOLLYWOOD, CA 91605

Contact: YOUHANA NAISH
Contact address: 7503 LAUREL CYN

NORTH HOLLYWOOD, CA 91605

Contact country: US

Contact telephone: (818) 764-5549 Contact email: Not reported

EPA Region: 09

Classification: Small Small Quantity Generator

Description: Handler: generates more than 100 and less than 1000 kg of hazardous

waste during any calendar month and accumulates less than 6000 kg of hazardous waste at any time; or generates 100 kg or less of hazardous waste during any calendar month, and accumulates more than 1000 kg of

hazardous waste at any time

Owner/Operator Summary:

Owner/operator name: MAHAMED INC
Owner/operator address: 7503 LAUREL CYN

NORTH HOLLYWOOD, CA 91605

Owner/operator country: Not reported
Owner/operator telephone: (818) 764-5549

Legal status: Private
Owner/Operator Type: Owner
Owner/Op start date: Not reported
Owner/Op end date: Not reported

Handler Activities Summary:

U.S. importer of hazardous waste: No Mixed waste (haz. and radioactive): No Recycler of hazardous waste: No Transporter of hazardous waste: No Treater, storer or disposer of HW: No Underground injection activity: No On-site burner exemption: No Furnace exemption: No Used oil fuel burner: No Used oil processor: No User oil refiner: No Used oil fuel marketer to burner: No Used oil Specification marketer: Nο Used oil transfer facility: No Used oil transporter: No

Violation Status: No violations found

FINDS:

Registry ID: 110002896073

Environmental Interest/Information System

RCRAInfo is a national information system that supports the Resource Conservation and Recovery Act (RCRA) program through the tracking of events and activities related to facilities that generate, transport, and treat, store, or dispose of hazardous waste. RCRAInfo allows RCRA program staff to track the notification, permit, compliance, and corrective action activities required under RCRA.

Direction Distance

EDR ID Number Elevation Site Database(s) **EPA ID Number**

N AND Y AUTO REPAIR (Continued)

1000820363

N/A

CA FID UST

ECHO:

1000820363 Envid: 110002896073 Registry ID:

DFR URL: http://echo.epa.gov/detailed_facility_report?fid=110002896073

C11 **ARCO SERVICE STATION** UST U003780973

SSE 7441 LAUREL CANYON BLVD 1/8-1/4 NORTH HOLLYWOOD, CA 91605

0.241 mi.

1271 ft. Site 1 of 3 in cluster C

UST: Relative:

Facility ID: 24569 Lower

LOS ANGELES, CITY OF Permitting Agency:

Actual: Latitude: 34.2073425 770 ft. Longitude: -118.3958206

S101587327 C12 **VARDKES ODADJIAN SWEEPS UST HIST UST** N/A

SSE 7441 LAUREL CANYON BLVD 1/8-1/4 NORTH HOLLYWOOD, CA 91605

0.241 mi.

1271 ft. Site 2 of 3 in cluster C

SWEEPS UST: Relative:

Status: Active Lower Comp Number: 384

Actual: 2 Number: 770 ft. Board Of Equalization: 44-011145

Referral Date: 07-26-93 Action Date: 04-25-94 Created Date: 02-29-88 Not reported Owner Tank Id:

19-050-000384-000001 SWRCB Tank Id:

Tank Status:

Capacity: 3000 Active Date: 04-20-88 M.V. FUEL Tank Use:

STG:

Content: **REG UNLEADED**

Number Of Tanks:

Active Status: Comp Number: 384 Number: 2

Board Of Equalization: 44-011145 Referral Date: 07-26-93 Action Date: 04-25-94 Created Date: 02-29-88 Owner Tank Id: Not reported

19-050-000384-000002 SWRCB Tank Id:

Tank Status: Α Capacity: 5000 Active Date: 04-20-88 M.V. FUEL Tank Use:

STG:

Content: **REG UNLEADED**

Direction Distance

EDR ID Number Elevation Site Database(s) **EPA ID Number**

VARDKES ODADJIAN (Continued)

S101587327

Number Of Tanks: Not reported

Status: Active Comp Number: 384 Number:

Board Of Equalization: 44-011145 Referral Date: 07-26-93 Action Date: 04-25-94 Created Date: 02-29-88 Owner Tank Id: Not reported

19-050-000384-000003 SWRCB Tank Id:

Tank Status: 4000 Capacity: Active Date: 04-20-88 M.V. FUEL Tank Use:

STG:

Content: **REG UNLEADED** Number Of Tanks: Not reported

Active

Comp Number: 384 Number: 2 Board Of Equalization: 44-011145 Referral Date: 07-26-93 04-25-94 Action Date: Created Date: 02-29-88 Owner Tank Id: Not reported

SWRCB Tank Id: 19-050-000384-000004

Tank Status: Capacity: 500 Active Date: 04-20-88 Tank Use: OIL STG:

Content: WASTE OIL Number Of Tanks: Not reported

HIST UST:

Status:

File Number: 00026D34

http://geotracker.waterboards.ca.gov/ustpdfs/pdf/00026D34.pdf URL:

Not reported Region: Facility ID: Not reported Facility Type: Not reported Other Type: Not reported Not reported Contact Name: Telephone: Not reported Owner Name: Not reported Owner Address: Not reported Owner City, St, Zip: Not reported Total Tanks: Not reported

Tank Num: Not reported Container Num: Not reported Year Installed: Not reported Tank Capacity: Not reported Tank Used for: Not reported Type of Fuel: Not reported Container Construction Thickness: Not reported

Direction Distance

Distance Elevation Site EDR ID Number

Database(s) EPA ID Number

Not reported

VARDKES ODADJIAN (Continued)

Leak Detection:

S101587327

Click here for Geo Tracker PDF:

CA FID UST:

Facility ID: 19055304
Regulated By: UTNKA
Regulated ID: 00004763
Cortese Code: Not reported
SIC Code: Not reported
Facility Phone: 8187659475
Mail To: Not reported

Mailing Address: 7441 LAUREL CANYON BLVD

Mailing Address 2: Not reported

Mailing City, St, Zip: NORTH HOLLYWOOD 916050000

Contact: Not reported
Contact Phone: Not reported
DUNs Number: Not reported
NPDES Number: Not reported
EPA ID: Not reported
Comments: Not reported
Status: Active

WIP S106768524 N/A

S102439949

N/A

SWEEPS UST

1/8-1/4

C13

SSE

7440 LAUREL CYN. BLVD NORTH HOLLYWOOD, CA 91605

LAUREL SHEET MERAL

0.248 mi.

1309 ft. Site 3 of 3 in cluster C

Relative: WIP:

Lower Region:

File Number: 111.0655
Actual: File Status: Historical
770 ft. Staff: JTANG

Facility Suite: Not reported

D14 UNOCAL #4245 LUST

OT

North 7955 LAUREL CANYON BLVD 1/4-1/2 NORTH HOLLYWOOD, CA 91605

0.344 mi.

1817 ft. Site 1 of 4 in cluster D

Relative: Higher LUST REG 4: Region:

Region: 4 Regional Board: 04

Actual: County: 806 ft. Facility Id:

County: Los Angeles
Facility Id: 916056807
Status: Case Closed
Substance: Gasoline
Substance Quantity: Not reported
Local Case No: Not reported
Case Type: Soil

Abatement Method Used at the Site:

Global ID: T0603702582
W Global ID: Not reported
Staff: UNK

Direction Distance

EDR ID Number Elevation Site Database(s) **EPA ID Number**

UNOCAL #4245 (Continued)

S102439949

Local Agency: 19050

STRATHERN ST Cross Street: Enforcement Type: Not reported Date Leak Discovered: 3/12/1996

Date Leak First Reported: 3/12/1996

Date Leak Record Entered: 3/22/1996 Date Confirmation Began: Not reported Date Leak Stopped: 3/12/1996

Date Case Last Changed on Database: 9/20/1996 Date the Case was Closed: 9/20/1996

How Leak Discovered: OM How Leak Stopped: Not reported Cause of Leak: Spill

Leak Source: Other Source OLD CASE 960322-01 Operator:

Water System: Not reported Not reported Well Name:

Approx. Dist To Production Well (ft): 2080.1070832746217755938465912

Source of Cleanup Funding: Other Source Preliminary Site Assessment Workplan Submitted: Not reported Preliminary Site Assessment Began: Not reported Pollution Characterization Began: Not reported Remediation Plan Submitted: Not reported Remedial Action Underway: Not reported Post Remedial Action Monitoring Began: Not reported **Enforcement Action Date:** Not reported Historical Max MTBE Date: Not reported Hist Max MTBE Conc in Groundwater: Not reported Hist Max MTBE Conc in Soil: Not reported Significant Interim Remedial Action Taken: Not reported

GW Qualifier: Not reported Soil Qualifier: Not reported Organization: Not reported Owner Contact: Not reported

UNOCAL CORPORATION Responsible Party:

RP Address: 555 ANTON BLVD, COSTA MESA, 92626

Program: LUST 34.2148493 / -1 Lat/Long: Local Agency Staff: PEJ

Beneficial Use: Not reported Priority: Not reported Cleanup Fund Id: Not reported Suspended: Not reported Assigned Name: Not reported

Summary: 6-7 GALLONS OF PRODUCT WAS SPILLED ON PAVEMENT BY ISLAND. SPILL WAS

CLEANED UP W/ KITTY LITTER. SYSTEM WAS SHUT DOWN UNTIL REPAIRS COULD

BE COMPLETED.

SWEEPS UST:

Status: Not reported Comp Number: 1322 Number: Not reported Board Of Equalization: 44-000051 Referral Date: Not reported Action Date: Not reported Created Date: Not reported Owner Tank Id: Not reported

Direction
Distance

Elevation Site Database(s) EPA ID Number

UNOCAL #4245 (Continued)

S102439949

EDR ID Number

SWRCB Tank ld: 19-050-001322-000001

Tank Status: Not reported

Capacity: 280
Active Date: Not reported

Tank Use: OIL STG: WASTE Content: WASTE OIL

Number Of Tanks: 1

Status: Active
Comp Number: 1322
Number: 1

Board Of Equalization: 44-000051
Referral Date: 11-17-92
Action Date: 03-16-94
Created Date: 02-29-88
Owner Tank Id: Not reported

SWRCB Tank ld: 19-050-001322-000002

Tank Status: A

Capacity: 11763
Active Date: 04-20-88
Tank Use: M.V. FUEL

STG:

Content: REG UNLEADED

Number Of Tanks: 3

Status: Active
Comp Number: 1322
Number: 1

Board Of Equalization: 44-000051
Referral Date: 11-17-92
Action Date: 03-16-94
Created Date: 02-29-88
Owner Tank Id: Not reported

SWRCB Tank Id: 19-050-001322-000003

 Tank Status:
 A

 Capacity:
 11763

 Active Date:
 04-20-88

 Tank Use:
 M.V. FUEL

STG: P

Content: REG UNLEADED Number Of Tanks: Not reported

Status: Active
Comp Number: 1322
Number: 1

Board Of Equalization: 44-000051
Referral Date: 11-17-92
Action Date: 03-16-94
Created Date: 02-29-88
Owner Tank Id: Not reported

SWRCB Tank Id: 19-050-001322-000004

 Tank Status:
 A

 Capacity:
 9886

 Active Date:
 04-20-88

 Tank Use:
 M.V. FUEL

STG: P

Direction Distance

EDR ID Number Elevation Site Database(s) **EPA ID Number**

UNOCAL #4245 (Continued) S102439949

Content: **DIESEL** Number Of Tanks: Not reported

D15 **UNOCAL #4245** HIST CORTESE \$105025119 North **7955 LAUREL CNYN**

N/A

1/4-1/2 NORTH HOLLYWOOD, CA 91605

0.344 mi.

1817 ft. Site 2 of 4 in cluster D

HIST CORTESE: Relative:

CORTESE Region: Higher Facility County Code: 19

Actual: Reg By: **LTNKA** 806 ft. Reg Id: 916056807

D16 **UNOCAL #4245** LUST U001568585

7955 LAUREL CANYON BLVD North **HIST UST** N/A

NORTH HOLLYWOOD, CA 91605 1/4-1/2

0.344 mi.

Actual:

806 ft.

1817 ft. Site 3 of 4 in cluster D

LUST:

Relative: Region: Higher

STATE Global Id: T0603702582 Latitude: 34.215432 Longitude: -118.396891 Case Type: LUST Cleanup Site Completed - Case Closed Status:

Status Date: 09/20/1996

Lead Agency: LOS ANGELES, CITY OF

Case Worker:

LOS ANGELES, CITY OF Local Agency:

RB Case Number: 916056807 LOC Case Number: Not reported File Location: Not reported Potential Media Affect: Soil Potential Contaminants of Concern: Gasoline Site History: Not reported

Click here to access the California GeoTracker records for this facility:

Contact:

Global Id: T0603702582

Contact Type: Regional Board Caseworker

Contact Name: YUE RONG

Organization Name: LOS ANGELES RWQCB (REGION 4)

Address: 320 W. 4TH ST., SUITE 200

City: Los Angeles

Email: yrong@waterboards.ca.gov

Phone Number: Not reported

Global Id: T0603702582

Contact Type: Local Agency Caseworker Contact Name: ANNA OLEKSZYK LOS ANGELES, CITY OF Organization Name: 200 N. MAIN ST. RM. 970 Address:

City: LOS ANGELES

Direction Distance

EDR ID Number Elevation Site Database(s) **EPA ID Number**

UNOCAL #4245 (Continued) U001568585

Email: Not reported 2139783686 Phone Number:

Status History:

Global Id: T0603702582

Completed - Case Closed Status:

09/20/1996 Status Date:

Global Id: T0603702582

Status: Open - Case Begin Date

03/12/1996 Status Date:

Regulatory Activities:

T0603702582 Global Id: Action Type: Other Date: 03/12/1996 Action: Leak Reported

T0603702582 Global Id: Action Type: Other Date: 03/12/1996 Action: Leak Discovery

T0603702582 Global Id: Action Type: Other Date: 03/12/1996 Action: Leak Stopped

HIST UST:

Telephone:

File Number: 0002919A

URL: http://geotracker.waterboards.ca.gov/ustpdfs/pdf/0002919A.pdf

Region: STATE Facility ID: 00000017682 Facility Type: Gas Station Other Type: Not reported SALIM JAVAHERI Contact Name:

Owner Name: UNION OIL COMPANY OF CALIFORNI Owner Address: 3701 WILSHIRE BLVD-STE 830

8187650936

Owner City, St, Zip: LOS ANGELES, CA 90010

Total Tanks: 0004

Tank Num: 001 Container Num: 4245-4 Year Installed: 1983 Tank Capacity: 00000280 Tank Used for: WASTE Type of Fuel: WASTE OIL Container Construction Thickness: Not reported

Leak Detection: Stock Inventor, Pressure Test, 10

Tank Num: 002 4245-1 Container Num: Year Installed: 1983 00011763 Tank Capacity:

Direction Distance

Elevation Site Database(s) EPA ID Number

UNOCAL #4245 (Continued) U001568585

Tank Used for: PRODUCT
Type of Fuel: UNLEADED
Container Construction Thickness: Not reported

Leak Detection: Stock Inventor, Pressure Test, 10

Tank Num: 003
Container Num: 4245-2
Year Installed: 1983
Tank Capacity: 00011763
Tank Used for: PRODUCT
Type of Fuel: PREMIUM
Container Construction Thickness: Not reported

Leak Detection: Stock Inventor, Pressure Test, 10

 Tank Num:
 004

 Container Num:
 4245-3

 Year Installed:
 1983

 Tank Capacity:
 00009886

 Tank Used for:
 PRODUCT

 Type of Fuel:
 DIESEL

 Container Construction Thickness:
 Not reported

Leak Detection: Stock Inventor, Pressure Test, 10

Click here for Geo Tracker PDF:

17 VRC-HEWITT DISPOSAL SITE South 7245 LAUREL CANYON ROAD 1/4-1/2 NORTH HOLLYWOOD, CA 91605

0.368 mi. 1944 ft.

Relative: WMUDS/SWAT:

LowerEdit Date:Not reportedComplexity:Not reportedActual:Primary Waste:Not reported756 ft.Primary Waste Type:Not reported

Secondary Waste:
Secondary Waste Type:
Base Meridian:
Not reported
NPID:
Not reported
Not reported
Not reported

Tonnage: 0
Regional Board ID: 58-191
Municipal Solid Waste: False
Superorder: False
Open To Public: False
Waste List: False
Agency Type: Not reported

Agency Name: LOS ANGELES BY-PRODUCTS CO.

Agency Department: Not reported

Agency Address: 1810 EAST 25TH STREET

Agency City,St,Zip: VERNON 90058
Agency Contact: Not reported
Agency Telephone: 2132334175

Land Owner Name: CONROCK COMPANY
Land Owner Address: 3200 SAN FERNANDO ROAD
Land Owner City,St,Zip: LOS ANGELES, CA 90058

Land Owner Contact: Not reported 2132582777

WMUDS/SWAT

S104156387

N/A

EDR ID Number

Direction Distance

EDR ID Number Elevation Site Database(s) **EPA ID Number**

VRC-HEWITT DISPOSAL SITE (Continued)

S104156387

Region:

Not reported Facility Type: Facility Description: Not reported Facility Telephone: Not reported

VRC-HEWITT DISPOSAL SITE SWAT Facility Name:

Primary SIC: Not reported Secondary SIC: Not reported Comments: Not reported Last Facility Editors: Not reported Waste Discharge System: False

Solid Waste Assessment Test Program: True Toxic Pits Cleanup Act Program: False Resource Conservation Recovery Act: False Department of Defence: False

LOS ANGELES BY-PRODUCTS CO. Solid Waste Assessment Test Program:

55630

Threat to Water Quality: Not reported Sub Chapter 15: False Regional Board Project Officer: DJP Number of WMUDS at Facility:

Not reported Section Range: RCRA Facility: Not reported Waste Discharge Requirements: Not reported Self-Monitoring Rept. Frequency: Not reported 4A190320003 Waste Discharge System ID: 19-AR-0007 Solid Waste Information ID:

D18 **G E RECYCLING CO INC** 8008 LAUREL CANYON BLVD North 1/4-1/2 NORTH HOLLYWOOD, CA 91605

0.372 mi.

1963 ft. Site 4 of 4 in cluster D

SWRCY: Relative: Reg Id: Higher

Cert Id: RC14854 Actual: Mailing Address: 17841 Horace St 808 ft. Mailing City: Granada Hills

Mailing State: CA Mailing Zip Code: 91344 Website: Not reported

Email: alex@gerecycling.com Phone Number: (818) 523-8778

Grand Father: Ν Ν Rural:

Operation Begin Date: 06/21/2010

Aluminium: Υ Glass: Υ Plastic: Υ Bimetal: N/A Agency:

Monday Hours Of Operation: 9:00 am - 5:00 pm Tuesday Hours Of Operation: 9:00 am - 5:00 pm Wednesday Hours Of Operation: 9:00 am - 5:00 pm Thursday Hours Of Operation: 9:00 am - 5:00 pm Friday Hours Of Operation: 9:00 am - 5:00 pm Saturday Hours Of Operation: 9:00 am - 5:00 pm Sunday Hours Of Operation: 9:00 am - 3:00 pm

Organization ID: 31763 SWRCY S107136640

N/A

Direction Distance

Distance Elevation Site EDR ID Number

Database(s) EPA ID Number

G E RECYCLING CO INC (Continued)

S107136640

Organization Name: G E Recycling Co Inc

E19 HEWITT PIT LANDFILL SWF/LF \$109689903 SSW 7361 LAUREL CYN. ROAD N/A

1/4-1/2 NORTH HOLLYWOOD (IN LOS ANGELE, CA

0.408 mi.

2155 ft. Site 1 of 2 in cluster E

Relative: SWF/LF (SWIS):

Lower Region: STATE Facility ID: 19-AR-0007

 Actual:
 Lat/Long:
 34.211110 / -118.38333

 628 ft.
 Owner Name:
 Calmat Properties Company

Owner Telephone: 2132582777
Owner Address: Not reported

Owner Address2: Po Box 2950, Terminal Annex Owner City,St,Zip: Los Angeles, CA 90051

Operational Status: Closed
Operator: Not reported
Operator Phone: Not reported
Operator Address: Not reported
Operator Address2: Not reported
Operator City,St,Zip: Not reported

Permit Date: Not reported
Permit Status: Not reported
Permitted Acreage: \$0.00

Activity: Solid Waste Disposal Site

Regulation Status: Unpermitted
Landuse Name: Not reported
GIS Source: Map
Category: Disposal
Unit Number: 01
Inspection Frequency: Quarterly
Accepted Waste: Not reported

Closure Date: 12/31/1976
Closure Type: Estimated
Disposal Acreage: \$0.00
SWIS Num: 19-AR-0007
Waste Discharge Requirement Num: Not reported
Program Type: Not reported

Permitted Throughput with Units: 0

Actual Throughput with Units: Not reported

Permitted Capacity with Units: 0
Remaining Capacity: 0

Remaining Capacity with Units: Not reported Lat/Long: 34.211110 / -118.38333

Region: STATE Facility ID: 19-AR-1240

Lat/Long: 34.204270 / -118.40014
Owner Name: CALMAT Company
Owner Telephone: 2138404255
Owner Address: Not reported

Owner Address2: 3200 San Fernando Road Owner City,St,Zip: Los Angeles, CA 90065

Operational Status: Active

Operator: Davey Tree Surgery Company

Operator Phone: 9254431723

Direction Distance

Distance Elevation Site EDR ID Number

Database(s) EPA ID Number

HEWITT PIT LANDFILL (Continued)

S109689903

Operator Address: Richard Edson

Operator Address2: 2617 South Vasco Road Operator City, St, Zip: Livermore, CA 94550

Permit Date: 05/18/2009
Permit Status: Notification
Permitted Acreage: \$1.40

Activity: Chipping and Grinding Activity Fac./ Op.

Regulation Status: Notification

Landuse Name: Industrial, Commercial

GIS Source: Мар Composting Category: Unit Number: 01 Inspection Frequency: Quarterly Accepted Waste: Green Materials Closure Date: Not reported Closure Type: Not reported Disposal Acreage: Not reported SWIS Num: 19-AR-1240 Waste Discharge Requirement Num: Not reported Program Type: Not reported

Permitted Throughput with Units:
Actual Throughput with Units:
Permitted Capacity with Units:
Remaining Capacity:
Remaining Capacity with Units:
Cu Yards/day
30000
Not reported
Cu Yards/year

Lat/Long: 34.204270 / -118.40014

E20 HEWITT LANDFILL SSW 7361 LAUREL CANYON ROAD

1/4-1/2 NORTH HOLLYWOOD, CA 91605

0.408 mi.

2155 ft. Site 2 of 2 in cluster E

Relative: LOS ANGELES CO. LF:

Lower Site ID: 1961

Alt. Address: 7245 Laurel Canyon Boulevard, North Hollywood, CA

Actual: Not reported

628 ft. Site Contact Phone: Not reported Site Email: Not reported

Site Email: Not reported
Site Website: Not reported
Site Type: Unknown
Site SWIS Number: 19-AR-0007
Beginning Operation Date: Not reported
Ending Operation Date: Dec-76

Local Enforcement Agency: County Public Health

Maximun Depth Fill(Ft): Not reported Permitted Capacity: Not reported

Present Use: Commercial; Residential

Remaining Capacity(Million): Not reported Status: Closed Waste Accepted: Not reported Hours of Operation: Not reported Disposal Area (Acre): Not reported

Detail As Of 01/2014:

Operator Name: Unknown
Operator Address: Not reported
Operator City/State/Zip: Not reported

SWF/LF

SLIC

DEED

S111459643

N/A

Direction Distance

EDR ID Number Elevation Site **EPA ID Number** Database(s)

HEWITT LANDFILL (Continued)

S111459643

Operator Contact: Not reported Operator Telephone: Not reported Operator Email: Not reported

Owner Name: CalMat Properties Company Owner Address: P.O. BOX 2950 TERMINAL ANNEX Owner City/State/Zip: LOS ANGELES, CA 90051

Owner Contact: Not reported Owner Telephone: (213) 258-2777 Owner Email: Not reported

SLIC:

Site History:

STATE Region:

Facility Status: Open - Assessment & Interim Remedial Action

Status Date: 09/22/2015 T10000004448 Global Id:

Lead Agency: LOS ANGELES RWQCB (REGION 4)

Lead Agency Case Number: Not reported Latitude: 34.2042519 Longitude: -118.401066

Case Type: Cleanup Program Site

Case Worker: JB

Local Agency: Not reported **RB Case Number:** 1318

File Location: Regional Board

Potential Media Affected: Aquifer used for drinking water supply, Other Groundwater (uses other

than drinking water), Soil, Soil Vapor, Under Investigation

1.1.1-Trichloroethane (TCA), 1.4-Dioxane, Dichloroethane (DCA), Potential Contaminants of Concern:

Dichloroethene (DCE), Other Chlorinated Hydrocarbons,

Tetrachloroethylene (PCE), Trichloroethylene (TCE), Vinyl chloride, Freon, NDMA - N-Nitrosodimethylamine, Perchlorate, Chromium VI The Hewitt Pit Landfill is a closed municipal solid waste landfill that operated between 1962 and 1975. It is within a flat lying

urbanized alluvial plain with approximate site elevations of 750770 feet (ft) above mean sea level (amsl). It is approximately 58 acres in size, with an L shape, and is located at 7145 Laurel Canyon Boulevard in North Hollywood, California. The property is bound by Saticoy Street to the north, Laurel Canyon Boulevard to the east, Raymer Street to the south, and 170 Freeway to the west. Residential properties are located to the north and east of the Site in the area formed by the L. Numerous commercial and industrial properties are located to the east, west and south of the Site. The Landfill was capped and closed in 1975, and there have not been any manufacturing or industrial processes conducted on the property since closure of

the Landfill. The Landfill is not equipped with a liner or leachate collection and removal system. A landfill gas control system consisting of extraction wells and a flare was installed at the Site in 1977. Over the years the system has been replaced or rebuilt to

control landfill gas migration.

Click here to access the California GeoTracker records for this facility:

DEED:

Envirostor ID: T10000004448 Area: Not reported Sub Area: Not reported Site Type: SLIC

Direction Distance

EDR ID Number Elevation Site Database(s) **EPA ID Number**

HEWITT LANDFILL (Continued) S111459643

Status: OPEN - ASSESSMENT & INTERIM REMEDIAL ACTION

Agency: **SWRCB** Covenant Uploaded: Deed Date(s): 12/31/2012

SLIC S106484825 21 ELECTROMATIC INC. SE 7351 RADFORD AVE. **ENF** N/A

1/4-1/2 NORTH HOLLYWOOD, CA 91605

0.446 mi. 2354 ft.

SLIC: Relative: Lower Region: STATE

Facility Status: Open - Site Assessment Actual:

Status Date: 12/23/2015 761 ft. Global Id: SL603799034

> Lead Agency: LOS ANGELES RWQCB (REGION 4)

Lead Agency Case Number: Not reported 34.20455 Latitude: Longitude: -118.392478

Case Type: Cleanup Program Site

Case Worker:

Local Agency: Not reported RB Case Number: 111.0393 File Location: Regional Board

Potential Media Affected: Aquifer used for drinking water supply

Potential Contaminants of Concern: Not reported

Site History: Plating operation since 1972.

Click here to access the California GeoTracker records for this facility:

ENF:

Region: 4 Facility Id: 222560 Agency Name: Electromatic Inc. Place Type: Facility Place Subtype: Not reported Facility Type: Not reported

Agency Type: Privately-Owned Business

Of Agencies:

Place Latitude: 34.203929 Place Longitude: -118.392161 SIC Code 1: Not reported SIC Desc 1: Not reported SIC Code 2: Not reported SIC Desc 2: Not reported SIC Code 3: Not reported SIC Desc 3: Not reported NAICS Code 1: Not reported NAICS Desc 1: Not reported NAICS Code 2: Not reported NAICS Desc 2: Not reported NAICS Code 3: Not reported NAICS Desc 3: Not reported # Of Places:

Source Of Facility: Reg Meas Design Flow: Not reported **WIP**

Distance Elevation Site

Site Database(s) EPA ID Number

ELECTROMATIC INC. (Continued)

S106484825

EDR ID Number

Threat To Water Quality: Not reported Not reported Complexity: Pretreatment: Not reported Facility Waste Type: Not reported Facility Waste Type 2: Not reported Facility Waste Type 3: Not reported Facility Waste Type 4: Not reported WIP Program:

Program Category1: MONITORING Program Category2: MONITORING

Of Programs: 1

WDID: 4WIP1110393
Reg Measure Id: 166638
Reg Measure Type: Unregulated

Region: 4

Order #: Not reported Npdes# CA#: Not reported Major-Minor: Not reported Npdes Type: Not reported Reclamation: Not reported Dredge Fill Fee: Not reported 301H: Not reported Application Fee Amt Received: Not reported Status: Historical 06/17/2005 Status Date: Effective Date: Not reported Expiration/Review Date: Not reported Termination Date: Not reported WDR Review - Amend: Not reported WDR Review - Revise/Renew: Not reported Not reported WDR Review - Rescind: WDR Review - No Action Required: Not reported WDR Review - Pending: Not reported WDR Review - Planned: Not reported

Status Enrollee: N

Individual/General:

Fee Code:

Direction/Voice:

Enforcement Id(EID):

Region:

Not reported

Not reported

Passive

226415

4

Order / Resolution Number: 13267 Letter Enforcement Action Type: 13267 Letter Effective Date: 11/09/2000 Adoption/Issuance Date: Not reported Achieve Date: Not reported 11/09/2000 Termination Date: ACL Issuance Date: Not reported EPL Issuance Date: Not reported Status: Historical

Title: Enforcement - 4WIP1110393

Description: Not reported Program: WIP

Latest Milestone Completion Date: Not reported

Of Programs1: 1
Total Assessment Amount: \$0.00
Initial Assessed Amount: \$0.00
Liability \$ Amount: \$0.00

Direction Distance

EDR ID Number Elevation Site Database(s) **EPA ID Number**

ELECTROMATIC INC. (Continued) S106484825

Project \$ Amount: \$0.00 \$0.00 Liability \$ Paid: Project \$ Completed: \$0.00 Total \$ Paid/Completed Amount: \$0.00

WIP:

Region: 4

File Number: 111.0393 File Status: Active Staff: **MZAIDI** Facility Suite: Not reported

22 NICKEL SOLUTION RECYCLING INC. ENVIROSTOR S101480714

SSE 11940 SHERMAN ROAD

NORTH HOLLYWOOD, CA 91605 1/2-1

0.575 mi. 3038 ft.

ENVIROSTOR: Relative:

Facility ID: 19290292 Lower Status:

Refer: Other Agency Actual: Status Date: 08/31/1995 751 ft. Not reported Site Code: Site Type: Historical

Site Type Detailed: * Historical Acres: Not reported NPL: NO

NONE SPECIFIED Regulatory Agencies: NONE SPECIFIED Lead Agency: Program Manager: Not reported Supervisor: * Mmonroy

Division Branch: Cleanup Chatsworth

Assembly: 39 Senate: 18

Special Program: Not reported

Restricted Use: NO

NONE SPECIFIED Site Mgmt Req: Funding: Not reported Latitude: 34.20222 -118.3930 Longitude:

APN: NONE SPECIFIED Past Use: NONE SPECIFIED

* AQUEOUS SOLUTION WITH METALS * CONTAMINATED SOIL Cadmium and Potential COC:

compounds Nickel NONE SPECIFIED NONE SPECIFIED

Alias Name: NICKEL SOLUTION RECYCLING INC.

Alias Type: Alternate Name Alias Name: CAD980883706

Alias Type: **EPA Identification Number**

Alias Name: 19290292

Alias Type: **Envirostor ID Number**

Completed Info:

Confirmed COC:

Potential Description:

Completed Area Name: PROJECT WIDE Completed Sub Area Name: Not reported Completed Document Type: Site Screening Completed Date: 10/25/1994

N/A

Direction Distance

Elevation Site Database(s) **EPA ID Number**

NICKEL SOLUTION RECYCLING INC. (Continued)

S101480714

EDR ID Number

Comments: Database verification program confirmed NFA for DTSC.

PROJECT WIDE Completed Area Name: Completed Sub Area Name: Not reported Completed Document Type: Site Screening Completed Date: 05/05/1992

U.S. EPA FIT REPORT DATED JUNE 20, 1990 SHOWS THAT ALL HAZ WASTE Comments:

> CONTAMINATION WERE REMOVED BY THE EMERGENCY RESPONSE TEAM AND RECOMMENDED FOR NFA. DTSC CONCURRED WITH THE ABOVE RECOMMENDATION

> > **ENVIROSTOR**

HWP

S109467209

N/A

BECAUSE NO HAZ WASTE PRSENT AT THE SITE.

Completed Area Name: PROJECT WIDE Completed Sub Area Name: Not reported Completed Document Type: * Discovery Completed Date: 06/30/1990

Comments: FACILITY IDENTIFIED IDENTIFIED VIA FIT SSI REASSESSMENT SUM- MARY

REPORT.

Future Area Name: Not reported Future Sub Area Name: Not reported Future Document Type: Not reported Future Due Date: Not reported Not reported Schedule Area Name: Schedule Sub Area Name: Not reported Schedule Document Type: Not reported Schedule Due Date: Not reported Schedule Revised Date: Not reported

23 **ELECTROFILM INC** South 7116 LAUREL CANYON BLVD 1/2-1 NORTH HOLLYWOOD, CA 91355

0.640 mi. 3379 ft.

ENVIROSTOR: Relative: Facility ID:

Lower Status: * Inactive Actual: 01/01/2008 Status Date: 743 ft. Site Code: Not reported Corrective Action Site Type:

Site Type Detailed:

Acres: NPL: NO

NONE SPECIFIED Regulatory Agencies: NONE SPECIFIED Lead Agency: Program Manager: Not reported Supervisor: * Unknown

80001639

Corrective Action

Cleanup Chatsworth Division Branch:

Assembly: 39 18 Senate:

Special Program: Not reported

Restricted Use: NO

Site Mgmt Req: NONE SPECIFIED Funding: Not reported Latitude: 34.20007 -118.3958 Longitude: APN: 2321003037 Past Use: NONE SPECIFIED

Direction Distance

Elevation Site Database(s) EPA ID Number

ELECTROFILM INC (Continued)

S109467209

EDR ID Number

Potential COC: NONE SPECIFIED
Confirmed COC: NONE SPECIFIED
Potential Description: NONE SPECIFIED
Alias Name: 2321003037
Alias Type: APN

Alias Name: CAD009545344

Alias Type: EPA Identification Number

Alias Name: 80001639

Alias Type: Envirostor ID Number

Completed Info:

Completed Area Name: PROJECT WIDE Completed Sub Area Name: Not reported

Completed Document Type: Preliminary Assessment Report

Completed Date: 01/09/1991 Comments: Not reported

Future Area Name: Not reported Future Sub Area Name: Not reported Future Document Type: Not reported Future Due Date: Not reported Not reported Schedule Area Name: Not reported Schedule Sub Area Name: Schedule Document Type: Not reported Schedule Due Date: Not reported Schedule Revised Date: Not reported

HWP:

EPA Id: CAD009545344
Cleanup Status: PROTECTIVE FILER

Latitude: 34.43689 Longitude: -118.5708

Facility Type: Historical - Non-Operating

Facility Size: Not reported
Team: Not reported
Supervisor: Not reported
Site Code: Not reported

Assembly District: 38
Senate District: 21

Public Information Officer: Not reported Public Information Officer: Not reported

Activities:

EPA ld: CAD009545344

Facility Type: Historical - Non-Operating

Unit Names: CONTAIN1, TANKSTR1, TANKTRT1

Event Description: Protective Filer Status - PROTECTIVE FILER (APPROVED)

Actual Date: 01/16/1992

EPA ld: CAD009545344

Facility Type: Historical - Non-Operating

Unit Names: CONTAIN1, TANKSTR1, TANKTRT1

Event Description: Protective Filer Status - PROTECTIVE FILER (RECEIVED)

Actual Date: 12/31/1991

Direction Distance

Elevation Site Database(s) EPA ID Number

 24
 F & H PLATING CO.
 ENVIROSTOR S104573857

 South
 12023 VOSE STREET
 SLIC N/A

South 12023 VOSE STREET
1/2-1 NORTH HOLLYWOOD, CA 91605

0.757 mi. 3998 ft.

Relative: ENVIROSTOR:

Lower Facility ID: 71002334

Status: Refer: Other Agency
Actual: Status Date: Not reported
740 ft. Site Code: Not reported

Site Code:
Site Type:
Site Type Detailed:
Acres:
Not reported
Tiered Permit
Tiered Permit
Not reported

NPL: NO

Regulatory Agencies: NONE SPECIFIED
Lead Agency: NONE SPECIFIED
Program Manager: Not reported
Supervisor: Not reported
Division Branch: Cleanup Chatsworth

Assembly: 42 Senate: 18

Special Program: Not reported

Restricted Use: NO
Site Mgmt Req: NONE SPECIFIED
Funding: Not reported
Latitude: 34.18704
Longitude: -118.3812

APN: NONE SPECIFIED
Past Use: NONE SPECIFIED
Potential COC: NONE SPECIFIED
Confirmed COC: NONE SPECIFIED
Potential Description: NONE SPECIFIED
Alias Name: CAD022101885

Alias Type: EPA Identification Number

Alias Name: 71002334

Alias Type: Envirostor ID Number

Completed Info:

Completed Area Name: PROJECT WIDE Completed Sub Area Name: Not reported

Completed Document Type: Site Inspections/Visit (Non LUR)

Completed Date: 11/02/1998
Comments: Not reported

Future Area Name: Not reported Future Sub Area Name: Not reported Not reported Future Document Type: Not reported Future Due Date: Schedule Area Name: Not reported Not reported Schedule Sub Area Name: Not reported Schedule Document Type: Schedule Due Date: Not reported Schedule Revised Date: Not reported

SLIC:

Region: STATE

Facility Status: Completed - Case Closed

Status Date: 12/23/2014

EDR ID Number

EMI

ENF

WIP

Direction Distance

Elevation Site Database(s) EPA ID Number

F & H PLATING CO. (Continued)

S104573857

EDR ID Number

Global Id: SL603799035

Lead Agency: LOS ANGELES RWQCB (REGION 4)

Lead Agency Case Number:Not reportedLatitude:34.198437Longitude:-118.395204

Case Type: Cleanup Program Site

Case Worker: GJH
Local Agency: Not reported
RB Case Number: 111.0410
File Location: Not reported

Potential Media Affected: Aquifer used for drinking water supply

Potential Contaminants of Concern: Not reported Site History: Not reported

Click here to access the California GeoTracker records for this facility:

EMI:

Year: 1990
County Code: 19
Air Basin: SC
Facility ID: 49496
Air District Name: SC
SIC Code: 3471

Air District Name: SOUTH COAST AQMD

Community Health Air Pollution Info System: Not reported Consolidated Emission Reporting Rule: Not reported

Total Organic Hydrocarbon Gases Tons/Yr: 4
Reactive Organic Gases Tons/Yr: 0
Carbon Monoxide Emissions Tons/Yr: 0
NOX - Oxides of Nitrogen Tons/Yr: 0
SOX - Oxides of Sulphur Tons/Yr: 0
Particulate Matter Tons/Yr: 0
Part. Matter 10 Micrometers and Smllr Tons/Yr:0

 Year:
 1993

 County Code:
 19

 Air Basin:
 SC

 Facility ID:
 49496

 Air District Name:
 SC

 SIC Code:
 3471

Air District Name: SOUTH COAST AQMD

Community Health Air Pollution Info System: Not reported Consolidated Emission Reporting Rule: Not reported

Total Organic Hydrocarbon Gases Tons/Yr: 3
Reactive Organic Gases Tons/Yr: 1
Carbon Monoxide Emissions Tons/Yr: 0
NOX - Oxides of Nitrogen Tons/Yr: 0
SOX - Oxides of Sulphur Tons/Yr: 0
Particulate Matter Tons/Yr: 0
Part. Matter 10 Micrometers and Smllr Tons/Yr:0

 Year:
 1995

 County Code:
 19

 Air Basin:
 SC

 Facility ID:
 49496

 Air District Name:
 SC

 SIC Code:
 3471

Direction Distance Elevation

ce EDR ID Number ion Site Database(s) EPA ID Number

F & H PLATING CO. (Continued)

S104573857

Air District Name: SOUTH COAST AQMD

Community Health Air Pollution Info System: Not reported Consolidated Emission Reporting Rule: Not reported

Total Organic Hydrocarbon Gases Tons/Yr: 3
Reactive Organic Gases Tons/Yr: 1
Carbon Monoxide Emissions Tons/Yr: 0
NOX - Oxides of Nitrogen Tons/Yr: 0
SOX - Oxides of Sulphur Tons/Yr: 0
Particulate Matter Tons/Yr: 0
Part. Matter 10 Micrometers and Smllr Tons/Yr:0

 Year:
 1996

 County Code:
 19

 Air Basin:
 SC

 Facility ID:
 49496

 Air District Name:
 SC

 SIC Code:
 3471

Air District Name: SOUTH COAST AQMD

Community Health Air Pollution Info System: Not reported Consolidated Emission Reporting Rule: Not reported

Total Organic Hydrocarbon Gases Tons/Yr: 2
Reactive Organic Gases Tons/Yr: 1
Carbon Monoxide Emissions Tons/Yr: 0
NOX - Oxides of Nitrogen Tons/Yr: 0
SOX - Oxides of Sulphur Tons/Yr: 0
Particulate Matter Tons/Yr: 0
Part. Matter 10 Micrometers and Smllr Tons/Yr:0

 Year:
 1997

 County Code:
 19

 Air Basin:
 SC

 Facility ID:
 49496

 Air District Name:
 SC

 SIC Code:
 3471

 Air District Name:
 SOUTH COAST AQMD

Air District Name: SOUTH COAST Community Health Air Pollution Info System: Not reported

Community Health Air Pollution Info System: Not reported Consolidated Emission Reporting Rule: Not reported

Total Organic Hydrocarbon Gases Tons/Yr: 2
Reactive Organic Gases Tons/Yr: 1
Carbon Monoxide Emissions Tons/Yr: 0
NOX - Oxides of Nitrogen Tons/Yr: 0
SOX - Oxides of Sulphur Tons/Yr: 0
Particulate Matter Tons/Yr: 0
Part. Matter 10 Micrometers and Smllr Tons/Yr:0

 Year:
 1998

 County Code:
 19

 Air Basin:
 SC

 Facility ID:
 49496

 Air District Name:
 SC

 SIC Code:
 3471

Air District Name: SOUTH COAST AQMD

Community Health Air Pollution Info System: Not reported Consolidated Emission Reporting Rule: Not reported

Total Organic Hydrocarbon Gases Tons/Yr: 2
Reactive Organic Gases Tons/Yr: 1
Carbon Monoxide Emissions Tons/Yr: 0

Direction Distance

EDR ID Number Elevation Site Database(s) **EPA ID Number**

F & H PLATING CO. (Continued)

S104573857

NOX - Oxides of Nitrogen Tons/Yr: 0 SOX - Oxides of Sulphur Tons/Yr: 0 Particulate Matter Tons/Yr: O Part. Matter 10 Micrometers and Smllr Tons/Yr:0

1999 Year: County Code: 19 Air Basin: SC Facility ID: 49496 Air District Name: SC SIC Code: 3471

SOUTH COAST AQMD Air District Name:

Community Health Air Pollution Info System: Not reported Consolidated Emission Reporting Rule: Not reported

Total Organic Hydrocarbon Gases Tons/Yr: Reactive Organic Gases Tons/Yr: Carbon Monoxide Emissions Tons/Yr: 0 NOX - Oxides of Nitrogen Tons/Yr: 0 SOX - Oxides of Sulphur Tons/Yr: 0 Particulate Matter Tons/Yr: 0 Part. Matter 10 Micrometers and Smllr Tons/Yr:0

2000 Year: County Code: 19 Air Basin: SC Facility ID: 49496 Air District Name: SC SIC Code: 3471

SOUTH COAST AQMD Air District Name:

Community Health Air Pollution Info System: Not reported Consolidated Emission Reporting Rule: Not reported

Total Organic Hydrocarbon Gases Tons/Yr: 2 Reactive Organic Gases Tons/Yr: Carbon Monoxide Emissions Tons/Yr: 0 NOX - Oxides of Nitrogen Tons/Yr: 0 SOX - Oxides of Sulphur Tons/Yr: 0 Particulate Matter Tons/Yr: Part. Matter 10 Micrometers and Smllr Tons/Yr:0

2001 Year: County Code: 19 Air Basin: SC Facility ID: 49496 Air District Name: SC SIC Code: 3471

SOUTH COAST AQMD Air District Name:

Community Health Air Pollution Info System: Not reported Consolidated Emission Reporting Rule: Not reported

Total Organic Hydrocarbon Gases Tons/Yr: 2 Reactive Organic Gases Tons/Yr: 2 Carbon Monoxide Emissions Tons/Yr: 0 NOX - Oxides of Nitrogen Tons/Yr: 0 SOX - Oxides of Sulphur Tons/Yr: 0 Particulate Matter Tons/Yr: n Part. Matter 10 Micrometers and Smllr Tons/Yr:0

Direction Distance

Elevation Site Database(s) **EPA ID Number**

F & H PLATING CO. (Continued)

S104573857

EDR ID Number

ENF:

Region: Facility Id: 223996 Agency Name: F&H Plating Co. Place Type: Facility Place Subtype: Not reported Facility Type: Not reported

Agency Type: Privately-Owned Business

Of Agencies:

Place Latitude: 34.198437 Place Longitude: -118.394858 SIC Code 1: Not reported SIC Desc 1: Not reported SIC Code 2: Not reported SIC Desc 2: Not reported SIC Code 3: Not reported SIC Desc 3: Not reported NAICS Code 1: Not reported NAICS Desc 1: Not reported NAICS Code 2: Not reported NAICS Desc 2: Not reported NAICS Code 3: Not reported NAICS Desc 3: Not reported

Of Places:

Source Of Facility: Reg Meas Design Flow: Not reported Threat To Water Quality: Not reported Complexity: Not reported Pretreatment: Not reported Facility Waste Type: Not reported Facility Waste Type 2: Not reported Facility Waste Type 3: Not reported Facility Waste Type 4: Not reported WIP

Program:

Program Category1: MONITORING Program Category2: MONITORING

Of Programs:

WDID: 4WIP1110410 Reg Measure Id: 166641 Reg Measure Type: Unregulated

Region:

Order #: Not reported Npdes# CA#: Not reported Major-Minor: Not reported Npdes Type: Not reported Not reported Reclamation: Dredge Fill Fee: Not reported 301H: Not reported Application Fee Amt Received: Not reported Status: Historical Status Date: 06/17/2005 Effective Date: Not reported Not reported Expiration/Review Date: Not reported Termination Date: WDR Review - Amend: Not reported WDR Review - Revise/Renew: Not reported WDR Review - Rescind: Not reported

Direction Distance

EDR ID Number Elevation Site Database(s) **EPA ID Number**

F & H PLATING CO. (Continued)

S104573857

WDR Review - No Action Required: Not reported Not reported WDR Review - Pending: WDR Review - Planned: Not reported

Status Enrollee: Ν

Individual/General: Not reported Fee Code: Not reported Passive Direction/Voice: Enforcement Id(EID): 235102 Region:

Order / Resolution Number: UNKNOWN Enforcement Action Type: Notice of Violation 03/09/2001 Effective Date: Adoption/Issuance Date: Not reported Achieve Date: Not reported 03/09/2001 Termination Date: ACL Issuance Date: Not reported EPL Issuance Date: Not reported Status: Historical

Title: Enforcement - 4WIP1110410

Description: Notice of Violation sent 3/9/01 for overdue chemical use

questionnaire.

Program: WIP

Latest Milestone Completion Date: Not reported

Of Programs1:

Total Assessment Amount: \$0.00 Initial Assessed Amount: \$0.00 Liability \$ Amount: \$0.00 Project \$ Amount: \$0.00 Liability \$ Paid: \$0.00 Project \$ Completed: \$0.00 Total \$ Paid/Completed Amount: \$0.00

Region: Facility Id: 223996 Agency Name: F&H Plating Co. Place Type: Facility Place Subtype: Not reported Facility Type: Not reported

Privately-Owned Business Agency Type:

Of Agencies:

Place Latitude: 34.198437 Place Longitude: -118.394858 SIC Code 1: Not reported SIC Desc 1: Not reported SIC Code 2: Not reported SIC Desc 2: Not reported SIC Code 3: Not reported SIC Desc 3: Not reported NAICS Code 1: Not reported NAICS Desc 1: Not reported NAICS Code 2: Not reported NAICS Desc 2: Not reported NAICS Code 3: Not reported NAICS Desc 3: Not reported # Of Places:

Source Of Facility: Rea Meas Design Flow: Not reported

Distance
Elevation Site Database(s)

F & H PLATING CO. (Continued)

S104573857

EDR ID Number

EPA ID Number

Threat To Water Quality: Not reported Not reported Complexity: Pretreatment: Not reported Facility Waste Type: Not reported Facility Waste Type 2: Not reported Facility Waste Type 3: Not reported Facility Waste Type 4: Not reported WIP Program:

Program Category1: MONITORING
Program Category2: MONITORING

Of Programs: 1

WDID: 4WIP1110410
Reg Measure Id: 166641
Reg Measure Type: Unregulated

Region: 4

Order #: Not reported Npdes# CA#: Not reported Major-Minor: Not reported Npdes Type: Not reported Reclamation: Not reported Dredge Fill Fee: Not reported 301H: Not reported Application Fee Amt Received: Not reported Status: Historical 06/17/2005 Status Date: Effective Date: Not reported Expiration/Review Date: Not reported Termination Date: Not reported WDR Review - Amend: Not reported WDR Review - Revise/Renew: Not reported Not reported WDR Review - Rescind: WDR Review - No Action Required: Not reported WDR Review - Pending: Not reported WDR Review - Planned: Not reported

Status Enrollee: N

Individual/General:

Fee Code:

Direction/Voice:

Enforcement Id(EID):

Region:

Not reported

Not reported

Passive

226416

4

Order / Resolution Number: 13267 Letter Enforcement Action Type: 13267 Letter Effective Date: 11/09/2000 Adoption/Issuance Date: Not reported Achieve Date: Not reported 11/09/2000 Termination Date: ACL Issuance Date: Not reported EPL Issuance Date: Not reported Status: Historical

Title: Enforcement - 4WIP1110410

Description: Not reported Program: WIP

Latest Milestone Completion Date: Not reported

Of Programs1: 1
Total Assessment Amount: \$0.00
Initial Assessed Amount: \$0.00
Liability \$ Amount: \$0.00

Direction Distance Elevation

Site Database(s) EPA ID Number

F & H PLATING CO. (Continued)

S104573857

EDR ID Number

Project \$ Amount: \$0.00
Liability \$ Paid: \$0.00
Project \$ Completed: \$0.00
Total \$ Paid/Completed Amount: \$0.00

Region: 4
Facility Id: 223996
Agency Name: F&H Plating Co.
Place Type: Facility
Place Subtype: Not reported
Facility Type: Not reported

Agency Type: Privately-Owned Business

Of Agencies:

Place Latitude: 34.198437 Place Longitude: -118.394858 SIC Code 1: Not reported SIC Desc 1: Not reported SIC Code 2: Not reported SIC Desc 2: Not reported SIC Code 3: Not reported SIC Desc 3: Not reported NAICS Code 1: Not reported NAICS Desc 1: Not reported NAICS Code 2: Not reported NAICS Desc 2: Not reported NAICS Code 3: Not reported NAICS Desc 3: Not reported # Of Places:

Source Of Facility: Reg Meas Design Flow: Not reported Threat To Water Quality: Not reported Complexity: Not reported Pretreatment: Not reported Facility Waste Type: Not reported Not reported Facility Waste Type 2: Facility Waste Type 3: Not reported Facility Waste Type 4: Not reported

Program: WIP

Program Category1: MONITORING
Program Category2: MONITORING

Of Programs: 1

WDID: 4WIP1110410
Reg Measure Id: 166641
Reg Measure Type: Unregulated

Region: 4

Expiration/Review Date:

Order #: Not reported Npdes# CA#: Not reported Major-Minor: Not reported Npdes Type: Not reported Reclamation: Not reported Not reported Dredge Fill Fee: 301H: Not reported Application Fee Amt Received: Not reported Status: Historical Status Date: 06/17/2005 Not reported Effective Date:

Not reported

Direction Distance

EDR ID Number Elevation Site Database(s) **EPA ID Number**

F & H PLATING CO. (Continued)

S104573857

Termination Date: Not reported WDR Review - Amend: Not reported WDR Review - Revise/Renew: Not reported WDR Review - Rescind: Not reported WDR Review - No Action Required: Not reported WDR Review - Pending: Not reported WDR Review - Planned: Not reported Status Enrollee:

Individual/General: Not reported Fee Code: Not reported Direction/Voice: **Passive** 220912 Enforcement Id(EID): Region:

Order / Resolution Number: LT940218 Enforcement Action Type: 13267 Letter 02/18/1994 Effective Date: Adoption/Issuance Date: Not reported Not reported Achieve Date: Termination Date: Not reported Not reported ACL Issuance Date: EPL Issuance Date: Not reported Historical Status:

Title: Enforcement - 4WIP1110410

Description: Not reported WIP Program:

Latest Milestone Completion Date: Not reported

Of Programs1:

Total Assessment Amount: \$0.00 \$0.00 Initial Assessed Amount: \$0.00 Liability \$ Amount: Project \$ Amount: \$0.00 Liability \$ Paid: \$0.00 Project \$ Completed: \$0.00 Total \$ Paid/Completed Amount: \$0.00

WIP:

Region:

File Number: 111.0309 File Status: Historical UNIDENTIFIED Staff: Facility Suite: Not reported

Region:

File Number: 111.0410 File Status: Backlog UNIDENTIFIED Staff: Facility Suite: Not reported

Direction Distance

Distance Elevation Site EDR ID Number

EDR ID Number

EPA ID Number

25 ARMINTA STREET ELEMENTARY ENVIROSTOR S105628570 ENE 11530 STRATHERN STREET SCH N/A

1/2-1 NORTH HOLLYWOOD, CA 91605

0.880 mi. 4649 ft.

Relative: ENVIROSTOR:

 Higher
 Facility ID:
 19820037

 Status:
 No Further Action

 Actual:
 Status Date:
 12/11/2002

 809 ft.
 Site Code:
 300790

Site Type: School Investigation

Site Type Detailed: School
Acres: 6
NPL: NO
Regulatory Agencies: SMBRP
Lead Agency: SMBRP
Program Manager: Not reported
Supervisor: Javier Hinojosa

Division Branch: Southern California Schools & Brownfields Outreach

Assembly: 39 Senate: 18

Special Program: Not reported

Restricted Use: NO

Site Mgmt Req: NONE SPECIFIED Funding: School District Latitude: 34.21478 Longitude: -118.3826 APN: 2311008901

Past Use: * EDUCATIONAL SERVICES

Potential COC: Arsenic Benzene Chlordane DDD DDE DDT

Confirmed COC: 30001-NO 30003-NO 30004-NO 30006-NO 30007-NO 30008-NO

Potential Description: SOIL, SV

Alias Name: ARMINTA STREET ELEM. SCHOOL

Alias Type: Alternate Name

Alias Name: ARMINTA STREET ELEMENTARY SCHOOL

Alias Type: Alternate Name

Alias Name: LOS ANGELES UNIFIED SCHOOL DISTRICT

 Alias Type:
 Alternate Name

 Alias Name:
 2311008901

 Alias Type:
 APN

 Alias Name:
 300790

Alias Type: Project Code (Site Code)

Alias Name: 19820037

Alias Type: Envirostor ID Number

Completed Info:

Completed Area Name: PROJECT WIDE Completed Sub Area Name: Not reported

Completed Document Type: Environmental Oversight Agreement

Completed Date: 02/10/2000 Comments: Not reported

Completed Area Name: PROJECT WIDE Completed Sub Area Name: Not reported

Completed Document Type: Preliminary Endangerment Assessment Report

Completed Date: 01/09/2001 Comments: 01/09/2001

Completed Area Name: PROJECT WIDE

Direction Distance

Elevation Site Database(s) EPA ID Number

ARMINTA STREET ELEMENTARY (Continued)

EDR ID Number

S105628570

Completed Sub Area Name: Not reported

Completed Document Type: Supplemental Site Investigation Report

Completed Date: 10/30/2001 Comments: Not reported

Completed Area Name: PROJECT WIDE Completed Sub Area Name: Not reported

Completed Document Type: Supplemental Site Investigation Report

Completed Date: 05/08/2002 Comments: Not reported

Completed Area Name: PROJECT WIDE Completed Sub Area Name: Not reported

Completed Document Type: Supplemental Site Investigation Report

Completed Date: 12/11/2002 Comments: Not reported

Completed Area Name: PROJECT WIDE Completed Sub Area Name: Not reported

Completed Document Type: Preliminary Endangerment Assessment Workplan

Completed Date: 03/15/2001 Comments: Not reported

Completed Area Name: PROJECT WIDE
Completed Sub Area Name: Not reported
Completed Document Type: * Public Participation
Completed Date: 09/15/2000
Comments: Not reported

Completed Area Name: PROJECT WIDE Completed Sub Area Name: Not reported

Completed Document Type: Cost Recovery Closeout Memo

Completed Date: 12/17/2002 Comments: Not reported

Future Area Name: Not reported Not reported Future Sub Area Name: Future Document Type: Not reported Future Due Date: Not reported Schedule Area Name: Not reported Schedule Sub Area Name: Not reported Not reported Schedule Document Type: Schedule Due Date: Not reported Schedule Revised Date: Not reported

SCH:

Facility ID: 19820037

Site Type: School Investigation

Site Type Detail: School

Site Mgmt. Req.: NONE SPECIFIED

Acres: 6
National Priorities List: NO
Cleanup Oversight Agencies: SMBRP
Lead Agency: SMBRP

Lead Agency Description: DTSC - Site Cleanup Program

Project Manager: Not reported

Map ID MAP FINDINGS

Direction Distance

Elevation Site Database(s) EPA ID Number

ARMINTA STREET ELEMENTARY (Continued)

S105628570

EDR ID Number

Supervisor: Javier Hinojosa

Division Branch: Southern California Schools & Brownfields Outreach

 Site Code:
 300790

 Assembly:
 39

 Senate:
 18

Special Program Status: Not reported
Status: No Further Action
Status Date: 12/11/2002
Restricted Use: NO

Funding: School District
Latitude: 34.21478
Longitude: -118.3826
APN: 2311008901

Past Use: * EDUCATIONAL SERVICES

Potential COC: Arsenic, Benzene, Chlordane, DDD, DDE, DDT

Confirmed COC: 30001-NO, 30003-NO, 30004-NO, 30006-NO, 30007-NO, 30008-NO

Potential Description: SOIL, SV

Alias Name: ARMINTA STREET ELEM. SCHOOL

Alias Type: Alternate Name

Alias Name: ARMINTA STREET ELEMENTARY SCHOOL

Alias Type: Alternate Name

Alias Name: LOS ANGELES UNIFIED SCHOOL DISTRICT

Alias Type: Alternate Name
Alias Name: 2311008901
Alias Type: APN
Alias Name: 300790

Alias Type: Project Code (Site Code)

Alias Name: 19820037

Alias Type: Envirostor ID Number

Completed Info:

Completed Area Name: PROJECT WIDE Completed Sub Area Name: Not reported

Completed Document Type: Environmental Oversight Agreement

Completed Date: 02/10/2000 Comments: Not reported

Completed Area Name: PROJECT WIDE Completed Sub Area Name: Not reported

Completed Document Type: Preliminary Endangerment Assessment Report

Completed Date: 01/09/2001 Comments: Not reported

Completed Area Name: PROJECT WIDE Completed Sub Area Name: Not reported

Completed Document Type: Supplemental Site Investigation Report

Completed Date: 10/30/2001 Comments: Not reported

Completed Area Name: PROJECT WIDE Completed Sub Area Name: Not reported

Completed Document Type: Supplemental Site Investigation Report

Completed Date: 05/08/2002 Comments: Not reported

Completed Area Name: PROJECT WIDE Completed Sub Area Name: Not reported

Completed Document Type: Supplemental Site Investigation Report

MAP FINDINGS Map ID Direction

Elevation

Distance

Site Database(s) **EPA ID Number**

ARMINTA STREET ELEMENTARY (Continued)

S105628570

EDR ID Number

Completed Date: 12/11/2002 Comments: Not reported

Completed Area Name: PROJECT WIDE Completed Sub Area Name: Not reported

Completed Document Type: Preliminary Endangerment Assessment Workplan

Completed Date: 03/15/2001 Comments: Not reported

Completed Area Name: PROJECT WIDE Completed Sub Area Name: Not reported Completed Document Type: * Public Participation

Completed Date: 09/15/2000 Comments: Not reported

PROJECT WIDE Completed Area Name: Completed Sub Area Name: Not reported

Cost Recovery Closeout Memo Completed Document Type:

Completed Date: 12/17/2002 Comments: Not reported

Future Area Name: Not reported Future Sub Area Name: Not reported Future Document Type: Not reported Not reported Future Due Date: Schedule Area Name: Not reported Not reported Schedule Sub Area Name: Schedule Document Type: Not reported Schedule Due Date: Not reported Schedule Revised Date: Not reported Count: 1 records. ORPHAN SUMMARY

City	EDR ID	Site Name	Site Address	Zip	Database(s)
NORTH HOLLYWOOD	S107737526	VALLEY REGION ES #7 SITE 14, 56400	SATICOY STREET/GENTRY AVENUE	91605	ENVIROSTOR, SCH

To maintain currency of the following federal and state databases, EDR contacts the appropriate governmental agency on a monthly or quarterly basis, as required.

Number of Days to Update: Provides confirmation that EDR is reporting records that have been updated within 90 days from the date the government agency made the information available to the public.

STANDARD ENVIRONMENTAL RECORDS

Federal NPL site list

NPL: National Priority List

National Priorities List (Superfund). The NPL is a subset of CERCLIS and identifies over 1,200 sites for priority cleanup under the Superfund Program. NPL sites may encompass relatively large areas. As such, EDR provides polygon coverage for over 1,000 NPL site boundaries produced by EPA's Environmental Photographic Interpretation Center (EPIC) and regional EPA offices.

Date of Government Version: 03/07/2016 Source: EPA
Date Data Arrived at EDR: 04/05/2016 Telephone: N/A

Number of Days to Update: 10 Next Scheduled EDR Contact: 10/17/2016
Data Release Frequency: Quarterly

NPL Site Boundaries

Sources

EPA's Environmental Photographic Interpretation Center (EPIC)

Telephone: 202-564-7333

EPA Region 1 EPA Region 6

Telephone 617-918-1143 Telephone: 214-655-6659

EPA Region 3 EPA Region 7

Telephone 215-814-5418 Telephone: 913-551-7247

EPA Region 4 EPA Region 8

Telephone 404-562-8033 Telephone: 303-312-6774

EPA Region 5 EPA Region 9

Telephone 312-886-6686 Telephone: 415-947-4246

EPA Region 10

Telephone 206-553-8665

Proposed NPL: Proposed National Priority List Sites

A site that has been proposed for listing on the National Priorities List through the issuance of a proposed rule in the Federal Register. EPA then accepts public comments on the site, responds to the comments, and places on the NPL those sites that continue to meet the requirements for listing.

Date of Government Version: 03/07/2016 Source: EPA
Date Data Arrived at EDR: 04/05/2016 Telephone: N/A

Number of Days to Update: 10 Next Scheduled EDR Contact: 10/17/2016
Data Release Frequency: Quarterly

NPL LIENS: Federal Superfund Liens

Federal Superfund Liens. Under the authority granted the USEPA by CERCLA of 1980, the USEPA has the authority to file liens against real property in order to recover remedial action expenditures or when the property owner received notification of potential liability. USEPA compiles a listing of filed notices of Superfund Liens.

Source: EPA

Date of Government Version: 10/15/1991 Date Data Arrived at EDR: 02/02/1994 Date Made Active in Reports: 03/30/1994

Number of Days to Update: 56

Telephone: 202-564-4267 Last EDR Contact: 08/15/2011

Next Scheduled EDR Contact: 11/28/2011 Data Release Frequency: No Update Planned

Federal Delisted NPL site list

Delisted NPL: National Priority List Deletions

The National Oil and Hazardous Substances Pollution Contingency Plan (NCP) establishes the criteria that the EPA uses to delete sites from the NPL. In accordance with 40 CFR 300.425.(e), sites may be deleted from the NPL where no further response is appropriate.

Date of Government Version: 03/07/2016 Date Data Arrived at EDR: 04/05/2016 Date Made Active in Reports: 04/15/2016

Number of Days to Update: 10

Source: EPA Telephone: N/A

Last EDR Contact: 07/07/2016

Next Scheduled EDR Contact: 10/17/2016 Data Release Frequency: Quarterly

Federal CERCLIS list

FEDERAL FACILITY: Federal Facility Site Information listing

A listing of National Priority List (NPL) and Base Realignment and Closure (BRAC) sites found in the Comprehensive Environmental Response, Compensation and Liability Information System (CERCLIS) Database where EPA Federal Facilities Restoration and Reuse Office is involved in cleanup activities.

Date of Government Version: 11/13/2015 Date Data Arrived at EDR: 01/06/2016 Date Made Active in Reports: 05/20/2016

Number of Days to Update: 135

Source: Environmental Protection Agency

Telephone: 703-603-8704 Last EDR Contact: 07/06/2016

Next Scheduled EDR Contact: 10/17/2016 Data Release Frequency: Varies

SEMS: Superfund Enterprise Management System

SEMS (Superfund Enterprise Management System) tracks hazardous waste sites, potentially hazardous waste sites, and remedial activities performed in support of EPA's Superfund Program across the United States. The list was formerly know as CERCLIS, renamed to SEMS by the EPA in 2015. The list contains data on potentially hazardous waste sites that have been reported to the USEPA by states, municipalities, private companies and private persons, pursuant to Section 103 of the Comprehensive Environmental Response, Compensation, and Liability Act (CERCLA). This dataset also contains sites which are either proposed to or on the National Priorities List (NPL) and the sites which are in the screening and assessment phase for possible inclusion on the NPL.

Date of Government Version: 03/07/2016 Date Data Arrived at EDR: 04/05/2016 Date Made Active in Reports: 04/15/2016

Number of Days to Update: 10

Source: EPA

Telephone: 800-424-9346 Last EDR Contact: 07/22/2016

Next Scheduled EDR Contact: 10/31/2016 Data Release Frequency: Quarterly

Federal CERCLIS NFRAP site list

SEMS-ARCHIVE: Superfund Enterprise Management System Archive

SEMS-ARCHIVE (Superfund Enterprise Management System Archive) tracks sites that have no further interest under the Federal Superfund Program based on available information. The list was formerly known as the CERCLIS-NFRAP, renamed to SEMS ARCHIVE by the EPA in 2015. EPA may perform a minimal level of assessment work at a site while it is archived if site conditions change and/or new information becomes available. Archived sites have been removed and archived from the inventory of SEMS sites. Archived status indicates that, to the best of EPA's knowledge, assessment at a site has been completed and that EPA has determined no further steps will be taken to list the site on the National Priorities List (NPL), unless information indicates this decision was not appropriate or other considerations require a recommendation for listing at a later time. The decision does not necessarily mean that there is no hazard associated with a given site; it only means that based upon available information, the location is not judged to be potential NPL site.

Date of Government Version: 03/07/2016 Date Data Arrived at EDR: 04/05/2016 Date Made Active in Reports: 04/15/2016

Number of Days to Update: 10

Source: EPA

Telephone: 800-424-9346 Last EDR Contact: 07/22/2016

Next Scheduled EDR Contact: 10/31/2016 Data Release Frequency: Quarterly

Federal RCRA CORRACTS facilities list

CORRACTS: Corrective Action Report

CORRACTS identifies hazardous waste handlers with RCRA corrective action activity.

Date of Government Version: 12/09/2015 Date Data Arrived at EDR: 03/02/2016 Date Made Active in Reports: 04/05/2016

Number of Days to Update: 34

Source: EPA

Telephone: 800-424-9346 Last EDR Contact: 06/30/2016

Next Scheduled EDR Contact: 10/10/2016 Data Release Frequency: Quarterly

Federal RCRA non-CORRACTS TSD facilities list

RCRA-TSDF: RCRA - Treatment, Storage and Disposal

RCRAInfo is EPA's comprehensive information system, providing access to data supporting the Resource Conservation and Recovery Act (RCRA) of 1976 and the Hazardous and Solid Waste Amendments (HSWA) of 1984. The database includes selective information on sites which generate, transport, store, treat and/or dispose of hazardous waste as defined by the Resource Conservation and Recovery Act (RCRA). Transporters are individuals or entities that move hazardous waste from the generator offsite to a facility that can recycle, treat, store, or dispose of the waste. TSDFs treat, store, or dispose of the waste.

Date of Government Version: 12/09/2015 Date Data Arrived at EDR: 03/02/2016 Date Made Active in Reports: 04/05/2016

Number of Days to Update: 34

Source: Environmental Protection Agency

Telephone: (415) 495-8895 Last EDR Contact: 06/30/2016

Next Scheduled EDR Contact: 10/17/2016 Data Release Frequency: Quarterly

Federal RCRA generators list

RCRA-LQG: RCRA - Large Quantity Generators

RCRAInfo is EPA's comprehensive information system, providing access to data supporting the Resource Conservation and Recovery Act (RCRA) of 1976 and the Hazardous and Solid Waste Amendments (HSWA) of 1984. The database includes selective information on sites which generate, transport, store, treat and/or dispose of hazardous waste as defined by the Resource Conservation and Recovery Act (RCRA). Large quantity generators (LQGs) generate over 1,000 kilograms (kg) of hazardous waste, or over 1 kg of acutely hazardous waste per month.

Date of Government Version: 12/09/2015 Date Data Arrived at EDR: 03/02/2016 Date Made Active in Reports: 04/05/2016

Number of Days to Update: 34

Source: Environmental Protection Agency

Telephone: (415) 495-8895 Last EDR Contact: 06/30/2016

Next Scheduled EDR Contact: 10/17/2016 Data Release Frequency: Quarterly

RCRA-SQG: RCRA - Small Quantity Generators

RCRAInfo is EPA's comprehensive information system, providing access to data supporting the Resource Conservation and Recovery Act (RCRA) of 1976 and the Hazardous and Solid Waste Amendments (HSWA) of 1984. The database includes selective information on sites which generate, transport, store, treat and/or dispose of hazardous waste as defined by the Resource Conservation and Recovery Act (RCRA). Small quantity generators (SQGs) generate between 100 kg and 1,000 kg of hazardous waste per month.

Date of Government Version: 12/09/2015 Date Data Arrived at EDR: 03/02/2016 Date Made Active in Reports: 04/05/2016

Number of Days to Update: 34

Source: Environmental Protection Agency

Telephone: (415) 495-8895 Last EDR Contact: 06/30/2016

Next Scheduled EDR Contact: 10/17/2016 Data Release Frequency: Quarterly

RCRA-CESQG: RCRA - Conditionally Exempt Small Quantity Generators

RCRAInfo is EPA's comprehensive information system, providing access to data supporting the Resource Conservation and Recovery Act (RCRA) of 1976 and the Hazardous and Solid Waste Amendments (HSWA) of 1984. The database includes selective information on sites which generate, transport, store, treat and/or dispose of hazardous waste as defined by the Resource Conservation and Recovery Act (RCRA). Conditionally exempt small quantity generators (CESQGs) generate less than 100 kg of hazardous waste, or less than 1 kg of acutely hazardous waste per month.

Date of Government Version: 12/09/2015 Date Data Arrived at EDR: 03/02/2016 Date Made Active in Reports: 04/05/2016

Number of Days to Update: 34

Source: Environmental Protection Agency

Telephone: (415) 495-8895 Last EDR Contact: 06/30/2016

Next Scheduled EDR Contact: 10/17/2016 Data Release Frequency: Varies

Federal institutional controls / engineering controls registries

LUCIS: Land Use Control Information System

LUCIS contains records of land use control information pertaining to the former Navy Base Realignment and Closure properties.

Date of Government Version: 05/28/2015 Date Data Arrived at EDR: 05/29/2015 Date Made Active in Reports: 06/11/2015

Number of Days to Update: 13

Source: Department of the Navy Telephone: 843-820-7326 Last EDR Contact: 08/12/2016

Next Scheduled EDR Contact: 11/28/2016 Data Release Frequency: Varies

US ENG CONTROLS: Engineering Controls Sites List

A listing of sites with engineering controls in place. Engineering controls include various forms of caps, building foundations, liners, and treatment methods to create pathway elimination for regulated substances to enter environmental media or effect human health.

Date of Government Version: 09/10/2015 Date Data Arrived at EDR: 09/11/2015 Date Made Active in Reports: 11/03/2015

Number of Days to Update: 53

Source: Environmental Protection Agency

Telephone: 703-603-0695 Last EDR Contact: 05/25/2016

Next Scheduled EDR Contact: 09/12/2016 Data Release Frequency: Varies

US INST CONTROL: Sites with Institutional Controls

A listing of sites with institutional controls in place. Institutional controls include administrative measures, such as groundwater use restrictions, construction restrictions, property use restrictions, and post remediation care requirements intended to prevent exposure to contaminants remaining on site. Deed restrictions are generally required as part of the institutional controls.

Date of Government Version: 09/10/2015 Date Data Arrived at EDR: 09/11/2015 Date Made Active in Reports: 11/03/2015

Number of Days to Update: 53

Source: Environmental Protection Agency

Telephone: 703-603-0695 Last EDR Contact: 05/25/2016

Next Scheduled EDR Contact: 09/12/2016

Data Release Frequency: Varies

Federal ERNS list

ERNS: Emergency Response Notification System

Emergency Response Notification System. ERNS records and stores information on reported releases of oil and hazardous substances.

Date of Government Version: 03/28/2016

Date Data Arrived at EDR: 03/30/2016 Date Made Active in Reports: 05/20/2016

Number of Days to Update: 51

Source: National Response Center, United States Coast Guard

Telephone: 202-267-2180 Last EDR Contact: 06/28/2016

Next Scheduled EDR Contact: 10/10/2016 Data Release Frequency: Annually

State- and tribal - equivalent NPL

RESPONSE: State Response Sites

Identifies confirmed release sites where DTSC is involved in remediation, either in a lead or oversight capacity.

These confirmed release sites are generally high-priority and high potential risk.

Date of Government Version: 05/02/2016 Date Data Arrived at EDR: 05/04/2016 Date Made Active in Reports: 06/21/2016

Number of Days to Update: 48

Source: Department of Toxic Substances Control

Telephone: 916-323-3400 Last EDR Contact: 08/02/2016

Next Scheduled EDR Contact: 11/14/2016 Data Release Frequency: Quarterly

State- and tribal - equivalent CERCLIS

ENVIROSTOR: EnviroStor Database

The Department of Toxic Substances Control's (DTSC's) Site Mitigation and Brownfields Reuse Program's (SMBRP's) EnviroStor database identifes sites that have known contamination or sites for which there may be reasons to investigate further. The database includes the following site types: Federal Superfund sites (National Priorities List (NPL)); State Response, including Military Facilities and State Superfund; Voluntary Cleanup; and School sites. EnviroStor provides similar information to the information that was available in CalSites, and provides additional site information, including, but not limited to, identification of formerly-contaminated properties that have been released for reuse, properties where environmental deed restrictions have been recorded to prevent inappropriate land uses, and risk characterization information that is used to assess potential impacts to public health and the environment at contaminated sites.

Date of Government Version: 05/02/2016 Date Data Arrived at EDR: 05/04/2016 Date Made Active in Reports: 06/21/2016

Number of Days to Update: 48

Source: Department of Toxic Substances Control

Telephone: 916-323-3400 Last EDR Contact: 08/02/2016

Next Scheduled EDR Contact: 11/14/2016 Data Release Frequency: Quarterly

State and tribal landfill and/or solid waste disposal site lists

SWF/LF (SWIS): Solid Waste Information System

Active, Closed and Inactive Landfills. SWF/LF records typically contain an inventory of solid waste disposal facilities or landfills. These may be active or inactive facilities or open dumps that failed to meet RCRA Section 4004 criteria for solid waste landfills or disposal sites.

Date of Government Version: 05/16/2016 Date Data Arrived at EDR: 05/18/2016 Date Made Active in Reports: 06/21/2016

Number of Days to Update: 34

Source: Department of Resources Recycling and Recovery

Telephone: 916-341-6320 Last EDR Contact: 08/16/2016

Next Scheduled EDR Contact: 11/28/2016 Data Release Frequency: Quarterly

State and tribal leaking storage tank lists

LUST REG 5: Leaking Underground Storage Tank Database

Leaking Underground Storage Tank locations. Alameda, Alpine, Amador, Butte, Colusa, Contra Costa, Calveras, El Dorado, Fresno, Glenn, Kern, Kings, Lake, Lassen, Madera, Mariposa, Merced, Modoc, Napa, Nevada, Placer, Plumas, Sacramento, San Joaquin, Shasta, Solano, Stanislaus, Sutter, Tehama, Tulare, Tuolumne, Yolo, Yuba counties.

Date of Government Version: 07/01/2008 Date Data Arrived at EDR: 07/22/2008 Date Made Active in Reports: 07/31/2008

Number of Days to Update: 9

Source: California Regional Water Quality Control Board Central Valley Region (5)

Telephone: 916-464-4834 Last EDR Contact: 07/01/2011

Next Scheduled EDR Contact: 10/17/2011 Data Release Frequency: No Update Planned

LUST REG 9: Leaking Underground Storage Tank Report

Orange, Riverside, San Diego counties. For more current information, please refer to the State Water Resources Control Board's LUST database.

Date of Government Version: 03/01/2001 Date Data Arrived at EDR: 04/23/2001 Date Made Active in Reports: 05/21/2001

Number of Days to Update: 28

Source: California Regional Water Quality Control Board San Diego Region (9)

Telephone: 858-637-5595 Last EDR Contact: 09/26/2011

Next Scheduled EDR Contact: 01/09/2012 Data Release Frequency: No Update Planned

LUST REG 8: Leaking Underground Storage Tanks

California Regional Water Quality Control Board Santa Ana Region (8). For more current information, please refer to the State Water Resources Control Board's LUST database.

Date of Government Version: 02/14/2005 Date Data Arrived at EDR: 02/15/2005 Date Made Active in Reports: 03/28/2005

Number of Days to Update: 41

Source: California Regional Water Quality Control Board Santa Ana Region (8)

Telephone: 909-782-4496 Last EDR Contact: 08/15/2011

Next Scheduled EDR Contact: 11/28/2011 Data Release Frequency: Varies

LUST REG 7: Leaking Underground Storage Tank Case Listing

Leaking Underground Storage Tank locations. Imperial, Riverside, San Diego, Santa Barbara counties.

Date of Government Version: 02/26/2004 Date Data Arrived at EDR: 02/26/2004 Date Made Active in Reports: 03/24/2004

Number of Days to Update: 27

Source: California Regional Water Quality Control Board Colorado River Basin Region (7)

Telephone: 760-776-8943 Last EDR Contact: 08/01/2011

Next Scheduled EDR Contact: 11/14/2011 Data Release Frequency: No Update Planned

LUST REG 6V: Leaking Underground Storage Tank Case Listing

Leaking Underground Storage Tank locations. Inyo, Kern, Los Angeles, Mono, San Bernardino counties.

Date of Government Version: 06/07/2005 Date Data Arrived at EDR: 06/07/2005 Date Made Active in Reports: 06/29/2005

Number of Days to Update: 22

Source: California Regional Water Quality Control Board Victorville Branch Office (6)

Telephone: 760-241-7365 Last EDR Contact: 09/12/2011

Next Scheduled EDR Contact: 12/26/2011 Data Release Frequency: No Update Planned

LUST REG 6L: Leaking Underground Storage Tank Case Listing

For more current information, please refer to the State Water Resources Control Board's LUST database.

Date of Government Version: 09/09/2003 Date Data Arrived at EDR: 09/10/2003 Date Made Active in Reports: 10/07/2003

Number of Days to Update: 27

Source: California Regional Water Quality Control Board Lahontan Region (6)

Telephone: 530-542-5572 Last EDR Contact: 09/12/2011

Next Scheduled EDR Contact: 12/26/2011 Data Release Frequency: No Update Planned

LUST: Geotracker's Leaking Underground Fuel Tank Report

Leaking Underground Storage Tank Incident Reports. LUST records contain an inventory of reported leaking underground storage tank incidents. Not all states maintain these records, and the information stored varies by state. For more information on a particular leaking underground storage tank sites, please contact the appropriate regulatory agency.

Date of Government Version: 06/13/2016 Date Data Arrived at EDR: 06/14/2016 Date Made Active in Reports: 08/09/2016

Number of Days to Update: 56

Source: State Water Resources Control Board

Telephone: see region list Last EDR Contact: 06/14/2016

Next Scheduled EDR Contact: 09/26/2016 Data Release Frequency: Quarterly

LUST REG 4: Underground Storage Tank Leak List

Los Angeles, Ventura counties. For more current information, please refer to the State Water Resources Control

Board's LUST database.

Date of Government Version: 09/07/2004 Date Data Arrived at EDR: 09/07/2004 Date Made Active in Reports: 10/12/2004

Number of Days to Update: 35

Source: California Regional Water Quality Control Board Los Angeles Region (4)

Telephone: 213-576-6710 Last EDR Contact: 09/06/2011

Next Scheduled EDR Contact: 12/19/2011
Data Release Frequency: No Update Planned

LUST REG 3: Leaking Underground Storage Tank Database

Leaking Underground Storage Tank locations. Monterey, San Benito, San Luis Obispo, Santa Barbara, Santa Cruz counties.

Date of Government Version: 05/19/2003 Date Data Arrived at EDR: 05/19/2003 Date Made Active in Reports: 06/02/2003

Number of Days to Update: 14

Source: California Regional Water Quality Control Board Central Coast Region (3)

Telephone: 805-542-4786 Last EDR Contact: 07/18/2011

Next Scheduled EDR Contact: 10/31/2011 Data Release Frequency: No Update Planned

LUST REG 2: Fuel Leak List

Leaking Underground Storage Tank locations. Alameda, Contra Costa, Marin, Napa, San Francisco, San Mateo, Santa

Clara, Solano, Sonoma counties.

Date of Government Version: 09/30/2004 Date Data Arrived at EDR: 10/20/2004 Date Made Active in Reports: 11/19/2004

Number of Days to Update: 30

Source: California Regional Water Quality Control Board San Francisco Bay Region (2)

Telephone: 510-622-2433 Last EDR Contact: 09/19/2011

Next Scheduled EDR Contact: 01/02/2012 Data Release Frequency: Quarterly

LUST REG 1: Active Toxic Site Investigation

Del Norte, Humboldt, Lake, Mendocino, Modoc, Siskiyou, Sonoma, Trinity counties. For more current information,

please refer to the State Water Resources Control Board's LUST database.

Date of Government Version: 02/01/2001 Date Data Arrived at EDR: 02/28/2001 Date Made Active in Reports: 03/29/2001

Number of Days to Update: 29

Source: California Regional Water Quality Control Board North Coast (1)

Telephone: 707-570-3769 Last EDR Contact: 08/01/2011

Next Scheduled EDR Contact: 11/14/2011 Data Release Frequency: No Update Planned

INDIAN LUST R6: Leaking Underground Storage Tanks on Indian Land

LUSTs on Indian land in New Mexico and Oklahoma.

Date of Government Version: 12/11/2015 Date Data Arrived at EDR: 02/19/2016 Date Made Active in Reports: 06/03/2016

Number of Days to Update: 105

Source: EPA Region 6 Telephone: 214-665-6597 Last EDR Contact: 07/27/2016

Next Scheduled EDR Contact: 11/07/2016 Data Release Frequency: Varies

INDIAN LUST R7: Leaking Underground Storage Tanks on Indian Land

LUSTs on Indian land in Iowa, Kansas, and Nebraska

Date of Government Version: 10/09/2015 Date Data Arrived at EDR: 02/12/2016 Date Made Active in Reports: 06/03/2016

Number of Days to Update: 112

Source: EPA Region 7 Telephone: 913-551-7003 Last EDR Contact: 07/27/2016

Next Scheduled EDR Contact: 11/07/2016 Data Release Frequency: Varies

INDIAN LUST R8: Leaking Underground Storage Tanks on Indian Land

LUSTs on Indian land in Colorado, Montana, North Dakota, South Dakota, Utah and Wyoming.

Date of Government Version: 10/13/2015 Date Data Arrived at EDR: 10/23/2015 Date Made Active in Reports: 02/18/2016

Number of Days to Update: 118

Source: EPA Region 8 Telephone: 303-312-6271 Last EDR Contact: 07/27/2016

Next Scheduled EDR Contact: 11/07/2016 Data Release Frequency: Quarterly

INDIAN LUST R9: Leaking Underground Storage Tanks on Indian Land LUSTs on Indian land in Arizona, California, New Mexico and Nevada

Date of Government Version: 02/25/2016 Date Data Arrived at EDR: 04/27/2016 Date Made Active in Reports: 06/03/2016

Number of Days to Update: 37

Source: Environmental Protection Agency

Telephone: 415-972-3372 Last EDR Contact: 07/27/2016

Next Scheduled EDR Contact: 11/07/2016 Data Release Frequency: Quarterly

INDIAN LUST R10: Leaking Underground Storage Tanks on Indian Land LUSTs on Indian land in Alaska, Idaho, Oregon and Washington.

Date of Government Version: 01/07/2016 Date Data Arrived at EDR: 01/08/2016 Date Made Active in Reports: 02/18/2016

Number of Days to Update: 41

Source: EPA Region 10 Telephone: 206-553-2857 Last EDR Contact: 07/27/2016

Next Scheduled EDR Contact: 11/07/2016 Data Release Frequency: Quarterly

INDIAN LUST R1: Leaking Underground Storage Tanks on Indian Land A listing of leaking underground storage tank locations on Indian Land.

Date of Government Version: 10/27/2015 Date Data Arrived at EDR: 10/29/2015 Date Made Active in Reports: 01/04/2016

Number of Days to Update: 67

Source: EPA Region 1 Telephone: 617-918-1313 Last EDR Contact: 07/29/2016

Next Scheduled EDR Contact: 11/07/2016 Data Release Frequency: Varies

INDIAN LUST R5: Leaking Underground Storage Tanks on Indian Land

Leaking underground storage tanks located on Indian Land in Michigan, Minnesota and Wisconsin.

Date of Government Version: 02/17/2016 Date Data Arrived at EDR: 04/27/2016 Date Made Active in Reports: 06/03/2016

Number of Days to Update: 37

Source: EPA, Region 5 Telephone: 312-886-7439 Last EDR Contact: 07/27/2016

Next Scheduled EDR Contact: 11/07/2016 Data Release Frequency: Varies

INDIAN LUST R4: Leaking Underground Storage Tanks on Indian Land LUSTs on Indian land in Florida, Mississippi and North Carolina.

Date of Government Version: 02/05/2016 Date Data Arrived at EDR: 04/29/2016 Date Made Active in Reports: 06/03/2016

Number of Days to Update: 35

Source: EPA Region 4 Telephone: 404-562-8677 Last EDR Contact: 07/26/2016

Next Scheduled EDR Contact: 11/07/2016 Data Release Frequency: Semi-Annually

SLIC: Statewide SLIC Cases

The SLIC (Spills, Leaks, Investigations and Cleanup) program is designed to protect and restore water quality from spills, leaks, and similar discharges.

Date of Government Version: 06/13/2016 Date Data Arrived at EDR: 06/14/2016 Date Made Active in Reports: 08/09/2016

Number of Days to Update: 56

Source: State Water Resources Control Board

Telephone: 866-480-1028 Last EDR Contact: 06/14/2016

Next Scheduled EDR Contact: 09/26/2016

Data Release Frequency: Varies

SLIC REG 1: Active Toxic Site Investigations

The SLIC (Spills, Leaks, Investigations and Cleanup) program is designed to protect and restore water quality

from spills, leaks, and similar discharges.

Date of Government Version: 04/03/2003 Date Data Arrived at EDR: 04/07/2003 Date Made Active in Reports: 04/25/2003

Number of Days to Update: 18

Source: California Regional Water Quality Control Board, North Coast Region (1)

Telephone: 707-576-2220 Last EDR Contact: 08/01/2011

Next Scheduled EDR Contact: 11/14/2011 Data Release Frequency: No Update Planned

SLIC REG 2: Spills, Leaks, Investigation & Cleanup Cost Recovery Listing

The SLIC (Spills, Leaks, Investigations and Cleanup) program is designed to protect and restore water quality

from spills, leaks, and similar discharges.

Date of Government Version: 09/30/2004 Date Data Arrived at EDR: 10/20/2004 Date Made Active in Reports: 11/19/2004

Number of Days to Update: 30

Source: Regional Water Quality Control Board San Francisco Bay Region (2)

Telephone: 510-286-0457 Last EDR Contact: 09/19/2011

Next Scheduled EDR Contact: 01/02/2012 Data Release Frequency: Quarterly

SLIC REG 3: Spills, Leaks, Investigation & Cleanup Cost Recovery Listing

The SLIC (Spills, Leaks, Investigations and Cleanup) program is designed to protect and restore water quality

from spills, leaks, and similar discharges.

Date of Government Version: 05/18/2006 Date Data Arrived at EDR: 05/18/2006 Date Made Active in Reports: 06/15/2006

Number of Days to Update: 28

Source: California Regional Water Quality Control Board Central Coast Region (3)

Telephone: 805-549-3147 Last EDR Contact: 07/18/2011

Next Scheduled EDR Contact: 10/31/2011 Data Release Frequency: Semi-Annually

SLIC REG 4: Spills, Leaks, Investigation & Cleanup Cost Recovery Listing

The SLIC (Spills, Leaks, Investigations and Cleanup) program is designed to protect and restore water quality

from spills, leaks, and similar discharges.

Date of Government Version: 11/17/2004 Date Data Arrived at EDR: 11/18/2004 Date Made Active in Reports: 01/04/2005

Number of Days to Update: 47

Source: Region Water Quality Control Board Los Angeles Region (4)

Telephone: 213-576-6600 Last EDR Contact: 07/01/2011

Next Scheduled EDR Contact: 10/17/2011

Data Release Frequency: Varies

SLIC REG 5: Spills, Leaks, Investigation & Cleanup Cost Recovery Listing

The SLIC (Spills, Leaks, Investigations and Cleanup) program is designed to protect and restore water quality

from spills, leaks, and similar discharges.

Date of Government Version: 04/01/2005 Date Data Arrived at EDR: 04/05/2005 Date Made Active in Reports: 04/21/2005

Number of Days to Update: 16

Source: Regional Water Quality Control Board Central Valley Region (5)

Telephone: 916-464-3291 Last EDR Contact: 09/12/2011

Next Scheduled EDR Contact: 12/26/2011 Data Release Frequency: Semi-Annually

SLIC REG 6V: Spills, Leaks, Investigation & Cleanup Cost Recovery Listing

The SLIC (Spills, Leaks, Investigations and Cleanup) program is designed to protect and restore water quality

from spills, leaks, and similar discharges.

Date of Government Version: 05/24/2005 Date Data Arrived at EDR: 05/25/2005 Date Made Active in Reports: 06/16/2005

Number of Days to Update: 22

Source: Regional Water Quality Control Board, Victorville Branch

Telephone: 619-241-6583 Last EDR Contact: 08/15/2011

Next Scheduled EDR Contact: 11/28/2011 Data Release Frequency: Semi-Annually

SLIC REG 6L: SLIC Sites

The SLIC (Spills, Leaks, Investigations and Cleanup) program is designed to protect and restore water quality

from spills, leaks, and similar discharges.

Date of Government Version: 09/07/2004 Date Data Arrived at EDR: 09/07/2004 Date Made Active in Reports: 10/12/2004

Number of Days to Update: 35

Source: California Regional Water Quality Control Board, Lahontan Region

Telephone: 530-542-5574 Last EDR Contact: 08/15/2011

Next Scheduled EDR Contact: 11/28/2011 Data Release Frequency: No Update Planned

SLIC REG 7: SLIC List

The SLIC (Spills, Leaks, Investigations and Cleanup) program is designed to protect and restore water quality

from spills, leaks, and similar discharges.

Date of Government Version: 11/24/2004 Date Data Arrived at EDR: 11/29/2004 Date Made Active in Reports: 01/04/2005

Number of Days to Update: 36

Source: California Regional Quality Control Board, Colorado River Basin Region

Telephone: 760-346-7491 Last EDR Contact: 08/01/2011

Next Scheduled EDR Contact: 11/14/2011 Data Release Frequency: No Update Planned

SLIC REG 8: Spills, Leaks, Investigation & Cleanup Cost Recovery Listing

The SLIC (Spills, Leaks, Investigations and Cleanup) program is designed to protect and restore water quality

from spills, leaks, and similar discharges.

Date of Government Version: 04/03/2008 Date Data Arrived at EDR: 04/03/2008 Date Made Active in Reports: 04/14/2008

Number of Days to Update: 11

Source: California Region Water Quality Control Board Santa Ana Region (8)

Telephone: 951-782-3298 Last EDR Contact: 09/12/2011

Next Scheduled EDR Contact: 12/26/2011 Data Release Frequency: Semi-Annually

SLIC REG 9: Spills, Leaks, Investigation & Cleanup Cost Recovery Listing

The SLIC (Spills, Leaks, Investigations and Cleanup) program is designed to protect and restore water quality

from spills, leaks, and similar discharges.

Date of Government Version: 09/10/2007 Date Data Arrived at EDR: 09/11/2007 Date Made Active in Reports: 09/28/2007

Number of Days to Update: 17

Source: California Regional Water Quality Control Board San Diego Region (9)

Telephone: 858-467-2980 Last EDR Contact: 08/08/2011

Next Scheduled EDR Contact: 11/21/2011 Data Release Frequency: Annually

State and tribal registered storage tank lists

FEMA UST: Underground Storage Tank Listing

A listing of all FEMA owned underground storage tanks.

Date of Government Version: 01/01/2010 Date Data Arrived at EDR: 02/16/2010 Date Made Active in Reports: 04/12/2010

Number of Days to Update: 55

Source: FEMA

Telephone: 202-646-5797 Last EDR Contact: 07/07/2016

Next Scheduled EDR Contact: 10/24/2016 Data Release Frequency: Varies

UST: Active UST Facilities

Active UST facilities gathered from the local regulatory agencies

Date of Government Version: 06/13/2016 Date Data Arrived at EDR: 06/14/2016 Date Made Active in Reports: 08/08/2016

Number of Days to Update: 55

Source: SWRCB Telephone: 916-341-5851 Last EDR Contact: 06/14/2016

Next Scheduled EDR Contact: 09/26/2016 Data Release Frequency: Semi-Annually

AST: Aboveground Petroleum Storage Tank Facilities

A listing of aboveground storage tank petroleum storage tank locations.

Date of Government Version: 08/01/2009 Date Data Arrived at EDR: 09/10/2009 Date Made Active in Reports: 10/01/2009

Number of Days to Update: 21

Source: California Environmental Protection Agency

Telephone: 916-327-5092 Last EDR Contact: 07/07/2016

Next Scheduled EDR Contact: 10/10/2016 Data Release Frequency: Quarterly

INDIAN UST R10: Underground Storage Tanks on Indian Land

The Indian Underground Storage Tank (UST) database provides information about underground storage tanks on Indian land in EPA Region 10 (Alaska, Idaho, Oregon, Washington, and Tribal Nations).

Date of Government Version: 01/07/2016 Date Data Arrived at EDR: 01/08/2016 Date Made Active in Reports: 02/18/2016

Number of Days to Update: 41

Source: EPA Region 10 Telephone: 206-553-2857 Last EDR Contact: 07/27/2016

Next Scheduled EDR Contact: 11/07/2016
Data Release Frequency: Quarterly

INDIAN UST R9: Underground Storage Tanks on Indian Land

The Indian Underground Storage Tank (UST) database provides information about underground storage tanks on Indian land in EPA Region 9 (Arizona, California, Hawaii, Nevada, the Pacific Islands, and Tribal Nations).

Date of Government Version: 02/25/2016 Date Data Arrived at EDR: 04/27/2016 Date Made Active in Reports: 06/03/2016

Number of Days to Update: 37

Source: EPA Region 9 Telephone: 415-972-3368 Last EDR Contact: 07/27/2016

Next Scheduled EDR Contact: 11/07/2016 Data Release Frequency: Quarterly

INDIAN UST R8: Underground Storage Tanks on Indian Land

The Indian Underground Storage Tank (UST) database provides information about underground storage tanks on Indian land in EPA Region 8 (Colorado, Montana, North Dakota, South Dakota, Utah, Wyoming and 27 Tribal Nations).

Date of Government Version: 01/26/2016 Date Data Arrived at EDR: 02/05/2016 Date Made Active in Reports: 06/03/2016

Number of Days to Update: 119

Source: EPA Region 8 Telephone: 303-312-6137 Last EDR Contact: 07/27/2016

Next Scheduled EDR Contact: 11/07/2016 Data Release Frequency: Quarterly

INDIAN UST R7: Underground Storage Tanks on Indian Land

The Indian Underground Storage Tank (UST) database provides information about underground storage tanks on Indian land in EPA Region 7 (Iowa, Kansas, Missouri, Nebraska, and 9 Tribal Nations).

Date of Government Version: 09/23/2014 Date Data Arrived at EDR: 11/25/2014 Date Made Active in Reports: 01/29/2015

Number of Days to Update: 65

Source: EPA Region 7 Telephone: 913-551-7003 Last EDR Contact: 07/27/2016

Next Scheduled EDR Contact: 11/07/2016 Data Release Frequency: Varies

INDIAN UST R1: Underground Storage Tanks on Indian Land

The Indian Underground Storage Tank (UST) database provides information about underground storage tanks on Indian land in EPA Region 1 (Connecticut, Maine, Massachusetts, New Hampshire, Rhode Island, Vermont and ten Tribal Nations).

Date of Government Version: 10/20/2015 Date Data Arrived at EDR: 10/29/2015 Date Made Active in Reports: 01/04/2016

Number of Days to Update: 67

Source: EPA, Region 1 Telephone: 617-918-1313 Last EDR Contact: 07/29/2016

Next Scheduled EDR Contact: 11/07/2016

Data Release Frequency: Varies

INDIAN UST R4: Underground Storage Tanks on Indian Land

The Indian Underground Storage Tank (UST) database provides information about underground storage tanks on Indian land in EPA Region 4 (Alabama, Florida, Georgia, Kentucky, Mississippi, North Carolina, South Carolina, Tennessee and Tribal Nations)

Date of Government Version: 02/05/2016 Date Data Arrived at EDR: 04/29/2016 Date Made Active in Reports: 06/03/2016

Number of Days to Update: 35

Source: EPA Region 4 Telephone: 404-562-9424 Last EDR Contact: 07/26/2016

Next Scheduled EDR Contact: 11/07/2016 Data Release Frequency: Semi-Annually

INDIAN UST R5: Underground Storage Tanks on Indian Land

The Indian Underground Storage Tank (UST) database provides information about underground storage tanks on Indian land in EPA Region 5 (Michigan, Minnesota and Wisconsin and Tribal Nations).

Date of Government Version: 11/05/2015 Date Data Arrived at EDR: 11/13/2015 Date Made Active in Reports: 01/04/2016

Number of Days to Update: 52

Source: EPA Region 5 Telephone: 312-886-6136 Last EDR Contact: 07/27/2016

Next Scheduled EDR Contact: 11/07/2016 Data Release Frequency: Varies

INDIAN UST R6: Underground Storage Tanks on Indian Land

The Indian Underground Storage Tank (UST) database provides information about underground storage tanks on Indian land in EPA Region 6 (Louisiana, Arkansas, Oklahoma, New Mexico, Texas and 65 Tribes).

Date of Government Version: 12/03/2015 Date Data Arrived at EDR: 02/04/2016 Date Made Active in Reports: 06/03/2016

Number of Days to Update: 120

Source: EPA Region 6 Telephone: 214-665-7591 Last EDR Contact: 07/27/2016

Next Scheduled EDR Contact: 11/07/2016 Data Release Frequency: Semi-Annually

State and tribal voluntary cleanup sites

INDIAN VCP R7: Voluntary Cleanup Priority Lisitng

A listing of voluntary cleanup priority sites located on Indian Land located in Region 7.

Date of Government Version: 03/20/2008 Date Data Arrived at EDR: 04/22/2008 Date Made Active in Reports: 05/19/2008

Number of Days to Update: 27

Source: EPA, Region 7 Telephone: 913-551-7365 Last EDR Contact: 04/20/2009

Next Scheduled EDR Contact: 07/20/2009

Data Release Frequency: Varies

INDIAN VCP R1: Voluntary Cleanup Priority Listing

A listing of voluntary cleanup priority sites located on Indian Land located in Region 1.

Date of Government Version: 07/27/2015 Date Data Arrived at EDR: 09/29/2015 Date Made Active in Reports: 02/18/2016

Number of Days to Update: 142

Source: EPA, Region 1 Telephone: 617-918-1102 Last EDR Contact: 07/01/2016

Next Scheduled EDR Contact: 10/10/2016 Data Release Frequency: Varies

VCP: Voluntary Cleanup Program Properties

Contains low threat level properties with either confirmed or unconfirmed releases and the project proponents have request that DTSC oversee investigation and/or cleanup activities and have agreed to provide coverage for DTSC's costs.

Date of Government Version: 05/02/2016 Date Data Arrived at EDR: 05/04/2016 Date Made Active in Reports: 06/21/2016

Number of Days to Update: 48

Source: Department of Toxic Substances Control

Telephone: 916-323-3400 Last EDR Contact: 08/02/2016

Next Scheduled EDR Contact: 11/14/2016 Data Release Frequency: Quarterly

State and tribal Brownfields sites

BROWNFIELDS: Considered Brownfieds Sites Listing

A listing of sites the SWRCB considers to be Brownfields since these are sites have come to them through the MOA

Date of Government Version: 02/29/2016 Date Data Arrived at EDR: 03/07/2016 Date Made Active in Reports: 05/04/2016

Number of Days to Update: 58

Source: State Water Resources Control Board

Telephone: 916-323-7905 Last EDR Contact: 06/15/2016

Next Scheduled EDR Contact: 09/19/2016 Data Release Frequency: Varies

ADDITIONAL ENVIRONMENTAL RECORDS

Local Brownfield lists

US BROWNFIELDS: A Listing of Brownfields Sites

Brownfields are real property, the expansion, redevelopment, or reuse of which may be complicated by the presence or potential presence of a hazardous substance, pollutant, or contaminant. Cleaning up and reinvesting in these properties takes development pressures off of undeveloped, open land, and both improves and protects the environment. Assessment, Cleanup and Redevelopment Exchange System (ACRES) stores information reported by EPA Brownfields grant recipients on brownfields properties assessed or cleaned up with grant funding as well as information on Targeted Brownfields Assessments performed by EPA Regions. A listing of ACRES Brownfield sites is obtained from Cleanups in My Community. Cleanups in My Community provides information on Brownfields properties for which information is reported back to EPA, as well as areas served by Brownfields grant programs.

Date of Government Version: 03/21/2016 Date Data Arrived at EDR: 03/22/2016 Date Made Active in Reports: 07/13/2016

Number of Days to Update: 113

Source: Environmental Protection Agency

Telephone: 202-566-2777 Last EDR Contact: 06/22/2016

Next Scheduled EDR Contact: 10/03/2016 Data Release Frequency: Semi-Annually

Local Lists of Landfill / Solid Waste Disposal Sites

WMUDS/SWAT: Waste Management Unit Database

Waste Management Unit Database System. WMUDS is used by the State Water Resources Control Board staff and the Regional Water Quality Control Boards for program tracking and inventory of waste management units. WMUDS is composed of the following databases: Facility Information, Scheduled Inspections Information, Waste Management Unit Information, SWAT Program Information, SWAT Report Summary Information, SWAT Report Summary Data, Chapter 15 (formerly Subchapter 15) Information, Chapter 15 Monitoring Parameters, TPCA Program Information, RCRA Program Information, Closure Information, and Interested Parties Information.

Date of Government Version: 04/01/2000 Date Data Arrived at EDR: 04/10/2000 Date Made Active in Reports: 05/10/2000

Number of Days to Update: 30

Source: State Water Resources Control Board

Telephone: 916-227-4448 Last EDR Contact: 08/03/2016

Next Scheduled EDR Contact: 11/21/2016 Data Release Frequency: No Update Planned

SWRCY: Recycler Database

A listing of recycling facilities in California.

Date of Government Version: 06/13/2016 Date Data Arrived at EDR: 06/14/2016 Date Made Active in Reports: 08/09/2016

Number of Days to Update: 56

Source: Department of Conservation Telephone: 916-323-3836 Last EDR Contact: 06/14/2016

Next Scheduled EDR Contact: 09/26/2016 Data Release Frequency: Quarterly

HAULERS: Registered Waste Tire Haulers Listing A listing of registered waste tire haulers.

Date of Government Version: 06/16/2016 Date Data Arrived at EDR: 06/16/2016 Date Made Active in Reports: 08/09/2016

Number of Days to Update: 54

Source: Integrated Waste Management Board

Telephone: 916-341-6422 Last EDR Contact: 08/10/2016

Next Scheduled EDR Contact: 11/28/2016 Data Release Frequency: Varies

INDIAN ODI: Report on the Status of Open Dumps on Indian Lands

Location of open dumps on Indian land.

Date of Government Version: 12/31/1998 Date Data Arrived at EDR: 12/03/2007 Date Made Active in Reports: 01/24/2008

Number of Days to Update: 52

Source: Environmental Protection Agency

Telephone: 703-308-8245 Last EDR Contact: 08/05/2016

Next Scheduled EDR Contact: 11/14/2016 Data Release Frequency: Varies

ODI: Open Dump Inventory

An open dump is defined as a disposal facility that does not comply with one or more of the Part 257 or Part 258

Subtitle D Criteria.

Date of Government Version: 06/30/1985 Date Data Arrived at EDR: 08/09/2004 Date Made Active in Reports: 09/17/2004

Number of Days to Update: 39

Source: Environmental Protection Agency

Telephone: 800-424-9346 Last EDR Contact: 06/09/2004 Next Scheduled EDR Contact: N/A

Data Release Frequency: No Update Planned

DEBRIS REGION 9: Torres Martinez Reservation Illegal Dump Site Locations

A listing of illegal dump sites location on the Torres Martinez Indian Reservation located in eastern Riverside

County and northern Imperial County, California.

Date of Government Version: 01/12/2009 Date Data Arrived at EDR: 05/07/2009 Date Made Active in Reports: 09/21/2009

Number of Days to Update: 137

Source: EPA, Region 9 Telephone: 415-947-4219 Last EDR Contact: 07/20/2016

Next Scheduled EDR Contact: 10/07/2016

Data Release Frequency: No Update Planned

Local Lists of Hazardous waste / Contaminated Sites

US HIST CDL: National Clandestine Laboratory Register

A listing of clandestine drug lab locations that have been removed from the DEAs National Clandestine Laboratory Register.

Date of Government Version: 05/04/2016 Date Data Arrived at EDR: 06/03/2016 Date Made Active in Reports: 07/13/2016

Number of Days to Update: 40

Source: Drug Enforcement Administration

Telephone: 202-307-1000 Last EDR Contact: 05/31/2016

Next Scheduled EDR Contact: 06/13/2016
Data Release Frequency: No Update Planned

HIST CAL-SITES: Calsites Database

The Calsites database contains potential or confirmed hazardous substance release properties. In 1996, California EPA reevaluated and significantly reduced the number of sites in the Calsites database. No longer updated by the state agency. It has been replaced by ENVIROSTOR.

Date of Government Version: 08/08/2005 Date Data Arrived at EDR: 08/03/2006 Date Made Active in Reports: 08/24/2006

Number of Days to Update: 21

Source: Department of Toxic Substance Control

Telephone: 916-323-3400 Last EDR Contact: 02/23/2009

Next Scheduled EDR Contact: 05/25/2009 Data Release Frequency: No Update Planned

SCH: School Property Evaluation Program

This category contains proposed and existing school sites that are being evaluated by DTSC for possible hazardous materials contamination. In some cases, these properties may be listed in the CalSites category depending on the level of threat to public health and safety or the environment they pose.

Date of Government Version: 05/02/2016 Date Data Arrived at EDR: 05/04/2016 Date Made Active in Reports: 06/21/2016

Number of Days to Update: 48

Source: Department of Toxic Substances Control

Telephone: 916-323-3400 Last EDR Contact: 08/02/2016

Next Scheduled EDR Contact: 11/14/2016 Data Release Frequency: Quarterly

CDL: Clandestine Drug Labs

A listing of drug lab locations. Listing of a location in this database does not indicate that any illegal drug lab materials were or were not present there, and does not constitute a determination that the location either requires or does not require additional cleanup work.

Date of Government Version: 12/31/2015 Date Data Arrived at EDR: 05/10/2016 Date Made Active in Reports: 06/17/2016

Number of Days to Update: 38

Source: Department of Toxic Substances Control

Telephone: 916-255-6504 Last EDR Contact: 08/15/2016

Next Scheduled EDR Contact: 10/24/2016 Data Release Frequency: Varies

TOXIC PITS: Toxic Pits Cleanup Act Sites

Toxic PITS Cleanup Act Sites. TOXIC PITS identifies sites suspected of containing hazardous substances where cleanup

has not yet been completed.

Date of Government Version: 07/01/1995 Date Data Arrived at EDR: 08/30/1995 Date Made Active in Reports: 09/26/1995

Number of Days to Update: 27

Source: State Water Resources Control Board

Telephone: 916-227-4364 Last EDR Contact: 01/26/2009

Next Scheduled EDR Contact: 04/27/2009 Data Release Frequency: No Update Planned

US CDL: Clandestine Drug Labs

A listing of clandestine drug lab locations. The U.S. Department of Justice ("the Department") provides this web site as a public service. It contains addresses of some locations where law enforcement agencies reported they found chemicals or other items that indicated the presence of either clandestine drug laboratories or dumpsites. In most cases, the source of the entries is not the Department, and the Department has not verified the entry and does not guarantee its accuracy. Members of the public must verify the accuracy of all entries by, for example, contacting local law enforcement and local health departments.

Date of Government Version: 05/04/2016 Date Data Arrived at EDR: 06/03/2016 Date Made Active in Reports: 07/13/2016

Number of Days to Update: 40

Source: Drug Enforcement Administration

Telephone: 202-307-1000 Last EDR Contact: 05/31/2016

Next Scheduled EDR Contact: 09/12/2016 Data Release Frequency: Quarterly

Local Lists of Registered Storage Tanks

SWEEPS UST: SWEEPS UST Listing

Statewide Environmental Evaluation and Planning System. This underground storage tank listing was updated and maintained by a company contacted by the SWRCB in the early 1990's. The listing is no longer updated or maintained. The local agency is the contact for more information on a site on the SWEEPS list.

Date of Government Version: 06/01/1994 Date Data Arrived at EDR: 07/07/2005 Date Made Active in Reports: 08/11/2005

Number of Days to Update: 35

Source: State Water Resources Control Board

Telephone: N/A

Last EDR Contact: 06/03/2005 Next Scheduled EDR Contact: N/A

Data Release Frequency: No Update Planned

UST MENDOCINO: Mendocino County UST Database

A listing of underground storage tank locations in Mendocino County.

Date of Government Version: 06/07/2016 Date Data Arrived at EDR: 06/09/2016 Date Made Active in Reports: 06/23/2016

Number of Days to Update: 14

Source: Department of Public Health Telephone: 707-463-4466

Last EDR Contact: 06/01/2016

Next Scheduled EDR Contact: 09/12/2016 Data Release Frequency: Annually

HIST UST: Hazardous Substance Storage Container Database

The Hazardous Substance Storage Container Database is a historical listing of UST sites. Refer to local/county source for current data.

Date of Government Version: 10/15/1990 Date Data Arrived at EDR: 01/25/1991 Date Made Active in Reports: 02/12/1991

Number of Days to Update: 18

Source: State Water Resources Control Board

Telephone: 916-341-5851 Last EDR Contact: 07/26/2001 Next Scheduled EDR Contact: N/A

Data Release Frequency: No Update Planned

CA FID UST: Facility Inventory Database

The Facility Inventory Database (FID) contains a historical listing of active and inactive underground storage tank locations from the State Water Resource Control Board. Refer to local/county source for current data.

Date of Government Version: 10/31/1994 Date Data Arrived at EDR: 09/05/1995 Date Made Active in Reports: 09/29/1995

Number of Days to Update: 24

Source: California Environmental Protection Agency

Telephone: 916-341-5851 Last EDR Contact: 12/28/1998 Next Scheduled EDR Contact: N/A

Data Release Frequency: No Update Planned

Local Land Records

LIENS: Environmental Liens Listing

A listing of property locations with environmental liens for California where DTSC is a lien holder.

Date of Government Version: 06/02/2016 Date Data Arrived at EDR: 06/07/2016 Date Made Active in Reports: 07/20/2016

Number of Days to Update: 43

Source: Department of Toxic Substances Control

Telephone: 916-323-3400 Last EDR Contact: 06/02/2016

Next Scheduled EDR Contact: 09/19/2016

Data Release Frequency: Varies

LIENS 2: CERCLA Lien Information

A Federal CERCLA ('Superfund') lien can exist by operation of law at any site or property at which EPA has spent Superfund monies. These monies are spent to investigate and address releases and threatened releases of contamination. CERCLIS provides information as to the identity of these sites and properties.

Date of Government Version: 02/18/2014 Date Data Arrived at EDR: 03/18/2014 Date Made Active in Reports: 04/24/2014

Number of Days to Update: 37

Source: Environmental Protection Agency

Telephone: 202-564-6023 Last EDR Contact: 07/29/2016

Next Scheduled EDR Contact: 11/07/2016

Data Release Frequency: Varies

DEED: Deed Restriction Listing

Site Mitigation and Brownfields Reuse Program Facility Sites with Deed Restrictions & Hazardous Waste Management Program Facility Sites with Deed / Land Use Restriction. The DTSC Site Mitigation and Brownfields Reuse Program (SMBRP) list includes sites cleaned up under the program's oversight and generally does not include current or former hazardous waste facilities that required a hazardous waste facility permit. The list represents deed restrictions that are active. Some sites have multiple deed restrictions. The DTSC Hazardous Waste Management Program (HWMP) has developed a list of current or former hazardous waste facilities that have a recorded land use restriction at the local county recorder's office. The land use restrictions on this list were required by the DTSC HWMP as a result of the presence of hazardous substances that remain on site after the facility (or part of the facility) has been closed or cleaned up. The types of land use restriction include deed notice, deed restriction, or a land use restriction that binds current and future owners.

Date of Government Version: 06/06/2016 Date Data Arrived at EDR: 06/07/2016 Date Made Active in Reports: 07/20/2016

Number of Days to Update: 43

Source: DTSC and SWRCB Telephone: 916-323-3400 Last EDR Contact: 06/07/2016

Next Scheduled EDR Contact: 09/19/2016 Data Release Frequency: Semi-Annually

Records of Emergency Release Reports

HMIRS: Hazardous Materials Information Reporting System

Hazardous Materials Incident Report System. HMIRS contains hazardous material spill incidents reported to DOT.

Date of Government Version: 06/24/2015 Date Data Arrived at EDR: 06/26/2015 Date Made Active in Reports: 09/02/2015

Number of Days to Update: 68

Source: U.S. Department of Transportation

Telephone: 202-366-4555 Last EDR Contact: 06/28/2016

Next Scheduled EDR Contact: 10/10/2016 Data Release Frequency: Annually

CHMIRS: California Hazardous Material Incident Report System

California Hazardous Material Incident Reporting System. CHMIRS contains information on reported hazardous material

incidents (accidental releases or spills).

Date of Government Version: 04/11/2016 Date Data Arrived at EDR: 04/27/2016 Date Made Active in Reports: 06/17/2016

Number of Days to Update: 51

Source: Office of Emergency Services

Telephone: 916-845-8400 Last EDR Contact: 07/26/2016

Next Scheduled EDR Contact: 11/07/2016

Data Release Frequency: Varies

LDS: Land Disposal Sites Listing

The Land Disposal program regulates of waste discharge to land for treatment, storage and disposal in waste management

units.

Date of Government Version: 06/13/2016 Date Data Arrived at EDR: 06/14/2016 Date Made Active in Reports: 08/09/2016

Number of Days to Update: 56

Source: State Water Quality Control Board

Telephone: 866-480-1028 Last EDR Contact: 06/14/2016

Next Scheduled EDR Contact: 09/26/2016 Data Release Frequency: Quarterly

MCS: Military Cleanup Sites Listing

The State Water Resources Control Board and nine Regional Water Quality Control Boards partner with the Department of Defense (DoD) through the Defense and State Memorandum of Agreement (DSMOA) to oversee the investigation and remediation of water quality issues at military facilities.

Date of Government Version: 06/13/2016 Date Data Arrived at EDR: 06/14/2016 Date Made Active in Reports: 08/09/2016

Number of Days to Update: 56

Source: State Water Resources Control Board

Telephone: 866-480-1028 Last EDR Contact: 06/14/2016

Next Scheduled EDR Contact: 09/26/2016 Data Release Frequency: Quarterly

SPILLS 90: SPILLS90 data from FirstSearch

Spills 90 includes those spill and release records available exclusively from FirstSearch databases. Typically, they may include chemical, oil and/or hazardous substance spills recorded after 1990. Duplicate records that are already included in EDR incident and release records are not included in Spills 90.

Date of Government Version: 06/06/2012 Date Data Arrived at EDR: 01/03/2013 Date Made Active in Reports: 02/22/2013

Number of Days to Update: 50

Source: FirstSearch Telephone: N/A

Last EDR Contact: 01/03/2013 Next Scheduled EDR Contact: N/A

Data Release Frequency: No Update Planned

Other Ascertainable Records

RCRA NonGen / NLR: RCRA - Non Generators / No Longer Regulated

RCRAInfo is EPA's comprehensive information system, providing access to data supporting the Resource Conservation and Recovery Act (RCRA) of 1976 and the Hazardous and Solid Waste Amendments (HSWA) of 1984. The database includes selective information on sites which generate, transport, store, treat and/or dispose of hazardous waste as defined by the Resource Conservation and Recovery Act (RCRA). Non-Generators do not presently generate hazardous waste.

Date of Government Version: 12/09/2015 Date Data Arrived at EDR: 03/02/2016 Date Made Active in Reports: 04/05/2016

Number of Days to Update: 34

Source: Environmental Protection Agency

Telephone: (415) 495-8895 Last EDR Contact: 06/30/2016

Next Scheduled EDR Contact: 10/17/2016 Data Release Frequency: Varies

FUDS: Formerly Used Defense Sites

The listing includes locations of Formerly Used Defense Sites properties where the US Army Corps of Engineers is actively working or will take necessary cleanup actions.

Date of Government Version: 01/31/2015 Date Data Arrived at EDR: 07/08/2015 Date Made Active in Reports: 10/13/2015

Number of Days to Update: 97

Source: U.S. Army Corps of Engineers

Telephone: 202-528-4285 Last EDR Contact: 06/10/2016

Next Scheduled EDR Contact: 09/19/2016 Data Release Frequency: Varies

DOD: Department of Defense Sites

This data set consists of federally owned or administered lands, administered by the Department of Defense, that have any area equal to or greater than 640 acres of the United States, Puerto Rico, and the U.S. Virgin Islands.

Date of Government Version: 12/31/2005
Date Data Arrived at EDR: 11/10/2006
Date Made Active in Reports: 01/11/2007

Number of Days to Update: 62

Source: USGS

Telephone: 888-275-8747 Last EDR Contact: 07/15/2016

Next Scheduled EDR Contact: 10/24/2016 Data Release Frequency: Semi-Annually

FEDLAND: Federal and Indian Lands

Federally and Indian administrated lands of the United States. Lands included are administrated by: Army Corps of Engineers, Bureau of Reclamation, National Wild and Scenic River, National Wildlife Refuge, Public Domain Land, Wilderness, Wilderness Study Area, Wildlife Management Area, Bureau of Indian Affairs, Bureau of Land Management, Department of Justice, Forest Service, Fish and Wildlife Service, National Park Service.

Date of Government Version: 12/31/2005 Date Data Arrived at EDR: 02/06/2006 Date Made Active in Reports: 01/11/2007

Number of Days to Update: 339

Source: U.S. Geological Survey Telephone: 888-275-8747 Last EDR Contact: 07/15/2016

Next Scheduled EDR Contact: 10/24/2016

Data Release Frequency: N/A

SCRD DRYCLEANERS: State Coalition for Remediation of Drycleaners Listing

The State Coalition for Remediation of Drycleaners was established in 1998, with support from the U.S. EPA Office of Superfund Remediation and Technology Innovation. It is comprised of representatives of states with established drycleaner remediation programs. Currently the member states are Alabama, Connecticut, Florida, Illinois, Kansas, Minnesota, Missouri, North Carolina, Oregon, South Carolina, Tennessee, Texas, and Wisconsin.

Date of Government Version: 03/07/2011 Date Data Arrived at EDR: 03/09/2011 Date Made Active in Reports: 05/02/2011

Number of Days to Update: 54

Source: Environmental Protection Agency

Telephone: 615-532-8599 Last EDR Contact: 08/15/2016

Next Scheduled EDR Contact: 11/28/2016 Data Release Frequency: Varies

US FIN ASSUR: Financial Assurance Information

All owners and operators of facilities that treat, store, or dispose of hazardous waste are required to provide proof that they will have sufficient funds to pay for the clean up, closure, and post-closure care of their facilities.

Date of Government Version: 09/01/2015 Date Data Arrived at EDR: 09/03/2015 Date Made Active in Reports: 11/03/2015

Number of Days to Update: 61

Source: Environmental Protection Agency

Telephone: 202-566-1917 Last EDR Contact: 08/17/2016

Next Scheduled EDR Contact: 11/28/2016 Data Release Frequency: Quarterly

EPA WATCH LIST: EPA WATCH LIST

EPA maintains a "Watch List" to facilitate dialogue between EPA, state and local environmental agencies on enforcement matters relating to facilities with alleged violations identified as either significant or high priority. Being on the Watch List does not mean that the facility has actually violated the law only that an investigation by EPA or a state or local environmental agency has led those organizations to allege that an unproven violation has in fact occurred. Being on the Watch List does not represent a higher level of concern regarding the alleged violations that were detected, but instead indicates cases requiring additional dialogue between EPA, state and local agencies - primarily because of the length of time the alleged violation has gone unaddressed or unresolved.

Date of Government Version: 08/30/2013 Date Data Arrived at EDR: 03/21/2014 Date Made Active in Reports: 06/17/2014

Number of Days to Update: 88

Source: Environmental Protection Agency

Telephone: 617-520-3000 Last EDR Contact: 08/08/2016

Next Scheduled EDR Contact: 11/21/2016 Data Release Frequency: Quarterly

2020 COR ACTION: 2020 Corrective Action Program List

The EPA has set ambitious goals for the RCRA Corrective Action program by creating the 2020 Corrective Action Universe. This RCRA cleanup baseline includes facilities expected to need corrective action. The 2020 universe contains a wide variety of sites. Some properties are heavily contaminated while others were contaminated but have since been cleaned up. Still others have not been fully investigated yet, and may require little or no remediation. Inclusion in the 2020 Universe does not necessarily imply failure on the part of a facility to meet its RCRA obligations.

Date of Government Version: 04/22/2013 Date Data Arrived at EDR: 03/03/2015 Date Made Active in Reports: 03/09/2015

Number of Days to Update: 6

Source: Environmental Protection Agency

Telephone: 703-308-4044 Last EDR Contact: 08/17/2016

Next Scheduled EDR Contact: 11/21/2016 Data Release Frequency: Varies

TSCA: Toxic Substances Control Act

Toxic Substances Control Act. TSCA identifies manufacturers and importers of chemical substances included on the TSCA Chemical Substance Inventory list. It includes data on the production volume of these substances by plant site.

Date of Government Version: 12/31/2012 Date Data Arrived at EDR: 01/15/2015 Date Made Active in Reports: 01/29/2015

Number of Days to Update: 14

Source: EPA

Telephone: 202-260-5521 Last EDR Contact: 06/24/2016

Next Scheduled EDR Contact: 10/03/2016 Data Release Frequency: Every 4 Years

TRIS: Toxic Chemical Release Inventory System

Toxic Release Inventory System. TRIS identifies facilities which release toxic chemicals to the air, water and land in reportable quantities under SARA Title III Section 313.

Date of Government Version: 12/31/2014 Date Data Arrived at EDR: 11/24/2015 Date Made Active in Reports: 04/05/2016

Number of Days to Update: 133

Source: EPA

Telephone: 202-566-0250 Last EDR Contact: 05/24/2016

Next Scheduled EDR Contact: 09/05/2016 Data Release Frequency: Annually

SSTS: Section 7 Tracking Systems

Section 7 of the Federal Insecticide, Fungicide and Rodenticide Act, as amended (92 Stat. 829) requires all registered pesticide-producing establishments to submit a report to the Environmental Protection Agency by March 1st each year. Each establishment must report the types and amounts of pesticides, active ingredients and devices being produced, and those having been produced and sold or distributed in the past year.

Date of Government Version: 12/31/2009 Date Data Arrived at EDR: 12/10/2010 Date Made Active in Reports: 02/25/2011

Number of Days to Update: 77

Source: EPA

Telephone: 202-564-4203 Last EDR Contact: 07/25/2016

Next Scheduled EDR Contact: 11/07/2016 Data Release Frequency: Annually

ROD: Records Of Decision

Record of Decision. ROD documents mandate a permanent remedy at an NPL (Superfund) site containing technical and health information to aid in the cleanup.

Date of Government Version: 11/25/2013 Date Data Arrived at EDR: 12/12/2013 Date Made Active in Reports: 02/24/2014

Number of Days to Update: 74

Source: EPA

Telephone: 703-416-0223 Last EDR Contact: 06/07/2016

Next Scheduled EDR Contact: 09/19/2016 Data Release Frequency: Annually

RMP: Risk Management Plans

When Congress passed the Clean Air Act Amendments of 1990, it required EPA to publish regulations and guidance for chemical accident prevention at facilities using extremely hazardous substances. The Risk Management Program Rule (RMP Rule) was written to implement Section 112(r) of these amendments. The rule, which built upon existing industry codes and standards, requires companies of all sizes that use certain flammable and toxic substances to develop a Risk Management Program, which includes a(n): Hazard assessment that details the potential effects of an accidental release, an accident history of the last five years, and an evaluation of worst-case and alternative accidental releases; Prevention program that includes safety precautions and maintenance, monitoring, and employee training measures; and Emergency response program that spells out emergency health care, employee training measures and procedures for informing the public and response agencies (e.g the fire department) should an accident occur.

Date of Government Version: 08/01/2015 Date Data Arrived at EDR: 08/26/2015 Date Made Active in Reports: 11/03/2015

Number of Days to Update: 69

Source: Environmental Protection Agency

Telephone: 202-564-8600 Last EDR Contact: 07/25/2016

Next Scheduled EDR Contact: 11/07/2016 Data Release Frequency: Varies

RAATS: RCRA Administrative Action Tracking System

RCRA Administration Action Tracking System. RAATS contains records based on enforcement actions issued under RCRA pertaining to major violators and includes administrative and civil actions brought by the EPA. For administration actions after September 30, 1995, data entry in the RAATS database was discontinued. EPA will retain a copy of the database for historical records. It was necessary to terminate RAATS because a decrease in agency resources made it impossible to continue to update the information contained in the database.

Date of Government Version: 04/17/1995 Date Data Arrived at EDR: 07/03/1995 Date Made Active in Reports: 08/07/1995

Number of Days to Update: 35

Source: EPA

Telephone: 202-564-4104 Last EDR Contact: 06/02/2008

Next Scheduled EDR Contact: 09/01/2008 Data Release Frequency: No Update Planned

PRP: Potentially Responsible Parties

A listing of verified Potentially Responsible Parties

Date of Government Version: 10/25/2013 Date Data Arrived at EDR: 10/17/2014 Date Made Active in Reports: 10/20/2014

Number of Days to Update: 3

Source: EPA

Telephone: 202-564-6023 Last EDR Contact: 08/12/2016

Next Scheduled EDR Contact: 11/21/2016 Data Release Frequency: Quarterly

PADS: PCB Activity Database System

PCB Activity Database. PADS Identifies generators, transporters, commercial storers and/or brokers and disposers of PCB's who are required to notify the EPA of such activities.

Date of Government Version: 07/01/2014 Date Data Arrived at EDR: 10/15/2014 Date Made Active in Reports: 11/17/2014

Number of Days to Update: 33

Source: EPA

Telephone: 202-566-0500 Last EDR Contact: 07/15/2016

Next Scheduled EDR Contact: 10/24/2016 Data Release Frequency: Annually

ICIS: Integrated Compliance Information System

The Integrated Compliance Information System (ICIS) supports the information needs of the national enforcement and compliance program as well as the unique needs of the National Pollutant Discharge Elimination System (NPDES) program.

Date of Government Version: 01/23/2015 Date Data Arrived at EDR: 02/06/2015 Date Made Active in Reports: 03/09/2015

Number of Days to Update: 31

Source: Environmental Protection Agency

Telephone: 202-564-5088 Last EDR Contact: 07/07/2016

Next Scheduled EDR Contact: 10/24/2016 Data Release Frequency: Quarterly

FTTS: FIFRA/ TSCA Tracking System - FIFRA (Federal Insecticide, Fungicide, & Rodenticide Act)/TSCA (Toxic Substances Control Act)

FTTS tracks administrative cases and pesticide enforcement actions and compliance activities related to FIFRA, TSCA and EPCRA (Emergency Planning and Community Right-to-Know Act). To maintain currency, EDR contacts the Agency on a quarterly basis.

Date of Government Version: 04/09/2009 Date Data Arrived at EDR: 04/16/2009 Date Made Active in Reports: 05/11/2009

Number of Days to Update: 25

Source: EPA/Office of Prevention, Pesticides and Toxic Substances

Telephone: 202-566-1667 Last EDR Contact: 08/17/2016

Next Scheduled EDR Contact: 12/05/2016 Data Release Frequency: Quarterly

FTTS INSP: FIFRA/ TSCA Tracking System - FIFRA (Federal Insecticide, Fungicide, & Rodenticide Act)/TSCA (Toxic Substances Control Act)
A listing of FIFRA/TSCA Tracking System (FTTS) inspections and enforcements.

Date of Government Version: 04/09/2009 Date Data Arrived at EDR: 04/16/2009 Date Made Active in Reports: 05/11/2009

Number of Days to Update: 25

Source: EPA Telephone: 202-566-1667 Last EDR Contact: 08/17/2016

Next Scheduled EDR Contact: 12/05/2016 Data Release Frequency: Quarterly

MLTS: Material Licensing Tracking System

MLTS is maintained by the Nuclear Regulatory Commission and contains a list of approximately 8,100 sites which possess or use radioactive materials and which are subject to NRC licensing requirements. To maintain currency, EDR contacts the Agency on a quarterly basis.

Date of Government Version: 03/07/2016 Date Data Arrived at EDR: 03/18/2016 Date Made Active in Reports: 04/15/2016

Number of Days to Update: 28

Source: Nuclear Regulatory Commission

Telephone: 301-415-7169 Last EDR Contact: 09/05/2016

Next Scheduled EDR Contact: 11/21/2016 Data Release Frequency: Quarterly

COAL ASH DOE: Steam-Electric Plant Operation Data

A listing of power plants that store ash in surface ponds.

Date of Government Version: 12/31/2005 Date Data Arrived at EDR: 08/07/2009 Date Made Active in Reports: 10/22/2009

Number of Days to Update: 76

Source: Department of Energy Telephone: 202-586-8719 Last EDR Contact: 06/09/2016

Next Scheduled EDR Contact: 09/19/2016 Data Release Frequency: Varies

COAL ASH EPA: Coal Combustion Residues Surface Impoundments List

A listing of coal combustion residues surface impoundments with high hazard potential ratings.

Date of Government Version: 07/01/2014 Date Data Arrived at EDR: 09/10/2014 Date Made Active in Reports: 10/20/2014

Number of Days to Update: 40

Source: Environmental Protection Agency

Telephone: N/A

Last EDR Contact: 06/10/2016

Next Scheduled EDR Contact: 09/19/2016

Data Release Frequency: Varies

PCB TRANSFORMER: PCB Transformer Registration Database

The database of PCB transformer registrations that includes all PCB registration submittals.

Date of Government Version: 02/01/2011 Date Data Arrived at EDR: 10/19/2011 Date Made Active in Reports: 01/10/2012

Number of Days to Update: 83

Source: Environmental Protection Agency

Telephone: 202-566-0517 Last EDR Contact: 07/29/2016

Next Scheduled EDR Contact: 11/07/2016 Data Release Frequency: Varies

RADINFO: Radiation Information Database

The Radiation Information Database (RADINFO) contains information about facilities that are regulated by U.S.

Environmental Protection Agency (EPA) regulations for radiation and radioactivity.

Date of Government Version: 07/07/2015 Date Data Arrived at EDR: 07/09/2015 Date Made Active in Reports: 09/16/2015

Number of Days to Update: 69

Source: Environmental Protection Agency

Telephone: 202-343-9775 Last EDR Contact: 07/07/2016

Next Scheduled EDR Contact: 10/17/2016 Data Release Frequency: Quarterly

HIST FTTS: FIFRA/TSCA Tracking System Administrative Case Listing

A complete administrative case listing from the FIFRA/TSCA Tracking System (FTTS) for all ten EPA regions. The information was obtained from the National Compliance Database (NCDB). NCDB supports the implementation of FIFRA (Federal Insecticide, Fungicide, and Rodenticide Act) and TSCA (Toxic Substances Control Act). Some EPA regions are now closing out records. Because of that, and the fact that some EPA regions are not providing EPA Headquarters with updated records, it was decided to create a HIST FTTS database. It included records that may not be included in the newer FTTS database updates. This database is no longer updated.

Date of Government Version: 10/19/2006 Date Data Arrived at EDR: 03/01/2007 Date Made Active in Reports: 04/10/2007

Number of Days to Update: 40

Source: Environmental Protection Agency

Telephone: 202-564-2501 Last EDR Contact: 12/17/2007

Next Scheduled EDR Contact: 03/17/2008 Data Release Frequency: No Update Planned

HIST FTTS INSP: FIFRA/TSCA Tracking System Inspection & Enforcement Case Listing

A complete inspection and enforcement case listing from the FIFRA/TSCA Tracking System (FTTS) for all ten EPA regions. The information was obtained from the National Compliance Database (NCDB). NCDB supports the implementation of FIFRA (Federal Insecticide, Fungicide, and Rodenticide Act) and TSCA (Toxic Substances Control Act). Some EPA regions are now closing out records. Because of that, and the fact that some EPA regions are not providing EPA Headquarters with updated records, it was decided to create a HIST FTTS database. It included records that may not be included in the newer FTTS database updates. This database is no longer updated.

Date of Government Version: 10/19/2006 Date Data Arrived at EDR: 03/01/2007 Date Made Active in Reports: 04/10/2007

Number of Days to Update: 40

Source: Environmental Protection Agency

Telephone: 202-564-2501 Last EDR Contact: 12/17/2008

Next Scheduled EDR Contact: 03/17/2008 Data Release Frequency: No Update Planned

DOT OPS: Incident and Accident Data

Department of Transporation, Office of Pipeline Safety Incident and Accident data.

Date of Government Version: 07/31/2012 Date Data Arrived at EDR: 08/07/2012 Date Made Active in Reports: 09/18/2012

Number of Days to Update: 42

Source: Department of Transporation, Office of Pipeline Safety

Telephone: 202-366-4595 Last EDR Contact: 08/02/2016

Next Scheduled EDR Contact: 11/14/2016 Data Release Frequency: Varies

CONSENT: Superfund (CERCLA) Consent Decrees

Major legal settlements that establish responsibility and standards for cleanup at NPL (Superfund) sites. Released periodically by United States District Courts after settlement by parties to litigation matters.

Date of Government Version: 12/31/2014 Date Data Arrived at EDR: 04/17/2015 Date Made Active in Reports: 06/02/2015

Number of Days to Update: 46

Source: Department of Justice, Consent Decree Library

Telephone: Varies

Last EDR Contact: 07/15/2016

Next Scheduled EDR Contact: 10/10/2016 Data Release Frequency: Varies

BRS: Biennial Reporting System

The Biennial Reporting System is a national system administered by the EPA that collects data on the generation and management of hazardous waste. BRS captures detailed data from two groups: Large Quantity Generators (LQG) and Treatment, Storage, and Disposal Facilities.

Date of Government Version: 12/31/2013 Date Data Arrived at EDR: 02/24/2015 Date Made Active in Reports: 09/30/2015

Number of Days to Update: 218

Source: EPA/NTIS Telephone: 800-424-9346 Last EDR Contact: 05/27/2016

Next Scheduled EDR Contact: 09/05/2016 Data Release Frequency: Biennially

INDIAN RESERV: Indian Reservations

This map layer portrays Indian administered lands of the United States that have any area equal to or greater than 640 acres.

Date of Government Version: 12/31/2005 Date Data Arrived at EDR: 12/08/2006 Date Made Active in Reports: 01/11/2007

Number of Days to Update: 34

Source: USGS

Telephone: 202-208-3710 Last EDR Contact: 07/15/2016

Next Scheduled EDR Contact: 10/24/2016 Data Release Frequency: Semi-Annually

FUSRAP: Formerly Utilized Sites Remedial Action Program

DOE established the Formerly Utilized Sites Remedial Action Program (FUSRAP) in 1974 to remediate sites where radioactive contamination remained from Manhattan Project and early U.S. Atomic Energy Commission (AEC) operations.

Date of Government Version: 03/11/2016 Date Data Arrived at EDR: 03/15/2016 Date Made Active in Reports: 06/03/2016

Number of Days to Update: 80

Source: Department of Energy Telephone: 202-586-3559 Last EDR Contact: 07/26/2016

Next Scheduled EDR Contact: 11/21/2016 Data Release Frequency: Varies

UMTRA: Uranium Mill Tailings Sites

Uranium ore was mined by private companies for federal government use in national defense programs. When the mills shut down, large piles of the sand-like material (mill tailings) remain after uranium has been extracted from the ore. Levels of human exposure to radioactive materials from the piles are low; however, in some cases tailings were used as construction materials before the potential health hazards of the tailings were recognized.

Date of Government Version: 09/14/2010 Date Data Arrived at EDR: 10/07/2011 Date Made Active in Reports: 03/01/2012

Number of Days to Update: 146

Source: Department of Energy Telephone: 505-845-0011 Last EDR Contact: 05/23/2016

Next Scheduled EDR Contact: 09/05/2016 Data Release Frequency: Varies

LEAD SMELTER 1: Lead Smelter Sites

A listing of former lead smelter site locations.

Date of Government Version: 11/25/2014 Date Data Arrived at EDR: 11/26/2014 Date Made Active in Reports: 01/29/2015

Number of Days to Update: 64

Source: Environmental Protection Agency

Telephone: 703-603-8787 Last EDR Contact: 07/08/2016

Next Scheduled EDR Contact: 10/17/2016 Data Release Frequency: Varies

LEAD SMELTER 2: Lead Smelter Sites

A list of several hundred sites in the U.S. where secondary lead smelting was done from 1931and 1964. These sites may pose a threat to public health through ingestion or inhalation of contaminated soil or dust

Date of Government Version: 04/05/2001 Date Data Arrived at EDR: 10/27/2010 Date Made Active in Reports: 12/02/2010

Number of Days to Update: 36

Source: American Journal of Public Health

Telephone: 703-305-6451 Last EDR Contact: 12/02/2009 Next Scheduled EDR Contact: N/A

Data Release Frequency: No Update Planned

US AIRS (AFS): Aerometric Information Retrieval System Facility Subsystem (AFS)

The database is a sub-system of Aerometric Information Retrieval System (AIRS). AFS contains compliance data on air pollution point sources regulated by the U.S. EPA and/or state and local air regulatory agencies. This information comes from source reports by various stationary sources of air pollution, such as electric power plants, steel mills, factories, and universities, and provides information about the air pollutants they produce. Action, air program, air program pollutant, and general level plant data. It is used to track emissions and compliance data from industrial plants.

Date of Government Version: 10/20/2015 Date Data Arrived at EDR: 10/27/2015 Date Made Active in Reports: 01/04/2016

Number of Days to Update: 69

Source: EPA

Telephone: 202-564-2496 Last EDR Contact: 06/22/2016

Next Scheduled EDR Contact: 10/10/2016 Data Release Frequency: Annually

US AIRS MINOR: Air Facility System Data A listing of minor source facilities.

Date of Government Version: 10/20/2015 Date Data Arrived at EDR: 10/27/2015 Date Made Active in Reports: 01/04/2016

Number of Days to Update: 69

Source: EPA

Telephone: 202-564-2496 Last EDR Contact: 06/22/2016

Next Scheduled EDR Contact: 10/10/2016 Data Release Frequency: Annually

US MINES: Mines Master Index File

Contains all mine identification numbers issued for mines active or opened since 1971. The data also includes violation information.

Date of Government Version: 02/09/2016 Date Data Arrived at EDR: 03/02/2016 Date Made Active in Reports: 04/15/2016

Number of Days to Update: 44

Source: Department of Labor, Mine Safety and Health Administration

Telephone: 303-231-5959 Last EDR Contact: 06/02/2016

Next Scheduled EDR Contact: 09/12/2016 Data Release Frequency: Semi-Annually

US MINES 2: Ferrous and Nonferrous Metal Mines Database Listing

This map layer includes ferrous (ferrous metal mines are facilities that extract ferrous metals, such as iron ore or molybdenum) and nonferrous (Nonferrous metal mines are facilities that extract nonferrous metals, such as gold, silver, copper, zinc, and lead) metal mines in the United States.

Date of Government Version: 12/05/2005 Date Data Arrived at EDR: 02/29/2008 Date Made Active in Reports: 04/18/2008

Number of Days to Update: 49

Source: USGS

Telephone: 703-648-7709 Last EDR Contact: 06/03/2016

Next Scheduled EDR Contact: 09/12/2016 Data Release Frequency: Varies

US MINES 3: Active Mines & Mineral Plants Database Listing

Active Mines and Mineral Processing Plant operations for commodities monitored by the Minerals Information Team of the USGS.

Date of Government Version: 04/14/2011 Date Data Arrived at EDR: 06/08/2011 Date Made Active in Reports: 09/13/2011

Number of Days to Update: 97

Source: USGS

Telephone: 703-648-7709 Last EDR Contact: 06/03/2016

Next Scheduled EDR Contact: 09/12/2016 Data Release Frequency: Varies

FINDS: Facility Index System/Facility Registry System

Facility Index System. FINDS contains both facility information and 'pointers' to other sources that contain more detail. EDR includes the following FINDS databases in this report: PCS (Permit Compliance System), AIRS (Aerometric Information Retrieval System), DOCKET (Enforcement Docket used to manage and track information on civil judicial enforcement cases for all environmental statutes), FURS (Federal Underground Injection Control), C-DOCKET (Criminal Docket System used to track criminal enforcement actions for all environmental statutes), FFIS (Federal Facilities Information System), STATE (State Environmental Laws and Statutes), and PADS (PCB Activity Data System).

Date of Government Version: 07/20/2015 Date Data Arrived at EDR: 09/09/2015 Date Made Active in Reports: 11/03/2015

Number of Days to Update: 55

Source: EPA

Telephone: (415) 947-8000 Last EDR Contact: 06/08/2016

Next Scheduled EDR Contact: 09/19/2016 Data Release Frequency: Quarterly

DOCKET HWC: Hazardous Waste Compliance Docket Listing

A complete list of the Federal Agency Hazardous Waste Compliance Docket Facilities.

Date of Government Version: 03/01/2016 Date Data Arrived at EDR: 03/03/2016 Date Made Active in Reports: 04/05/2016

Number of Days to Update: 33

Source: Environmental Protection Agency

Telephone: 202-564-0527 Last EDR Contact: 05/25/2016

Next Scheduled EDR Contact: 09/12/2016 Data Release Frequency: Varies

UXO: Unexploded Ordnance Sites

A listing of unexploded ordnance site locations

Date of Government Version: 10/25/2015 Date Data Arrived at EDR: 01/29/2016 Date Made Active in Reports: 04/05/2016

Number of Days to Update: 67

Source: Department of Defense Telephone: 571-373-0407 Last EDR Contact: 06/20/2016

Next Scheduled EDR Contact: 10/03/2016 Data Release Frequency: Varies

CA BOND EXP. PLAN: Bond Expenditure Plan

Department of Health Services developed a site-specific expenditure plan as the basis for an appropriation of Hazardous Substance Cleanup Bond Act funds. It is not updated.

Date of Government Version: 01/01/1989 Date Data Arrived at EDR: 07/27/1994 Date Made Active in Reports: 08/02/1994

Number of Days to Update: 6

Source: Department of Health Services

Telephone: 916-255-2118 Last EDR Contact: 05/31/1994 Next Scheduled EDR Contact: N/A

Data Release Frequency: No Update Planned

CORTESE: "Cortese" Hazardous Waste & Substances Sites List

The sites for the list are designated by the State Water Resource Control Board (LUST), the Integrated Waste Board (SWF/LS), and the Department of Toxic Substances Control (Cal-Sites).

Date of Government Version: 06/27/2016 Date Data Arrived at EDR: 06/28/2016 Date Made Active in Reports: 08/18/2016

Number of Days to Update: 51

Source: CAL EPA/Office of Emergency Information

Telephone: 916-323-3400 Last EDR Contact: 06/28/2016

Next Scheduled EDR Contact: 10/10/2016 Data Release Frequency: Quarterly

DRYCLEANERS: Cleaner Facilities

A list of drycleaner related facilities that have EPA ID numbers. These are facilities with certain SIC codes: power laundries, family and commercial; garment pressing and cleaner's agents; linen supply; coin-operated laundries and cleaning; drycleaning plants, except rugs; carpet and upholster cleaning; industrial launderers; laundry and garment services.

Date of Government Version: 06/02/2016 Date Data Arrived at EDR: 07/12/2016 Date Made Active in Reports: 08/18/2016

Number of Days to Update: 37

Source: Department of Toxic Substance Control

Telephone: 916-327-4498 Last EDR Contact: 06/02/2016

Next Scheduled EDR Contact: 09/19/2016 Data Release Frequency: Annually

EMI: Emissions Inventory Data

Toxics and criteria pollutant emissions data collected by the ARB and local air pollution agencies.

Date of Government Version: 12/31/2015 Date Data Arrived at EDR: 06/22/2016 Date Made Active in Reports: 08/09/2016

Number of Days to Update: 48

Source: California Air Resources Board

Telephone: 916-322-2990 Last EDR Contact: 06/22/2016

Next Scheduled EDR Contact: 10/03/2016 Data Release Frequency: Varies

ENF: Enforcement Action Listing

A listing of Water Board Enforcement Actions. Formal is everything except Oral/Verbal Communication, Notice of Violation, Expedited Payment Letter, and Staff Enforcement Letter.

Date of Government Version: 05/25/2016 Date Data Arrived at EDR: 05/27/2016 Date Made Active in Reports: 07/20/2016

Number of Days to Update: 54

Source: State Water Resoruces Control Board

Telephone: 916-445-9379 Last EDR Contact: 08/03/2016

Next Scheduled EDR Contact: 10/07/2016

Data Release Frequency: Varies

Financial Assurance 1: Financial Assurance Information Listing

Financial Assurance information

Date of Government Version: 04/25/2016 Date Data Arrived at EDR: 04/29/2016 Date Made Active in Reports: 06/21/2016

Number of Days to Update: 53

Source: Department of Toxic Substances Control

Telephone: 916-255-3628 Last EDR Contact: 07/20/2016

Next Scheduled EDR Contact: 10/07/2016 Data Release Frequency: Varies

Financial Assurance 2: Financial Assurance Information Listing

A listing of financial assurance information for solid waste facilities. Financial assurance is intended to ensure that resources are available to pay for the cost of closure, post-closure care, and corrective measures if the owner or operator of a regulated facility is unable or unwilling to pay.

Date of Government Version: 05/25/2016 Date Data Arrived at EDR: 06/01/2016 Date Made Active in Reports: 07/20/2016

Number of Days to Update: 49

Source: California Integrated Waste Management Board

Telephone: 916-341-6066 Last EDR Contact: 08/10/2016

Next Scheduled EDR Contact: 11/28/2016 Data Release Frequency: Varies

HAZNET: Facility and Manifest Data

Facility and Manifest Data. The data is extracted from the copies of hazardous waste manifests received each year by the DTSC. The annual volume of manifests is typically 700,000 - 1,000,000 annually, representing approximately 350,000 - 500,000 shipments. Data are from the manifests submitted without correction, and therefore many contain some invalid values for data elements such as generator ID, TSD ID, waste category, and disposal method. This database begins with calendar year 1993.

Date of Government Version: 12/31/2014 Date Data Arrived at EDR: 10/14/2015 Date Made Active in Reports: 12/11/2015

Number of Days to Update: 58

Source: California Environmental Protection Agency

Telephone: 916-255-1136 Last EDR Contact: 07/15/2016

Next Scheduled EDR Contact: 10/24/2016 Data Release Frequency: Annually

HIST CORTESE: Hazardous Waste & Substance Site List

The sites for the list are designated by the State Water Resource Control Board [LUST], the Integrated Waste Board [SWF/LS], and the Department of Toxic Substances Control [CALSITES]. This listing is no longer updated by the state agency.

Date of Government Version: 04/01/2001 Date Data Arrived at EDR: 01/22/2009 Date Made Active in Reports: 04/08/2009

Number of Days to Update: 76

Source: Department of Toxic Substances Control

Telephone: 916-323-3400 Last EDR Contact: 01/22/2009 Next Scheduled EDR Contact: N/A

Data Release Frequency: No Update Planned

HWP: EnviroStor Permitted Facilities Listing

Detailed information on permitted hazardous waste facilities and corrective action ("cleanups") tracked in EnviroStor.

Date of Government Version: 05/23/2016 Date Data Arrived at EDR: 05/25/2016 Date Made Active in Reports: 07/20/2016

Number of Days to Update: 56

Source: Department of Toxic Substances Control

Telephone: 916-323-3400 Last EDR Contact: 05/25/2016

Next Scheduled EDR Contact: 09/05/2016 Data Release Frequency: Quarterly

HWT: Registered Hazardous Waste Transporter Database

A listing of hazardous waste transporters. In California, unless specifically exempted, it is unlawful for any person to transport hazardous wastes unless the person holds a valid registration issued by DTSC. A hazardous waste transporter registration is valid for one year and is assigned a unique registration number.

Date of Government Version: 07/11/2016 Date Data Arrived at EDR: 07/13/2016 Date Made Active in Reports: 08/18/2016

Number of Days to Update: 36

Source: Department of Toxic Substances Control

Telephone: 916-440-7145 Last EDR Contact: 07/13/2016

Next Scheduled EDR Contact: 10/24/2016 Data Release Frequency: Quarterly

MINES: Mines Site Location Listing

A listing of mine site locations from the Office of Mine Reclamation.

Date of Government Version: 06/13/2016 Date Data Arrived at EDR: 06/14/2016 Date Made Active in Reports: 08/09/2016

Number of Days to Update: 56

Source: Department of Conservation

Telephone: 916-322-1080 Last EDR Contact: 06/14/2016

Next Scheduled EDR Contact: 09/26/2016

Data Release Frequency: Varies

MWMP: Medical Waste Management Program Listing

The Medical Waste Management Program (MWMP) ensures the proper handling and disposal of medical waste by permitting and inspecting medical waste Offsite Treatment Facilities (PDF) and Transfer Stations (PDF) throughout the state. MWMP also oversees all Medical Waste Transporters.

Date of Government Version: 05/25/2016 Date Data Arrived at EDR: 06/07/2016 Date Made Active in Reports: 07/20/2016

Number of Days to Update: 43

Source: Department of Public Health

Telephone: 916-558-1784 Last EDR Contact: 06/07/2016

Next Scheduled EDR Contact: 09/19/2016 Data Release Frequency: Varies

NPDES: NPDES Permits Listing

A listing of NPDES permits, including stormwater.

Date of Government Version: 05/16/2016 Date Data Arrived at EDR: 05/18/2016 Date Made Active in Reports: 06/23/2016

Number of Days to Update: 36

Source: State Water Resources Control Board

Telephone: 916-445-9379 Last EDR Contact: 08/16/2016

Next Scheduled EDR Contact: 11/28/2016 Data Release Frequency: Quarterly

PEST LIC: Pesticide Regulation Licenses Listing

A listing of licenses and certificates issued by the Department of Pesticide Regulation. The DPR issues licenses and/or certificates to: Persons and businesses that apply or sell pesticides; Pest control dealers and brokers; Persons who advise on agricultural pesticide applications.

Date of Government Version: 06/06/2016 Date Data Arrived at EDR: 06/07/2016 Date Made Active in Reports: 07/20/2016

Number of Days to Update: 43

Source: Department of Pesticide Regulation

Telephone: 916-445-4038 Last EDR Contact: 06/07/2016

Next Scheduled EDR Contact: 09/19/2016 Data Release Frequency: Quarterly

PROC: Certified Processors Database A listing of certified processors.

Date of Government Version: 06/13/2016 Date Data Arrived at EDR: 06/14/2016 Date Made Active in Reports: 08/09/2016

Number of Days to Update: 56

Source: Department of Conservation

Telephone: 916-323-3836 Last EDR Contact: 06/14/2016

Next Scheduled EDR Contact: 09/26/2016 Data Release Frequency: Quarterly

NOTIFY 65: Proposition 65 Records

Listings of all Proposition 65 incidents reported to counties by the State Water Resources Control Board and the Regional Water Quality Control Board. This database is no longer updated by the reporting agency.

Date of Government Version: 09/10/2015 Date Data Arrived at EDR: 01/05/2016 Date Made Active in Reports: 02/12/2016

Number of Days to Update: 38

Source: State Water Resources Control Board

Telephone: 916-445-3846 Last EDR Contact: 06/30/2016

Next Scheduled EDR Contact: 10/03/2016
Data Release Frequency: No Update Planned

UIC: UIC Listing

A listing of wells identified as underground injection wells, in the California Oil and Gas Wells database.

Date of Government Version: 02/12/2016 Date Data Arrived at EDR: 03/16/2016 Date Made Active in Reports: 06/13/2016

Number of Days to Update: 89

Source: Deaprtment of Conservation Telephone: 916-445-2408 Last EDR Contact: 06/16/2016

Next Scheduled EDR Contact: 09/26/2016 Data Release Frequency: Varies

WASTEWATER PITS: Oil Wastewater Pits Listing

Water officials discovered that oil producers have been dumping chemical-laden wastewater into hundreds of unlined pits that are operating without proper permits. Inspections completed by the Central Valley Regional Water Quality Control Board revealed the existence of previously unidentified waste sites. The water board?s review found that more than one-third of the region?s active disposal pits are operating without permission.

Date of Government Version: 04/15/2015 Date Data Arrived at EDR: 04/17/2015 Date Made Active in Reports: 06/23/2015

Number of Days to Update: 67

Source: RWQCB, Central Valley Region

Telephone: 559-445-5577 Last EDR Contact: 07/15/2016

Next Scheduled EDR Contact: 10/24/2016 Data Release Frequency: Varies

WDS: Waste Discharge System

Sites which have been issued waste discharge requirements.

Date of Government Version: 06/19/2007 Date Data Arrived at EDR: 06/20/2007 Date Made Active in Reports: 06/29/2007

Number of Days to Update: 9

Source: State Water Resources Control Board

Telephone: 916-341-5227 Last EDR Contact: 08/17/2016

Next Scheduled EDR Contact: 12/05/2016 Data Release Frequency: Quarterly

WIP: Well Investigation Program Case List

Well Investigation Program case in the San Gabriel and San Fernando Valley area.

Date of Government Version: 07/03/2009 Date Data Arrived at EDR: 07/21/2009 Date Made Active in Reports: 08/03/2009

Number of Days to Update: 13

Source: Los Angeles Water Quality Control Board

Telephone: 213-576-6726 Last EDR Contact: 06/24/2016

Next Scheduled EDR Contact: 10/10/2016

Data Release Frequency: Varies

ECHO: Enforcement & Compliance History Information

ECHO provides integrated compliance and enforcement information for about 800,000 regulated facilities nationwide.

Date of Government Version: 09/20/2015 Date Data Arrived at EDR: 09/23/2015 Date Made Active in Reports: 01/04/2016

Number of Days to Update: 103

Source: Environmental Protection Agency

Telephone: 202-564-2280 Last EDR Contact: 06/22/2016

Next Scheduled EDR Contact: 10/03/2016 Data Release Frequency: Quarterly

FUELS PROGRAM: EPA Fuels Program Registered Listing

This listing includes facilities that are registered under the Part 80 (Code of Federal Regulations) EPA Fuels

Programs. All companies now are required to submit new and updated registrations.

Date of Government Version: 05/24/2016 Date Data Arrived at EDR: 05/25/2016 Date Made Active in Reports: 07/13/2016

Number of Days to Update: 49

Source: EPA Telephone: 800-385-6164 Last EDR Contact: 05/25/2016

Next Scheduled EDR Contact: 09/05/2016 Data Release Frequency: Quarterly

EDR HIGH RISK HISTORICAL RECORDS

EDR Exclusive Records

EDR MGP: EDR Proprietary Manufactured Gas Plants

The EDR Proprietary Manufactured Gas Plant Database includes records of coal gas plants (manufactured gas plants) compiled by EDR's researchers. Manufactured gas sites were used in the United States from the 1800's to 1950's to produce a gas that could be distributed and used as fuel. These plants used whale oil, rosin, coal, or a mixture of coal, oil, and water that also produced a significant amount of waste. Many of the byproducts of the gas production, such as coal tar (oily waste containing volatile and non-volatile chemicals), sludges, oils and other compounds are potentially hazardous to human health and the environment. The byproduct from this process was frequently disposed of directly at the plant site and can remain or spread slowly, serving as a continuous source of soil and groundwater contamination.

Date of Government Version: N/A Date Data Arrived at EDR: N/A Date Made Active in Reports: N/A Number of Days to Update: N/A Source: EDR, Inc. Telephone: N/A Last EDR Contact: N/A

Next Scheduled EDR Contact: N/A

Data Release Frequency: No Update Planned

EDR Hist Auto: EDR Exclusive Historic Gas Stations

EDR has searched selected national collections of business directories and has collected listings of potential gas station/filling station/service station sites that were available to EDR researchers. EDR's review was limited to those categories of sources that might, in EDR's opinion, include gas station/filling station/service station establishments. The categories reviewed included, but were not limited to gas, gas station, gasoline station, filling station, auto, automobile repair, auto service station, service station, etc. This database falls within a category of information EDR classifies as "High Risk Historical Records", or HRHR. EDR's HRHR effort presents unique and sometimes proprietary data about past sites and operations that typically create environmental concerns, but may not show up in current government records searches.

Date of Government Version: N/A Date Data Arrived at EDR: N/A Date Made Active in Reports: N/A

Number of Days to Update: N/A

Source: EDR, Inc. Telephone: N/A Last EDR Contact: N/A

Next Scheduled EDR Contact: N/A Data Release Frequency: Varies

EDR Hist Cleaner: EDR Exclusive Historic Dry Cleaners

EDR has searched selected national collections of business directories and has collected listings of potential dry cleaner sites that were available to EDR researchers. EDR's review was limited to those categories of sources that might, in EDR's opinion, include dry cleaning establishments. The categories reviewed included, but were not limited to dry cleaners, cleaners, laundry, laundromat, cleaning/laundry, wash & dry etc. This database falls within a category of information EDR classifies as "High Risk Historical Records", or HRHR. EDR's HRHR effort presents unique and sometimes proprietary data about past sites and operations that typically create environmental concerns, but may not show up in current government records searches.

Date of Government Version: N/A Date Data Arrived at EDR: N/A Date Made Active in Reports: N/A Number of Days to Update: N/A

Source: EDR, Inc. Telephone: N/A Last EDR Contact: N/A

Next Scheduled EDR Contact: N/A Data Release Frequency: Varies

EDR RECOVERED GOVERNMENT ARCHIVES

Exclusive Recovered Govt. Archives

RGA LF: Recovered Government Archive Solid Waste Facilities List

The EDR Recovered Government Archive Landfill database provides a list of landfills derived from historical databases and includes many records that no longer appear in current government lists. Compiled from Records formerly available from the Department of Resources Recycling and Recovery in California.

Date of Government Version: N/A Date Data Arrived at EDR: 07/01/2013 Date Made Active in Reports: 01/13/2014 Number of Days to Update: 196

Source: Department of Resources Recycling and Recovery Telephone: N/A

Last EDR Contact: 06/01/2012 Next Scheduled EDR Contact: N/A Data Release Frequency: Varies

RGA LUST: Recovered Government Archive Leaking Underground Storage Tank

The EDR Recovered Government Archive Leaking Underground Storage Tank database provides a list of LUST incidents derived from historical databases and includes many records that no longer appear in current government lists. Compiled from Records formerly available from the State Water Resources Control Board in California.

Date of Government Version: N/A Date Data Arrived at EDR: 07/01/2013 Date Made Active in Reports: 12/30/2013 Number of Days to Update: 182

Source: State Water Resources Control Board Telephone: N/A

Last EDR Contact: 06/01/2012 Next Scheduled EDR Contact: N/A Data Release Frequency: Varies

COUNTY RECORDS

ALAMEDA COUNTY:

Contaminated Sites

A listing of contaminated sites overseen by the Toxic Release Program (oil and groundwater contamination from chemical releases and spills) and the Leaking Underground Storage Tank Program (soil and ground water contamination from leaking petroleum USTs).

Date of Government Version: 07/07/2016 Date Data Arrived at EDR: 07/12/2016 Date Made Active in Reports: 08/18/2016

Source: Alameda County Environmental Health Services

Source: Alameda County Environmental Health Services

Telephone: 510-567-6700 Last EDR Contact: 07/07/2016

Number of Days to Update: 37 Next Scheduled EDR Contact: 10/24/2016 Data Release Frequency: Semi-Annually

Underground Tanks

Underground storage tank sites located in Alameda county.

Date of Government Version: 07/07/2016 Date Data Arrived at EDR: 07/12/2016 Date Made Active in Reports: 08/08/2016

Telephone: 510-567-6700

Last EDR Contact: 07/07/2016

Number of Days to Update: 27 Next Scheduled EDR Contact: 10/24/2016 Data Release Frequency: Semi-Annually

AMADOR COUNTY:

CUPA Facility List

Cupa Facility List

Date of Government Version: 06/06/2016 Date Data Arrived at EDR: 06/09/2016 Date Made Active in Reports: 06/21/2016

Number of Days to Update: 12

Source: Amador County Environmental Health

Telephone: 209-223-6439 Last EDR Contact: 06/02/2016

Next Scheduled EDR Contact: 09/19/2016

Data Release Frequency: Varies

BUTTE COUNTY:

CUPA Facility Listing

Cupa facility list.

Date of Government Version: 06/02/2016 Date Data Arrived at EDR: 06/03/2016 Date Made Active in Reports: 06/21/2016

Number of Days to Update: 18

Source: Public Health Department Telephone: 530-538-7149 Last EDR Contact: 07/07/2016

Next Scheduled EDR Contact: 10/24/2016
Data Release Frequency: No Update Planned

CALVERAS COUNTY:

CUPA Facility Listing

Cupa Facility Listing

Date of Government Version: 04/29/2016 Date Data Arrived at EDR: 05/03/2016 Date Made Active in Reports: 06/17/2016

Number of Days to Update: 45

Source: Calveras County Environmental Health

Telephone: 209-754-6399 Last EDR Contact: 06/27/2016

Next Scheduled EDR Contact: 10/10/2016 Data Release Frequency: Quarterly

COLUSA COUNTY:

CUPA Facility List

Cupa facility list.

Date of Government Version: 05/25/2016 Date Data Arrived at EDR: 05/26/2016 Date Made Active in Reports: 06/17/2016

Number of Days to Update: 22

Source: Health & Human Services Telephone: 530-458-0396 Last EDR Contact: 08/17/2016

Next Scheduled EDR Contact: 11/21/2016

Data Release Frequency: Varies

CONTRA COSTA COUNTY:

Site List

List includes sites from the underground tank, hazardous waste generator and business plan/2185 programs.

Date of Government Version: 05/24/2016 Date Data Arrived at EDR: 05/26/2016 Date Made Active in Reports: 07/20/2016

Number of Days to Update: 55

Source: Contra Costa Health Services Department

Telephone: 925-646-2286 Last EDR Contact: 08/01/2016

Next Scheduled EDR Contact: 11/14/2016 Data Release Frequency: Semi-Annually

DEL NORTE COUNTY:

CUPA Facility List

Cupa Facility list

Date of Government Version: 04/08/2016 Date Data Arrived at EDR: 05/03/2016 Date Made Active in Reports: 06/22/2016

Number of Days to Update: 50

Source: Del Norte County Environmental Health Division

Telephone: 707-465-0426 Last EDR Contact: 07/27/2016

Next Scheduled EDR Contact: 11/14/2016

Data Release Frequency: Varies

EL DORADO COUNTY:

CUPA Facility List

CUPA facility list.

Date of Government Version: 05/24/2016 Date Data Arrived at EDR: 05/26/2016 Date Made Active in Reports: 08/09/2016

Number of Days to Update: 75

Source: El Dorado County Environmental Management Department

Telephone: 530-621-6623 Last EDR Contact: 07/27/2016

Next Scheduled EDR Contact: 11/14/2016

Data Release Frequency: Varies

FRESNO COUNTY:

CUPA Resources List

Certified Unified Program Agency. CUPA's are responsible for implementing a unified hazardous materials and hazardous waste management regulatory program. The agency provides oversight of businesses that deal with hazardous materials, operate underground storage tanks or aboveground storage tanks.

Date of Government Version: 07/13/2016 Date Data Arrived at EDR: 07/19/2016 Date Made Active in Reports: 08/09/2016

Number of Days to Update: 21

Source: Dept. of Community Health Telephone: 559-445-3271

Last EDR Contact: 07/13/2016

Next Scheduled EDR Contact: 10/17/2016
Data Release Frequency: Semi-Annually

HUMBOLDT COUNTY:

CUPA Facility List

CUPA facility list.

Date of Government Version: 07/06/2016 Date Data Arrived at EDR: 07/08/2016 Date Made Active in Reports: 08/18/2016

Number of Days to Update: 41

Source: Humboldt County Environmental Health

Telephone: N/A

Last EDR Contact: 05/23/2016

Next Scheduled EDR Contact: 09/05/2016

Data Release Frequency: Varies

IMPERIAL COUNTY:

CUPA Facility List

Cupa facility list.

Date of Government Version: 04/26/2016 Date Data Arrived at EDR: 04/28/2016 Date Made Active in Reports: 06/17/2016

Number of Days to Update: 50

Source: San Diego Border Field Office

Telephone: 760-339-2777 Last EDR Contact: 07/20/2016

Next Scheduled EDR Contact: 10/07/2016

Data Release Frequency: Varies

INYO COUNTY:

CUPA Facility List

Cupa facility list.

Date of Government Version: 09/10/2013 Date Data Arrived at EDR: 09/11/2013 Date Made Active in Reports: 10/14/2013

Number of Days to Update: 33

Source: Inyo County Environmental Health Services

Telephone: 760-878-0238 Last EDR Contact: 08/17/2016

Next Scheduled EDR Contact: 12/05/2016

Data Release Frequency: Varies

KERN COUNTY:

Underground Storage Tank Sites & Tank Listing Kern County Sites and Tanks Listing.

Date of Government Version: 05/16/2016 Date Data Arrived at EDR: 05/20/2016 Date Made Active in Reports: 08/08/2016

Number of Days to Update: 80

Source: Kern County Environment Health Services Department

Telephone: 661-862-8700 Last EDR Contact: 08/03/2016

Next Scheduled EDR Contact: 11/21/2016 Data Release Frequency: Quarterly

KINGS COUNTY:

CUPA Facility List

A listing of sites included in the county's Certified Unified Program Agency database. California's Secretary for Environmental Protection established the unified hazardous materials and hazardous waste regulatory program as required by chapter 6.11 of the California Health and Safety Code. The Unified Program consolidates the administration, permits, inspections, and enforcement activities.

Date of Government Version: 05/25/2016 Date Data Arrived at EDR: 05/27/2016 Date Made Active in Reports: 06/22/2016

Number of Days to Update: 26

Source: Kings County Department of Public Health

Telephone: 559-584-1411 Last EDR Contact: 08/17/2016

Next Scheduled EDR Contact: 12/05/2016
Data Release Frequency: Varies

LAKE COUNTY:

CUPA Facility List Cupa facility list

> Date of Government Version: 04/26/2016 Date Data Arrived at EDR: 04/27/2016 Date Made Active in Reports: 06/17/2016

Number of Days to Update: 51

Source: Lake County Environmental Health

Telephone: 707-263-1164 Last EDR Contact: 08/19/2016

Next Scheduled EDR Contact: 10/31/2016 Data Release Frequency: Varies

LOS ANGELES COUNTY:

San Gabriel Valley Areas of Concern

San Gabriel Valley areas where VOC contamination is at or above the MCL as designated by region 9 EPA office.

Date of Government Version: 03/30/2009 Date Data Arrived at EDR: 03/31/2009 Date Made Active in Reports: 10/23/2009

Number of Days to Update: 206

Source: EPA Region 9 Telephone: 415-972-3178 Last EDR Contact: 06/15/2016

Next Scheduled EDR Contact: 07/04/2016
Data Release Frequency: No Update Planned

HMS: Street Number List

Industrial Waste and Underground Storage Tank Sites.

Date of Government Version: 07/05/2016 Date Data Arrived at EDR: 07/12/2016 Date Made Active in Reports: 08/18/2016

Number of Days to Update: 37

Source: Department of Public Works

Telephone: 626-458-3517 Last EDR Contact: 07/07/2016

Next Scheduled EDR Contact: 10/24/2016 Data Release Frequency: Semi-Annually

List of Solid Waste Facilities

Solid Waste Facilities in Los Angeles County.

Date of Government Version: 04/18/2016 Date Data Arrived at EDR: 04/20/2016 Date Made Active in Reports: 06/01/2016

Number of Days to Update: 42

Source: La County Department of Public Works

Telephone: 818-458-5185 Last EDR Contact: 07/19/2016

Next Scheduled EDR Contact: 10/31/2016

Data Release Frequency: Varies

City of Los Angeles Landfills

Landfills owned and maintained by the City of Los Angeles.

Date of Government Version: 01/01/2016 Date Data Arrived at EDR: 01/26/2016 Date Made Active in Reports: 03/22/2016

Number of Days to Update: 56

Source: Engineering & Construction Division

Telephone: 213-473-7869 Last EDR Contact: 07/18/2016

Next Scheduled EDR Contact: 10/31/2016

Data Release Frequency: Varies

Site Mitigation List

Industrial sites that have had some sort of spill or complaint.

Date of Government Version: 03/29/2016 Date Data Arrived at EDR: 04/06/2016 Date Made Active in Reports: 06/13/2016

Number of Days to Update: 68

Source: Community Health Services

Telephone: 323-890-7806 Last EDR Contact: 07/13/2016

Next Scheduled EDR Contact: 10/31/2016
Data Release Frequency: Annually

City of El Segundo Underground Storage Tank

Underground storage tank sites located in El Segundo city.

Date of Government Version: 03/30/2015 Date Data Arrived at EDR: 04/02/2015 Date Made Active in Reports: 04/13/2015

Number of Days to Update: 11

Source: City of El Segundo Fire Department

Telephone: 310-524-2236 Last EDR Contact: 07/13/2016

Next Scheduled EDR Contact: 10/31/2016

Data Release Frequency: Semi-Annually

City of Long Beach Underground Storage Tank

Underground storage tank sites located in the city of Long Beach.

Date of Government Version: 11/04/2015 Date Data Arrived at EDR: 11/13/2015 Date Made Active in Reports: 12/17/2015

Number of Days to Update: 34

Source: City of Long Beach Fire Department

Telephone: 562-570-2563 Last EDR Contact: 07/25/2016

Next Scheduled EDR Contact: 11/07/2016

Data Release Frequency: Annually

City of Torrance Underground Storage Tank

Underground storage tank sites located in the city of Torrance.

Date of Government Version: 06/23/2016 Date Data Arrived at EDR: 07/12/2016 Date Made Active in Reports: 08/09/2016

Number of Days to Update: 28

Source: City of Torrance Fire Department

Telephone: 310-618-2973 Last EDR Contact: 07/07/2016

Next Scheduled EDR Contact: 10/24/2016 Data Release Frequency: Semi-Annually

MADERA COUNTY:

CUPA Facility List

A listing of sites included in the county's Certified Unified Program Agency database. California's Secretary for Environmental Protection established the unified hazardous materials and hazardous waste regulatory program as required by chapter 6.11 of the California Health and Safety Code. The Unified Program consolidates the administration, permits, inspections, and enforcement activities.

Date of Government Version: 06/02/2016 Date Data Arrived at EDR: 06/03/2016 Date Made Active in Reports: 08/09/2016

Number of Days to Update: 67

Source: Madera County Environmental Health

Telephone: 559-675-7823 Last EDR Contact: 08/17/2016

Next Scheduled EDR Contact: 12/05/2016 Data Release Frequency: Varies

MARIN COUNTY:

Underground Storage Tank Sites

Currently permitted USTs in Marin County.

Date of Government Version: 04/07/2016 Date Data Arrived at EDR: 04/26/2016 Date Made Active in Reports: 06/01/2016

Number of Days to Update: 36

Source: Public Works Department Waste Management

Telephone: 415-499-6647 Last EDR Contact: 06/30/2016

Next Scheduled EDR Contact: 10/17/2016 Data Release Frequency: Semi-Annually

MERCED COUNTY:

CUPA Facility List
CUPA facility list.

Date of Government Version: 06/15/2016 Date Data Arrived at EDR: 06/20/2016 Date Made Active in Reports: 08/18/2016

Number of Days to Update: 59

Source: Merced County Environmental Health

Telephone: 209-381-1094 Last EDR Contact: 08/17/2016

Next Scheduled EDR Contact: 12/05/2016 Data Release Frequency: Varies

MONO COUNTY:

CUPA Facility List CUPA Facility List

> Date of Government Version: 05/25/2016 Date Data Arrived at EDR: 06/01/2016 Date Made Active in Reports: 06/22/2016

Number of Days to Update: 21

Source: Mono County Health Department

Telephone: 760-932-5580 Last EDR Contact: 05/25/2016

Next Scheduled EDR Contact: 09/12/2016 Data Release Frequency: Varies

MONTEREY COUNTY:

CUPA Facility Listing

CUPA Program listing from the Environmental Health Division.

Date of Government Version: 06/24/2016 Date Data Arrived at EDR: 06/27/2016 Date Made Active in Reports: 08/09/2016

Number of Days to Update: 43

Source: Monterey County Health Department

Telephone: 831-796-1297 Last EDR Contact: 05/23/2016

Next Scheduled EDR Contact: 09/05/2016

Data Release Frequency: Varies

NAPA COUNTY:

Sites With Reported Contamination

A listing of leaking underground storage tank sites located in Napa county.

Date of Government Version: 12/05/2011 Date Data Arrived at EDR: 12/06/2011 Date Made Active in Reports: 02/07/2012

Number of Days to Update: 63

Source: Napa County Department of Environmental Management

Telephone: 707-253-4269 Last EDR Contact: 05/25/2016

Next Scheduled EDR Contact: 09/12/2016 Data Release Frequency: No Update Planned

Closed and Operating Underground Storage Tank Sites

Underground storage tank sites located in Napa county.

Date of Government Version: 01/15/2008 Date Data Arrived at EDR: 01/16/2008 Date Made Active in Reports: 02/08/2008

Number of Days to Update: 23

Source: Napa County Department of Environmental Management

Telephone: 707-253-4269 Last EDR Contact: 05/25/2016

Next Scheduled EDR Contact: 09/12/2016
Data Release Frequency: No Update Planned

NEVADA COUNTY:

CUPA Facility List

CUPA facility list.

Date of Government Version: 04/18/2016 Date Data Arrived at EDR: 05/06/2016 Date Made Active in Reports: 06/17/2016

Number of Days to Update: 42

Source: Community Development Agency

Telephone: 530-265-1467 Last EDR Contact: 07/27/2016

Next Scheduled EDR Contact: 11/14/2016 Data Release Frequency: Varies

ORANGE COUNTY:

List of Industrial Site Cleanups

Petroleum and non-petroleum spills.

Date of Government Version: 05/01/2016 Date Data Arrived at EDR: 05/17/2016 Date Made Active in Reports: 06/21/2016

Number of Days to Update: 35

Source: Health Care Agency Telephone: 714-834-3446 Last EDR Contact: 08/08/2016

Next Scheduled EDR Contact: 11/21/2016 Data Release Frequency: Annually

List of Underground Storage Tank Cleanups

Orange County Underground Storage Tank Cleanups (LUST).

Date of Government Version: 05/01/2016 Date Data Arrived at EDR: 05/17/2016 Date Made Active in Reports: 06/21/2016

Number of Days to Update: 35

Source: Health Care Agency Telephone: 714-834-3446 Last EDR Contact: 08/08/2016

Next Scheduled EDR Contact: 11/21/2016 Data Release Frequency: Quarterly

List of Underground Storage Tank Facilities

Orange County Underground Storage Tank Facilities (UST).

Date of Government Version: 05/01/2016 Date Data Arrived at EDR: 05/11/2016 Date Made Active in Reports: 06/01/2016

Number of Days to Update: 21

Source: Health Care Agency Telephone: 714-834-3446 Last EDR Contact: 08/09/2016

Next Scheduled EDR Contact: 11/21/2016 Data Release Frequency: Quarterly

PLACER COUNTY:

Master List of Facilities

List includes aboveground tanks, underground tanks and cleanup sites.

Date of Government Version: 06/16/2016 Date Data Arrived at EDR: 06/20/2016 Date Made Active in Reports: 08/09/2016

Number of Days to Update: 50

Source: Placer County Health and Human Services

Telephone: 530-745-2363 Last EDR Contact: 06/15/2016

Next Scheduled EDR Contact: 09/19/2016 Data Release Frequency: Semi-Annually

RIVERSIDE COUNTY:

Listing of Underground Tank Cleanup Sites

Riverside County Underground Storage Tank Cleanup Sites (LUST).

Date of Government Version: 04/13/2016 Date Data Arrived at EDR: 04/15/2016 Date Made Active in Reports: 05/09/2016

Number of Days to Update: 24

Source: Department of Environmental Health

Telephone: 951-358-5055 Last EDR Contact: 06/20/2016

Next Scheduled EDR Contact: 10/03/2016 Data Release Frequency: Quarterly

Underground Storage Tank Tank List

Underground storage tank sites located in Riverside county.

Date of Government Version: 07/13/2016 Date Data Arrived at EDR: 07/18/2016 Date Made Active in Reports: 08/08/2016

Number of Days to Update: 21

Source: Department of Environmental Health

Telephone: 951-358-5055 Last EDR Contact: 06/20/2016

Next Scheduled EDR Contact: 10/03/2016 Data Release Frequency: Quarterly

SACRAMENTO COUNTY:

Toxic Site Clean-Up List

List of sites where unauthorized releases of potentially hazardous materials have occurred.

Date of Government Version: 05/02/2016 Date Data Arrived at EDR: 07/06/2016 Date Made Active in Reports: 08/18/2016

Number of Days to Update: 43

Source: Sacramento County Environmental Management

Telephone: 916-875-8406 Last EDR Contact: 07/06/2016

Next Scheduled EDR Contact: 10/17/2016 Data Release Frequency: Quarterly

Master Hazardous Materials Facility List

Any business that has hazardous materials on site - hazardous material storage sites, underground storage tanks, waste generators.

Date of Government Version: 05/02/2016 Date Data Arrived at EDR: 07/06/2016 Date Made Active in Reports: 08/18/2016

Number of Days to Update: 43

Source: Sacramento County Environmental Management

Telephone: 916-875-8406 Last EDR Contact: 07/05/2016

Next Scheduled EDR Contact: 10/17/2016 Data Release Frequency: Quarterly

SAN BERNARDINO COUNTY:

Hazardous Material Permits

This listing includes underground storage tanks, medical waste handlers/generators, hazardous materials handlers, hazardous waste generators, and waste oil generators/handlers.

Date of Government Version: 06/09/2016 Date Data Arrived at EDR: 06/10/2016 Date Made Active in Reports: 07/20/2016

Number of Days to Update: 40

Source: San Bernardino County Fire Department Hazardous Materials Division

Telephone: 909-387-3041 Last EDR Contact: 08/08/2016

Next Scheduled EDR Contact: 11/21/2016 Data Release Frequency: Quarterly

SAN DIEGO COUNTY:

Hazardous Materials Management Division Database

The database includes: HE58 - This report contains the business name, site address, business phone number, establishment 'H' permit number, type of permit, and the business status. HE17 - In addition to providing the same information provided in the HE58 listing, HE17 provides inspection dates, violations received by the establishment, hazardous waste generated, the quantity, method of storage, treatment/disposal of waste and the hauler, and information on underground storage tanks. Unauthorized Release List - Includes a summary of environmental contamination cases in San Diego County (underground tank cases, non-tank cases, groundwater contamination, and soil contamination are included.)

Date of Government Version: 09/23/2013 Date Data Arrived at EDR: 09/24/2013 Date Made Active in Reports: 10/17/2013

Number of Days to Update: 23

Source: Hazardous Materials Management Division

Telephone: 619-338-2268 Last EDR Contact: 06/02/2016

Next Scheduled EDR Contact: 09/19/2016 Data Release Frequency: Quarterly

Solid Waste Facilities

San Diego County Solid Waste Facilities.

Date of Government Version: 10/31/2015 Date Data Arrived at EDR: 11/07/2015 Date Made Active in Reports: 01/04/2016

Number of Days to Update: 58

Source: Department of Health Services

Telephone: 619-338-2209 Last EDR Contact: 07/20/2016

Next Scheduled EDR Contact: 10/07/2016 Data Release Frequency: Varies

Environmental Case Listing

The listing contains all underground tank release cases and projects pertaining to properties contaminated with hazardous substances that are actively under review by the Site Assessment and Mitigation Program.

Date of Government Version: 03/23/2010 Date Data Arrived at EDR: 06/15/2010 Date Made Active in Reports: 07/09/2010

Number of Days to Update: 24

Source: San Diego County Department of Environmental Health

Telephone: 619-338-2371 Last EDR Contact: 06/02/2016

Next Scheduled EDR Contact: 09/19/2016 Data Release Frequency: No Update Planned

SAN FRANCISCO COUNTY:

Local Oversite Facilities

A listing of leaking underground storage tank sites located in San Francisco county.

Date of Government Version: 09/19/2008 Date Data Arrived at EDR: 09/19/2008 Date Made Active in Reports: 09/29/2008

Number of Days to Update: 10

Source: Department Of Public Health San Francisco County

Telephone: 415-252-3920 Last EDR Contact: 08/03/2016

Next Scheduled EDR Contact: 11/21/2016 Data Release Frequency: Quarterly

Underground Storage Tank Information

Underground storage tank sites located in San Francisco county.

Date of Government Version: 11/29/2010 Date Data Arrived at EDR: 03/10/2011 Date Made Active in Reports: 03/15/2011

Number of Days to Update: 5

Source: Department of Public Health Telephone: 415-252-3920 Last EDR Contact: 08/03/2016

Next Scheduled EDR Contact: 11/21/2016 Data Release Frequency: Quarterly

SAN JOAQUIN COUNTY:

San Joaquin Co. UST

A listing of underground storage tank locations in San Joaquin county.

Date of Government Version: 06/16/2016 Date Data Arrived at EDR: 06/20/2016 Date Made Active in Reports: 08/08/2016

Number of Days to Update: 49

Source: Environmental Health Department

Telephone: N/A

Last EDR Contact: 06/15/2016

Next Scheduled EDR Contact: 10/03/2016 Data Release Frequency: Semi-Annually

SAN LUIS OBISPO COUNTY:

CUPA Facility List

Cupa Facility List.

Date of Government Version: 05/23/2016 Date Data Arrived at EDR: 05/24/2016 Date Made Active in Reports: 06/21/2016

Number of Days to Update: 28

Source: San Luis Obispo County Public Health Department

Telephone: 805-781-5596 Last EDR Contact: 08/17/2016

Next Scheduled EDR Contact: 12/05/2016

Data Release Frequency: Varies

SAN MATEO COUNTY:

Business Inventory

List includes Hazardous Materials Business Plan, hazardous waste generators, and underground storage tanks.

Date of Government Version: 06/02/2016 Date Data Arrived at EDR: 06/07/2016 Date Made Active in Reports: 06/22/2016

Number of Days to Update: 15

Source: San Mateo County Environmental Health Services Division

Telephone: 650-363-1921 Last EDR Contact: 05/27/2016

Next Scheduled EDR Contact: 09/26/2016 Data Release Frequency: Annually

Fuel Leak List

A listing of leaking underground storage tank sites located in San Mateo county.

Date of Government Version: 06/09/2016 Date Data Arrived at EDR: 06/13/2016 Date Made Active in Reports: 08/09/2016

Number of Days to Update: 57

Source: San Mateo County Environmental Health Services Division

Telephone: 650-363-1921 Last EDR Contact: 06/08/2016

Next Scheduled EDR Contact: 09/26/2016 Data Release Frequency: Semi-Annually

SANTA BARBARA COUNTY:

CUPA Facility Listing

CUPA Program Listing from the Environmental Health Services division.

Date of Government Version: 09/08/2011 Date Data Arrived at EDR: 09/09/2011 Date Made Active in Reports: 10/07/2011

Number of Days to Update: 28

Source: Santa Barbara County Public Health Department

Telephone: 805-686-8167 Last EDR Contact: 08/17/2016

Next Scheduled EDR Contact: 12/05/2016 Data Release Frequency: Varies

SANTA CLARA COUNTY:

Cupa Facility List Cupa facility list

Date of Government Version: 05/25/2016 Date Data Arrived at EDR: 05/26/2016 Date Made Active in Reports: 06/22/2016

Number of Days to Update: 27

Source: Department of Environmental Health

Telephone: 408-918-1973 Last EDR Contact: 08/17/2016

Next Scheduled EDR Contact: 12/05/2016 Data Release Frequency: Varies

HIST LUST - Fuel Leak Site Activity Report

A listing of open and closed leaking underground storage tanks. This listing is no longer updated by the county. Leaking underground storage tanks are now handled by the Department of Environmental Health.

Date of Government Version: 03/29/2005 Date Data Arrived at EDR: 03/30/2005 Date Made Active in Reports: 04/21/2005

Number of Days to Update: 22

Source: Santa Clara Valley Water District

Telephone: 408-265-2600 Last EDR Contact: 03/23/2009

Next Scheduled EDR Contact: 06/22/2009

Data Release Frequency: No Update Planned

LOP Listing

A listing of leaking underground storage tanks located in Santa Clara county.

Date of Government Version: 03/03/2014 Date Data Arrived at EDR: 03/05/2014 Date Made Active in Reports: 03/18/2014

Number of Days to Update: 13

Source: Department of Environmental Health

Telephone: 408-918-3417 Last EDR Contact: 05/25/2016

Next Scheduled EDR Contact: 09/12/2016 Data Release Frequency: Annually

Hazardous Material Facilities

Hazardous material facilities, including underground storage tank sites.

Date of Government Version: 05/26/2016 Date Data Arrived at EDR: 06/01/2016 Date Made Active in Reports: 07/20/2016

Number of Days to Update: 49

Source: City of San Jose Fire Department

Telephone: 408-535-7694 Last EDR Contact: 08/03/2016

Next Scheduled EDR Contact: 11/21/2016 Data Release Frequency: Annually

SANTA CRUZ COUNTY:

CUPA Facility List

CUPA facility listing.

Date of Government Version: 05/31/2016 Date Data Arrived at EDR: 06/02/2016 Date Made Active in Reports: 06/21/2016

Number of Days to Update: 19

Source: Santa Cruz County Environmental Health

Telephone: 831-464-2761 Last EDR Contact: 08/17/2016

Next Scheduled EDR Contact: 12/05/2016

Data Release Frequency: Varies

SHASTA COUNTY:

CUPA Facility List

Cupa Facility List.

Date of Government Version: 06/14/2016 Date Data Arrived at EDR: 06/16/2016 Date Made Active in Reports: 08/09/2016

Number of Days to Update: 54

Source: Shasta County Department of Resource Management

Telephone: 530-225-5789 Last EDR Contact: 05/23/2016

Next Scheduled EDR Contact: 09/05/2016

Data Release Frequency: Varies

SOLANO COUNTY:

Leaking Underground Storage Tanks

A listing of leaking underground storage tank sites located in Solano county.

Date of Government Version: 06/09/2016 Date Data Arrived at EDR: 06/13/2016 Date Made Active in Reports: 08/09/2016

Number of Days to Update: 57

Source: Solano County Department of Environmental Management

Telephone: 707-784-6770 Last EDR Contact: 06/08/2016

Next Scheduled EDR Contact: 09/26/2016 Data Release Frequency: Quarterly

Underground Storage Tanks

Underground storage tank sites located in Solano county.

Date of Government Version: 06/09/2016 Date Data Arrived at EDR: 06/14/2016 Date Made Active in Reports: 08/08/2016

Number of Days to Update: 55

Source: Solano County Department of Environmental Management

Telephone: 707-784-6770 Last EDR Contact: 06/08/2016

Next Scheduled EDR Contact: 09/26/2016 Data Release Frequency: Quarterly

SONOMA COUNTY:

Cupa Facility List

Cupa Facility list

Date of Government Version: 07/10/2016 Date Data Arrived at EDR: 07/12/2016 Date Made Active in Reports: 08/09/2016

Number of Days to Update: 28

Source: County of Sonoma Fire & Emergency Services Department

Telephone: 707-565-1174 Last EDR Contact: 07/07/2016

Next Scheduled EDR Contact: 10/10/2016 Data Release Frequency: Varies

Leaking Underground Storage Tank Sites

A listing of leaking underground storage tank sites located in Sonoma county.

Date of Government Version: 07/01/2016 Date Data Arrived at EDR: 07/05/2016 Date Made Active in Reports: 08/18/2016

Number of Days to Update: 44

Source: Department of Health Services

Telephone: 707-565-6565 Last EDR Contact: 06/24/2016

Next Scheduled EDR Contact: 10/10/2016 Data Release Frequency: Quarterly

SUTTER COUNTY:

Underground Storage Tanks

Underground storage tank sites located in Sutter county.

Date of Government Version: 06/02/2016 Date Data Arrived at EDR: 06/07/2016 Date Made Active in Reports: 06/23/2016

Number of Days to Update: 16

Source: Sutter County Department of Agriculture

Telephone: 530-822-7500 Last EDR Contact: 06/02/2016

Next Scheduled EDR Contact: 09/19/2016 Data Release Frequency: Semi-Annually

TUOLUMNE COUNTY:

CUPA Facility List

Cupa facility list

Date of Government Version: 05/03/2016 Date Data Arrived at EDR: 05/10/2016 Date Made Active in Reports: 06/17/2016

Number of Days to Update: 38

Source: Divison of Environmental Health

Telephone: 209-533-5633 Last EDR Contact: 08/03/2016

Next Scheduled EDR Contact: 10/07/2016 Data Release Frequency: Varies

VENTURA COUNTY:

Business Plan, Hazardous Waste Producers, and Operating Underground Tanks

The BWT list indicates by site address whether the Environmental Health Division has Business Plan (B), Waste Producer (W), and/or Underground Tank (T) information.

Date of Government Version: 03/28/2016 Date Data Arrived at EDR: 04/29/2016 Date Made Active in Reports: 06/17/2016

Number of Days to Update: 49

Source: Ventura County Environmental Health Division

Telephone: 805-654-2813 Last EDR Contact: 07/25/2016

Next Scheduled EDR Contact: 11/07/2016 Data Release Frequency: Quarterly

Inventory of Illegal Abandoned and Inactive Sites

Ventura County Inventory of Closed, Illegal Abandoned, and Inactive Sites.

Date of Government Version: 12/01/2011 Date Data Arrived at EDR: 12/01/2011 Date Made Active in Reports: 01/19/2012

Number of Days to Update: 49

Source: Environmental Health Division

Telephone: 805-654-2813 Last EDR Contact: 06/28/2016

Next Scheduled EDR Contact: 10/17/2016 Data Release Frequency: Annually

Listing of Underground Tank Cleanup Sites

Ventura County Underground Storage Tank Cleanup Sites (LUST).

Date of Government Version: 05/29/2008 Date Data Arrived at EDR: 06/24/2008 Date Made Active in Reports: 07/31/2008

Number of Days to Update: 37

Source: Environmental Health Division

Telephone: 805-654-2813 Last EDR Contact: 08/10/2016

Next Scheduled EDR Contact: 11/28/2016 Data Release Frequency: Quarterly

Medical Waste Program List

To protect public health and safety and the environment from potential exposure to disease causing agents, the Environmental Health Division Medical Waste Program regulates the generation, handling, storage, treatment and disposal of medical waste throughout the County.

Date of Government Version: 03/28/2016 Date Data Arrived at EDR: 04/29/2016 Date Made Active in Reports: 06/22/2016

Number of Days to Update: 54

Source: Ventura County Resource Management Agency

Telephone: 805-654-2813 Last EDR Contact: 07/25/2016

Next Scheduled EDR Contact: 11/07/2016 Data Release Frequency: Quarterly

Underground Tank Closed Sites List

Ventura County Operating Underground Storage Tank Sites (UST)/Underground Tank Closed Sites List.

Date of Government Version: 05/26/2016 Date Data Arrived at EDR: 06/16/2016 Date Made Active in Reports: 08/09/2016

Number of Days to Update: 54

Source: Environmental Health Division Telephone: 805-654-2813

Last EDR Contact: 06/16/2016

Next Scheduled EDR Contact: 09/26/2016 Data Release Frequency: Quarterly

YOLO COUNTY:

Underground Storage Tank Comprehensive Facility Report Underground storage tank sites located in Yolo county.

Date of Government Version: 06/30/2016 Date Data Arrived at EDR: 07/05/2016 Date Made Active in Reports: 08/09/2016

Number of Days to Update: 35

Source: Yolo County Department of Health

Telephone: 530-666-8646 Last EDR Contact: 06/30/2016

Next Scheduled EDR Contact: 10/17/2016 Data Release Frequency: Annually

YUBA COUNTY:

CUPA Facility List

CUPA facility listing for Yuba County.

Date of Government Version: 04/29/2016 Date Data Arrived at EDR: 05/03/2016 Date Made Active in Reports: 06/17/2016

Number of Days to Update: 45

Source: Yuba County Environmental Health Department

Telephone: 530-749-7523 Last EDR Contact: 07/27/2016

Next Scheduled EDR Contact: 11/14/2016

Data Release Frequency: Varies

OTHER DATABASE(S)

Depending on the geographic area covered by this report, the data provided in these specialty databases may or may not be complete. For example, the existence of wetlands information data in a specific report does not mean that all wetlands in the area covered by the report are included. Moreover, the absence of any reported wetlands information does not necessarily mean that wetlands do not exist in the area covered by the report.

CT MANIFEST: Hazardous Waste Manifest Data

Facility and manifest data. Manifest is a document that lists and tracks hazardous waste from the generator through transporters to a tsd facility.

Date of Government Version: 07/30/2013 Date Data Arrived at EDR: 08/19/2013 Date Made Active in Reports: 10/03/2013

Number of Days to Update: 45

Source: Department of Energy & Environmental Protection

Telephone: 860-424-3375 Last EDR Contact: 08/10/2016

Next Scheduled EDR Contact: 11/28/2016
Data Release Frequency: No Update Planned

NJ MANIFEST: Manifest Information

Hazardous waste manifest information.

Date of Government Version: 12/31/2013 Date Data Arrived at EDR: 07/17/2015 Date Made Active in Reports: 08/12/2015

Number of Days to Update: 26

Source: Department of Environmental Protection

Telephone: N/A

Last EDR Contact: 07/11/2016

Next Scheduled EDR Contact: 10/24/2016 Data Release Frequency: Annually

NY MANIFEST: Facility and Manifest Data

Manifest is a document that lists and tracks hazardous waste from the generator through transporters to a TSD facility.

Date of Government Version: 05/01/2016 Date Data Arrived at EDR: 05/06/2016 Date Made Active in Reports: 06/17/2016

Number of Days to Update: 42

Source: Department of Environmental Conservation

Telephone: 518-402-8651 Last EDR Contact: 08/03/2016

Next Scheduled EDR Contact: 11/14/2016 Data Release Frequency: Annually

PA MANIFEST: Manifest Information

Hazardous waste manifest information.

Date of Government Version: 12/31/2014 Date Data Arrived at EDR: 07/24/2015 Date Made Active in Reports: 08/18/2015

Number of Days to Update: 25

Source: Department of Environmental Protection

Telephone: 717-783-8990 Last EDR Contact: 07/18/2016

Next Scheduled EDR Contact: 10/31/2016 Data Release Frequency: Annually

RI MANIFEST: Manifest information

Hazardous waste manifest information

Date of Government Version: 12/31/2013 Date Data Arrived at EDR: 06/19/2015 Date Made Active in Reports: 07/15/2015

Number of Days to Update: 26

Source: Department of Environmental Management

Telephone: 401-222-2797 Last EDR Contact: 08/01/2016

Next Scheduled EDR Contact: 09/05/2016 Data Release Frequency: Annually

WI MANIFEST: Manifest Information

Hazardous waste manifest information.

Date of Government Version: 12/31/2015 Date Data Arrived at EDR: 04/14/2016 Date Made Active in Reports: 06/03/2016

Number of Days to Update: 50

Source: Department of Natural Resources

Telephone: N/A

Last EDR Contact: 06/13/2016

Next Scheduled EDR Contact: 09/26/2016 Data Release Frequency: Annually

Oil/Gas Pipelines

Source: PennWell Corporation

Petroleum Bundle (Crude Oil, Refined Products, Petrochemicals, Gas Liquids (LPG/NGL), and Specialty Gases (Miscellaneous)) N = Natural Gas Bundle (Natural Gas, Gas Liquids (LPG/NGL), and Specialty Gases (Miscellaneous)). This map includes information copyrighted by PennWell Corporation. This information is provided on a best effort basis and PennWell Corporation does not guarantee its accuracy nor warrant its fitness for any particular purpose. Such information has been reprinted with the permission of PennWell.

Electric Power Transmission Line Data

Source: PennWell Corporation

This map includes information copyrighted by PennWell Corporation. This information is provided on a best effort basis and PennWell Corporation does not guarantee its accuracy nor warrant its fitness for any particular purpose. Such information has been reprinted with the permission of PennWell.

Sensitive Receptors: There are individuals deemed sensitive receptors due to their fragile immune systems and special sensitivity to environmental discharges. These sensitive receptors typically include the elderly, the sick, and children. While the location of all sensitive receptors cannot be determined, EDR indicates those buildings and facilities - schools, daycares, hospitals, medical centers, and nursing homes - where individuals who are sensitive receptors are likely to be located.

AHA Hospitals:

Source: American Hospital Association, Inc.

Telephone: 312-280-5991

The database includes a listing of hospitals based on the American Hospital Association's annual survey of hospitals.

Medical Centers: Provider of Services Listing

Source: Centers for Medicare & Medicaid Services

Telephone: 410-786-3000

A listing of hospitals with Medicare provider number, produced by Centers of Medicare & Medicaid Services,

a federal agency within the U.S. Department of Health and Human Services.

Nursing Homes

Source: National Institutes of Health

Telephone: 301-594-6248

Information on Medicare and Medicaid certified nursing homes in the United States.

Public Schools

Source: National Center for Education Statistics

Telephone: 202-502-7300

The National Center for Education Statistics' primary database on elementary

and secondary public education in the United States. It is a comprehensive, annual, national statistical database of all public elementary and secondary schools and school districts, which contains data that are comparable across all states.

Private Schools

Source: National Center for Education Statistics

Telephone: 202-502-7300

The National Center for Education Statistics' primary database on private school locations in the United States.

Daycare Centers: Licensed Facilities Source: Department of Social Services

Telephone: 916-657-4041

Flood Zone Data: This data, available in select counties across the country, was obtained by EDR in 2003 & 2011 from the Federal Emergency Management Agency (FEMA). Data depicts 100-year and 500-year flood zones as defined by FEMA.

NWI: National Wetlands Inventory. This data, available in select counties across the country, was obtained by EDR in 2002, 2005 and 2010 from the U.S. Fish and Wildlife Service.

State Wetlands Data: Wetland Inventory Source: Department of Fish & Game

Telephone: 916-445-0411

Current USGS 7.5 Minute Topographic Map Source: U.S. Geological Survey

STREET AND ADDRESS INFORMATION

© 2015 TomTom North America, Inc. All rights reserved. This material is proprietary and the subject of copyright protection and other intellectual property rights owned by or licensed to Tele Atlas North America, Inc. The use of this material is subject to the terms of a license agreement. You will be held liable for any unauthorized copying or disclosure of this material.

GEOCHECK®-PHYSICAL SETTING SOURCE ADDENDUM

TARGET PROPERTY ADDRESS

KESWICK STREET PARK 12136 W. KESWICK STREET NORTH HOLLYWOOD, CA 91605

TARGET PROPERTY COORDINATES

Latitude (North): 34.209905 - 34° 12' 35.66" Longitude (West): 118.397747 - 118° 23' 51.89"

Universal Tranverse Mercator: Zone 11 UTM X (Meters): 371231.8 UTM Y (Meters): 3786118.2

Elevation: 785 ft. above sea level

USGS TOPOGRAPHIC MAP

Target Property Map: 5630789 VAN NUYS, CA

Version Date: 2012

EDR's GeoCheck Physical Setting Source Addendum is provided to assist the environmental professional in forming an opinion about the impact of potential contaminant migration.

Assessment of the impact of contaminant migration generally has two principal investigative components:

- 1. Groundwater flow direction, and
- 2. Groundwater flow velocity.

Groundwater flow direction may be impacted by surface topography, hydrology, hydrogeology, characteristics of the soil, and nearby wells. Groundwater flow velocity is generally impacted by the nature of the geologic strata.

GROUNDWATER FLOW DIRECTION INFORMATION

Groundwater flow direction for a particular site is best determined by a qualified environmental professional using site-specific well data. If such data is not reasonably ascertainable, it may be necessary to rely on other sources of information, such as surface topographic information, hydrologic information, hydrogeologic data collected on nearby properties, and regional groundwater flow information (from deep aquifers).

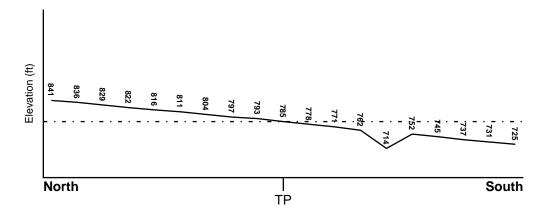
TOPOGRAPHIC INFORMATION

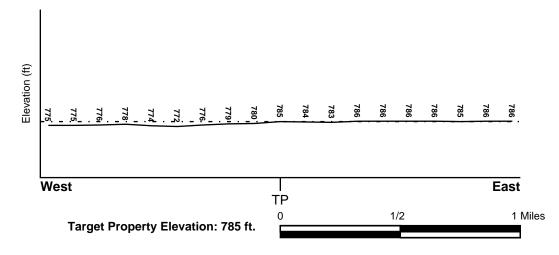
Surface topography may be indicative of the direction of surficial groundwater flow. This information can be used to assist the environmental professional in forming an opinion about the impact of nearby contaminated properties or, should contamination exist on the target property, what downgradient sites might be impacted.

TARGET PROPERTY TOPOGRAPHY

General Topographic Gradient: General South

SURROUNDING TOPOGRAPHY: ELEVATION PROFILES





Source: Topography has been determined from the USGS 7.5' Digital Elevation Model and should be evaluated on a relative (not an absolute) basis. Relative elevation information between sites of close proximity should be field verified.

HYDROLOGIC INFORMATION

Surface water can act as a hydrologic barrier to groundwater flow. Such hydrologic information can be used to assist the environmental professional in forming an opinion about the impact of nearby contaminated properties or, should contamination exist on the target property, what downgradient sites might be impacted.

Refer to the Physical Setting Source Map following this summary for hydrologic information (major waterways and bodies of water).

FEMA FLOOD ZONE

FEMA Flood Electronic Data

Target Property County LOS ANGELES, CA

YES - refer to the Overview Map and Detail Map

Flood Plain Panel at Target Property:

06037C - FEMA DFIRM Flood data

Additional Panels in search area:

Not Reported

NATIONAL WETLAND INVENTORY

NWI Electronic

NWI Quad at Target Property

Data Coverage

VAN NUYS

YES - refer to the Overview Map and Detail Map

HYDROGEOLOGIC INFORMATION

Hydrogeologic information obtained by installation of wells on a specific site can often be an indicator of groundwater flow direction in the immediate area. Such hydrogeologic information can be used to assist the environmental professional in forming an opinion about the impact of nearby contaminated properties or, should contamination exist on the target property, what downgradient sites might be impacted.

Site-Specific Hydrogeological Data*:

Search Radius: 1.25 miles Status: Not found

AQUIFLOW®

Search Radius: 1.000 Mile.

EDR has developed the AQUIFLOW Information System to provide data on the general direction of groundwater flow at specific points. EDR has reviewed reports submitted by environmental professionals to regulatory authorities at select sites and has extracted the date of the report, groundwater flow direction as determined hydrogeologically, and the depth to water table.

 MAP ID
 FROM TP
 GROUNDWATER FLOW

 Not Reported
 GROUNDWATER FLOW

GROUNDWATER FLOW VELOCITY INFORMATION

Groundwater flow velocity information for a particular site is best determined by a qualified environmental professional using site specific geologic and soil strata data. If such data are not reasonably ascertainable, it may be necessary to rely on other sources of information, including geologic age identification, rock stratigraphic unit and soil characteristics data collected on nearby properties and regional soil information. In general, contaminant plumes move more quickly through sandy-gravelly types of soils than silty-clayey types of soils.

GEOLOGIC INFORMATION IN GENERAL AREA OF TARGET PROPERTY

Geologic information can be used by the environmental professional in forming an opinion about the relative speed at which contaminant migration may be occurring.

ROCK STRATIGRAPHIC UNIT

GEOLOGIC AGE IDENTIFICATION

Era: Cenozoic Category: Stratifed Sequence

System: Quaternary Series: Quaternary

Code: Q (decoded above as Era, System & Series)

Geologic Age and Rock Stratigraphic Unit Source: P.G. Schruben, R.E. Arndt and W.J. Bawiec, Geology of the Conterminous U.S. at 1:2,500,000 Scale - a digital representation of the 1974 P.B. King and H.M. Beikman Map, USGS Digital Data Series DDS - 11 (1994).

DOMINANT SOIL COMPOSITION IN GENERAL AREA OF TARGET PROPERTY

The U.S. Department of Agriculture's (USDA) Soil Conservation Service (SCS) leads the National Cooperative Soil Survey (NCSS) and is responsible for collecting, storing, maintaining and distributing soil survey information for privately owned lands in the United States. A soil map in a soil survey is a representation of soil patterns in a landscape. Soil maps for STATSGO are compiled by generalizing more detailed (SSURGO) soil survey maps. The following information is based on Soil Conservation Service STATSGO data.

Soil Component Name: URBAN LAND

Soil Surface Texture: variable

Hydrologic Group: Not reported

Soil Drainage Class: Not reported

Hydric Status: Soil does not meet the requirements for a hydric soil.

Corrosion Potential - Uncoated Steel: Not Reported

Depth to Bedrock Min: > 10 inches

Depth to Bedrock Max: > 10 inches

Soil Layer Information							
	Boui	ndary		Classif	ication		
Layer	Upper	Lower	Soil Texture Class	AASHTO Group	Unified Soil	Permeability Rate (in/hr)	Soil Reaction (pH)
1	0 inches	6 inches	variable	Not reported	Not reported	Max: 0.00 Min: 0.00	Max: 0.00 Min: 0.00

OTHER SOIL TYPES IN AREA

Based on Soil Conservation Service STATSGO data, the following additional subordinant soil types may appear within the general area of target property.

Soil Surface Textures: loam

clay silt loam loamy sand sandy loam fine sand clay loam

gravelly - sandy loam

coarse sand gravelly - sand

sand

Surficial Soil Types: loam

clay silt loam loamy sand sandy loam fine sand clay loam

gravelly - sandy loam coarse sand

gravelly - sand

sand

Shallow Soil Types: fine sandy loam

gravelly - loam

sand silty clay

Deeper Soil Types: stratified

clay loam silty clay loam gravelly - sandy loam

coarse sand

sand

weathered bedrock very fine sandy loam

LOCAL / REGIONAL WATER AGENCY RECORDS

EDR Local/Regional Water Agency records provide water well information to assist the environmental professional in assessing sources that may impact ground water flow direction, and in forming an opinion about the impact of contaminant migration on nearby drinking water wells.

WELL SEARCH DISTANCE INFORMATION

DATABASE SEARCH DISTANCE (miles)

Federal USGS 1.000

Federal FRDS PWS Nearest PWS within 0.001 miles

State Database 1.000

FEDERAL USGS WELL INFORMATION

MAP ID WELL ID LOCATION FROM TP

No Wells Found

FEDERAL FRDS PUBLIC WATER SUPPLY SYSTEM INFORMATION

MAP ID WELL ID LOCATION FROM TP

No PWS System Found

Note: PWS System location is not always the same as well location.

STATE DATABASE WELL INFORMATION

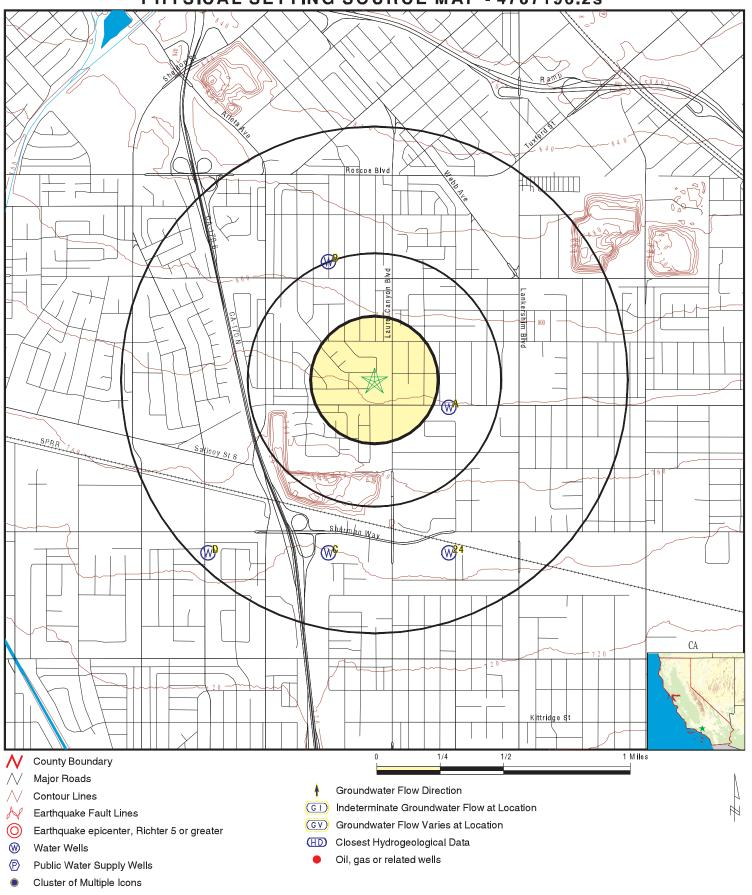
MAP ID	WELL ID	LOCATION FROM TP
	2169	1/4 - 1/2 Mile ESE
A2	2168	1/4 - 1/2 Mile ESE
A3	2167	1/4 - 1/2 Mile ESE
A4	2170	1/4 - 1/2 Mile ESE
A5	2173	1/4 - 1/2 Mile ESE
A6	2172	1/4 - 1/2 Mile ESE
A7	2171	1/4 - 1/2 Mile ESE
B8	2160	1/2 - 1 Mile NNW
B9	2162	1/2 - 1 Mile NNW
B10	2158	1/2 - 1 Mile NNW
B11	2159	1/2 - 1 Mile NNW
B12	2165	1/2 - 1 Mile NNW
B13	2166	1/2 - 1 Mile NNW
B14	2163	1/2 - 1 Mile NNW
B15	2164	1/2 - 1 Mile NNW
C16	636	1/2 - 1 Mile SSW
C17	637	1/2 - 1 Mile SSW
C18	634	1/2 - 1 Mile SSW
C19	635	1/2 - 1 Mile SSW
C20	640	1/2 - 1 Mile SSW

GEOCHECK[®] - PHYSICAL SETTING SOURCE SUMMARY

STATE DATABASE WELL INFORMATION

MAP ID	WELL ID	LOCATION FROM TP
C21	641	1/2 - 1 Mile SSW
C22	638	1/2 - 1 Mile SSW
C23	639	1/2 - 1 Mile SSW
24	530	1/2 - 1 Mile SSE
D25	642	1/2 - 1 Mile SW
D26	643	1/2 - 1 Mile SW
D27	644	1/2 - 1 Mile SW

PHYSICAL SETTING SOURCE MAP - 4707196.2s



SITE NAME: Keswick Street Park ADDRESS: 12136 W. Keswick Street North Hollywood CA 91605

34.209905 / 118.397747

LAT/LONG:

CLIENT: California Environmental CONTACT: Gregory Buensuceso INQUIRY#: 4707196.2s

DATE: August 22, 2016 5:49 pm

Copyright © 2016 EDR, Inc. © 2015 TomTom Rel. 2015.

Map ID Direction Distance

Database EDR ID Number Elevation

A1 ESE 1/4 - 1/2 Mile

Lower

CA WELLS 2169

Water System Information:

Prime Station Code: 02N/15W-35J02 S User ID: MET FRDS Number: 1910067130 County: Los Angeles

District Number: Station Type: WELL/AMBNT/MUN/INTAKE 15

Water Type: Well/Groundwater Well Status: Active Raw

341230.0 1182330.0 1,000 Feet (10 Seconds) Source Lat/Long: Precision:

Source Name: **RINALDI TOLUCA WELL 13**

System Number: 1910067

System Name: LOS ANGELES-CITY, DEPT. OF WATER & POWER

Organization That Operates System:

P.O. BOX 51111, ROOM 1420 LOS ANGELES, CA 90051

Pop Served: 3700000 Connections: 657422

Area Served: LOS ANGELES

Sample Collected: 18-MAR-14 Findings: . 0.533 UG/L

Chemical: **TETRACHLOROETHYLENE**

Sample Collected: Findings: 18-MAR-14 . 7.93 UG/L

Chemical: **TRICHLOROETHYLENE**

Sample Collected: 22-MAY-14 Findings: . 3.2 UG/L

VANADIUM Chemical:

Chemical:

Sample Collected: 22-MAY-14 Findings: . 1.59 UG/L

Chemical: **TETRACHLOROETHYLENE**

Sample Collected: 22-MAY-14 Findings: . 18.7 UG/L Chemical: **TRICHLOROETHYLENE**

Sample Collected: 24-JUN-14 Findings: . 1.74 UG/L

Chemical: **TETRACHLOROETHYLENE**

Sample Collected: 24-JUN-14 Findings: . 18.5 UG/L

TRICHLOROETHYLENE

Sample Collected: 29-JUL-14 Findings: . 2.43 UG/L TETRACHLOROETHYLENE Chemical:

Sample Collected: 29-JUL-14 Findings: . 23.8 UG/L

Chemical: **TRICHLOROETHYLENE**

Sample Collected: 29-JUL-14 Findings: . 0.528 UG/L

Chemical: CIS-1,2-DICHLOROETHYLENE

Sample Collected: 21-AUG-14 Findings: . 3.29 UG/L Chemical: **TETRACHLOROETHYLENE**

Sample Collected: 21-AUG-14 Findings: . 28.4 UG/L

TRICHLOROETHYLENE Chemical:

21-AUG-14 . 0.705 UG/L Sample Collected: Findings:

CIS-1,2-DICHLOROETHYLENE Chemical:

Sample Collected: Chemical:	11-SEP-14 TETRACHLOROETHYLENE	Findings:	. 2.92 UG/L
Sample Collected: Chemical:	11-SEP-14 TRICHLOROETHYLENE	Findings:	. 24.4 UG/L
Sample Collected: Chemical:	11-SEP-14 CIS-1,2-DICHLOROETHYLENE	Findings:	. 0.66 UG/L
Sample Collected: Chemical:	11-DEC-14 CHROMIUM, HEXAVALENT	Findings:	. 1.7 UG/L
Sample Collected: Chemical:	11-DEC-14 TETRACHLOROETHYLENE	Findings:	. 0.518 UG/L
Sample Collected: Chemical:	11-DEC-14 TRICHLOROETHYLENE	Findings:	. 3.67 UG/L
Sample Collected: Chemical:	13-JAN-15 TETRACHLOROETHYLENE	Findings:	. 0.814 UG/L
Sample Collected: Chemical:	13-JAN-15 TRICHLOROETHYLENE	Findings:	. 5.88 UG/L
Sample Collected: Chemical:	10-FEB-15 TETRACHLOROETHYLENE	Findings:	. 0.942 UG/L
Sample Collected: Chemical:	10-FEB-15 TRICHLOROETHYLENE	Findings:	. 6.37 UG/L
Sample Collected: Chemical:	11-MAR-15 TETRACHLOROETHYLENE	Findings:	. 0.947 UG/L
Sample Collected: Chemical:	11-MAR-15 TRICHLOROETHYLENE	Findings:	. 7.27 UG/L
Sample Collected: Chemical:	17-APR-15 TETRACHLOROETHYLENE	Findings:	. 0.739 UG/L
Sample Collected: Chemical:	17-APR-15 TRICHLOROETHYLENE	Findings:	. 5.93 UG/L
Sample Collected: Chemical:	15-MAY-15 VANADIUM	Findings:	. 3.7 UG/L
Sample Collected: Chemical:	15-MAY-15 TETRACHLOROETHYLENE	Findings:	. 0.89 UG/L
Sample Collected: Chemical:	15-MAY-15 TRICHLOROETHYLENE	Findings:	. 5.88 UG/L
Sample Collected: Chemical:	05-MAY-11 BROMODICHLORMETHANE (THM)	Findings:	1.08 UG/L
Sample Collected: Chemical:	05-MAY-11 BROMOFORM (THM)	Findings:	1.73 UG/L
Sample Collected: Chemical:	05-MAY-11 DIBROMOCHLOROMETHANE (THM)	Findings:	1.47 UG/L
Sample Collected: Chemical:	05-MAY-11 TOTAL TRIHALOMETHANES	Findings:	5.268 UG/L
Sample Collected: Chemical:	27-OCT-11 COLOR	Findings:	5. UNITS

Sample Collected: Chemical:	27-OCT-11 SPECIFIC CONDUCTANCE	Findings:	522. US
Sample Collected: Chemical:	27-OCT-11 ALKALINITY (TOTAL) AS CACO3	Findings:	197. MG/L
Sample Collected: Chemical:	27-OCT-11 BICARBONATE ALKALINITY	Findings:	240. MG/L
Sample Collected: Chemical:	27-OCT-11 PHOSPHATE (AS PO4)	Findings:	0.141 UG/L
Sample Collected: Chemical:	27-OCT-11 HARDNESS (TOTAL) AS CACO3	Findings:	232. MG/L
Sample Collected: Chemical:	27-OCT-11 CALCIUM	Findings:	69.2 MG/L
Sample Collected: Chemical:	27-OCT-11 MAGNESIUM	Findings:	14.3 MG/L
Sample Collected: Chemical:	27-OCT-11 SODIUM	Findings:	23.8 MG/L
Sample Collected: Chemical:	27-OCT-11 POTASSIUM	Findings:	4.2 MG/L
Sample Collected: Chemical:	27-OCT-11 CHLORIDE	Findings:	14.5 MG/L
Sample Collected: Chemical:	27-OCT-11 FLUORIDE (F) (NATURAL-SOURCE)	Findings:	0.314 MG/L
Sample Collected: Chemical:	27-OCT-11 SILICA	Findings:	22.9 MG/L
Sample Collected: Chemical:	27-OCT-11 BORON	Findings:	101. UG/L
Sample Collected: Chemical:	27-OCT-11 VANADIUM	Findings:	3.9 UG/L
Sample Collected: Chemical:	27-OCT-11 URANIUM (PCI/L)	Findings:	2.55 PCI/L
Sample Collected: Chemical:	27-OCT-11 TRICHLOROETHYLENE	Findings:	4.26 UG/L
Sample Collected: Chemical:	27-OCT-11 TOTAL DISSOLVED SOLIDS	Findings:	340. MG/L
Sample Collected: Chemical:	27-OCT-11 LANGELIER INDEX AT SOURCE TEM	Findings: MP.	0.64
Sample Collected: Chemical:	27-OCT-11 NITRATE (AS NO3)	Findings:	10.5 MG/L
Sample Collected: Chemical:	27-OCT-11 TURBIDITY, LABORATORY	Findings:	0.1 NTU
Sample Collected: Chemical:	27-OCT-11 BROMIDE	Findings:	8.3e-002 MG/L
Sample Collected: Chemical:	27-OCT-11 NITRATE + NITRITE (AS N)	Findings:	2380. UG/L

Sample Collected: Chemical:	22-FEB-12 VANADIUM	Findings:	3.5 UG/L
Sample Collected: Chemical:	22-FEB-12 TRICHLOROETHYLENE	Findings:	8.26 UG/L
Sample Collected: Chemical:	06-MAR-12 VANADIUM	Findings:	3.8 UG/L
Sample Collected: Chemical:	06-MAR-12 TRICHLOROETHYLENE	Findings:	1.7 UG/L
Sample Collected: Chemical:	06-JUN-12 TRICHLOROETHYLENE	Findings:	3.94 UG/L
Sample Collected: Chemical:	26-JUL-12 TETRACHLOROETHYLENE	Findings:	0.675 UG/L
Sample Collected: Chemical:	26-JUL-12 TRICHLOROETHYLENE	Findings:	12.9 UG/L
Sample Collected: Chemical:	14-AUG-12 TETRACHLOROETHYLENE	Findings:	0.813 UG/L
Sample Collected: Chemical:	14-AUG-12 TRICHLOROETHYLENE	Findings:	15. UG/L
Sample Collected: Chemical:	16-OCT-12 TRICHLOROETHYLENE	Findings:	2.2 UG/L
Sample Collected: Chemical:	16-OCT-12 NITRATE (AS NO3)	Findings:	11.8 MG/L
Sample Collected: Chemical:	15-NOV-12 TRICHLOROETHYLENE	Findings:	7.46 UG/L
Sample Collected: Chemical:	26-FEB-13 TRICHLOROETHYLENE	Findings:	5.85 UG/L
Sample Collected: Chemical:	26-MAR-13 TRICHLOROETHYLENE	Findings:	9.31 UG/L
Sample Collected: Chemical:	28-MAY-13 VANADIUM	Findings:	3.9 UG/L
Sample Collected: Chemical:	28-MAY-13 TRICHLOROETHYLENE	Findings:	1.37 UG/L
Sample Collected: Chemical:	25-JUN-13 TRICHLOROETHYLENE	Findings:	8.9 UG/L
Sample Collected: Chemical:	25-JUN-13 TOTAL TRIHALOMETHANES	Findings:	0.615 UG/L
Sample Collected: Chemical:	23-JUL-13 TETRACHLOROETHYLENE	Findings:	0.807 UG/L
Sample Collected: Chemical:	23-JUL-13 TRICHLOROETHYLENE	Findings:	13. UG/L
Sample Collected: Chemical:	23-JUL-13 TOTAL TRIHALOMETHANES	Findings:	0.58 UG/L
Sample Collected: Chemical:	26-AUG-13 TETRACHLOROETHYLENE	Findings:	1.1 UG/L

Sample Collected: Chemical:	26-AUG-13 TRICHLOROETHYLENE	Findings:	16.3 UG/L
Sample Collected: Chemical:	19-SEP-13 TETRACHLOROETHYLENE	Findings:	1.19 UG/L
Sample Collected: Chemical:	19-SEP-13 TRICHLOROETHYLENE	Findings:	17.1 UG/L
Sample Collected: Chemical:	24-OCT-13 TETRACHLOROETHYLENE	Findings:	1.46 UG/L
Sample Collected: Chemical:	24-OCT-13 TRICHLOROETHYLENE	Findings:	21.4 UG/L
Sample Collected: Chemical:	24-OCT-13 NITRATE (AS NO3)	Findings:	20.5 MG/L
Sample Collected: Chemical:	21-NOV-13 TETRACHLOROETHYLENE	Findings:	1.45 UG/L
Sample Collected: Chemical:	21-NOV-13 TRICHLOROETHYLENE	Findings:	16.6 UG/L
Sample Collected: Chemical:	10-DEC-13 TETRACHLOROETHYLENE	Findings:	1.09 UG/L
Sample Collected: Chemical:	10-DEC-13 TRICHLOROETHYLENE	Findings:	12.1 UG/L
Sample Collected: Chemical:	14-JAN-14 NITRATE (AS NO3)	Findings:	. 14.2 MG/L
Sample Collected: Chemical:	12-FEB-14 TETRACHLOROETHYLENE	Findings:	. 0.55 UG/L
Sample Collected: Chemical:	12-FEB-14 TRICHLOROETHYLENE	Findings:	. 6.49 UG/L

CA WELLS 2168 1/4 - 1/2 Mile Lower

Water System Information:

Prime Station Code: 02N/15W-35J01 S User ID: MET FRDS Number: 1910067128 County:

Los Angeles Station Type: WELL/AMBNT/MUN/INTAKE District Number: 15

Water Type: Well/Groundwater Well Status: Active Raw

Source Lat/Long: 341230.0 1182330.0 Precision: 1,000 Feet (10 Seconds)

Source Name: RINALDI TOLUCA WELL 11

System Number: 1910067

LOS ANGELES-CITY, DEPT. OF WATER & POWER System Name:

Organization That Operates System:

P.O. BOX 51111, ROOM 1420 LOS ANGELES, CA 90051

3700000

Pop Served: Connections: 657422 Area Served: LOS ANGELES

Sample Collected: 16-OCT-12 Findings: 6.38 UG/L

TRICHLOROETHYLENE Chemical:

Sample Collected: Chemical:	16-OCT-12 TOTAL DISSOLVED SOLIDS	Findings:	342. MG/L
Sample Collected: Chemical:	16-OCT-12 LANGELIER INDEX AT SOURCE TE	Findings: MP.	0.49
Sample Collected: Chemical:	16-OCT-12 NITRATE (AS NO3)	Findings:	12. MG/L
Sample Collected: Chemical:	16-OCT-12 TURBIDITY, LABORATORY	Findings:	0.3 NTU
Sample Collected: Chemical:	16-OCT-12 BROMIDE	Findings:	7.1e-002 MG/L
Sample Collected: Chemical:	16-OCT-12 NITRATE + NITRITE (AS N)	Findings:	2710. UG/L
Sample Collected: Chemical:	15-NOV-12 TETRACHLOROETHYLENE	Findings:	1.02 UG/L
Sample Collected: Chemical:	15-NOV-12 TRICHLOROETHYLENE	Findings:	17.7 UG/L
Sample Collected: Chemical:	26-FEB-13 TRICHLOROETHYLENE	Findings:	9.07 UG/L
Sample Collected: Chemical:	26-MAR-13 TETRACHLOROETHYLENE	Findings:	0.566 UG/L
Sample Collected: Chemical:	26-MAR-13 TRICHLOROETHYLENE	Findings:	14.1 UG/L
Sample Collected: Chemical:	28-MAY-13 VANADIUM	Findings:	3.9 UG/L
Sample Collected: Chemical:	28-MAY-13 TRICHLOROETHYLENE	Findings:	3.33 UG/L
Sample Collected: Chemical:	25-JUN-13 TRICHLOROETHYLENE	Findings:	10.8 UG/L
Sample Collected: Chemical:	23-JUL-13 TRICHLOROETHYLENE	Findings:	12.8 UG/L
Sample Collected: Chemical:	22-AUG-13 TETRACHLOROETHYLENE	Findings:	0.702 UG/L
Sample Collected: Chemical:	22-AUG-13 TRICHLOROETHYLENE	Findings:	14.3 UG/L
Sample Collected: Chemical:	19-SEP-13 TETRACHLOROETHYLENE	Findings:	0.776 UG/L
Sample Collected: Chemical:	19-SEP-13 TRICHLOROETHYLENE	Findings:	14.9 UG/L
Sample Collected: Chemical:	17-OCT-13 TETRACHLOROETHYLENE	Findings:	0.965 UG/L
Sample Collected: Chemical:	17-OCT-13 TRICHLOROETHYLENE	Findings:	16.9 UG/L
Sample Collected: Chemical:	17-OCT-13 NITRATE (AS NO3)	Findings:	16.4 MG/L

Sample Collected: Chemical:	21-NOV-13 TETRACHLOROETHYLENE	Findings:	1.33 UG/L
Sample Collected: Chemical:	21-NOV-13 TRICHLOROETHYLENE	Findings:	15.9 UG/L
Sample Collected: Chemical:	10-DEC-13 TETRACHLOROETHYLENE	Findings:	1. UG/L
Sample Collected: Chemical:	10-DEC-13 TRICHLOROETHYLENE	Findings:	11.6 UG/L
Sample Collected: Chemical:	14-JAN-14 TETRACHLOROETHYLENE	Findings:	. 0.569 UG/L
Sample Collected: Chemical:	14-JAN-14 TRICHLOROETHYLENE	Findings:	. 7.57 UG/L
Sample Collected: Chemical:	12-FEB-14 TETRACHLOROETHYLENE	Findings:	. 0.555 UG/L
Sample Collected: Chemical:	12-FEB-14 TRICHLOROETHYLENE	Findings:	. 7.64 UG/L
Sample Collected: Chemical:	18-MAR-14 TETRACHLOROETHYLENE	Findings:	. 0.664 UG/L
Sample Collected: Chemical:	18-MAR-14 TRICHLOROETHYLENE	Findings:	. 9.18 UG/L
Sample Collected: Chemical:	22-MAY-14 TETRACHLOROETHYLENE	Findings:	. 1.69 UG/L
Sample Collected: Chemical:	22-MAY-14 TRICHLOROETHYLENE	Findings:	. 18.8 UG/L
Sample Collected: Chemical:	22-MAY-14 CIS-1,2-DICHLOROETHYLENE	Findings:	. 0.534 UG/L
Sample Collected: Chemical:	24-JUN-14 TETRACHLOROETHYLENE	Findings:	. 1.85 UG/L
Sample Collected: Chemical:	24-JUN-14 TRICHLOROETHYLENE	Findings:	. 21.7 UG/L
Sample Collected: Chemical:	29-JUL-14 TETRACHLOROETHYLENE	Findings:	. 2.68 UG/L
Sample Collected: Chemical:	29-JUL-14 TRICHLOROETHYLENE	Findings:	. 26.7 UG/L
Sample Collected: Chemical:	29-JUL-14 CIS-1,2-DICHLOROETHYLENE	Findings:	. 0.726 UG/L
Sample Collected: Chemical:	21-AUG-14 TETRACHLOROETHYLENE	Findings:	. 4. UG/L
Sample Collected: Chemical:	21-AUG-14 TRICHLOROETHYLENE	Findings:	. 32.1 UG/L
Sample Collected: Chemical:	21-AUG-14 CIS-1,2-DICHLOROETHYLENE	Findings:	. 1.05 UG/L
Sample Collected: Chemical:	11-SEP-14 TETRACHLOROETHYLENE	Findings:	. 4.5 UG/L

Sample Collected: Chemical:	11-SEP-14 TRICHLOROETHYLENE	Findings:	. 34. UG/L
Sample Collected: Chemical:	11-SEP-14 CIS-1,2-DICHLOROETHYLENE	Findings:	. 1.27 UG/L
Sample Collected: Chemical:	28-NOV-14 CHROMIUM, HEXAVALENT	Findings:	. 1.56 UG/L
Sample Collected: Chemical:	28-NOV-14 TETRACHLOROETHYLENE	Findings:	. 0.592 UG/L
Sample Collected: Chemical:	28-NOV-14 TRICHLOROETHYLENE	Findings:	. 3.53 UG/L
Sample Collected: Chemical:	13-JAN-15 TETRACHLOROETHYLENE	Findings:	. 0.505 UG/L
Sample Collected: Chemical:	13-JAN-15 TRICHLOROETHYLENE	Findings:	. 2.32 UG/L
Sample Collected: Chemical:	10-FEB-15 TRICHLOROETHYLENE	Findings:	. 1.59 UG/L
Sample Collected: Chemical:	11-MAR-15 TRICHLOROETHYLENE	Findings:	. 1.68 UG/L
Sample Collected: Chemical:	09-APR-15 TRICHLOROETHYLENE	Findings:	. 1.5 UG/L
Sample Collected: Chemical:	14-MAY-15 VANADIUM	Findings:	. 3.5 UG/L
Sample Collected: Chemical:	14-MAY-15 TETRACHLOROETHYLENE	Findings:	. 0.818 UG/L
Sample Collected: Chemical:	14-MAY-15 TRICHLOROETHYLENE	Findings:	. 4.14 UG/L
Sample Collected: Chemical:	05-MAY-11 TRICHLOROETHYLENE	Findings:	0.501 UG/L
Sample Collected: Chemical:	28-OCT-11 TRICHLOROETHYLENE	Findings:	7.58 UG/L
Sample Collected: Chemical:	28-OCT-11 NITRATE (AS NO3)	Findings:	10.1 MG/L
Sample Collected: Chemical:	22-FEB-12 VANADIUM	Findings:	3.9 UG/L
Sample Collected: Chemical:	22-FEB-12 TETRACHLOROETHYLENE	Findings:	0.703 UG/L
Sample Collected: Chemical:	22-FEB-12 TRICHLOROETHYLENE	Findings:	16.7 UG/L
Sample Collected: Chemical:	06-MAR-12 VANADIUM	Findings:	3.8 UG/L
Sample Collected: Chemical:	06-MAR-12 TRICHLOROETHYLENE	Findings:	5.02 UG/L
Sample Collected: Chemical:	08-MAY-12 TRICHLOROETHYLENE	Findings:	0.661 UG/L

Sample Collected: Chemical:	06-JUN-12 TRICHLOROETHYLENE	Findings:	9.45 UG/L
Sample Collected: Chemical:	26-JUL-12 TETRACHLOROETHYLENE	Findings:	0.859 UG/L
Sample Collected: Chemical:	26-JUL-12 TRICHLOROETHYLENE	Findings:	19.7 UG/L
Sample Collected: Chemical:	14-AUG-12 TETRACHLOROETHYLENE	Findings:	0.979 UG/L
Sample Collected: Chemical:	14-AUG-12 TRICHLOROETHYLENE	Findings:	21.3 UG/L
Sample Collected: Chemical:	16-OCT-12 COLOR	Findings:	5. UNITS
Sample Collected: Chemical:	16-OCT-12 SPECIFIC CONDUCTANCE	Findings:	549. US
Sample Collected: Chemical:	16-OCT-12 ALKALINITY (TOTAL) AS CACO3	Findings:	200. MG/L
Sample Collected: Chemical:	16-OCT-12 BICARBONATE ALKALINITY	Findings:	244. MG/L
Sample Collected: Chemical:	16-OCT-12 PHOSPHATE (AS PO4)	Findings:	0.123 UG/L
Sample Collected: Chemical:	16-OCT-12 HARDNESS (TOTAL) AS CACO3	Findings:	218. MG/L
Sample Collected: Chemical:	16-OCT-12 CALCIUM	Findings:	65.4 MG/L
Sample Collected: Chemical:	16-OCT-12 MAGNESIUM	Findings:	13.2 MG/L
Sample Collected: Chemical:	16-OCT-12 SODIUM	Findings:	23.5 MG/L
Sample Collected: Chemical:	16-OCT-12 POTASSIUM	Findings:	4.2 MG/L
Sample Collected: Chemical:	16-OCT-12 CHLORIDE	Findings:	15.2 MG/L
Sample Collected: Chemical:	16-OCT-12 FLUORIDE (F) (NATURAL-SOURCE)	Findings:	0.292 MG/L
Sample Collected: Chemical:	16-OCT-12 SILICA	Findings:	26.5 MG/L
Sample Collected: Chemical:	16-OCT-12 BORON	Findings:	132. UG/L
Sample Collected: Chemical:	16-OCT-12 VANADIUM	Findings:	3.8 UG/L
Sample Collected: Chemical:	16-OCT-12 URANIUM (PCI/L)	Findings:	2.61 PCI/L

A3 ESE 1/4 - 1/2 Mile Lower

CA WELLS 2167

1.11 UG/L

Water System Information:

Prime Station Code: 02N/15W-35H01 S User ID: MET FRDS Number: 1910067127 County: Los Angeles

WELL/AMBNT/MUN/INTAKE District Number: Station Type: 15

Water Type: Well/Groundwater Well Status: Active Raw

1,000 Feet (10 Seconds) Source Lat/Long: 341230.0 1182330.0 Precision:

Source Name: **RINALDI TOLUCA WELL 10**

System Number: 1910067

System Name: LOS ANGELES-CITY, DEPT. OF WATER & POWER

Organization That Operates System:

P.O. BOX 51111, ROOM 1420 LOS ANGELES, CA 90051

Pop Served: 3700000 657422 Connections:

Area Served: LOS ANGELES Sample Collected: 04-APR-12

Findings: 4.04 UG/L Chemical: **TRICHLOROETHYLENE**

Sample Collected: 08-MAY-12

Findings: Chemical: TRICHLOROETHYLENE

Sample Collected: 06-JUN-12 Findings: 0.554 UG/L

Chemical: **TETRACHLOROETHYLENE**

Sample Collected: 06-JUN-12 Findings: 9.38 UG/L

Chemical: **TRICHLOROETHYLENE**

Sample Collected: 0.736 UG/L 19-JUL-12 Findings: Chemical: **TETRACHLOROETHYLENE**

Sample Collected: 12.6 UG/L 19-JUL-12 Findings:

Chemical: **TRICHLOROETHYLENE**

Sample Collected: 19-JUL-12 Findings: 27.4 MG/L

Chemical: NITRATE (AS NO3)

Sample Collected: 16-AUG-12 Findings: 0.846 UG/L **TETRACHLOROETHYLENE** Chemical:

Sample Collected: 14.8 UG/L 16-AUG-12 Findings:

Chemical: TRICHLOROETHYLENE

Sample Collected: 17-OCT-12 Findings: 5.36 UG/L Chemical: **TRICHLOROETHYLENE**

Sample Collected: 17-OCT-12 Findings: 18.8 MG/L

Chemical: NITRATE (AS NO3)

Sample Collected: 29-NOV-12 Findings: 9.15 UG/L

Chemical: TRICHLOROETHYLENE

Sample Collected: 26-FEB-13 Findings: 7.35 UG/L **TRICHLOROETHYLENE** Chemical:

Sample Collected: 26-MAR-13 Findings: 9.76 UG/L

Chemical: TRICHLOROETHYLENE

Sample Collected: 30-MAY-13 Findings: 3.13 UG/L

Chemical: TRICHLOROETHYLENE

Sample Collected: 30-MAY-13 Findings: 19.2 MG/L Chemical: NITRATE (AS NO3)

Sample Collected: Chemical:	25-JUN-13 TRICHLOROETHYLENE	Findings:	9.21 UG/L
Sample Collected: Chemical:	23-JUL-13 TRICHLOROETHYLENE	Findings:	10.2 UG/L
Sample Collected: Chemical:	23-JUL-13 NITRATE (AS NO3)	Findings:	30.6 MG/L
Sample Collected: Chemical:	26-AUG-13 TETRACHLOROETHYLENE	Findings:	0.565 UG/L
Sample Collected: Chemical:	26-AUG-13 TRICHLOROETHYLENE	Findings:	12.1 UG/L
Sample Collected: Chemical:	19-SEP-13 TRICHLOROETHYLENE	Findings:	10.9 UG/L
Sample Collected: Chemical:	24-OCT-13 TETRACHLOROETHYLENE	Findings:	0.596 UG/L
Sample Collected: Chemical:	24-OCT-13 TRICHLOROETHYLENE	Findings:	14.8 UG/L
Sample Collected: Chemical:	24-OCT-13 NITRATE (AS NO3)	Findings:	33.7 MG/L
Sample Collected: Chemical:	25-NOV-13 TRICHLOROETHYLENE	Findings:	9.79 UG/L
Sample Collected: Chemical:	14-JAN-14 TRICHLOROETHYLENE	Findings:	. 7.53 UG/L
Sample Collected: Chemical:	14-JAN-14 NITRATE (AS NO3)	Findings:	. 22.4 MG/L
Sample Collected: Chemical:	12-FEB-14 TRICHLOROETHYLENE	Findings:	. 6.9 UG/L
Sample Collected: Chemical:	12-FEB-14 NITRATE (AS NO3)	Findings:	. 24.7 MG/L
Sample Collected: Chemical:	18-MAR-14 TRICHLOROETHYLENE	Findings:	. 10.8 UG/L
Sample Collected: Chemical:	22-MAY-14 TETRACHLOROETHYLENE	Findings:	. 1.22 UG/L
Sample Collected: Chemical:	22-MAY-14 TRICHLOROETHYLENE	Findings:	. 23. UG/L
Sample Collected: Chemical:	22-MAY-14 NITRATE (AS NO3)	Findings:	. 32.8 MG/L
Sample Collected: Chemical:	24-JUN-14 TETRACHLOROETHYLENE	Findings:	. 1.46 UG/L
Sample Collected: Chemical:	24-JUN-14 TRICHLOROETHYLENE	Findings:	. 24.6 UG/L
Sample Collected: Chemical:	29-JUL-14 TETRACHLOROETHYLENE	Findings:	. 2.03 UG/L
Sample Collected: Chemical:	29-JUL-14 TRICHLOROETHYLENE	Findings:	. 31.2 UG/L

Sample Collected: Chemical:	29-JUL-14 NITRATE (AS NO3)	Findings:	. 34.3 MG/L
Sample Collected: Chemical:	21-AUG-14 TETRACHLOROETHYLENE	Findings:	. 2.33 UG/L
Sample Collected: Chemical:	21-AUG-14 TRICHLOROETHYLENE	Findings:	. 32.8 UG/L
Sample Collected: Chemical:	16-SEP-14 COLOR	Findings:	.3. UNITS
Sample Collected: Chemical:	16-SEP-14 SPECIFIC CONDUCTANCE	Findings:	. 640. US
Sample Collected: Chemical:	16-SEP-14 ALKALINITY (TOTAL) AS CACO3	Findings:	. 228. MG/L
Sample Collected: Chemical:	16-SEP-14 BICARBONATE ALKALINITY	Findings:	. 278. MG/L
Sample Collected: Chemical:	16-SEP-14 PHOSPHATE (AS PO4)	Findings:	. 0.12 UG/L
Sample Collected: Chemical:	16-SEP-14 TOTAL ORGANIC CARBON (TOC)	Findings:	. 0.506 MG/L
Sample Collected: Chemical:	16-SEP-14 HARDNESS (TOTAL) AS CACO3	Findings:	. 276. MG/L
Sample Collected: Chemical:	16-SEP-14 CALCIUM	Findings:	. 81.5 MG/L
Sample Collected: Chemical:	16-SEP-14 MAGNESIUM	Findings:	. 17.5 MG/L
Sample Collected: Chemical:	16-SEP-14 SODIUM	Findings:	. 27.5 MG/L
Sample Collected: Chemical:	16-SEP-14 POTASSIUM	Findings:	. 4.24 MG/L
Sample Collected: Chemical:	16-SEP-14 CHLORIDE	Findings:	. 24.3 MG/L
Sample Collected: Chemical:	16-SEP-14 FLUORIDE (F) (NATURAL-SOURCE)	Findings:	. 0.286 MG/L
Sample Collected: Chemical:	16-SEP-14 SILICA	Findings:	. 26.4 MG/L
Sample Collected: Chemical:	16-SEP-14 BARIUM	Findings:	. 174. UG/L
Sample Collected: Chemical:	16-SEP-14 BORON	Findings:	. 150. UG/L
Sample Collected: Chemical:	16-SEP-14 URANIUM (PCI/L)	Findings:	. 4.09 PCI/L
Sample Collected: Chemical:	16-SEP-14 TETRACHLOROETHYLENE	Findings:	. 2.73 UG/L
Sample Collected: Chemical:	16-SEP-14 TRICHLOROETHYLENE	Findings:	. 34.7 UG/L

Sample Collected: Chemical:	16-SEP-14 TOTAL DISSOLVED SOLIDS	Findings:	. 416. MG/L
Sample Collected: Chemical:	16-SEP-14 LANGELIER INDEX AT SOURCE TE	Findings: MP.	- 9.e-002
Sample Collected: Chemical:	16-SEP-14 NITRATE (AS NO3)	Findings:	. 33.7 MG/L
Sample Collected: Chemical:	16-SEP-14 TURBIDITY, LABORATORY	Findings:	. 0.1 NTU
Sample Collected: Chemical:	16-SEP-14 BROMIDE	Findings:	. 0.115 MG/L
Sample Collected: Chemical:	16-SEP-14 NITRATE + NITRITE (AS N)	Findings:	. 7610. UG/L
Sample Collected: Chemical:	11-DEC-14 TETRACHLOROETHYLENE	Findings:	. 0.998 UG/L
Sample Collected: Chemical:	11-DEC-14 TRICHLOROETHYLENE	Findings:	. 11.4 UG/L
Sample Collected: Chemical:	13-JAN-15 TETRACHLOROETHYLENE	Findings:	. 1.34 UG/L
Sample Collected: Chemical:	13-JAN-15 TRICHLOROETHYLENE	Findings:	. 13. UG/L
Sample Collected: Chemical:	13-JAN-15 NITRATE (AS NO3)	Findings:	. 17.9 MG/L
Sample Collected: Chemical:	10-FEB-15 TRICHLOROETHYLENE	Findings:	. 6.08 UG/L
Sample Collected: Chemical:	10-APR-15 NITRATE (AS NO3)	Findings:	. 16.6 MG/L
Sample Collected: Chemical:	17-APR-15 TETRACHLOROETHYLENE	Findings:	. 1.48 UG/L
Sample Collected: Chemical:	17-APR-15 TRICHLOROETHYLENE	Findings:	. 15.1 UG/L
Sample Collected: Chemical:	15-MAY-15 TETRACHLOROETHYLENE	Findings:	. 1.63 UG/L
Sample Collected: Chemical:	15-MAY-15 TRICHLOROETHYLENE	Findings:	. 16. UG/L
Sample Collected: Chemical:	06-MAY-11 TRICHLOROETHYLENE	Findings:	5.97 UG/L
Sample Collected: Chemical:	06-MAY-11 NITRATE (AS NO3)	Findings:	14.8 MG/L
Sample Collected: Chemical:	09-JUN-11 TRICHLOROETHYLENE	Findings:	4.88 UG/L
Sample Collected: Chemical:	07-JUL-11 TETRACHLOROETHYLENE	Findings:	0.704 UG/L
Sample Collected: Chemical:	07-JUL-11 TRICHLOROETHYLENE	Findings:	10.5 UG/L

Sample Collected: Chemical:	07-JUL-11 NITRATE (AS NO3)	Findings:	18.9 MG/L
Sample Collected: Chemical:	27-OCT-11 COLOR	Findings:	5. UNITS
Sample Collected: Chemical:	27-OCT-11 SPECIFIC CONDUCTANCE	Findings:	564. US
Sample Collected: Chemical:	27-OCT-11 ALKALINITY (TOTAL) AS CACO3	Findings:	208. MG/L
Sample Collected: Chemical:	27-OCT-11 BICARBONATE ALKALINITY	Findings:	254. MG/L
Sample Collected: Chemical:	27-OCT-11 PHOSPHATE (AS PO4)	Findings:	0.132 UG/L
Sample Collected: Chemical:	27-OCT-11 TOTAL ORGANIC CARBON (TOC)	Findings:	0.362 MG/L
Sample Collected: Chemical:	27-OCT-11 HARDNESS (TOTAL) AS CACO3	Findings:	249. MG/L
Sample Collected: Chemical:	27-OCT-11 CALCIUM	Findings:	74.5 MG/L
Sample Collected: Chemical:	27-OCT-11 MAGNESIUM	Findings:	15.4 MG/L
Sample Collected: Chemical:	27-OCT-11 SODIUM	Findings:	25.8 MG/L
Sample Collected: Chemical:	27-OCT-11 POTASSIUM	Findings:	4.32 MG/L
Sample Collected: Chemical:	27-OCT-11 CHLORIDE	Findings:	17.7 MG/L
Sample Collected: Chemical:	27-OCT-11 FLUORIDE (F) (NATURAL-SOURCE)	Findings:	0.294 MG/L
Sample Collected: Chemical:	27-OCT-11 SILICA	Findings:	23.6 MG/L
Sample Collected: Chemical:	27-OCT-11 BARIUM	Findings:	101. UG/L
Sample Collected: Chemical:	27-OCT-11 BORON	Findings:	146. UG/L
Sample Collected: Chemical:	27-OCT-11 VANADIUM	Findings:	3.3 UG/L
Sample Collected: Chemical:	27-OCT-11 URANIUM (PCI/L)	Findings:	2.55 PCI/L
Sample Collected: Chemical:	27-OCT-11 TETRACHLOROETHYLENE	Findings:	0.581 UG/L
Sample Collected: Chemical:	27-OCT-11 TRICHLOROETHYLENE	Findings:	11.1 UG/L
Sample Collected: Chemical:	27-OCT-11 TOTAL DISSOLVED SOLIDS	Findings:	359. MG/L

Sample Collected: 27-OCT-11 Findings: 0.27

Chemical: LANGELIER INDEX AT SOURCE TEMP.

Sample Collected: 27-OCT-11 Findings: 19.5 MG/L

Chemical: NITRATE (AS NO3)

Sample Collected: 27-OCT-11 Findings: 0.25 NTU

Chemical: TURBIDITY, LABORATORY

Sample Collected: 27-OCT-11 Findings: 8.5e-002 MG/L

BROMIDE Chemical:

Sample Collected: 27-OCT-11 Findings: 4400. UG/L

Chemical: NITRATE + NITRITE (AS N)

Sample Collected: 0.52 UG/L 22-FEB-12 Findings:

Chemical: **TETRACHLOROETHYLENE**

Sample Collected: 22-FEB-12 Findings: 7.91 UG/L

Chemical: **TRICHLOROETHYLENE**

Sample Collected: 22-FEB-12 Findings: 24.5 MG/L Chemical: NITRATE (AS NO3)

Sample Collected: 08-MAR-12 Findings: 6.64 UG/L

Chemical: **TRICHLOROETHYLENE**

ESE **CA WELLS** 2170

1/4 - 1/2 Mile Lower

Water System Information:

Prime Station Code: 02N/15W-35J03 S User ID: MET

FRDS Number: 1910067129 County: Los Angeles

15 WELL/AMBNT/MUN/INTAKE District Number: Station Type:

Well/Groundwater Water Type: Well Status: Active Raw

Source Lat/Long: 341230.0 1182330.0 Precision: 1,000 Feet (10 Seconds)

Source Name: **RINALDI TOLUCA WELL 12**

System Number: 1910067

System Name: LOS ANGELES-CITY, DEPT. OF WATER & POWER

Organization That Operates System:

P.O. BOX 51111, ROOM 1420

LOS ANGELES, CA 90051

Pop Served: 3700000 Connections: 657422

Area Served: LOS ANGELES Sample Collected: 23-JUL-13 Findings: 8.99 UG/L

Chemical: **TRICHLOROETHYLENE**

Sample Collected: 23-JUL-13 Findings: 4.489 UG/L

Chemical: TOTAL TRIHALOMETHANES

Sample Collected: 26-AUG-13 Findings: 0.624 UG/L

Chemical: **TETRACHLOROETHYLENE**

Sample Collected: 26-AUG-13 Findings: 11.1 UG/L **TRICHLOROETHYLENE** Chemical:

Sample Collected: 26-AUG-13 Findings: 2.299 UG/L

Chemical: **TOTAL TRIHALOMETHANES**

Sample Collected: Chemical:	19-SEP-13 TETRACHLOROETHYLENE	Findings:	0.615 UG/L
Sample Collected: Chemical:	19-SEP-13 TRICHLOROETHYLENE	Findings:	11.7 UG/L
Sample Collected: Chemical:	19-SEP-13 TOTAL TRIHALOMETHANES	Findings:	1.714 UG/L
Sample Collected: Chemical:	24-OCT-13 TETRACHLOROETHYLENE	Findings:	1.02 UG/L
Sample Collected: Chemical:	24-OCT-13 TRICHLOROETHYLENE	Findings:	18.7 UG/L
Sample Collected: Chemical:	24-OCT-13 NITRATE (AS NO3)	Findings:	22.6 MG/L
Sample Collected: Chemical:	24-OCT-13 TOTAL TRIHALOMETHANES	Findings:	0.711 UG/L
Sample Collected: Chemical:	21-NOV-13 TETRACHLOROETHYLENE	Findings:	0.747 UG/L
Sample Collected: Chemical:	21-NOV-13 TRICHLOROETHYLENE	Findings:	11.1 UG/L
Sample Collected: Chemical:	21-NOV-13 TOTAL TRIHALOMETHANES	Findings:	0.873 UG/L
Sample Collected: Chemical:	10-DEC-13 TETRACHLOROETHYLENE	Findings:	0.514 UG/L
Sample Collected: Chemical:	10-DEC-13 TRICHLOROETHYLENE	Findings:	8.42 UG/L
Sample Collected: Chemical:	10-DEC-13 TOTAL TRIHALOMETHANES	Findings:	0.888 UG/L
Sample Collected: Chemical:	14-JAN-14 NITRATE (AS NO3)	Findings:	. 13.6 MG/L
Sample Collected: Chemical:	12-FEB-14 TRICHLOROETHYLENE	Findings:	. 3.97 UG/L
Sample Collected: Chemical:	12-FEB-14 TOTAL TRIHALOMETHANES	Findings:	. 0.629 UG/L
Sample Collected: Chemical:	18-MAR-14 TRICHLOROETHYLENE	Findings:	. 4.87 UG/L
Sample Collected: Chemical:	18-MAR-14 TOTAL TRIHALOMETHANES	Findings:	. 0.671 UG/L
Sample Collected: Chemical:	22-MAY-14 VANADIUM	Findings:	. 3.2 UG/L
Sample Collected: Chemical:	22-MAY-14 TETRACHLOROETHYLENE	Findings:	. 1.44 UG/L
Sample Collected: Chemical:	22-MAY-14 TRICHLOROETHYLENE	Findings:	. 20.5 UG/L
Sample Collected: Chemical:	22-MAY-14 TOTAL TRIHALOMETHANES	Findings:	. 0.708 UG/L

Sample Collected: Chemical:	24-JUN-14 TETRACHLOROETHYLENE	Findings:	. 1.99 UG/L
Sample Collected: Chemical:	24-JUN-14 TRICHLOROETHYLENE	Findings:	. 24.3 UG/L
Sample Collected: Chemical:	29-JUL-14 TETRACHLOROETHYLENE	Findings:	. 2.63 UG/L
Sample Collected: Chemical:	29-JUL-14 TRICHLOROETHYLENE	Findings:	. 29.9 UG/L
Sample Collected: Chemical:	29-JUL-14 CIS-1,2-DICHLOROETHYLENE	Findings:	. 0.508 UG/L
Sample Collected: Chemical:	21-AUG-14 TETRACHLOROETHYLENE	Findings:	. 2.91 UG/L
Sample Collected: Chemical:	21-AUG-14 TRICHLOROETHYLENE	Findings:	. 27.7 UG/L
Sample Collected: Chemical:	11-SEP-14 TETRACHLOROETHYLENE	Findings:	. 2.71 UG/L
Sample Collected: Chemical:	11-SEP-14 TRICHLOROETHYLENE	Findings:	. 25.3 UG/L
Sample Collected: Chemical:	11-SEP-14 CIS-1,2-DICHLOROETHYLENE	Findings:	. 0.525 UG/L
Sample Collected: Chemical:	11-DEC-14 CHROMIUM, HEXAVALENT	Findings:	. 1.63 UG/L
Sample Collected: Chemical:	11-DEC-14 TETRACHLOROETHYLENE	Findings:	. 0.585 UG/L
Sample Collected: Chemical:	11-DEC-14 TRICHLOROETHYLENE	Findings:	. 5.18 UG/L
Sample Collected: Chemical:	13-JAN-15 TETRACHLOROETHYLENE	Findings:	. 0.553 UG/L
Sample Collected: Chemical:	13-JAN-15 TRICHLOROETHYLENE	Findings:	. 4.92 UG/L
Sample Collected: Chemical:	10-FEB-15 TRICHLOROETHYLENE	Findings:	. 4.16 UG/L
Sample Collected: Chemical:	11-MAR-15 TRICHLOROETHYLENE	Findings:	. 4.24 UG/L
Sample Collected: Chemical:	17-APR-15 TRICHLOROETHYLENE	Findings:	. 3.86 UG/L
Sample Collected: Chemical:	15-MAY-15 VANADIUM	Findings:	. 3.6 UG/L
Sample Collected: Chemical:	15-MAY-15 TRICHLOROETHYLENE	Findings:	. 3.5 UG/L
Sample Collected: Chemical:	27-OCT-11 COLOR	Findings:	5. UNITS
Sample Collected: Chemical:	27-OCT-11 SPECIFIC CONDUCTANCE	Findings:	530. US

Sample Collected: Chemical:	27-OCT-11 ALKALINITY (TOTAL) AS CACO3	Findings:	198. MG/L
Sample Collected: Chemical:	27-OCT-11 BICARBONATE ALKALINITY	Findings:	242. MG/L
Sample Collected: Chemical:	27-OCT-11 PHOSPHATE (AS PO4)	Findings:	0.147 UG/L
Sample Collected: Chemical:	27-OCT-11 HARDNESS (TOTAL) AS CACO3	Findings:	244. MG/L
Sample Collected: Chemical:	27-OCT-11 CALCIUM	Findings:	73. MG/L
Sample Collected: Chemical:	27-OCT-11 MAGNESIUM	Findings:	15. MG/L
Sample Collected: Chemical:	27-OCT-11 SODIUM	Findings:	25.1 MG/L
Sample Collected: Chemical:	27-OCT-11 POTASSIUM	Findings:	4.51 MG/L
Sample Collected: Chemical:	27-OCT-11 CHLORIDE	Findings:	15.1 MG/L
Sample Collected: Chemical:	27-OCT-11 FLUORIDE (F) (NATURAL-SOURCE)	Findings:	0.304 MG/L
Sample Collected: Chemical:	27-OCT-11 SILICA	Findings:	23.7 MG/L
Sample Collected: Chemical:	27-OCT-11 BORON	Findings:	105. UG/L
Sample Collected: Chemical:	27-OCT-11 VANADIUM	Findings:	4.2 UG/L
Sample Collected: Chemical:	27-OCT-11 URANIUM (PCI/L)	Findings:	2.48 PCI/L
Sample Collected: Chemical:	27-OCT-11 TRICHLOROETHYLENE	Findings:	4.07 UG/L
Sample Collected: Chemical:	27-OCT-11 TOTAL DISSOLVED SOLIDS	Findings:	353. MG/L
Sample Collected: Chemical:	27-OCT-11 LANGELIER INDEX AT SOURCE TEM	Findings: MP.	0.24
Sample Collected: Chemical:	27-OCT-11 NITRATE (AS NO3)	Findings:	11.3 MG/L
Sample Collected: Chemical:	27-OCT-11 BROMIDE	Findings:	7.9e-002 MG/L
Sample Collected: Chemical:	27-OCT-11 NITRATE + NITRITE (AS N)	Findings:	2560. UG/L
Sample Collected: Chemical:	22-FEB-12 VANADIUM	Findings:	3.6 UG/L
Sample Collected: Chemical:	22-FEB-12 TRICHLOROETHYLENE	Findings:	8.36 UG/L

Sample Collected: Chemical:	06-MAR-12 VANADIUM	Findings:	3.8 UG/L
Sample Collected: Chemical:	06-MAR-12 TRICHLOROETHYLENE	Findings:	1.1 UG/L
Sample Collected: Chemical:	06-JUN-12 TRICHLOROETHYLENE	Findings:	3.91 UG/L
Sample Collected: Chemical:	26-JUL-12 TETRACHLOROETHYLENE	Findings:	1.13 UG/L
Sample Collected: Chemical:	26-JUL-12 TRICHLOROETHYLENE	Findings:	16.6 UG/L
Sample Collected: Chemical:	14-AUG-12 TETRACHLOROETHYLENE	Findings:	1.28 UG/L
Sample Collected: Chemical:	14-AUG-12 TRICHLOROETHYLENE	Findings:	18.4 UG/L
Sample Collected: Chemical:	16-OCT-12 TRICHLOROETHYLENE	Findings:	3.12 UG/L
Sample Collected: Chemical:	16-OCT-12 NITRATE (AS NO3)	Findings:	12.4 MG/L
Sample Collected: Chemical:	16-OCT-12 TOTAL TRIHALOMETHANES	Findings:	8.4 UG/L
Sample Collected: Chemical:	15-NOV-12 TRICHLOROETHYLENE	Findings:	5.21 UG/L
Sample Collected: Chemical:	15-NOV-12 TOTAL TRIHALOMETHANES	Findings:	22.309 UG/L
Sample Collected: Chemical:	26-FEB-13 TRICHLOROETHYLENE	Findings:	2.9 UG/L
Sample Collected: Chemical:	26-FEB-13 TOTAL TRIHALOMETHANES	Findings:	7.16 UG/L
Sample Collected: Chemical:	26-MAR-13 TRICHLOROETHYLENE	Findings:	4.84 UG/L
Sample Collected: Chemical:	26-MAR-13 TOTAL TRIHALOMETHANES	Findings:	5.724 UG/L
Sample Collected: Chemical:	28-MAY-13 VANADIUM	Findings:	3.7 UG/L
Sample Collected: Chemical:	28-MAY-13 TRICHLOROETHYLENE	Findings:	0.764 UG/L
Sample Collected: Chemical:	25-JUN-13 TRICHLOROETHYLENE	Findings:	5.35 UG/L
Sample Collected: Chemical:	25-JUN-13 TOTAL TRIHALOMETHANES	Findings:	4.136 UG/L

A5 ESE 1/4 - 1/2 Mile Lower

CA WELLS 2173

Findings:

1.59 UG/L

1.31 UG/L

Water System Information:

Prime Station Code: 02N/15W-36N02 S User ID: MET FRDS Number: 1910067132 County: Los Angeles

WELL/AMBNT/MUN/INTAKE District Number: Station Type: 15

Water Type: Well/Groundwater Well Status: Active Raw

1,000 Feet (10 Seconds) Source Lat/Long: 341230.0 1182330.0 Precision:

Source Name: **RINALDI TOLUCA WELL 15**

System Number: 1910067

System Name: LOS ANGELES-CITY, DEPT. OF WATER & POWER

Organization That Operates System:

P.O. BOX 51111, ROOM 1420 LOS ANGELES, CA 90051

Pop Served: 3700000 Connections: 657422 Area Served: LOS ANGELES

Sample Collected: 06-MAY-11

Findings: 1.17 UG/L Chemical: **TRICHLOROETHYLENE**

Sample Collected: 09-JUN-11

Chemical: TRICHLOROETHYLENE

Sample Collected: 07-JUL-11 Findings:

Chemical: **TRICHLOROETHYLENE**

Sample Collected: 27-OCT-11 Findings: 12. UNITS Chemical: **COLOR**

Sample Collected: 27-OCT-11 Findings: 489. US

Chemical: SPECIFIC CONDUCTANCE

Sample Collected: 27-OCT-11 Findings: 190. MG/L

Chemical: ALKALINITY (TOTAL) AS CACO3

Sample Collected: 27-OCT-11 Findings: 232. MG/L Chemical: **BICARBONATE ALKALINITY**

Sample Collected: 27-OCT-11 Findings: 0.15 UG/L

Chemical: PHOSPHATE (AS PO4)

Sample Collected: 27-OCT-11 215. MG/L Findings:

Chemical: HARDNESS (TOTAL) AS CACO3

Sample Collected: 27-OCT-11 Findings: 64.6 MG/L

Chemical: **CALCIUM**

Sample Collected: 27-OCT-11 Findings: 13. MG/L Chemical: **MAGNESIUM**

Sample Collected: 27-OCT-11 Findings: 23. MG/L Chemical: **SODIUM**

Sample Collected: 27-OCT-11 Findings: 4.08 MG/L Chemical: POTASSIUM

Sample Collected: 27-OCT-11 Findings: 13.2 MG/L

Chemical: **CHLORIDE**

Sample Collected: 27-OCT-11 Findings: 0.326 MG/L

Chemical: FLUORIDE (F) (NATURAL-SOURCE)

Findings: Sample Collected: 27-OCT-11 23.9 MG/L

Chemical: **SILICA**

Sample Collected: Chemical:	27-OCT-11 IRON	Findings:	668. UG/L
Sample Collected: Chemical:	27-OCT-11 MANGANESE	Findings:	57.4 UG/L
Sample Collected: Chemical:	27-OCT-11 VANADIUM	Findings:	5. UG/L
Sample Collected: Chemical:	27-OCT-11 URANIUM (PCI/L)	Findings:	2.35 PCI/L
Sample Collected: Chemical:	27-OCT-11 TRICHLOROETHYLENE	Findings:	1.43 UG/L
Sample Collected: Chemical:	27-OCT-11 TOTAL DISSOLVED SOLIDS	Findings:	332. MG/L
Sample Collected: Chemical:	27-OCT-11 LANGELIER INDEX AT SOURCE TEI	Findings: MP.	0.35
Sample Collected: Chemical:	27-OCT-11 NITRATE (AS NO3)	Findings:	8.11 MG/L
Sample Collected: Chemical:	27-OCT-11 TURBIDITY, LABORATORY	Findings:	5.7 NTU
Sample Collected: Chemical:	27-OCT-11 BROMIDE	Findings:	6.4e-002 MG/L
Sample Collected: Chemical:	27-OCT-11 NITRATE + NITRITE (AS N)	Findings:	1830. UG/L
Sample Collected: Chemical:	22-FEB-12 VANADIUM	Findings:	4.4 UG/L
Sample Collected: Chemical:	22-FEB-12 TETRACHLOROETHYLENE	Findings:	0.561 UG/L
Sample Collected: Chemical:	22-FEB-12 TRICHLOROETHYLENE	Findings:	11.3 UG/L
Sample Collected: Chemical:	06-MAR-12 VANADIUM	Findings:	4.3 UG/L
Sample Collected: Chemical:	06-MAR-12 TRICHLOROETHYLENE	Findings:	1.79 UG/L
Sample Collected: Chemical:	04-APR-12 TRICHLOROETHYLENE	Findings:	1.91 UG/L
Sample Collected: Chemical:	08-MAY-12 TRICHLOROETHYLENE	Findings:	1.43 UG/L
Sample Collected: Chemical:	06-JUN-12 TETRACHLOROETHYLENE	Findings:	0.818 UG/L
Sample Collected: Chemical:	06-JUN-12 TRICHLOROETHYLENE	Findings:	22.6 UG/L
Sample Collected: Chemical:	26-JUL-12 TETRACHLOROETHYLENE	Findings:	1.24 UG/L
Sample Collected: Chemical:	26-JUL-12 TRICHLOROETHYLENE	Findings:	39.7 UG/L

Sample Collected: Chemical:	14-AUG-12 TETRACHLOROETHYLENE	Findings:	1.43 UG/L
Sample Collected: Chemical:	14-AUG-12 TRICHLOROETHYLENE	Findings:	45.7 UG/L
Sample Collected: Chemical:	16-OCT-12 TRICHLOROETHYLENE	Findings:	3.83 UG/L
Sample Collected: Chemical:	16-OCT-12 NITRATE (AS NO3)	Findings:	8.51 MG/L
Sample Collected: Chemical:	15-NOV-12 TRICHLOROETHYLENE	Findings:	5.47 UG/L
Sample Collected: Chemical:	26-FEB-13 TRICHLOROETHYLENE	Findings:	16.1 UG/L
Sample Collected: Chemical:	26-FEB-13 TOTAL TRIHALOMETHANES	Findings:	5.66 UG/L
Sample Collected: Chemical:	26-MAR-13 TRICHLOROETHYLENE	Findings:	3.57 UG/L
Sample Collected: Chemical:	28-MAY-13 VANADIUM	Findings:	4.5 UG/L
Sample Collected: Chemical:	28-MAY-13 TRICHLOROETHYLENE	Findings:	4.74 UG/L
Sample Collected: Chemical:	25-JUN-13 TETRACHLOROETHYLENE	Findings:	0.929 UG/L
Sample Collected: Chemical:	25-JUN-13 TRICHLOROETHYLENE	Findings:	26.1 UG/L
Sample Collected: Chemical:	23-JUL-13 TETRACHLOROETHYLENE	Findings:	1.18 UG/L
Sample Collected: Chemical:	23-JUL-13 TRICHLOROETHYLENE	Findings:	33.8 UG/L
Sample Collected: Chemical:	22-AUG-13 TETRACHLOROETHYLENE	Findings:	1.2 UG/L
Sample Collected: Chemical:	22-AUG-13 TRICHLOROETHYLENE	Findings:	31.7 UG/L
Sample Collected: Chemical:	19-SEP-13 TETRACHLOROETHYLENE	Findings:	1.51 UG/L
Sample Collected: Chemical:	19-SEP-13 TRICHLOROETHYLENE	Findings:	37.9 UG/L
Sample Collected: Chemical:	17-OCT-13 TETRACHLOROETHYLENE	Findings:	2. UG/L
Sample Collected: Chemical:	17-OCT-13 TRICHLOROETHYLENE	Findings:	42.6 UG/L
Sample Collected: Chemical:	17-OCT-13 NITRATE (AS NO3)	Findings:	20.8 MG/L
Sample Collected: Chemical:	21-NOV-13 TETRACHLOROETHYLENE	Findings:	1.07 UG/L

Sample Collected: Chemical:	21-NOV-13 TRICHLOROETHYLENE	Findings:	21.5 UG/L
Sample Collected: Chemical:	10-DEC-13 TETRACHLOROETHYLENE	Findings:	1.02 UG/L
Sample Collected: Chemical:	10-DEC-13 TRICHLOROETHYLENE	Findings:	20.9 UG/L
Sample Collected: Chemical:	14-JAN-14 TRICHLOROETHYLENE	Findings:	. 8.91 UG/L
Sample Collected: Chemical:	12-FEB-14 TETRACHLOROETHYLENE	Findings:	. 0.727 UG/L
Sample Collected: Chemical:	12-FEB-14 TRICHLOROETHYLENE	Findings:	. 14.6 UG/L
Sample Collected: Chemical:	18-MAR-14 TRICHLOROETHYLENE	Findings:	. 7.67 UG/L
Sample Collected: Chemical:	22-MAY-14 VANADIUM	Findings:	. 4. UG/L
Sample Collected: Chemical:	22-MAY-14 TETRACHLOROETHYLENE	Findings:	. 1.22 UG/L
Sample Collected: Chemical:	22-MAY-14 TRICHLOROETHYLENE	Findings:	. 22.2 UG/L
Sample Collected: Chemical:	24-JUN-14 TETRACHLOROETHYLENE	Findings:	. 1.97 UG/L
Sample Collected: Chemical:	24-JUN-14 TRICHLOROETHYLENE	Findings:	. 35.8 UG/L
Sample Collected: Chemical:	24-JUN-14 CIS-1,2-DICHLOROETHYLENE	Findings:	. 0.527 UG/L
Sample Collected: Chemical:	29-JUL-14 TETRACHLOROETHYLENE	Findings:	. 2.59 UG/L
Sample Collected: Chemical:	29-JUL-14 TRICHLOROETHYLENE	Findings:	. 46.4 UG/L
Sample Collected: Chemical:	29-JUL-14 CIS-1,2-DICHLOROETHYLENE	Findings:	. 0.691 UG/L
Sample Collected: Chemical:	21-AUG-14 TETRACHLOROETHYLENE	Findings:	. 4.42 UG/L
Sample Collected: Chemical:	21-AUG-14 TRICHLOROETHYLENE	Findings:	. 68.8 UG/L
Sample Collected: Chemical:	21-AUG-14 CIS-1,2-DICHLOROETHYLENE	Findings:	. 1.03 UG/L
Sample Collected: Chemical:	16-SEP-14 TETRACHLOROETHYLENE	Findings:	. 4.32 UG/L
Sample Collected: Chemical:	16-SEP-14 TRICHLOROETHYLENE	Findings:	. 65.3 UG/L
Sample Collected: Chemical:	16-SEP-14 CIS-1,2-DICHLOROETHYLENE	Findings:	. 1.13 UG/L

Sample Collected: 04-DEC-14 Findings: . 1.59 UG/L Chemical: CHROMIUM, HEXAVALENT Sample Collected: 04-DEC-14 Findings: . 1.54 UG/L Chemical: **TETRACHLOROETHYLENE** Sample Collected: 04-DEC-14 Findings: . 17.8 UG/L Chemical: **TRICHLOROETHYLENE** Sample Collected: 16-JAN-15 Findings: . 0.703 UG/L Chemical: **TETRACHLOROETHYLENE** Sample Collected: 16-JAN-15 Findings: . 9.18 UG/L Chemical: **TRICHLOROETHYLENE** 04-FEB-15 Sample Collected: . 0.548 UG/L Findings: **TETRACHLOROETHYLENE** Chemical: Sample Collected: 04-FEB-15 Findings: . 7.29 UG/L Chemical: TRICHLOROETHYLENE Sample Collected: 11-MAR-15 Findings: . 4.31 UG/L Chemical: **TRICHLOROETHYLENE** Sample Collected: 09-APR-15 Findings: . 3.23 UG/L Chemical: **TRICHLOROETHYLENE** Sample Collected: 14-MAY-15 Findings: . 4.4 UG/L Chemical: **VANADIUM** Sample Collected: 14-MAY-15 Findings: . 1.42 UG/L TRICHLOROETHYLENE Chemical:

A6
ESE CA WELLS 2172
1/4 - 1/2 Mile

Water System Information:

Lower

Prime Station Code: 02N/15W-36N01 S User ID: MET

FRDS Number: 1910067131 County: Los Angeles

District Number: 15 Station Type: WELL/ĀMBNT/MUN/INTAKE

Water Type: Well/Groundwater Well Status: Active Raw

Source Lat/Long: 341230.0 1182330.0 Precision: 1,000 Feet (10 Seconds)

Source Name: RINALDI TOLUCA WELL 14

System Number: 1910067

System Name: LOS ANGELES-CITY, DEPT. OF WATER & POWER

Organization That Operates System:

P.O. BOX 51111, ROOM 1420 LOS ANGELES, CA 90051

Pop Served: 3700000 Connections: 657422

Area Served: LOS ANGELES

Sample Collected: 04-DEC-14 Findings: . 2.55 UG/L

Chemical: TETRACHLOROETHYLENE

Sample Collected: 04-DEC-14 Findings: . 30.1 UG/L

Chemical: TRICHLOROETHYLENE

Sample Collected: 04-DEC-14 Findings: . 0.528 UG/L

Chemical: CIS-1,2-DICHLOROETHYLENE

Sample Collected: Chemical:	16-JAN-15 TETRACHLOROETHYLENE	Findings:	. 0.849 UG/L
Sample Collected: Chemical:	16-JAN-15 TRICHLOROETHYLENE	Findings:	. 9.74 UG/L
Sample Collected: Chemical:	04-FEB-15 TETRACHLOROETHYLENE	Findings:	. 0.811 UG/L
Sample Collected: Chemical:	04-FEB-15 TRICHLOROETHYLENE	Findings:	. 9.19 UG/L
Sample Collected: Chemical:	11-MAR-15 TETRACHLOROETHYLENE	Findings:	. 0.844 UG/L
Sample Collected: Chemical:	11-MAR-15 TRICHLOROETHYLENE	Findings:	. 10.3 UG/L
Sample Collected: Chemical:	09-APR-15 TETRACHLOROETHYLENE	Findings:	. 0.99 UG/L
Sample Collected: Chemical:	09-APR-15 TRICHLOROETHYLENE	Findings:	. 12.8 UG/L
Sample Collected: Chemical:	14-MAY-15 VANADIUM	Findings:	. 3.6 UG/L
Sample Collected: Chemical:	14-MAY-15 TETRACHLOROETHYLENE	Findings:	. 0.901 UG/L
Sample Collected: Chemical:	14-MAY-15 TRICHLOROETHYLENE	Findings:	. 10.9 UG/L
Sample Collected: Chemical:	06-MAY-11 TRICHLOROETHYLENE	Findings:	2.28 UG/L
Sample Collected: Chemical:	09-JUN-11 TRICHLOROETHYLENE	Findings:	2. UG/L
Sample Collected: Chemical:	07-JUL-11 TRICHLOROETHYLENE	Findings:	1.82 UG/L
Sample Collected: Chemical:	27-OCT-11 COLOR	Findings:	5. UNITS
Sample Collected: Chemical:	27-OCT-11 SPECIFIC CONDUCTANCE	Findings:	528. US
Sample Collected: Chemical:	27-OCT-11 ALKALINITY (TOTAL) AS CACO3	Findings:	201. MG/L
Sample Collected: Chemical:	27-OCT-11 BICARBONATE ALKALINITY	Findings:	245. MG/L
Sample Collected: Chemical:	27-OCT-11 PHOSPHATE (AS PO4)	Findings:	0.135 UG/L
Sample Collected: Chemical:	27-OCT-11 HARDNESS (TOTAL) AS CACO3	Findings:	235. MG/L
Sample Collected: Chemical:	27-OCT-11 CALCIUM	Findings:	70.8 MG/L
Sample Collected: Chemical:	27-OCT-11 MAGNESIUM	Findings:	14.1 MG/L
Sample Collected: Chemical: Sample Collected:	27-OCT-11 CALCIUM 27-OCT-11	-	

Sample Collected: Chemical:	27-OCT-11 SODIUM	Findings:	24.6 MG/L
Sample Collected: Chemical:	27-OCT-11 POTASSIUM	Findings:	4.22 MG/L
Sample Collected: Chemical:	27-OCT-11 CHLORIDE	Findings:	14.3 MG/L
Sample Collected: Chemical:	27-OCT-11 FLUORIDE (F) (NATURAL-SOURCE)	Findings:	0.315 MG/L
Sample Collected: Chemical:	27-OCT-11 SILICA	Findings:	23. MG/L
Sample Collected: Chemical:	27-OCT-11 BORON	Findings:	104. UG/L
Sample Collected: Chemical:	27-OCT-11 VANADIUM	Findings:	4.5 UG/L
Sample Collected: Chemical:	27-OCT-11 URANIUM (PCI/L)	Findings:	2.75 PCI/L
Sample Collected: Chemical:	27-OCT-11 TRICHLOROETHYLENE	Findings:	4.43 UG/L
Sample Collected: Chemical:	27-OCT-11 TOTAL DISSOLVED SOLIDS	Findings:	352. MG/L
Sample Collected: Chemical:	27-OCT-11 LANGELIER INDEX AT SOURCE TEM	Findings: MP.	0.34
Sample Collected: Chemical:	27-OCT-11 NITRATE (AS NO3)	Findings:	9.48 MG/L
Sample Collected: Chemical:	27-OCT-11 TURBIDITY, LABORATORY	Findings:	0.25 NTU
Sample Collected: Chemical:	27-OCT-11 BROMIDE	Findings:	7.7e-002 MG/L
Sample Collected: Chemical:	27-OCT-11 NITRATE + NITRITE (AS N)	Findings:	2140. UG/L
Sample Collected: Chemical:	22-FEB-12 VANADIUM	Findings:	3.7 UG/L
Sample Collected: Chemical:	22-FEB-12 TETRACHLOROETHYLENE	Findings:	0.624 UG/L
Sample Collected: Chemical:	22-FEB-12 TRICHLOROETHYLENE	Findings:	20.2 UG/L
Sample Collected: Chemical:	06-MAR-12 VANADIUM	Findings:	4. UG/L
Sample Collected: Chemical:	06-MAR-12 TRICHLOROETHYLENE	Findings:	2.35 UG/L
Sample Collected: Chemical:	04-APR-12 TRICHLOROETHYLENE	Findings:	1.11 UG/L
Sample Collected: Chemical:	08-MAY-12 TRICHLOROETHYLENE	Findings:	1.67 UG/L

Sample Collected: Chemical:	06-JUN-12 TETRACHLOROETHYLENE	Findings:	0.619 UG/L
Sample Collected: Chemical:	06-JUN-12 TRICHLOROETHYLENE	Findings:	21.1 UG/L
Sample Collected: Chemical:	26-JUL-12 TETRACHLOROETHYLENE	Findings:	0.934 UG/L
Sample Collected: Chemical:	26-JUL-12 TRICHLOROETHYLENE	Findings:	33.3 UG/L
Sample Collected: Chemical:	14-AUG-12 TETRACHLOROETHYLENE	Findings:	1.05 UG/L
Sample Collected: Chemical:	14-AUG-12 TRICHLOROETHYLENE	Findings:	34.8 UG/L
Sample Collected: Chemical:	16-OCT-12 TETRACHLOROETHYLENE	Findings:	0.637 UG/L
Sample Collected: Chemical:	16-OCT-12 TRICHLOROETHYLENE	Findings:	19.6 UG/L
Sample Collected: Chemical:	16-OCT-12 NITRATE (AS NO3)	Findings:	13.6 MG/L
Sample Collected: Chemical:	15-NOV-12 TETRACHLOROETHYLENE	Findings:	1.54 UG/L
Sample Collected: Chemical:	15-NOV-12 TRICHLOROETHYLENE	Findings:	37.1 UG/L
Sample Collected: Chemical:	26-FEB-13 TETRACHLOROETHYLENE	Findings:	0.645 UG/L
Sample Collected: Chemical:	26-FEB-13 TRICHLOROETHYLENE	Findings:	21.7 UG/L
Sample Collected: Chemical:	26-MAR-13 TETRACHLOROETHYLENE	Findings:	1.08 UG/L
Sample Collected: Chemical:	26-MAR-13 TRICHLOROETHYLENE	Findings:	36.1 UG/L
Sample Collected: Chemical:	28-MAY-13 VANADIUM	Findings:	4. UG/L
Sample Collected: Chemical:	28-MAY-13 TRICHLOROETHYLENE	Findings:	8.96 UG/L
Sample Collected: Chemical:	25-JUN-13 TETRACHLOROETHYLENE	Findings:	0.81 UG/L
Sample Collected: Chemical:	25-JUN-13 TRICHLOROETHYLENE	Findings:	24.3 UG/L
Sample Collected: Chemical:	23-JUL-13 TETRACHLOROETHYLENE	Findings:	0.969 UG/L
Sample Collected: Chemical:	23-JUL-13 TRICHLOROETHYLENE	Findings:	26.2 UG/L
Sample Collected: Chemical:	22-AUG-13 TETRACHLOROETHYLENE	Findings:	1.27 UG/L

Sample Collected: Chemical:	22-AUG-13 TRICHLOROETHYLENE	Findings:	29.5 UG/L
Sample Collected: Chemical:	19-SEP-13 TETRACHLOROETHYLENE	Findings:	1.31 UG/L
Sample Collected: Chemical:	19-SEP-13 TRICHLOROETHYLENE	Findings:	28.7 UG/L
Sample Collected: Chemical:	17-OCT-13 TETRACHLOROETHYLENE	Findings:	1.83 UG/L
Sample Collected: Chemical:	17-OCT-13 TRICHLOROETHYLENE	Findings:	31.7 UG/L
Sample Collected: Chemical:	17-OCT-13 NITRATE (AS NO3)	Findings:	17.4 MG/L
Sample Collected: Chemical:	21-NOV-13 TETRACHLOROETHYLENE	Findings:	2.11 UG/L
Sample Collected: Chemical:	21-NOV-13 TRICHLOROETHYLENE	Findings:	29.7 UG/L
Sample Collected: Chemical:	21-NOV-13 CIS-1,2-DICHLOROETHYLENE	Findings:	0.503 UG/L
Sample Collected: Chemical:	10-DEC-13 TETRACHLOROETHYLENE	Findings:	1.75 UG/L
Sample Collected: Chemical:	10-DEC-13 TRICHLOROETHYLENE	Findings:	27.4 UG/L
Sample Collected: Chemical:	14-JAN-14 TETRACHLOROETHYLENE	Findings:	. 1.13 UG/L
Sample Collected: Chemical:	14-JAN-14 TRICHLOROETHYLENE	Findings:	. 20.3 UG/L
Sample Collected: Chemical:	12-FEB-14 TETRACHLOROETHYLENE	Findings:	. 1.1 UG/L
Sample Collected: Chemical:	12-FEB-14 TRICHLOROETHYLENE	Findings:	. 18.8 UG/L
Sample Collected: Chemical:	18-MAR-14 TETRACHLOROETHYLENE	Findings:	. 1.27 UG/L
Sample Collected: Chemical:	18-MAR-14 TRICHLOROETHYLENE	Findings:	. 20.5 UG/L
Sample Collected: Chemical:	22-MAY-14 VANADIUM	Findings:	. 3.3 UG/L
Sample Collected: Chemical:	22-MAY-14 TETRACHLOROETHYLENE	Findings:	. 1.82 UG/L
Sample Collected: Chemical:	22-MAY-14 TRICHLOROETHYLENE	Findings:	. 28. UG/L
Sample Collected: Chemical:	22-MAY-14 CIS-1,2-DICHLOROETHYLENE	Findings:	. 0.535 UG/L
Sample Collected: Chemical:	24-JUN-14 TETRACHLOROETHYLENE	Findings:	. 2.02 UG/L

Sample Collected: 24-JUN-14 Findings: . 27.3 UG/L Chemical: **TRICHLOROETHYLENE** Sample Collected: 29-JUL-14 Findings: . 2.47 UG/L Chemical: **TETRACHLOROETHYLENE** Sample Collected: 29-JUL-14 Findings: . 29.8 UG/L Chemical: **TRICHLOROETHYLENE** Sample Collected: 29-JUL-14 Findings: . 0.544 UG/L Chemical: CIS-1,2-DICHLOROETHYLENE Sample Collected: 21-AUG-14 Findings: . 2.88 UG/L Chemical: **TETRACHLOROETHYLENE** Sample Collected: Findings: 21-AUG-14 . 34.1 UG/L Chemical: TRICHLOROETHYLENE Sample Collected: 21-AUG-14 Findings: . 0.532 UG/L Chemical: CIS-1,2-DICHLOROETHYLENE Sample Collected: 16-SEP-14 Findings: . 2.87 UG/L Chemical: **TETRACHLOROETHYLENE** Sample Collected: 16-SEP-14 Findings: . 35. UG/L Chemical: **TRICHLOROETHYLENE** Sample Collected: 16-SEP-14 Findings: . 0.613 UG/L Chemical: CIS-1,2-DICHLOROETHYLENE

A7
ESE CA WELLS 2171
1/4 - 1/2 Mile

Water System Information:

Lower

Prime Station Code: 02N/15W-36M01 S User ID: MET FRDS Number: 1910067118 County: Los Angeles

District Number: 15 Station Type: WELL/AMBNT/MUN/INTAKE

Water Type: Well/Groundwater Well Status: Active Raw

Source Lat/Long: 341230.0 1182330.0 Precision: 1,000 Feet (10 Seconds)

Source Name: RINALDI TOLUCA WELL 01

System Number: 1910067

System Name: LOS ANGELES-CITY, DEPT. OF WATER & POWER

Organization That Operates System:

P.O. BOX 51111, ROOM 1420 LOS ANGELES, CA 90051

Pop Served: 3700000 Connections: 657422

Area Served: LOS ANGELES

Sample Collected: 27-OCT-11 Findings: 5.91 UG/L

Chemical: TRICHLOROETHYLENE

Sample Collected: 27-OCT-11 Findings: 9.21 MG/L

Chemical: NITRATE (AS NO3)

Sample Collected: 22-FEB-12 Findings: 3.8 UG/L Chemical: VANADIUM

Sample Collected: 22-FEB-12 Findings: 1.06 UG/L

Chemical: TETRACHLOROETHYLENE

Sample Collected: Chemical:	22-FEB-12 TRICHLOROETHYLENE	Findings:	22.8 UG/L
Sample Collected: Chemical:	06-MAR-12 VANADIUM	Findings:	3.8 UG/L
Sample Collected: Chemical:	06-MAR-12 TRICHLOROETHYLENE	Findings:	2.65 UG/L
Sample Collected: Chemical:	06-JUN-12 TETRACHLOROETHYLENE	Findings:	0.858 UG/L
Sample Collected: Chemical:	06-JUN-12 TRICHLOROETHYLENE	Findings:	18.3 UG/L
Sample Collected: Chemical:	19-JUL-12 TETRACHLOROETHYLENE	Findings:	1.48 UG/L
Sample Collected: Chemical:	19-JUL-12 TRICHLOROETHYLENE	Findings:	30.2 UG/L
Sample Collected: Chemical:	16-AUG-12 TETRACHLOROETHYLENE	Findings:	1.75 UG/L
Sample Collected: Chemical:	16-AUG-12 TRICHLOROETHYLENE	Findings:	33.4 UG/L
Sample Collected: Chemical:	16-OCT-12 COLOR	Findings:	4. UNITS
Sample Collected: Chemical:	16-OCT-12 SPECIFIC CONDUCTANCE	Findings:	556. US
Sample Collected: Chemical:	16-OCT-12 ALKALINITY (TOTAL) AS CACO3	Findings:	205. MG/L
Sample Collected: Chemical:	16-OCT-12 BICARBONATE ALKALINITY	Findings:	250. MG/L
Sample Collected: Chemical:	16-OCT-12 PHOSPHATE (AS PO4)	Findings:	0.117 UG/L
Sample Collected: Chemical:	16-OCT-12 HARDNESS (TOTAL) AS CACO3	Findings:	227. MG/L
Sample Collected: Chemical:	16-OCT-12 CALCIUM	Findings:	68.5 MG/L
Sample Collected: Chemical:	16-OCT-12 MAGNESIUM	Findings:	13.5 MG/L
Sample Collected: Chemical:	16-OCT-12 SODIUM	Findings:	24.6 MG/L
Sample Collected: Chemical:	16-OCT-12 POTASSIUM	Findings:	4.25 MG/L
Sample Collected: Chemical:	16-OCT-12 CHLORIDE	Findings:	15.6 MG/L
Sample Collected: Chemical:	16-OCT-12 FLUORIDE (F) (NATURAL-SOURCE)	Findings:	0.288 MG/L
Sample Collected: Chemical:	16-OCT-12 SILICA	Findings:	26.1 MG/L

Sample Collected: Chemical:	16-OCT-12 BORON	Findings:	127. UG/L
Sample Collected: Chemical:	16-OCT-12 VANADIUM	Findings:	3.6 UG/L
Sample Collected: Chemical:	16-OCT-12 URANIUM (PCI/L)	Findings:	2.61 PCI/L
Sample Collected: Chemical:	16-OCT-12 TETRACHLOROETHYLENE	Findings:	0.965 UG/L
Sample Collected: Chemical:	16-OCT-12 TRICHLOROETHYLENE	Findings:	14.1 UG/L
Sample Collected: Chemical:	16-OCT-12 TOTAL DISSOLVED SOLIDS	Findings:	344. MG/L
Sample Collected: Chemical:	16-OCT-12 LANGELIER INDEX AT SOURCE TEI	Findings: MP.	0.63
Sample Collected: Chemical:	16-OCT-12 NITRATE (AS NO3)	Findings:	13.1 MG/L
Sample Collected: Chemical:	16-OCT-12 TURBIDITY, LABORATORY	Findings:	0.2 NTU
Sample Collected: Chemical:	16-OCT-12 BROMIDE	Findings:	7.6e-002 MG/L
Sample Collected: Chemical:	16-OCT-12 NITRATE + NITRITE (AS N)	Findings:	2960. UG/L
Sample Collected: Chemical:	29-NOV-12 TETRACHLOROETHYLENE	Findings:	1.79 UG/L
Sample Collected: Chemical:	29-NOV-12 TRICHLOROETHYLENE	Findings:	25.9 UG/L
Sample Collected: Chemical:	26-FEB-13 VANADIUM	Findings:	3.8 UG/L
Sample Collected: Chemical:	26-FEB-13 TETRACHLOROETHYLENE	Findings:	0.804 UG/L
Sample Collected: Chemical:	26-FEB-13 TRICHLOROETHYLENE	Findings:	15.6 UG/L
Sample Collected: Chemical:	26-MAR-13 TETRACHLOROETHYLENE	Findings:	1.6 UG/L
Sample Collected: Chemical:	26-MAR-13 TRICHLOROETHYLENE	Findings:	25.6 UG/L
Sample Collected: Chemical:	28-MAY-13 TRICHLOROETHYLENE	Findings:	4.56 UG/L
Sample Collected: Chemical:	25-JUN-13 TETRACHLOROETHYLENE	Findings:	1.11 UG/L
Sample Collected: Chemical:	25-JUN-13 TRICHLOROETHYLENE	Findings:	19.2 UG/L
Sample Collected: Chemical:	23-JUL-13 TETRACHLOROETHYLENE	Findings:	1.16 UG/L

23-JUL-13 TRICHLOROETHYLENE	Findings:	21.1 UG/L
22-AUG-13 TETRACHLOROETHYLENE	Findings:	1.38 UG/L
22-AUG-13 TRICHLOROETHYLENE	Findings:	21.9 UG/L
19-SEP-13 TETRACHLOROETHYLENE	Findings:	1.47 UG/L
19-SEP-13 TRICHLOROETHYLENE	Findings:	20.7 UG/L
17-OCT-13 TETRACHLOROETHYLENE	Findings:	1.63 UG/L
17-OCT-13 TRICHLOROETHYLENE	Findings:	23.6 UG/L
17-OCT-13 NITRATE (AS NO3)	Findings:	17.6 MG/L
21-NOV-13 TETRACHLOROETHYLENE	Findings:	2.56 UG/L
21-NOV-13 TRICHLOROETHYLENE	Findings:	24.5 UG/L
10-DEC-13 TETRACHLOROETHYLENE	Findings:	2.22 UG/L
10-DEC-13 TRICHLOROETHYLENE	Findings:	21.3 UG/L
14-JAN-14 TETRACHLOROETHYLENE	Findings:	. 1.3 UG/L
14-JAN-14 TRICHLOROETHYLENE	Findings:	. 13. UG/L
12-FEB-14 TETRACHLOROETHYLENE	Findings:	. 1.07 UG/L
12-FEB-14 TRICHLOROETHYLENE	Findings:	. 11. UG/L
18-MAR-14 TETRACHLOROETHYLENE	Findings:	. 1.44 UG/L
18-MAR-14 TRICHLOROETHYLENE	Findings:	. 14.1 UG/L
22-MAY-14 TETRACHLOROETHYLENE	Findings:	. 2.2 UG/L
22-MAY-14 TRICHLOROETHYLENE	Findings:	. 22.9 UG/L
24-JUN-14 TETRACHLOROETHYLENE	Findings:	. 2.44 UG/L
24-JUN-14 TRICHLOROETHYLENE	Findings:	. 22.9 UG/L
	TRICHLOROETHYLENE 22-AUG-13 TETRACHLOROETHYLENE 22-AUG-13 TRICHLOROETHYLENE 19-SEP-13 TETRACHLOROETHYLENE 19-SEP-13 TRICHLOROETHYLENE 17-OCT-13 TETRACHLOROETHYLENE 17-OCT-13 TRICHLOROETHYLENE 17-OCT-13 NITRATE (AS NO3) 21-NOV-13 TETRACHLOROETHYLENE 21-NOV-13 TRICHLOROETHYLENE 10-DEC-13 TETRACHLOROETHYLENE 10-DEC-13 TETRACHLOROETHYLENE 14-JAN-14 TETRACHLOROETHYLENE 14-JAN-14 TETRACHLOROETHYLENE 12-FEB-14 TETRACHLOROETHYLENE 12-FEB-14 TETRACHLOROETHYLENE 12-FEB-14 TRICHLOROETHYLENE 12-FEB-14 TETRACHLOROETHYLENE 12-FEB-14 TRICHLOROETHYLENE 12-FEB-14 TRICHLOROETHYLENE 12-FEB-14 TRICHLOROETHYLENE 12-FEB-14 TRICHLOROETHYLENE 12-FEB-14 TRICHLOROETHYLENE 12-FEB-14 TRICHLOROETHYLENE 22-MAY-14 TRICHLOROETHYLENE 22-MAY-14 TRICHLOROETHYLENE 24-JUN-14 TETRACHLOROETHYLENE	TRICHLOROETHYLENE 22-AUG-13 TETRACHLOROETHYLENE 22-AUG-13 TRICHLOROETHYLENE 19-SEP-13 TETRACHLOROETHYLENE 19-SEP-13 TRICHLOROETHYLENE 19-SEP-13 TRICHLOROETHYLENE 17-OCT-13 TETRACHLOROETHYLENE 17-OCT-13 TRICHLOROETHYLENE 17-OCT-13 TRICHLOROETHYLENE 17-OCT-13 TRICHLOROETHYLENE 17-OCT-13 TRICHLOROETHYLENE 10-DEC-13 TETRACHLOROETHYLENE 10-DEC-13 TETRACHLOROETHYLENE 10-DEC-13 TETRACHLOROETHYLENE 10-DEC-13 TRICHLOROETHYLENE 10-DEC-13 TRICHLOROETHYLENE 10-DEC-14 TETRACHLOROETHYLENE 10-DEC-15 TRICHLOROETHYLENE 10-DEC-16 TRICHLOROETHYLENE 10-DEC-17 TRICHLOROETHYLENE 10-DEC-18 TRICHLOROETHYLENE 10-DEC-19 TRICHLOROETHYLENE 10-DEC-19 TRICHLOROETHYLENE 10-DEC-11 TRICHLOROETHYLENE 10-DEC-12 TRICHLOROETHYLENE 10-DEC-13 TR

Sample Collected: Chemical:	29-JUL-14 TETRACHLOROETHYLENE	Findings:	. 2.55 UG/L
Sample Collected: Chemical:	29-JUL-14 TRICHLOROETHYLENE	Findings:	. 21.9 UG/L
Sample Collected: Chemical:	21-AUG-14 TETRACHLOROETHYLENE	Findings:	. 3.6 UG/L
Sample Collected: Chemical:	21-AUG-14 TRICHLOROETHYLENE	Findings:	. 26.7 UG/L
Sample Collected: Chemical:	21-AUG-14 CIS-1,2-DICHLOROETHYLENE	Findings:	. 0.539 UG/L
Sample Collected: Chemical:	11-SEP-14 TETRACHLOROETHYLENE	Findings:	. 3.9 UG/L
Sample Collected: Chemical:	11-SEP-14 TRICHLOROETHYLENE	Findings:	. 28.6 UG/L
Sample Collected: Chemical:	11-SEP-14 CIS-1,2-DICHLOROETHYLENE	Findings:	. 0.643 UG/L
Sample Collected: Chemical:	11-DEC-14 CHROMIUM, HEXAVALENT	Findings:	. 1.25 UG/L
Sample Collected: Chemical:	11-DEC-14 TETRACHLOROETHYLENE	Findings:	. 1.64 UG/L
Sample Collected: Chemical:	11-DEC-14 TRICHLOROETHYLENE	Findings:	. 10.6 UG/L
Sample Collected: Chemical:	13-JAN-15 TETRACHLOROETHYLENE	Findings:	. 1.19 UG/L
Sample Collected: Chemical:	13-JAN-15 TRICHLOROETHYLENE	Findings:	. 6.59 UG/L
Sample Collected: Chemical:	10-FEB-15 TETRACHLOROETHYLENE	Findings:	. 0.944 UG/L
Sample Collected: Chemical:	10-FEB-15 TRICHLOROETHYLENE	Findings:	. 4.87 UG/L
Sample Collected: Chemical:	11-MAR-15 VANADIUM	Findings:	. 3.5 UG/L
Sample Collected: Chemical:	11-MAR-15 TETRACHLOROETHYLENE	Findings:	. 0.75 UG/L
Sample Collected: Chemical:	11-MAR-15 TRICHLOROETHYLENE	Findings:	. 4.7 UG/L
Sample Collected: Chemical:	09-APR-15 TETRACHLOROETHYLENE	Findings:	. 0.962 UG/L
Sample Collected: Chemical:	09-APR-15 TRICHLOROETHYLENE	Findings:	. 6.52 UG/L
Sample Collected: Chemical:	14-MAY-15 TETRACHLOROETHYLENE	Findings:	. 1.13 UG/L
Sample Collected: Chemical:	14-MAY-15 TRICHLOROETHYLENE	Findings:	. 7.08 UG/L

Map ID Direction Distance

Database EDR ID Number Elevation

B8 NNW **CA WELLS** 2160

1/2 - 1 Mile Higher

Water System Information:

Prime Station Code: 02N/15W-26P05 S User ID: MET FRDS Number: 1910067126 County: Los Angeles

Station Type: WELL/AMBNT/MUN/INTAKE District Number: 15

Water Type: Well/Groundwater Well Status: Active Raw

341300.0 1182400.0 1,000 Feet (10 Seconds) Source Lat/Long: Precision:

Source Name: **RINALDI TOLUCA WELL 09**

System Number: 1910067

System Name: LOS ANGELES-CITY, DEPT. OF WATER & POWER

Organization That Operates System:

P.O. BOX 51111, ROOM 1420 LOS ANGELES, CA 90051

Pop Served: 3700000 Connections: 657422

Area Served: LOS ANGELES

Sample Collected: 06-MAY-11 Findings: 9.17 MG/L

Chemical: NITRATE (AS NO3)

Sample Collected: Findings: 27-OCT-11 5. UNITS Chemical: **COLOR**

Sample Collected: 27-OCT-11

Sample Collected:

Findings: 415. US SPECIFIC CONDUCTANCE Chemical:

Sample Collected: 27-OCT-11 Findings: 167. MG/L

Chemical: ALKALINITY (TOTAL) AS CACO3

Sample Collected: 27-OCT-11 Findings: 204. MG/L

Chemical: **BICARBONATE ALKALINITY**

Sample Collected: 27-OCT-11 Findings: 0.166 UG/L Chemical: PHOSPHATE (AS PO4)

Sample Collected: 27-OCT-11 Findings: 0.506 MG/L

Chemical: TOTAL ORGANIC CARBON (TOC)

Findings: Chemical: HARDNESS (TOTAL) AS CACO3

Sample Collected: 27-OCT-11 Findings: 48.6 MG/L

Chemical: **CALCIUM**

Sample Collected: 27-OCT-11 Findings: 10.6 MG/L Chemical: **MAGNESIUM**

Sample Collected: 27-OCT-11 Findings: 26.3 MG/L

Chemical: **SODIUM**

Sample Collected: 27-OCT-11 Findings: 3.36 MG/L

POTASSIUM Chemical:

27-OCT-11 14.3 MG/L Sample Collected: Findings: Chemical: **CHLORIDE**

165. MG/L

Sample Collected: Chemical:	27-OCT-11 FLUORIDE (F) (NATURAL-SOURCE)	Findings:	0.26 MG/L
Sample Collected: Chemical:	27-OCT-11 SILICA	Findings:	23.5 MG/L
Sample Collected: Chemical:	27-OCT-11 BARIUM	Findings:	113. UG/L
Sample Collected: Chemical:	27-OCT-11 BORON	Findings:	175. UG/L
Sample Collected: Chemical:	27-OCT-11 URANIUM (PCI/L)	Findings:	1.21 PCI/L
Sample Collected: Chemical:	27-OCT-11 TOTAL DISSOLVED SOLIDS	Findings:	279. MG/L
Sample Collected: Chemical:	27-OCT-11 LANGELIER INDEX AT SOURCE TEM	Findings: IP.	9.e-002
Sample Collected: Chemical:	27-OCT-11 NITRATE (AS NO3)	Findings:	6.33 MG/L
Sample Collected: Chemical:	27-OCT-11 BROMIDE	Findings:	5.e-002 MG/L
Sample Collected: Chemical:	27-OCT-11 NITRATE + NITRITE (AS N)	Findings:	1430. UG/L
Sample Collected: Chemical:	23-FEB-12 NITRATE (AS NO3)	Findings:	9.17 MG/L
Sample Collected: Chemical:	06-APR-12 TRICHLOROETHYLENE	Findings:	0.588 UG/L
Sample Collected: Chemical:	04-MAY-12 TRICHLOROETHYLENE	Findings:	0.636 UG/L
Sample Collected: Chemical:	04-MAY-12 NITRATE (AS NO3)	Findings:	10.6 MG/L
Sample Collected: Chemical:	24-JUL-12 NITRATE (AS NO3)	Findings:	9.44 MG/L
Sample Collected: Chemical:	23-OCT-12 NITRATE (AS NO3)	Findings:	9.57 MG/L
Sample Collected: Chemical:	21-NOV-12 TRICHLOROETHYLENE	Findings:	1.25 UG/L
Sample Collected: Chemical:	10-JAN-13 NITRATE (AS NO3)	Findings:	10.1 MG/L
Sample Collected: Chemical:	30-MAY-13 TRICHLOROETHYLENE	Findings:	0.679 UG/L
Sample Collected: Chemical:	30-MAY-13 NITRATE (AS NO3)	Findings:	10. MG/L
Sample Collected: Chemical:	30-MAY-13 TOTAL TRIHALOMETHANES	Findings:	0.617 UG/L
Sample Collected: Chemical:	25-JUL-13 NITRATE (AS NO3)	Findings:	10.5 MG/L

Sample Collected: Chemical:	20-SEP-13 NITRATE (AS NO3)	Findings:	10.4 MG/L
Sample Collected: Chemical:	28-OCT-13 NITRATE (AS NO3)	Findings:	17.3 MG/L
Sample Collected: Chemical:	13-FEB-14 NITRATE (AS NO3)	Findings:	. 10.1 MG/L
Sample Collected: Chemical:	03-APR-14 NITRATE (AS NO3)	Findings:	. 10.2 MG/L
Sample Collected: Chemical:	11-JUL-14 NITRATE (AS NO3)	Findings:	. 10.1 MG/L
Sample Collected: Chemical:	09-SEP-14 COLOR	Findings:	. 4. UNITS
Sample Collected: Chemical:	09-SEP-14 SPECIFIC CONDUCTANCE	Findings:	. 532. US
Sample Collected: Chemical:	09-SEP-14 ALKALINITY (TOTAL) AS CACO3	Findings:	. 184. MG/L
Sample Collected: Chemical:	09-SEP-14 BICARBONATE ALKALINITY	Findings:	. 224. MG/L
Sample Collected: Chemical:	09-SEP-14 PHOSPHATE (AS PO4)	Findings:	. 0.156 UG/L
Sample Collected: Chemical:	09-SEP-14 TOTAL ORGANIC CARBON (TOC)	Findings:	. 0.825 MG/L
Sample Collected: Chemical:	09-SEP-14 HARDNESS (TOTAL) AS CACO3	Findings:	. 231. MG/L
Sample Collected: Chemical:	09-SEP-14 CALCIUM	Findings:	. 67.6 MG/L
Sample Collected: Chemical:	09-SEP-14 MAGNESIUM	Findings:	. 15. MG/L
Sample Collected: Chemical:	09-SEP-14 SODIUM	Findings:	. 25.5 MG/L
Sample Collected: Chemical:	09-SEP-14 POTASSIUM	Findings:	. 3.73 MG/L
Sample Collected: Chemical:	09-SEP-14 CHLORIDE	Findings:	. 18.1 MG/L
Sample Collected: Chemical:	09-SEP-14 FLUORIDE (F) (NATURAL-SOURCE)	Findings:	. 0.242 MG/L
Sample Collected: Chemical:	09-SEP-14 SILICA	Findings:	. 25.6 MG/L
Sample Collected: Chemical:	09-SEP-14 BARIUM	Findings:	. 116. UG/L
Sample Collected: Chemical:	09-SEP-14 BORON	Findings:	. 123. UG/L
Sample Collected: Chemical:	09-SEP-14 URANIUM (PCI/L)	Findings:	. 2.14 PCI/L

Sample Collected: 09-SEP-14 Findings: . 360. MG/L

Chemical: TOTAL DISSOLVED SOLIDS

Sample Collected: 09-SEP-14 Findings: - 4.e-002

LANGELIER INDEX AT SOURCE TEMP. Chemical:

Sample Collected: 09-SEP-14 Findings: . 10.6 MG/L

Chemical: NITRATE (AS NO3)

Sample Collected: 09-SEP-14 Findings: . 8.2e-002 MG/L

Chemical: **BROMIDE**

Sample Collected: 09-SEP-14 Findings: . 2400. UG/L

Chemical: NITRATE + NITRITE (AS N)

Sample Collected: 06-NOV-14 Findings: . 1.23 UG/L

Chemical: CHROMIUM, HEXAVALENT

Sample Collected: 20-NOV-14 Findings: . 1.24 UG/L

Chemical: CHROMIUM, HEXAVALENT

Sample Collected: 23-JAN-15 Findings: . 11.9 MG/L

Chemical: NITRATE (AS NO3)

Sample Collected: 07-APR-15 Findings: . 12.3 MG/L

Chemical: NITRATE (AS NO3)

B9 NNW **CA WELLS** 2162

1/2 - 1 Mile Higher

Water System Information:

Prime Station Code: 02N/15W-35B01 S User ID: MET

FRDS Number: 1910067121 County: Los Angeles

15 WELL/AMBNT/MUN/INTAKE District Number: Station Type:

Well/Groundwater Water Type: Well Status: Active Raw

Source Lat/Long: 341300.0 1182400.0 Precision: 1,000 Feet (10 Seconds)

Connections:

657422

Source Name: **RINALDI TOLUCA WELL 04**

System Number: 1910067

System Name: LOS ANGELES-CITY, DEPT. OF WATER & POWER

Organization That Operates System: P.O. BOX 51111, ROOM 1420

LOS ANGELES, CA 90051

Pop Served: 3700000

Area Served: LOS ANGELES

Sample Collected: 12-DEC-13 Findings: 1.12 UG/L Chemical: **TRICHLOROETHYLENE**

Sample Collected: 12-DEC-13 Findings: 7.02 UG/L Chemical: **PERCHLORATE**

Sample Collected: 13-FEB-14 Findings: . 0.646 UG/L

Chemical: **TRICHLOROETHYLENE**

Sample Collected: 13-FEB-14 Findings: . 17.9 MG/L

Chemical: NITRATE (AS NO3)

Sample Collected: 13-FEB-14 Findings: . 4.49 UG/L

Chemical: **PERCHLORATE**

Sample Collected: Chemical:	10-JUN-14 COLOR	Findings:	. 4. UNITS
Sample Collected: Chemical:	10-JUN-14 SPECIFIC CONDUCTANCE	Findings:	. 716. US
Sample Collected: Chemical:	10-JUN-14 ALKALINITY (TOTAL) AS CACO3	Findings:	. 214. MG/L
Sample Collected: Chemical:	10-JUN-14 BICARBONATE ALKALINITY	Findings:	. 261. MG/L
Sample Collected: Chemical:	10-JUN-14 PHOSPHATE (AS PO4)	Findings:	. 0.144 UG/L
Sample Collected: Chemical:	10-JUN-14 TOTAL ORGANIC CARBON (TOC)	Findings:	. 0.442 MG/L
Sample Collected: Chemical:	10-JUN-14 HARDNESS (TOTAL) AS CACO3	Findings:	. 306. MG/L
Sample Collected: Chemical:	10-JUN-14 CALCIUM	Findings:	. 89.4 MG/L
Sample Collected: Chemical:	10-JUN-14 MAGNESIUM	Findings:	. 20. MG/L
Sample Collected: Chemical:	10-JUN-14 SODIUM	Findings:	. 27.6 MG/L
Sample Collected: Chemical:	10-JUN-14 POTASSIUM	Findings:	. 4.17 MG/L
Sample Collected: Chemical:	10-JUN-14 CHLORIDE	Findings:	. 22.6 MG/L
Sample Collected: Chemical:	10-JUN-14 FLUORIDE (F) (NATURAL-SOURCE)	Findings:	. 0.31 MG/L
Sample Collected: Chemical:	10-JUN-14 SILICA	Findings:	. 26.5 MG/L
Sample Collected: Chemical:	10-JUN-14 BARIUM	Findings:	. 130. UG/L
Sample Collected: Chemical:	10-JUN-14 BORON	Findings:	. 134. UG/L
Sample Collected: Chemical:	10-JUN-14 URANIUM (PCI/L)	Findings:	. 4.02 PCI/L
Sample Collected: Chemical:	10-JUN-14 TOTAL DISSOLVED SOLIDS	Findings:	. 471. MG/L
Sample Collected: Chemical:	10-JUN-14 LANGELIER INDEX AT SOURCE TEM	Findings: //P.	. 0.11
Sample Collected: Chemical:	10-JUN-14 NITRATE (AS NO3)	Findings:	. 21.4 MG/L
Sample Collected: Chemical:	10-JUN-14 BROMIDE	Findings:	. 0.119 MG/L
Sample Collected: Chemical:	10-JUN-14 NITRATE + NITRITE (AS N)	Findings:	. 4830. UG/L

Sample Collected: Chemical:	18-JUL-14 TETRACHLOROETHYLENE	Findings:	. 1.74 UG/L
Sample Collected: Chemical:	18-JUL-14 TRICHLOROETHYLENE	Findings:	. 1.03 UG/L
Sample Collected: Chemical:	18-JUL-14 NITRATE (AS NO3)	Findings:	. 23.6 MG/L
Sample Collected: Chemical:	18-JUL-14 CIS-1,2-DICHLOROETHYLENE	Findings:	. 0.821 UG/L
Sample Collected: Chemical:	07-NOV-14 CHROMIUM, HEXAVALENT	Findings:	. 2.15 UG/L
Sample Collected: Chemical:	23-JAN-15 TETRACHLOROETHYLENE	Findings:	. 1.47 UG/L
Sample Collected: Chemical:	23-JAN-15 TRICHLOROETHYLENE	Findings:	. 0.899 UG/L
Sample Collected: Chemical:	23-JAN-15 NITRATE (AS NO3)	Findings:	. 22.5 MG/L
Sample Collected: Chemical:	10-MAR-15 DCPA (TOTAL DI & MONO ACID DEC	Findings: GRADATES)	. 1.87 UG/L
Sample Collected: Chemical:	02-APR-15 TETRACHLOROETHYLENE	Findings:	. 0.825 UG/L
Sample Collected: Chemical:	02-APR-15 TRICHLOROETHYLENE	Findings:	. 1.3 UG/L
Sample Collected: Chemical:	02-APR-15 NITRATE (AS NO3)	Findings:	. 17.4 MG/L
Sample Collected: Chemical:	01-MAY-15 DCPA (TOTAL DI & MONO ACID DEC	Findings: GRADATES)	. 1.78 UG/L
Sample Collected: Chemical:	19-MAY-15 URANIUM (PCI/L)	Findings:	. 4.09 PCI/L
Sample Collected: Chemical:	05-MAY-11 VANADIUM	Findings:	3.4 UG/L
Sample Collected: Chemical:	05-MAY-11 TRICHLOROETHYLENE	Findings:	0.795 UG/L
Sample Collected: Chemical:	05-MAY-11 NITRATE (AS NO3)	Findings:	14.3 MG/L
Sample Collected: Chemical:	05-MAY-11 PERCHLORATE	Findings:	5.84 UG/L
Sample Collected: Chemical:	14-JUN-11 COLOR	Findings:	3. UNITS
Sample Collected: Chemical:	14-JUN-11 SPECIFIC CONDUCTANCE	Findings:	750. US
Sample Collected: Chemical:	14-JUN-11 ALKALINITY (TOTAL) AS CACO3	Findings:	210. MG/L
Sample Collected: Chemical:	14-JUN-11 BICARBONATE ALKALINITY	Findings:	256. MG/L

Sample Collected: Chemical:	14-JUN-11 PHOSPHATE (AS PO4)	Findings:	0.153 UG/L
Sample Collected: Chemical:	14-JUN-11 TOTAL ORGANIC CARBON (TOC)	Findings:	0.388 MG/L
Sample Collected: Chemical:	14-JUN-11 HARDNESS (TOTAL) AS CACO3	Findings:	350. MG/L
Sample Collected: Chemical:	14-JUN-11 CALCIUM	Findings:	102. MG/L
Sample Collected: Chemical:	14-JUN-11 MAGNESIUM	Findings:	23.1 MG/L
Sample Collected: Chemical:	14-JUN-11 SODIUM	Findings:	29. MG/L
Sample Collected: Chemical:	14-JUN-11 POTASSIUM	Findings:	4.32 MG/L
Sample Collected: Chemical:	14-JUN-11 CHLORIDE	Findings:	22.3 MG/L
Sample Collected: Chemical:	14-JUN-11 FLUORIDE (F) (NATURAL-SOURCE)	Findings:	0.286 MG/L
Sample Collected: Chemical:	14-JUN-11 SILICA	Findings:	25.7 MG/L
Sample Collected: Chemical:	14-JUN-11 BARIUM	Findings:	126. UG/L
Sample Collected: Chemical:	14-JUN-11 BORON	Findings:	126. UG/L
Sample Collected: Chemical:	14-JUN-11 SELENIUM	Findings:	5.2 UG/L
Sample Collected: Chemical:	14-JUN-11 URANIUM (PCI/L)	Findings:	3.62 PCI/L
Sample Collected: Chemical:	14-JUN-11 TOTAL DISSOLVED SOLIDS	Findings:	484. MG/L
Sample Collected: Chemical:	14-JUN-11 LANGELIER INDEX AT SOURCE TEM	Findings: MP.	0.31
Sample Collected: Chemical:	14-JUN-11 NITRATE (AS NO3)	Findings:	17.4 MG/L
Sample Collected: Chemical:	14-JUN-11 TURBIDITY, LABORATORY	Findings:	0.1 NTU
Sample Collected: Chemical:	14-JUN-11 BROMIDE	Findings:	0.145 MG/L
Sample Collected: Chemical:	14-JUN-11 NITRATE + NITRITE (AS N)	Findings:	3930. UG/L
Sample Collected: Chemical:	28-OCT-11 TETRACHLOROETHYLENE	Findings:	0.523 UG/L
Sample Collected: Chemical:	28-OCT-11 NITRATE (AS NO3)	Findings:	14. MG/L

Sample Collected: Chemical:	23-FEB-12 NITRATE (AS NO3)	Findings:	15.3 MG/L
Sample Collected: Chemical:	08-MAR-12 VANADIUM	Findings:	3.2 UG/L
Sample Collected: Chemical:	06-APR-12 TRICHLOROETHYLENE	Findings:	0.768 UG/L
Sample Collected: Chemical:	06-APR-12 PERCHLORATE	Findings:	5.21 UG/L
Sample Collected: Chemical:	09-MAY-12 FLUORIDE (F) (NATURAL-SOURCE)	Findings:	0.236 MG/L
Sample Collected: Chemical:	09-MAY-12 TRICHLOROETHYLENE	Findings:	0.534 UG/L
Sample Collected: Chemical:	09-MAY-12 NITRATE (AS NO3)	Findings:	16.1 MG/L
Sample Collected: Chemical:	09-MAY-12 BROMIDE	Findings:	0.101 MG/L
Sample Collected: Chemical:	19-JUL-12 TRICHLOROETHYLENE	Findings:	0.939 UG/L
Sample Collected: Chemical:	19-JUL-12 NITRATE (AS NO3)	Findings:	21.2 MG/L
Sample Collected: Chemical:	19-JUL-12 PERCHLORATE	Findings:	4.57 UG/L
Sample Collected: Chemical:	16-AUG-12 TRICHLOROETHYLENE	Findings:	1.17 UG/L
Sample Collected: Chemical:	16-AUG-12 NITRATE (AS NO3)	Findings:	20.3 MG/L
Sample Collected: Chemical:	17-OCT-12 TRICHLOROETHYLENE	Findings:	1.12 UG/L
Sample Collected: Chemical:	17-OCT-12 PERCHLORATE	Findings:	8.25 UG/L
Sample Collected: Chemical:	21-NOV-12 TRICHLOROETHYLENE	Findings:	1.58 UG/L
Sample Collected: Chemical:	11-JAN-13 VANADIUM	Findings:	3.2 UG/L
Sample Collected: Chemical:	11-JAN-13 TRICHLOROETHYLENE	Findings:	0.8 UG/L
Sample Collected: Chemical:	11-JAN-13 NITRATE (AS NO3)	Findings:	14.5 MG/L
Sample Collected: Chemical:	11-JAN-13 PERCHLORATE	Findings:	7.94 UG/L
Sample Collected: Chemical:	27-FEB-13 PERCHLORATE	Findings:	4.4 UG/L
Sample Collected: Chemical:	26-MAR-13 PERCHLORATE	Findings:	7. UG/L

Sample Collected: 0.731 UG/L 30-MAY-13 Findings: Chemical: **TRICHLOROETHYLENE** Sample Collected: 30-MAY-13 Findings: 14.9 MG/L Chemical: NITRATE (AS NO3) Sample Collected: 30-MAY-13 Findings: 6.08 UG/L Chemical: **PERCHLORATE** Sample Collected: 27-JUN-13 Findings: 4.34 UG/L Chemical: **PERCHLORATE** Sample Collected: 25-JUL-13 Findings: 19.4 MG/L Chemical: NITRATE (AS NO3) Sample Collected: 28-OCT-13 1.27 UG/L Findings: Chemical: TRICHLOROETHYLENE Sample Collected: 28-OCT-13 Findings: 17.8 MG/L Chemical: NITRATE (AS NO3) Sample Collected: 28-OCT-13 Findings: 8.11 UG/L Chemical: **PERCHLORATE** Sample Collected: 25-NOV-13 Findings: 0.928 UG/L Chemical: **TRICHLOROETHYLENE** Sample Collected: 25-NOV-13 Findings: 7.16 UG/L Chemical: **PERCHLORATE**

B10
NNW
CA WELLS 2158
1/2 - 1 Mile

Water System Information:

Higher

 Prime Station Code:
 02N/15W-26P03 S
 User ID:
 MET

 FRDS Number:
 1910067124
 County:
 Los A

FRDS Number: 1910067124 County: Los Angeles
District Number: 15 Station Type: WELL/AMBNT/MUN/INTAKE

Water Type: Well/Groundwater Well Status: Active Raw

Source Lat/Long: 341300.0 1182400.0 Precision: 1,000 Feet (10 Seconds)

Source Name: RINALDI TOLUCA WELL 07

System Number: 1910067

System Name: LOS ANGELES-CITY, DEPT. OF WATER & POWER

Organization That Operates System:

P.O. BOX 51111, ROOM 1420 LOS ANGELES, CA 90051

Pop Served: 3700000 Connections: 657422

Area Served: LOS ANGELES

Sample Collected: 09-MAY-11 Findings: 9.3 MG/L

Chemical: NITRATE (AS NO3)

Sample Collected: 27-OCT-11 Findings: 5. UNITS

Chemical: COLOR

Sample Collected: 27-OCT-11 Findings: 475. US

Chemical: SPECIFIC CONDUCTANCE

Sample Collected: 27-OCT-11 Findings: 178. MG/L

Chemical: ALKALINITY (TOTAL) AS CACO3

Sample Collected: Chemical:	27-OCT-11 BICARBONATE ALKALINITY	Findings:	217. MG/L
Sample Collected: Chemical:	27-OCT-11 PHOSPHATE (AS PO4)	Findings:	0.129 UG/L
Sample Collected: Chemical:	27-OCT-11 TOTAL ORGANIC CARBON (TOC)	Findings:	0.549 MG/L
Sample Collected: Chemical:	27-OCT-11 HARDNESS (TOTAL) AS CACO3	Findings:	203. MG/L
Sample Collected: Chemical:	27-OCT-11 CALCIUM	Findings:	59.4 MG/L
Sample Collected: Chemical:	27-OCT-11 MAGNESIUM	Findings:	13.2 MG/L
Sample Collected: Chemical:	27-OCT-11 SODIUM	Findings:	23.5 MG/L
Sample Collected: Chemical:	27-OCT-11 POTASSIUM	Findings:	3.69 MG/L
Sample Collected: Chemical:	27-OCT-11 CHLORIDE	Findings:	20.1 MG/L
Sample Collected: Chemical:	27-OCT-11 FLUORIDE (F) (NATURAL-SOURCE)	Findings:	0.246 MG/L
Sample Collected: Chemical:	27-OCT-11 SILICA	Findings:	23.9 MG/L
Sample Collected: Chemical:	27-OCT-11 BARIUM	Findings:	114. UG/L
Sample Collected: Chemical:	27-OCT-11 BORON	Findings:	178. UG/L
Sample Collected: Chemical:	27-OCT-11 URANIUM (PCI/L)	Findings:	1.34 PCI/L
Sample Collected: Chemical:	27-OCT-11 TOTAL DISSOLVED SOLIDS	Findings:	298. MG/L
Sample Collected: Chemical:	27-OCT-11 LANGELIER INDEX AT SOURCE TEM	Findings: IP.	2.e-002
Sample Collected: Chemical:	27-OCT-11 NITRATE (AS NO3)	Findings:	10.8 MG/L
Sample Collected: Chemical:	27-OCT-11 TURBIDITY, LABORATORY	Findings:	0.15 NTU
Sample Collected: Chemical:	27-OCT-11 BROMIDE	Findings:	9.e-002 MG/L
Sample Collected: Chemical:	27-OCT-11 NITRATE + NITRITE (AS N)	Findings:	2430. UG/L
Sample Collected: Chemical:	23-FEB-12 NITRATE (AS NO3)	Findings:	14.9 MG/L
Sample Collected: Chemical:	24-JUL-12 NITRATE (AS NO3)	Findings:	17.5 MG/L

Sample Collected: Chemical:	23-OCT-12 TRICHLOROETHYLENE	Findings:	1.64 UG/L
Sample Collected: Chemical:	23-OCT-12 NITRATE (AS NO3)	Findings:	16.1 MG/L
Sample Collected: Chemical:	23-OCT-12 PERCHLORATE	Findings:	4.87 UG/L
Sample Collected: Chemical:	21-NOV-12 PERCHLORATE	Findings:	5.26 UG/L
Sample Collected: Chemical:	11-JAN-13 TRICHLOROETHYLENE	Findings:	1.48 UG/L
Sample Collected: Chemical:	11-JAN-13 NITRATE (AS NO3)	Findings:	15.9 MG/L
Sample Collected: Chemical:	11-JAN-13 PERCHLORATE	Findings:	5.4 UG/L
Sample Collected: Chemical:	26-MAR-13 PERCHLORATE	Findings:	4.26 UG/L
Sample Collected: Chemical:	30-MAY-13 TRICHLOROETHYLENE	Findings:	1.15 UG/L
Sample Collected: Chemical:	30-MAY-13 NITRATE (AS NO3)	Findings:	15.5 MG/L
Sample Collected: Chemical:	30-MAY-13 TOTAL TRIHALOMETHANES	Findings:	0.605 UG/L
Sample Collected: Chemical:	25-JUL-13 TRICHLOROETHYLENE	Findings:	0.518 UG/L
Sample Collected: Chemical:	25-JUL-13 NITRATE (AS NO3)	Findings:	16.7 MG/L
Sample Collected: Chemical:	25-JUL-13 TOTAL TRIHALOMETHANES	Findings:	0.504 UG/L
Sample Collected: Chemical:	28-OCT-13 TRICHLOROETHYLENE	Findings:	1.49 UG/L
Sample Collected: Chemical:	28-OCT-13 NITRATE (AS NO3)	Findings:	15.6 MG/L
Sample Collected: Chemical:	13-FEB-14 TRICHLOROETHYLENE	Findings:	. 0.867 UG/L
Sample Collected: Chemical:	13-FEB-14 NITRATE (AS NO3)	Findings:	. 16. MG/L
Sample Collected: Chemical:	28-MAY-14 TRICHLOROETHYLENE	Findings:	. 0.617 UG/L
Sample Collected: Chemical:	28-MAY-14 NITRATE (AS NO3)	Findings:	. 14. MG/L
Sample Collected: Chemical:	11-JUL-14 NITRATE (AS NO3)	Findings:	. 13.9 MG/L
Sample Collected: Chemical:	06-NOV-14 CHROMIUM, HEXAVALENT	Findings:	. 1.53 UG/L

Sample Collected: 20-NOV-14 Findings: . 1.54 UG/L

Chemical: CHROMIUM, HEXAVALENT

Sample Collected: 23-JAN-15 Findings: . 14.4 MG/L

Chemical: NITRATE (AS NO3)

Sample Collected: 14-APR-15 Findings: . 14.8 MG/L

Chemical: NITRATE (AS NO3)

B11 NNW **CA WELLS** 2159 1/2 - 1 Mile

Higher

Chemical:

Chemical:

Water System Information:

Prime Station Code: 02N/15W-26P04 S User ID: MET

FRDS Number: 1910067125 County: Los Angeles

District Number: WELL/AMBNT/MUN/INTAKE 15 Station Type:

Water Type: Well/Groundwater Well Status: Active Raw

Source Lat/Long: 341300.0 1182400.0 Precision: 1,000 Feet (10 Seconds)

Source Name: **RINALDI TOLUCA WELL 08**

System Number: 1910067

System Name: LOS ANGELES-CITY, DEPT. OF WATER & POWER

Organization That Operates System:

P.O. BOX 51111, ROOM 1420

LOS ANGELES, CA 90051

TRICHLOROETHYLENE

Pop Served: 3700000 Connections: 657422

Area Served: LOS ANGELES

Sample Collected: 06-APR-12 Findings: 0.51 UG/L

TOTAL TRIHALOMETHANES Chemical:

Sample Collected: 24-JUL-12 Findings: 0.766 UG/L

Chemical: TRICHLOROETHYLENE

Findings: Sample Collected: 23-OCT-12 0.618 UG/L

Sample Collected: 23-OCT-12 Findings: 8.82 MG/L

Chemical: NITRATE (AS NO3)

Sample Collected: 23-OCT-12 Findings: 54.81 UG/L

TOTAL TRIHALOMETHANES

Sample Collected: 11-JAN-13 Findings: 0.923 UG/L Chemical: **TRICHLOROETHYLENE**

Sample Collected: 11-JAN-13 Findings: 4.724 UG/L

Chemical: **TOTAL TRIHALOMETHANES**

Sample Collected: 30-MAY-13 Findings: 2.216 UG/L

Chemical: TOTAL TRIHALOMETHANES

Sample Collected: 25-JUL-13 Findings: 0.57 UG/L Chemical: TRICHLOROETHYLENE

Sample Collected: 25-JUL-13 Findings: 0.909 UG/L

TOTAL TRIHALOMETHANES Chemical:

Sample Collected: 20-AUG-13 Findings: 3. UNITS

Chemical: **COLOR**

Sample Collected: Chemical:	20-AUG-13 SPECIFIC CONDUCTANCE	Findings:	595. US
Sample Collected: Chemical:	20-AUG-13 ALKALINITY (TOTAL) AS CACO3	Findings:	192. MG/L
Sample Collected: Chemical:	20-AUG-13 BICARBONATE ALKALINITY	Findings:	234. MG/L
Sample Collected: Chemical:	20-AUG-13 PHOSPHATE (AS PO4)	Findings:	0.144 UG/L
Sample Collected: Chemical:	20-AUG-13 TOTAL ORGANIC CARBON (TOC)	Findings:	0.525 MG/L
Sample Collected: Chemical:	20-AUG-13 HARDNESS (TOTAL) AS CACO3	Findings:	221. MG/L
Sample Collected: Chemical:	20-AUG-13 CALCIUM	Findings:	65.9 MG/L
Sample Collected: Chemical:	20-AUG-13 MAGNESIUM	Findings:	13.7 MG/L
Sample Collected: Chemical:	20-AUG-13 SODIUM	Findings:	24.5 MG/L
Sample Collected: Chemical:	20-AUG-13 POTASSIUM	Findings:	3.61 MG/L
Sample Collected: Chemical:	20-AUG-13 CHLORIDE	Findings:	24. MG/L
Sample Collected: Chemical:	20-AUG-13 FLUORIDE (F) (NATURAL-SOURCE)	Findings:	0.257 MG/L
Sample Collected: Chemical:	20-AUG-13 SILICA	Findings:	27.3 MG/L
Sample Collected: Chemical:	20-AUG-13 BARIUM	Findings:	134. UG/L
Sample Collected: Chemical:	20-AUG-13 BORON	Findings:	196. UG/L
Sample Collected: Chemical:	20-AUG-13 URANIUM (PCI/L)	Findings:	2.01 PCI/L
Sample Collected: Chemical:	20-AUG-13 TOTAL DISSOLVED SOLIDS	Findings:	355. MG/L
Sample Collected: Chemical:	20-AUG-13 LANGELIER INDEX AT SOURCE TEM	Findings: MP.	7.e-002
Sample Collected: Chemical:	20-AUG-13 NITRATE (AS NO3)	Findings:	15.4 MG/L
Sample Collected: Chemical:	20-AUG-13 TURBIDITY, LABORATORY	Findings:	0.2 NTU
Sample Collected: Chemical:	20-AUG-13 BROMIDE	Findings:	8.3e-002 MG/L
Sample Collected: Chemical:	20-AUG-13 NITRATE + NITRITE (AS N)	Findings:	3470. UG/L

Sample Collected: 1.21 UG/L 28-OCT-13 Findings: Chemical: **TRICHLOROETHYLENE** Sample Collected: 28-OCT-13 Findings: 15.4 MG/L Chemical: NITRATE (AS NO3) Sample Collected: 13-FEB-14 Findings: . 0.607 UG/L Chemical: **TRICHLOROETHYLENE** Sample Collected: 03-APR-14 Findings: . 0.622 UG/L Chemical: TRICHLOROETHYLENE Sample Collected: 11-JUL-14 Findings: . 0.523 UG/L Chemical: TRICHLOROETHYLENE Sample Collected: 06-NOV-14 Findings: . 1.94 UG/L Chemical: CHROMIUM, HEXAVALENT Sample Collected: 23-JAN-15 Findings: . 0.989 UG/L Chemical: TRICHLOROETHYLENE Sample Collected: 14-APR-15 Findings: . 0.899 UG/L Chemical: **TRICHLOROETHYLENE** Sample Collected: Findings: 0.596 UG/L 09-MAY-11 Chemical: **TOTAL TRIHALOMETHANES** Sample Collected: 27-OCT-11 Findings: 11.4 MG/L Chemical: NITRATE (AS NO3)

B12 NNW CA WELLS 2165 1/2 - 1 Mile

Water System Information:

Higher

Prime Station Code: 02N/15W-35G01 S User ID: MET FRDS Number: 1910067119 County: Los Angeles

District Number: 15 Station Type: WELL/AMBNT/MUN/INTAKE

Water Type: Well/Groundwater Well Status: Active Raw

Source Lat/Long: 341300.0 1182400.0 Precision: 1,000 Feet (10 Seconds)

Source Name: RINALDI TOLUCA WELL 02

System Number: 1910067

System Name: LOS ANGELES-CITY, DEPT. OF WATER & POWER

Organization That Operates System:

P.O. BOX 51111, ROOM 1420 LOS ANGELES, CA 90051

Pop Served: 3700000 Connections: 657422

Area Served: LOS ANGELES

Sample Collected: 28-OCT-11 Findings: 1.75 UG/L

Chemical: TRICHLOROETHYLENE

Sample Collected: 28-OCT-11 Findings: 22. MG/L

Chemical: NITRATE (AS NO3)

Sample Collected: 22-FEB-12 Findings: 3.1 UG/L

Chemical: VANADIUM

Sample Collected: 22-FEB-12 Findings: 1.25 UG/L

Chemical: TRICHLOROETHYLENE

Sample Collected: Chemical:	08-MAR-12 VANADIUM	Findings:	3.5 UG/L
Sample Collected: Chemical:	08-MAR-12 TRICHLOROETHYLENE	Findings:	1.02 UG/L
Sample Collected: Chemical:	04-APR-12 TRICHLOROETHYLENE	Findings:	0.761 UG/L
Sample Collected: Chemical:	08-MAY-12 TRICHLOROETHYLENE	Findings:	0.703 UG/L
Sample Collected: Chemical:	06-JUN-12 TRICHLOROETHYLENE	Findings:	0.889 UG/L
Sample Collected: Chemical:	19-JUL-12 TRICHLOROETHYLENE	Findings:	1. UG/L
Sample Collected: Chemical:	16-AUG-12 TRICHLOROETHYLENE	Findings:	1.17 UG/L
Sample Collected: Chemical:	17-OCT-12 TRICHLOROETHYLENE	Findings:	0.893 UG/L
Sample Collected: Chemical:	17-OCT-12 PERCHLORATE	Findings:	5.97 UG/L
Sample Collected: Chemical:	29-NOV-12 TRICHLOROETHYLENE	Findings:	1.17 UG/L
Sample Collected: Chemical:	26-FEB-13 VANADIUM	Findings:	3.3 UG/L
Sample Collected: Chemical:	26-FEB-13 TRICHLOROETHYLENE	Findings:	0.654 UG/L
Sample Collected: Chemical:	26-MAR-13 COLOR	Findings:	3. UNITS
Sample Collected: Chemical:	26-MAR-13 SPECIFIC CONDUCTANCE	Findings:	630. US
Sample Collected: Chemical:	26-MAR-13 ALKALINITY (TOTAL) AS CACO3	Findings:	225. MG/L
Sample Collected: Chemical:	26-MAR-13 BICARBONATE ALKALINITY	Findings:	274. MG/L
Sample Collected: Chemical:	26-MAR-13 PHOSPHATE (AS PO4)	Findings:	0.113 UG/L
Sample Collected: Chemical:	26-MAR-13 TOTAL ORGANIC CARBON (TOC)	Findings:	0.316 MG/L
Sample Collected: Chemical:	26-MAR-13 HARDNESS (TOTAL) AS CACO3	Findings:	271. MG/L
Sample Collected: Chemical:	26-MAR-13 CALCIUM	Findings:	80.9 MG/L
Sample Collected: Chemical:	26-MAR-13 MAGNESIUM	Findings:	16.7 MG/L
Sample Collected: Chemical:	26-MAR-13 SODIUM	Findings:	26.8 MG/L

Sample Collected: Chemical:	26-MAR-13 POTASSIUM	Findings:	4.53 MG/L
Sample Collected: Chemical:	26-MAR-13 CHLORIDE	Findings:	19.9 MG/L
Sample Collected: Chemical:	26-MAR-13 FLUORIDE (F) (NATURAL-SOURCE)	Findings:	0.251 MG/L
Sample Collected: Chemical:	26-MAR-13 SILICA	Findings:	28. MG/L
Sample Collected: Chemical:	26-MAR-13 BARIUM	Findings:	111. UG/L
Sample Collected: Chemical:	26-MAR-13 BORON	Findings:	126. UG/L
Sample Collected: Chemical:	26-MAR-13 VANADIUM	Findings:	3.1 UG/L
Sample Collected: Chemical:	26-MAR-13 URANIUM (PCI/L)	Findings:	2.41 PCI/L
Sample Collected: Chemical:	26-MAR-13 TRICHLOROETHYLENE	Findings:	0.95 UG/L
Sample Collected: Chemical:	26-MAR-13 TOTAL DISSOLVED SOLIDS	Findings:	383. MG/L
Sample Collected: Chemical:	26-MAR-13 LANGELIER INDEX AT SOURCE TEM	Findings: MP.	0.14
Sample Collected: Chemical:	26-MAR-13 NITRATE (AS NO3)	Findings:	21.2 MG/L
Sample Collected: Chemical:	26-MAR-13 TURBIDITY, LABORATORY	Findings:	0.1 NTU
Sample Collected: Chemical:	26-MAR-13 BROMIDE	Findings:	9.8e-002 MG/L
Sample Collected: Chemical:	26-MAR-13 NITRATE + NITRITE (AS N)	Findings:	4780. UG/L
Sample Collected: Chemical:	30-MAY-13 TRICHLOROETHYLENE	Findings:	0.646 UG/L
Sample Collected: Chemical:	30-MAY-13 PERCHLORATE	Findings:	4.45 UG/L
Sample Collected: Chemical:	25-JUN-13 TRICHLOROETHYLENE	Findings:	0.813 UG/L
Sample Collected: Chemical:	23-JUL-13 TRICHLOROETHYLENE	Findings:	0.941 UG/L
Sample Collected: Chemical:	23-JUL-13 NITRATE (AS NO3)	Findings:	21.8 MG/L
Sample Collected: Chemical:	26-AUG-13 TRICHLOROETHYLENE	Findings:	1.15 UG/L
Sample Collected: Chemical:	19-SEP-13 TRICHLOROETHYLENE	Findings:	0.992 UG/L

Sample Collected: Chemical:	24-OCT-13 TRICHLOROETHYLENE	Findings:	1.38 UG/L
Sample Collected: Chemical:	24-OCT-13 NITRATE (AS NO3)	Findings:	31.4 MG/L
Sample Collected: Chemical:	25-NOV-13 TRICHLOROETHYLENE	Findings:	1.23 UG/L
Sample Collected: Chemical:	12-FEB-14 TRICHLOROETHYLENE	Findings:	. 1.04 UG/L
Sample Collected: Chemical:	12-FEB-14 PERCHLORATE	Findings:	. 4.73 UG/L
Sample Collected: Chemical:	18-MAR-14 TRICHLOROETHYLENE	Findings:	. 1. UG/L
Sample Collected: Chemical:	22-MAY-14 TRICHLOROETHYLENE	Findings:	. 3.31 UG/L
Sample Collected: Chemical:	22-MAY-14 NITRATE (AS NO3)	Findings:	. 30.5 MG/L
Sample Collected: Chemical:	24-JUN-14 TRICHLOROETHYLENE	Findings:	. 5.23 UG/L
Sample Collected: Chemical:	17-JUL-14 TRICHLOROETHYLENE	Findings:	. 4.57 UG/L
Sample Collected: Chemical:	21-AUG-14 TETRACHLOROETHYLENE	Findings:	. 0.845 UG/L
Sample Collected: Chemical:	21-AUG-14 TRICHLOROETHYLENE	Findings:	. 5.99 UG/L
Sample Collected: Chemical:	05-SEP-14 TETRACHLOROETHYLENE	Findings:	. 0.949 UG/L
Sample Collected: Chemical:	05-SEP-14 TRICHLOROETHYLENE	Findings:	. 5.99 UG/L
Sample Collected: Chemical:	07-NOV-14 CHROMIUM, HEXAVALENT	Findings:	. 1.29 UG/L
Sample Collected: Chemical:	07-NOV-14 TETRACHLOROETHYLENE	Findings:	. 1.51 UG/L
Sample Collected: Chemical:	07-NOV-14 TRICHLOROETHYLENE	Findings:	. 6.59 UG/L
Sample Collected: Chemical:	11-DEC-14 TRICHLOROETHYLENE	Findings:	. 2.71 UG/L
Sample Collected: Chemical:	13-JAN-15 TRICHLOROETHYLENE	Findings:	. 4.56 UG/L
Sample Collected: Chemical:	10-FEB-15 TRICHLOROETHYLENE	Findings:	. 1.81 UG/L
Sample Collected: Chemical:	10-APR-15 VANADIUM	Findings:	. 3.6 UG/L
Sample Collected: Chemical:	17-APR-15 TETRACHLOROETHYLENE	Findings:	. 0.875 UG/L

Sample Collected: 17-APR-15 Findings: . 10.3 UG/L

Chemical: TRICHLOROETHYLENE

Sample Collected: 15-MAY-15 Findings: . 0.825 UG/L

Chemical: TETRACHLOROETHYLENE

Sample Collected: 15-MAY-15 Findings: . 8.73 UG/L

Chemical: TRICHLOROETHYLENE

B13
NNW
CA WELLS 2166
1/2 - 1 Mile

Higher

Water System Information:

Prime Station Code: 02N/15W-35G02 S User ID: MET

FRDS Number: 1910067120 County: Los Angeles

District Number: 15 Station Type: WELL/AMBNT/MUN/INTAKE

Water Type: Well/Groundwater Well Status: Active Raw

Source Lat/Long: 341300.0 1182400.0 Precision: 1,000 Feet (10 Seconds)

Source Name: RINALDI TOLUCA WELL 03

System Number: 1910067

System Name: LOS ANGELES-CITY, DEPT. OF WATER & POWER

Organization That Operates System:

P.O. BOX 51111, ROOM 1420

LOS ANGELES, CA 90051

Pop Served: 3700000 Connections: 657422

Area Served: LOS ANGELES

Sample Collected: 19-JUL-12 Findings: 1.15 UG/L

Chemical: TRICHLOROETHYLENE

Sample Collected: 19-JUL-12 Findings: 19.5 MG/L

Chemical: NITRATE (AS NO3)

Sample Collected: 19-JUL-12 Findings: 5.25 UG/L

Chemical: PERCHLORATE

Sample Collected: 16-AUG-12 Findings: 1.29 UG/L

Chemical: TRICHLOROETHYLENE

Sample Collected: 16-AUG-12 Findings: 19.2 MG/L Chemical: NITRATE (AS NO3)

Sample Collected: 16-AUG-12 Findings: 6.63 UG/L

Chemical: PERCHLORATE

Sample Collected: 17-OCT-12 Findings: 1.19 UG/L

Chemical: TRICHLOROETHYLENE

Sample Collected: 17-OCT-12 Findings: 9.2 UG/L Chemical: PERCHLORATE

Sample Collected: 21-NOV-12 Findings: 1.64 UG/L

Chemical: TRICHLOROETHYLENE

Sample Collected: 21-NOV-12 Findings: 9.42 UG/L

Sample Collected: 11-JAN-13 Findings: 3.4 UG/L

Chemical: VANADIUM

Chemical:

PERCHLORATE

Sample Collected: Chemical:	11-JAN-13 TRICHLOROETHYLENE	Findings:	1.01 UG/L
Sample Collected: Chemical:	11-JAN-13 NITRATE (AS NO3)	Findings:	14. MG/L
Sample Collected: Chemical:	11-JAN-13 PERCHLORATE	Findings:	9.21 UG/L
Sample Collected: Chemical:	27-FEB-13 TRICHLOROETHYLENE	Findings:	0.644 UG/L
Sample Collected: Chemical:	27-FEB-13 PERCHLORATE	Findings:	6.6 UG/L
Sample Collected: Chemical:	26-MAR-13 TRICHLOROETHYLENE	Findings:	0.992 UG/L
Sample Collected: Chemical:	26-MAR-13 PERCHLORATE	Findings:	7.42 UG/L
Sample Collected: Chemical:	30-MAY-13 TRICHLOROETHYLENE	Findings:	0.862 UG/L
Sample Collected: Chemical:	30-MAY-13 NITRATE (AS NO3)	Findings:	14.8 MG/L
Sample Collected: Chemical:	30-MAY-13 PERCHLORATE	Findings:	7.02 UG/L
Sample Collected: Chemical:	27-JUN-13 TRICHLOROETHYLENE	Findings:	0.781 UG/L
Sample Collected: Chemical:	27-JUN-13 PERCHLORATE	Findings:	5.6 UG/L
Sample Collected: Chemical:	25-JUL-13 TRICHLOROETHYLENE	Findings:	0.802 UG/L
Sample Collected: Chemical:	25-JUL-13 NITRATE (AS NO3)	Findings:	19.1 MG/L
Sample Collected: Chemical:	26-AUG-13 TRICHLOROETHYLENE	Findings:	0.797 UG/L
Sample Collected: Chemical:	20-SEP-13 TRICHLOROETHYLENE	Findings:	0.665 UG/L
Sample Collected: Chemical:	28-OCT-13 TRICHLOROETHYLENE	Findings:	1.13 UG/L
Sample Collected: Chemical:	28-OCT-13 NITRATE (AS NO3)	Findings:	20.4 MG/L
Sample Collected: Chemical:	28-OCT-13 PERCHLORATE	Findings:	6.53 UG/L
Sample Collected: Chemical:	25-NOV-13 TRICHLOROETHYLENE	Findings:	1.15 UG/L
Sample Collected: Chemical:	25-NOV-13 PERCHLORATE	Findings:	7.34 UG/L
Sample Collected: Chemical:	12-DEC-13 TRICHLOROETHYLENE	Findings:	1.23 UG/L

Sample Collected: Chemical:	12-DEC-13 PERCHLORATE	Findings:	7.76 UG/L
Sample Collected: Chemical:	13-FEB-14 VANADIUM	Findings:	. 3.4 UG/L
Sample Collected: Chemical:	13-FEB-14 TRICHLOROETHYLENE	Findings:	. 1.14 UG/L
Sample Collected: Chemical:	13-FEB-14 NITRATE (AS NO3)	Findings:	. 15.6 MG/L
Sample Collected: Chemical:	13-FEB-14 PERCHLORATE	Findings:	. 7.15 UG/L
Sample Collected: Chemical:	20-MAR-14 TRICHLOROETHYLENE	Findings:	. 1.09 UG/L
Sample Collected: Chemical:	20-MAR-14 PERCHLORATE	Findings:	. 4.85 UG/L
Sample Collected: Chemical:	28-MAY-14 TRICHLOROETHYLENE	Findings:	. 1.58 UG/L
Sample Collected: Chemical:	28-MAY-14 NITRATE (AS NO3)	Findings:	. 25.5 MG/L
Sample Collected: Chemical:	26-JUN-14 TRICHLOROETHYLENE	Findings:	. 2.37 UG/L
Sample Collected: Chemical:	18-JUL-14 TETRACHLOROETHYLENE	Findings:	. 0.691 UG/L
Sample Collected: Chemical:	18-JUL-14 TRICHLOROETHYLENE	Findings:	. 1.95 UG/L
Sample Collected: Chemical:	18-JUL-14 NITRATE (AS NO3)	Findings:	. 19.8 MG/L
Sample Collected: Chemical:	22-AUG-14 TETRACHLOROETHYLENE	Findings:	. 2.46 UG/L
Sample Collected: Chemical:	22-AUG-14 TRICHLOROETHYLENE	Findings:	. 1.86 UG/L
Sample Collected: Chemical:	22-AUG-14 CIS-1,2-DICHLOROETHYLENE	Findings:	. 0.895 UG/L
Sample Collected: Chemical:	11-SEP-14 TETRACHLOROETHYLENE	Findings:	. 2.5 UG/L
Sample Collected: Chemical:	11-SEP-14 TRICHLOROETHYLENE	Findings:	. 1.77 UG/L
Sample Collected: Chemical:	11-SEP-14 CIS-1,2-DICHLOROETHYLENE	Findings:	. 1.08 UG/L
Sample Collected: Chemical:	20-NOV-14 CHROMIUM, HEXAVALENT	Findings:	. 2. UG/L
Sample Collected: Chemical:	20-NOV-14 TETRACHLOROETHYLENE	Findings:	. 2.36 UG/L
Sample Collected: Chemical:	20-NOV-14 TRICHLOROETHYLENE	Findings:	. 1.45 UG/L

Sample Collected: Chemical:	20-NOV-14 CIS-1,2-DICHLOROETHYLENE	Findings:	. 1.09 UG/L
Sample Collected: Chemical:	23-JAN-15 TRICHLOROETHYLENE	Findings:	. 1.29 UG/L
Sample Collected: Chemical:	23-JAN-15 NITRATE (AS NO3)	Findings:	. 15.5 MG/L
Sample Collected: Chemical:	11-FEB-15 COLOR	Findings:	. 3. UNITS
Sample Collected: Chemical:	11-FEB-15 SPECIFIC CONDUCTANCE	Findings:	. 680. US
Sample Collected: Chemical:	11-FEB-15 ALKALINITY (TOTAL) AS CACO3	Findings:	. 199. MG/L
Sample Collected: Chemical:	11-FEB-15 BICARBONATE ALKALINITY	Findings:	. 243. MG/L
Sample Collected: Chemical:	11-FEB-15 PHOSPHATE (AS PO4)	Findings:	. 0.135 UG/L
Sample Collected: Chemical:	11-FEB-15 TOTAL ORGANIC CARBON (TOC)	Findings:	. 0.375 MG/L
Sample Collected: Chemical:	11-FEB-15 HARDNESS (TOTAL) AS CACO3	Findings:	. 303. MG/L
Sample Collected: Chemical:	11-FEB-15 CALCIUM	Findings:	. 89.9 MG/L
Sample Collected: Chemical:	11-FEB-15 MAGNESIUM	Findings:	. 19. MG/L
Sample Collected: Chemical:	11-FEB-15 SODIUM	Findings:	. 26.2 MG/L
Sample Collected: Chemical:	11-FEB-15 POTASSIUM	Findings:	. 4.66 MG/L
Sample Collected: Chemical:	11-FEB-15 CHLORIDE	Findings:	. 20. MG/L
Sample Collected: Chemical:	11-FEB-15 FLUORIDE (F) (NATURAL-SOURCE)	Findings:	. 0.284 MG/L
Sample Collected: Chemical:	11-FEB-15 SILICA	Findings:	. 26.9 MG/L
Sample Collected: Chemical:	11-FEB-15 CHROMIUM, HEXAVALENT	Findings:	. 2.42 UG/L
Sample Collected: Chemical:	11-FEB-15 VANADIUM	Findings:	. 3.2 UG/L
Sample Collected: Chemical:	11-FEB-15 URANIUM (PCI/L)	Findings:	. 3.08 PCI/L
Sample Collected: Chemical:	11-FEB-15 TRICHLOROETHYLENE	Findings:	. 0.909 UG/L
Sample Collected: Chemical:	11-FEB-15 TOTAL DISSOLVED SOLIDS	Findings:	. 437. MG/L

Sample Collected: Chemical:	11-FEB-15 LANGELIER INDEX AT SOURCE TEI	Findings: MP.	. 0.38
Sample Collected: Chemical:	11-FEB-15 NITRATE (AS NO3)	Findings:	. 13. MG/L
Sample Collected: Chemical:	11-FEB-15 TURBIDITY, LABORATORY	Findings:	. 0.1 NTU
Sample Collected: Chemical:	11-FEB-15 BROMIDE	Findings:	. 0.104 MG/L
Sample Collected: Chemical:	11-FEB-15 NITRATE + NITRITE (AS N)	Findings:	. 2940. UG/L
Sample Collected: Chemical:	14-APR-15 VANADIUM	Findings:	. 3.3 UG/L
Sample Collected: Chemical:	14-APR-15 TETRACHLOROETHYLENE	Findings:	. 0.63 UG/L
Sample Collected: Chemical:	14-APR-15 TRICHLOROETHYLENE	Findings:	. 5.46 UG/L
Sample Collected: Chemical:	14-APR-15 NITRATE (AS NO3)	Findings:	. 16.9 MG/L
Sample Collected: Chemical:	19-MAY-15 TETRACHLOROETHYLENE	Findings:	. 0.555 UG/L
Sample Collected: Chemical:	19-MAY-15 TRICHLOROETHYLENE	Findings:	. 5.19 UG/L
Sample Collected: Chemical:	06-MAY-11 TRICHLOROETHYLENE	Findings:	0.962 UG/L
Sample Collected: Chemical:	06-MAY-11 NITRATE (AS NO3)	Findings:	13.4 MG/L
Sample Collected: Chemical:	06-MAY-11 PERCHLORATE	Findings:	4.09 UG/L
Sample Collected: Chemical:	28-OCT-11 TRICHLOROETHYLENE	Findings:	0.638 UG/L
Sample Collected: Chemical:	28-OCT-11 NITRATE (AS NO3)	Findings:	18.9 MG/L
Sample Collected: Chemical:	14-FEB-12 COLOR	Findings:	4. UNITS
Sample Collected: Chemical:	14-FEB-12 SPECIFIC CONDUCTANCE	Findings:	687. US
Sample Collected: Chemical:	14-FEB-12 ALKALINITY (TOTAL) AS CACO3	Findings:	277. MG/L
Sample Collected: Chemical:	14-FEB-12 BICARBONATE ALKALINITY	Findings:	338. MG/L
Sample Collected: Chemical:	14-FEB-12 PHOSPHATE (AS PO4)	Findings:	0.11 UG/L
Sample Collected: Chemical:	14-FEB-12 HARDNESS (TOTAL) AS CACO3	Findings:	293. MG/L

Chemical: CALCIUM Sample Collected: 14-FEB-12 Findings: 18.5 MC Chemical: MAGNESIUM 25.9 MC Sample Collected: 14-FEB-12 Findings: 25.9 MC Chemical: SODIUM Findings: 25.9 MC Sample Collected: 14-FEB-12 Findings: 20.5 MC Chemical: 14-FEB-12 Findings: 0.219 M Sample Collected: 14-FEB-12 Findings: 0.219 M Chemical: FLUORIDE (F) (NATURAL-SOURCE) Findings: 0.219 M Sample Collected: 14-FEB-12 Findings: 23.5 MC Chemical: SILICA Findings: 122. UG Sample Collected: 14-FEB-12 Findings: 122. UG Chemical: BARIUM Findings: 137. UG Sample Collected: 14-FEB-12 Findings: 12. UG Chemical: 14-FEB-12 Findings: 2.48 PC Chemical: URANIUM (PCI/L) Findings: 2.48 PC Chemical: TOTAL			
Chemical: MAGNESIUM Sample Collected: 14-FEB-12 Findings: 25.9 MG Sample Collected: 14-FEB-12 Findings: 4.53 MG Chemical: POTASSIUM Findings: 20.5 MG Sample Collected: 14-FEB-12 Findings: 20.5 MG Chemical: FLUORIDE (F) (NATURAL-SOURCE) Findings: 0.219 M Sample Collected: 14-FEB-12 Findings: 23.5 MG Chemical: SILICA Findings: 122. UG Sample Collected: 14-FEB-12 Findings: 122. UG Chemical: BARIUM Findings: 137. UG Sample Collected: 14-FEB-12 Findings: 3.2 UG/ Chemical: BORON 3.2 UG/ Sample Collected: 14-FEB-12 Findings: 3.2 UG/ Chemical: URANIUM (PCI/L) Findings: 2.48 PC Sample Collected: 14-FEB-12 Findings: 4.18 MG Chemical: 14-FEB-12 Findings: 0.22 Chemical: <t< td=""><td>•</td><td>Findings:</td><td>86.8 MG/L</td></t<>	•	Findings:	86.8 MG/L
Chemical: SODIUM Sample Collected: 14-FEB-12 Findings: 4.53 MG Chemical: 14-FEB-12 Findings: 20.5 MG Chemical: 14-FEB-12 Findings: 0.219 M Sample Collected: 14-FEB-12 Findings: 0.219 M Chemical: FLUORIDE (F) (NATURAL-SOURCE) Findings: 23.5 MG Sample Collected: 14-FEB-12 Findings: 122. UG Chemical: 14-FEB-12 Findings: 122. UG Chemical: BARIUM 14-FEB-12 Findings: 137. UG Sample Collected: 14-FEB-12 Findings: 137. UG Chemical: BORON 3.2 UG/ Sample Collected: 14-FEB-12 Findings: 2.48 PC Chemical: URANIUM (PCI/L) Sample Collected: 14-FEB-12 Findings: 418. MG Chemical: 14-FEB-12 Findings: 0.22 418. MG Sample Collected: 14-FEB-12 Findings: 0.22 Chemical: NITRATE (AS NO3)	•	Findings:	18.5 MG/L
Chemical: POTASSIUM Sample Collected: 14-FEB-12 Findings: 20.5 MG Chemical: 14-FEB-12 Findings: 0.219 M Sample Collected: 14-FEB-12 Findings: 23.5 MG Sample Collected: 14-FEB-12 Findings: 23.5 MG Chemical: SILICA Sindings: 122. UG Sample Collected: 14-FEB-12 Findings: 137. UG Chemical: BARIUM 137. UG 137. UG Sample Collected: 14-FEB-12 Findings: 3.2 UG/ Chemical: BORON 3.2 UG/ Sample Collected: 14-FEB-12 Findings: 2.48 PG Chemical: URANIUM (PCI/L) Findings: 2.48 PG Chemical: 14-FEB-12 Findings: 418. MG Chemical: 14-FEB-12 Findings: 0.22 Sample Collected: 14-FEB-12 Findings: 0.22 Chemical: NITRATE (AS NO3) Sample Collected: 14-FEB-12 Findings: 0.15 NT		Findings:	25.9 MG/L
Chemical: CHLORIDE Sample Collected: 14-FEB-12 Fludrings: Findings: 0.219 M Sample Collected: 14-FEB-12 Findings: 23.5 MC Chemical: SILICA Findings: 122. UC Sample Collected: 14-FEB-12 Findings: 122. UC Chemical: BARIUM 137. UC Sample Collected: 14-FEB-12 Findings: 137. UC Chemical: BORON 137. UC Sample Collected: 14-FEB-12 Findings: 3.2 UG/ Chemical: URANIUM (PCI/L) Findings: 2.48 PC Chemical: URANIUM (PCI/L) Findings: 418. MC Sample Collected: 14-FEB-12 Findings: 0.22 Chemical: 14-FEB-12 Findings: 0.22 Sample Collected: 14-FEB-12 Findings: 0.22 Chemical: 14-FEB-12 Findings: 0.15 NT Sample Collected: 14-FEB-12 Findings: 0.15 NT Chemical: 14-FEB-12 Findings: 0.105 M Sample Collected: 14-FEB-12 Findings: 0.105 M		Findings:	4.53 MG/L
Chemical: FLUORIDE (F) (NATURAL-SOURCE) Sample Collected: 14-FEB-12 SILICA Sample Collected: 14-FEB-12 Findings: Chemical: BARIUM Sample Collected: 14-FEB-12 Findings: Chemical: BORON Sample Collected: 14-FEB-12 Findings: Chemical: VANADIUM Sample Collected: 14-FEB-12 Findings: Chemical: URANIUM (PCI/L) Sample Collected: 14-FEB-12 Findings: Chemical: TOTAL DISSOLVED SOLIDS Sample Collected: 14-FEB-12 Findings: Chemical: LANGELIER INDEX AT SOURCE TEMP. Sample Collected: 14-FEB-12 Findings: Chemical: NITRATE (AS NO3) Sample Collected: 14-FEB-12 Findings: Chemical: TURBIDITY, LABORATORY Sample Collected: 14-FEB-12 Findings: Chemical: NITRATE + NITRITE (AS N) Sample Collected: 14-FEB-12 Findings: Chemical: NITRATE + NITRITE (AS N) Sample Collected: 08-MAR-12 Findings: Chemical: TR		Findings:	20.5 MG/L
Chemical: SILICA Sample Collected: 14-FEB-12 Findings: 122. UG Chemical: BARIUM 137. UG Sample Collected: 14-FEB-12 Findings: 137. UG Chemical: BORON 3.2 UG/ Sample Collected: 14-FEB-12 Findings: 2.48 PG Chemical: URANIUM (PCI/L) Findings: 2.48 PG Sample Collected: 14-FEB-12 Findings: 418. MG Chemical: TOTAL DISSOLVED SOLIDS 418. MG Sample Collected: 14-FEB-12 Findings: 0.22 Chemical: LANGELIER INDEX AT SOURCE TEMP. 418. MG Sample Collected: 14-FEB-12 Findings: 0.22 Chemical: NITRATE (AS NO3) 14.9 MG Sample Collected: 14-FEB-12 Findings: 0.15 NT Chemical: 14-FEB-12 Findings: 0.15 NT Sample Collected: 14-FEB-12 Findings: 0.15 NT Chemical: 14-FEB-12 Findings: 0.15 NT	•	Findings:	0.219 MG/L
Chemical: BARIUM Sample Collected: 14-FEB-12 BORON Findings: 137. UG Sample Collected: 14-FEB-12 Findings: 3.2 UG/Chemical: Sample Collected: 14-FEB-12 Findings: 2.48 PG Chemical: URANIUM (PCI/L) Findings: 2.48 PG Sample Collected: 14-FEB-12 Findings: 418. MG Chemical: TOTAL DISSOLVED SOLIDS Findings: 0.22 Sample Collected: 14-FEB-12 Findings: 0.22 Chemical: LANGELIER INDEX AT SOURCE TEMP. 14.9 MG Sample Collected: 14-FEB-12 Findings: 14.9 MG Chemical: NITRATE (AS NO3) 14.9 MG Sample Collected: 14-FEB-12 Findings: 0.15 NT Chemical: TURBIDITY, LABORATORY 14-FEB-12 Findings: 0.105 M Sample Collected: 14-FEB-12 Findings: 0.105 M Sample Collected: 14-FEB-12 Findings: 0.90 M Chemical: NITRATE + NITRITE (AS N) 3370. U Sample Collected: 08-MAR-12 Findings: 0.926 U Chemical:	•	Findings:	23.5 MG/L
Chemical: BORON Sample Collected: 14-FEB-12 VANADIUM Sample Collected: 14-FEB-12 Findings: Chemical: URANIUM (PCI/L) Sample Collected: 14-FEB-12 Findings: Chemical: TOTAL DISSOLVED SOLIDS Sample Collected: 14-FEB-12 Findings: Chemical: LANGELIER INDEX AT SOURCE TEMP. Sample Collected: 14-FEB-12 Findings: Chemical: NITRATE (AS NO3) Sample Collected: 14-FEB-12 Findings: Chemical: TURBIDITY, LABORATORY Sample Collected: 14-FEB-12 Findings: Chemical: BROMIDE Sample Collected: 14-FEB-12 Findings: Chemical: NITRATE + NITRITE (AS N) Sample Collected: 08-MAR-12 Findings: Chemical: VANADIUM Sample Collected: 08-MAR-12 Findings: Chemical: TRICHLOROETHYLENE Sample Collected: 06-APR-12 Findings: Chemical: TRICHLOROETHYLENE Sample Collected: 06-APR-12 Findings: 7.28 UG Chemical:	•	Findings:	122. UG/L
Chemical: VANADIUM Sample Collected: 14-FEB-12 Findings: 2.48 PC Chemical: URANIUM (PCI/L) Sample Collected: 14-FEB-12 Findings: 418. MC Chemical: TOTAL DISSOLVED SOLIDS Sample Collected: 14-FEB-12 Findings: 0.22 Chemical: LANGELIER INDEX AT SOURCE TEMP. Sample Collected: 14-FEB-12 Findings: 14.9 MC Chemical: NITRATE (AS NO3) Sample Collected: 14-FEB-12 Findings: 0.15 NT Chemical: TURBIDITY, LABORATORY Sample Collected: 14-FEB-12 Findings: 0.105 M Sample Collected: BROMIDE Sample Collected: 14-FEB-12 Findings: 3370. UCHEMICAL: NITRATE + NITRITE (AS N) Sample Collected: 14-FEB-12 Findings: 3.3 UG/Chemical: NITRATE + NITRITE (AS N) Sample Collected: 08-MAR-12 Findings: 0.926 UCHEMICAL: TRICHLOROETHYLENE Sample Collected: 06-APR-12 Findings: 0.929 UCHEMICAL: TRICHLOROETHYLENE Sample Collected: 06-APR-12 Findings: 7.28 UCHEMICAL: PERCHLORATE Sample Collected: 09-MAY-12 Findings: 0.959 UCHEMICAL: PERCHLORATE	-	Findings:	137. UG/L
Chemical: URANIUM (PCI/L) Sample Collected: 14-FEB-12 Findings: 0.22 Sample Collected: 14-FEB-12 Findings: 0.22 Chemical: LANGELIER INDEX AT SOURCE TEMP. Sample Collected: 14-FEB-12 Findings: 14.9 MC Chemical: NITRATE (AS NO3) Sample Collected: 14-FEB-12 Findings: 0.15 NT Chemical: TURBIDITY, LABORATORY Sample Collected: 14-FEB-12 Findings: 0.105 M Chemical: BROMIDE Sample Collected: 14-FEB-12 Findings: 3370. UCHEMICAL: NITRATE + NITRITE (AS N) Sample Collected: 08-MAR-12 Findings: 3.3 UG/Chemical: VANADIUM Sample Collected: 08-MAR-12 Findings: 0.926 UCHEMICAL: TRICHLOROETHYLENE Sample Collected: 06-APR-12 Findings: 7.28 UG/Chemical: TRICHLOROETHYLENE Sample Collected: 06-APR-12 Findings: 7.28 UG/Chemical: PERCHLORATE Sample Collected: 09-MAY-12 Findings: 0.959 UCHEMICAL: PERCHLORATE	•	Findings:	3.2 UG/L
Chemical: TOTAL DISSOLVED SOLIDS Sample Collected: 14-FEB-12 Findings: 0.22 Chemical: LANGELIER INDEX AT SOURCE TEMP. Sample Collected: 14-FEB-12 Findings: 14.9 MC Chemical: NITRATE (AS NO3) Sample Collected: 14-FEB-12 Findings: 0.15 NT TURBIDITY, LABORATORY Sample Collected: 14-FEB-12 Findings: 0.105 M Chemical: BROMIDE Sample Collected: 14-FEB-12 Findings: 3370. UCHEMICAL: NITRATE + NITRITE (AS N) Sample Collected: 08-MAR-12 Findings: 3.3 UG/Chemical: VANADIUM Sample Collected: 08-MAR-12 Findings: 0.926 UCHEMICAL: TRICHLOROETHYLENE Sample Collected: 06-APR-12 Findings: 0.929 UCHEMICAL: TRICHLOROETHYLENE Sample Collected: 06-APR-12 Findings: 7.28 UG/Chemical: PERCHLORATE Sample Collected: 09-MAY-12 Findings: 0.959 UCHEMICAL: PERCHLORATE	•	Findings:	2.48 PCI/L
Chemical: LANGELIER INDEX AT SOURCE TEMP. Sample Collected: 14-FEB-12 Findings: 0.15 NT Chemical: TURBIDITY, LABORATORY Sample Collected: 14-FEB-12 Findings: 0.105 M Chemical: BROMIDE Sample Collected: 14-FEB-12 Findings: 0.105 M Chemical: BROMIDE Sample Collected: 14-FEB-12 Findings: 3370. UCHEMICAL: NITRATE + NITRITE (AS N) Sample Collected: 08-MAR-12 Findings: 3.3 UG/Chemical: VANADIUM Sample Collected: 08-MAR-12 Findings: 0.926 UCHEMICAL: TRICHLOROETHYLENE Sample Collected: 06-APR-12 Findings: 0.929 UCHEMICAL: TRICHLOROETHYLENE Sample Collected: 06-APR-12 Findings: 7.28 UG/Chemical: TRICHLOROETHYLENE Sample Collected: 06-APR-12 Findings: 7.28 UG/Chemical: PERCHLORATE Sample Collected: 09-MAY-12 Findings: 0.959 UCHEMICAL: PERCHLORATE		Findings:	418. MG/L
Chemical: NITRATE (AS NO3) Sample Collected: 14-FEB-12 Findings: 0.15 NT TURBIDITY, LABORATORY Sample Collected: 14-FEB-12 Findings: 0.105 M Sample Collected: 14-FEB-12 Findings: 3370. U Chemical: NITRATE + NITRITE (AS N) Sample Collected: 08-MAR-12 Findings: 3.3 UG/Chemical: VANADIUM Sample Collected: 08-MAR-12 Findings: 0.926 U Chemical: TRICHLOROETHYLENE Sample Collected: 06-APR-12 Findings: 0.929 U Chemical: TRICHLOROETHYLENE Sample Collected: 06-APR-12 Findings: 7.28 UG/Chemical: PERCHLORATE Sample Collected: 09-MAY-12 Findings: 0.959 U			0.22
Chemical: TURBIDITY, LABORATORY Sample Collected: 14-FEB-12 Findings: 0.105 M Chemical: BROMIDE Sample Collected: 14-FEB-12 Findings: 3370. U Chemical: NITRATE + NITRITE (AS N) Sample Collected: 08-MAR-12 Findings: 3.3 UG/ Chemical: VANADIUM Sample Collected: 08-MAR-12 Findings: 0.926 U Chemical: TRICHLOROETHYLENE Sample Collected: 06-APR-12 Findings: 0.929 U Chemical: TRICHLOROETHYLENE Sample Collected: 06-APR-12 Findings: 7.28 UG Chemical: PERCHLORATE Sample Collected: 09-MAY-12 Findings: 0.959 U		Findings:	14.9 MG/L
Chemical: BROMIDE Sample Collected: 14-FEB-12 Findings: 3370. U Chemical: NITRATE + NITRITE (AS N) Sample Collected: 08-MAR-12 Findings: 3.3 UG/Chemical: VANADIUM Sample Collected: 08-MAR-12 Findings: 0.926 U Chemical: TRICHLOROETHYLENE Sample Collected: 06-APR-12 Findings: 0.929 U Chemical: TRICHLOROETHYLENE Sample Collected: 06-APR-12 Findings: 7.28 UG/Chemical: PERCHLORATE Sample Collected: 09-MAY-12 Findings: 0.959 U		Findings:	0.15 NTU
Chemical: NITRATE + NITRITE (AS N) Sample Collected: 08-MAR-12 Findings: 3.3 UG/ Chemical: VANADIUM Sample Collected: 08-MAR-12 Findings: 0.926 UG/ Chemical: TRICHLOROETHYLENE Sample Collected: 06-APR-12 Findings: 0.929 UG/ Chemical: TRICHLOROETHYLENE Sample Collected: 06-APR-12 Findings: 7.28 UG/ Chemical: PERCHLORATE Sample Collected: 09-MAY-12 Findings: 0.959 UG/ Sample Collected: 09-MAY-12 Findings: 0.	•	Findings:	0.105 MG/L
Chemical: VANADIUM Sample Collected: 08-MAR-12 Findings: 0.926 U Chemical: TRICHLOROETHYLENE Sample Collected: 06-APR-12 Findings: 0.929 U Chemical: TRICHLOROETHYLENE Sample Collected: 06-APR-12 Findings: 7.28 UC Chemical: PERCHLORATE Sample Collected: 09-MAY-12 Findings: 0.959 U	'	Findings:	3370. UG/L
Chemical: TRICHLOROETHYLENE Sample Collected: 06-APR-12 Findings: 0.929 U Chemical: TRICHLOROETHYLENE Sample Collected: 06-APR-12 Findings: 7.28 UG Chemical: PERCHLORATE Sample Collected: 09-MAY-12 Findings: 0.959 U	•	Findings:	3.3 UG/L
Chemical: TRICHLOROETHYLENE Sample Collected: 06-APR-12 Findings: 7.28 UC Chemical: PERCHLORATE Sample Collected: 09-MAY-12 Findings: 0.959 U	•	Findings:	0.926 UG/L
Chemical: PERCHLORATE Sample Collected: 09-MAY-12 Findings: 0.959 U	•	Findings:	0.929 UG/L
	•	Findings:	7.28 UG/L
		Findings:	0.959 UG/L

Sample Collected: 09-MAY-12 Findings: 7.54 UG/L

Chemical: PERCHLORATE

Sample Collected: 07-JUN-12 Findings: 1.01 UG/L

Chemical: TRICHLOROETHYLENE

Sample Collected: 07-JUN-12 Findings: 4.1 UG/L

Chemical: PERCHLORATE

B14 NNW CA WELLS 2163

1/2 - 1 Mile Higher

Water System Information:

Prime Station Code: 02N/15W-35B02 S User ID: MET

FRDS Number: 1910067122 County: Los Angeles

District Number: 15 Station Type: WELL/AMBNT/MUN/INTAKE

Water Type: Well/Groundwater Well Status: Active Raw

Source Lat/Long: 341300.0 1182400.0 Precision: 1,000 Feet (10 Seconds)

Source Name: RINALDI TOLUCA WELL 05

System Number: 1910067

System Name: LOS ANGELES-CITY, DEPT. OF WATER & POWER

Organization That Operates System:

P.O. BOX 51111, ROOM 1420

LOS ANGELES, CA 90051

Pop Served: 3700000 Connections: 657422

Area Served: LOS ANGELES

Sample Collected: 06-MAY-11 Findings: 20. MG/L

Chemical: CHLORIDE

Sample Collected: 06-MAY-11 Findings: 412. MG/L

Chemical: TOTAL DISSOLVED SOLIDS

Sample Collected: 06-MAY-11 Findings: 12.4 MG/L

Chemical: NITRATE (AS NO3)

Sample Collected: 27-OCT-11 Findings: 5. UNITS

Chemical: COLOR

Sample Collected: 27-OCT-11 Findings: 608. US Chemical: SPECIFIC CONDUCTANCE

Sample Collected: 27-OCT-11 Findings: 226. MG/L

Chemical: ALKALINITY (TOTAL) AS CACO3

Sample Collected: 27-OCT-11 Findings: 276. MG/L

Chemical: BICARBONATE ALKALINITY

Sample Collected: 27-OCT-11 Findings: 0.172 UG/L Chemical: PHOSPHATE (AS PO4)

Sample Collected: 27-OCT-11 Findings: 0.517 MG/L

Chemical: TOTAL ORGANIC CARBON (TOC)

Sample Collected: 27-OCT-11 Findings: 286. MG/L

Chemical: HARDNESS (TOTAL) AS CACO3

Sample Collected: 27-OCT-11 Findings: 83.1 MG/L

Chemical: CALCIUM

Sample Collected: Chemical:	27-OCT-11 MAGNESIUM	Findings:	19.1 MG/L
Sample Collected: Chemical:	27-OCT-11 SODIUM	Findings:	23.8 MG/L
Sample Collected: Chemical:	27-OCT-11 POTASSIUM	Findings:	4.1 MG/L
Sample Collected: Chemical:	27-OCT-11 CHLORIDE	Findings:	18.9 MG/L
Sample Collected: Chemical:	27-OCT-11 FLUORIDE (F) (NATURAL-SOURCE)	Findings:	0.256 MG/L
Sample Collected: Chemical:	27-OCT-11 SILICA	Findings:	25.4 MG/L
Sample Collected: Chemical:	27-OCT-11 BARIUM	Findings:	141. UG/L
Sample Collected: Chemical:	27-OCT-11 BORON	Findings:	124. UG/L
Sample Collected: Chemical:	27-OCT-11 URANIUM (PCI/L)	Findings:	2.81 PCI/L
Sample Collected: Chemical:	27-OCT-11 TOTAL DISSOLVED SOLIDS	Findings:	426. MG/L
Sample Collected: Chemical:	27-OCT-11 LANGELIER INDEX AT SOURCE TEM	Findings: IP.	4.e-002
Sample Collected: Chemical:	27-OCT-11 NITRATE (AS NO3)	Findings:	11.1 MG/L
Sample Collected: Chemical:	27-OCT-11 BROMIDE	Findings:	0.109 MG/L
Sample Collected: Chemical:	27-OCT-11 NITRATE + NITRITE (AS N)	Findings:	2510. UG/L
Sample Collected: Chemical:	23-FEB-12 NITRATE (AS NO3)	Findings:	13.3 MG/L
Sample Collected: Chemical:	24-JUL-12 NITRATE (AS NO3)	Findings:	17.6 MG/L
Sample Collected: Chemical:	16-AUG-12 CHLORIDE	Findings:	23.2 MG/L
Sample Collected: Chemical:	16-AUG-12 FLUORIDE (F) (NATURAL-SOURCE)	Findings:	0.269 MG/L
Sample Collected: Chemical:	16-AUG-12 TOTAL DISSOLVED SOLIDS	Findings:	468. MG/L
Sample Collected: Chemical:	16-AUG-12 NITRATE (AS NO3)	Findings:	18.2 MG/L
Sample Collected: Chemical:	23-OCT-12 NITRATE (AS NO3)	Findings:	17.9 MG/L
Sample Collected: Chemical:	27-JUN-13 TETRACHLOROETHYLENE	Findings:	0.992 UG/L

Sample Collected: Chemical:	27-JUN-13 NITRATE (AS NO3)	Findings:	26.6 MG/L
Sample Collected: Chemical:	25-JUL-13 TETRACHLOROETHYLENE	Findings:	1.28 UG/L
Sample Collected: Chemical:	25-JUL-13 NITRATE (AS NO3)	Findings:	28.6 MG/L
Sample Collected: Chemical:	26-AUG-13 TETRACHLOROETHYLENE	Findings:	1.52 UG/L
Sample Collected: Chemical:	26-AUG-13 NITRATE (AS NO3)	Findings:	29.1 MG/L
Sample Collected: Chemical:	26-AUG-13 CIS-1,2-DICHLOROETHYLENE	Findings:	0.503 UG/L
Sample Collected: Chemical:	20-SEP-13 TETRACHLOROETHYLENE	Findings:	1.14 UG/L
Sample Collected: Chemical:	20-SEP-13 TRICHLOROETHYLENE	Findings:	0.512 UG/L
Sample Collected: Chemical:	28-OCT-13 1,2-DICHLOROETHANE	Findings:	0.529 UG/L
Sample Collected: Chemical:	28-OCT-13 TRICHLOROETHYLENE	Findings:	1.36 UG/L
Sample Collected: Chemical:	28-OCT-13 NITRATE (AS NO3)	Findings:	16.7 MG/L
Sample Collected: Chemical:	25-NOV-13 TRICHLOROETHYLENE	Findings:	0.98 UG/L
Sample Collected: Chemical:	12-DEC-13 TETRACHLOROETHYLENE	Findings:	0.746 UG/L
Sample Collected: Chemical:	12-DEC-13 TRICHLOROETHYLENE	Findings:	0.508 UG/L
Sample Collected: Chemical:	13-FEB-14 TETRACHLOROETHYLENE	Findings:	. 0.81 UG/L
Sample Collected: Chemical:	13-FEB-14 NITRATE (AS NO3)	Findings:	. 19.8 MG/L
Sample Collected: Chemical:	20-MAR-14 TETRACHLOROETHYLENE	Findings:	. 0.846 UG/L
Sample Collected: Chemical:	28-MAY-14 TETRACHLOROETHYLENE	Findings:	. 0.659 UG/L
Sample Collected: Chemical:	28-MAY-14 NITRATE (AS NO3)	Findings:	. 22.2 MG/L
Sample Collected: Chemical:	06-JUN-14 TETRACHLOROETHYLENE	Findings:	. 0.651 UG/L
Sample Collected: Chemical:	09-SEP-14 COLOR	Findings:	. 4. UNITS
Sample Collected: Chemical:	09-SEP-14 SPECIFIC CONDUCTANCE	Findings:	. 734. US

Sample Collected: Chemical:	09-SEP-14 ALKALINITY (TOTAL) AS CACO3	Findings:	. 220. MG/L
Sample Collected: Chemical:	09-SEP-14 BICARBONATE ALKALINITY	Findings:	. 268. MG/L
Sample Collected: Chemical:	09-SEP-14 PHOSPHATE (AS PO4)	Findings:	. 0.141 UG/L
Sample Collected: Chemical:	09-SEP-14 TOTAL ORGANIC CARBON (TOC)	Findings:	. 0.539 MG/L
Sample Collected: Chemical:	09-SEP-14 HARDNESS (TOTAL) AS CACO3	Findings:	. 330. MG/L
Sample Collected: Chemical:	09-SEP-14 CALCIUM	Findings:	. 95.8 MG/L
Sample Collected: Chemical:	09-SEP-14 MAGNESIUM	Findings:	. 22. MG/L
Sample Collected: Chemical:	09-SEP-14 SODIUM	Findings:	. 27.7 MG/L
Sample Collected: Chemical:	09-SEP-14 POTASSIUM	Findings:	. 4.45 MG/L
Sample Collected: Chemical:	09-SEP-14 CHLORIDE	Findings:	. 25. MG/L
Sample Collected: Chemical:	09-SEP-14 FLUORIDE (F) (NATURAL-SOURCE)	Findings:	. 0.258 MG/L
Sample Collected: Chemical:	09-SEP-14 SILICA	Findings:	. 25.3 MG/L
Sample Collected: Chemical:	09-SEP-14 BARIUM	Findings:	. 137. UG/L
Sample Collected: Chemical:	09-SEP-14 BORON	Findings:	. 128. UG/L
Sample Collected: Chemical:	09-SEP-14 URANIUM (PCI/L)	Findings:	. 3.95 PCI/L
Sample Collected: Chemical:	09-SEP-14 TOTAL DISSOLVED SOLIDS	Findings:	. 503. MG/L
Sample Collected: Chemical:	09-SEP-14 LANGELIER INDEX AT SOURCE TEI	Findings: MP.	- 3.e-002
Sample Collected: Chemical:	09-SEP-14 NITRATE (AS NO3)	Findings:	. 21.3 MG/L
Sample Collected: Chemical:	09-SEP-14 BROMIDE	Findings:	. 0.123 MG/L
Sample Collected: Chemical:	09-SEP-14 NITRATE + NITRITE (AS N)	Findings:	. 4810. UG/L
Sample Collected: Chemical:	20-NOV-14 CHROMIUM, HEXAVALENT	Findings:	. 2.11 UG/L
Sample Collected: Chemical:	23-JAN-15 NITRATE (AS NO3)	Findings:	. 21.2 MG/L

Sample Collected: 14-APR-15 Findings: . 21.6 MG/L

Chemical: NITRATE (AS NO3)

B15
NNW
CA WELLS 2164
1/2 - 1 Mile

Higher

Water System Information:

Prime Station Code: 02N/15W-35B03 S User ID: MET

FRDS Number: 1910067123 County: Los Angeles

District Number: 15 Station Type: WELL/AMBNT/MUN/INTAKE

Water Type: Well/Groundwater Well Status: Active Raw

Source Lat/Long: 341300.0 1182400.0 Precision: 1,000 Feet (10 Seconds)

Source Name: RINALDI TOLUCA WELL 06

System Number: 1910067

System Name: LOS ANGELES-CITY, DEPT. OF WATER & POWER

Organization That Operates System:

P.O. BOX 51111, ROOM 1420 LOS ANGELES, CA 90051

Pop Served: 3700000 Connections: 657422

Area Served: LOS ANGELES

Sample Collected: 14-JUN-11 Findings: 3. UNITS

Chemical: COLOR

Sample Collected: 14-JUN-11 Findings: 649. US Chemical: SPECIFIC CONDUCTANCE

Sample Collected: 14-JUN-11 Findings: 210. MG/L

Chemical: ALKALINITY (TOTAL) AS CACO3

Sample Collected: 14-JUN-11 Findings: 256. MG/L

Chemical: BICARBONATE ALKALINITY

Sample Collected: 14-JUN-11 Findings: 0.147 UG/L

Chemical: PHOSPHATE (AS PO4)

Sample Collected: 14-JUN-11 Findings: 0.576 MG/L

Chemical: TOTAL ORGANIC CARBON (TOC)

Sample Collected: 14-JUN-11 Findings: 290. MG/L

Chemical: HARDNESS (TOTAL) AS CACO3

Sample Collected: 14-JUN-11 Findings: 83.7 MG/L

Chemical: CALCIUM
Sample Collected: 14-JUN-11

Sample Collected: 14-JUN-11 Findings: 19.6 MG/L

Chemical: MAGNESIUM

Sample Collected: 14-JUN-11 Findings: 25.3 MG/L

Chemical: SODIUM

Sample Collected: 14-JUN-11 Findings: 4.2 MG/L

Chemical: POTASSIUM

Sample Collected: 14-JUN-11 Findings: 19.2 MG/L Chemical: 14-JUN-11 Findings: 19.2 MG/L

Sample Collected: 14-JUN-11 Findings: 0.244 MG/L

Chemical: FLUORIDE (F) (NATURAL-SOURCE)

Sample Collected: Chemical:	14-JUN-11 SILICA	Findings:	27.1 MG/L
Sample Collected: Chemical:	14-JUN-11 BARIUM	Findings:	120. UG/L
Sample Collected: Chemical:	14-JUN-11 BORON	Findings:	137. UG/L
Sample Collected: Chemical:	14-JUN-11 URANIUM (PCI/L)	Findings:	2.75 PCI/L
Sample Collected: Chemical:	14-JUN-11 TOTAL DISSOLVED SOLIDS	Findings:	421. MG/L
Sample Collected: Chemical:	14-JUN-11 LANGELIER INDEX AT SOURCE TEM	Findings: MP.	- 1.e-002
Sample Collected: Chemical:	14-JUN-11 NITRATE (AS NO3)	Findings:	11.2 MG/L
Sample Collected: Chemical:	14-JUN-11 TURBIDITY, LABORATORY	Findings:	0.1 NTU
Sample Collected: Chemical:	14-JUN-11 BROMIDE	Findings:	0.118 MG/L
Sample Collected: Chemical:	14-JUN-11 NITRATE + NITRITE (AS N)	Findings:	2530. UG/L
Sample Collected: Chemical:	27-OCT-11 NITRATE (AS NO3)	Findings:	8.73 MG/L
Sample Collected: Chemical:	23-FEB-12 NITRATE (AS NO3)	Findings:	11.9 MG/L
Sample Collected: Chemical:	24-JUL-12 NITRATE (AS NO3)	Findings:	13.2 MG/L
Sample Collected: Chemical:	23-OCT-12 NITRATE (AS NO3)	Findings:	12.7 MG/L
Sample Collected: Chemical:	10-JAN-13 NITRATE (AS NO3)	Findings:	12.6 MG/L
Sample Collected: Chemical:	30-MAY-13 NITRATE (AS NO3)	Findings:	13.9 MG/L
Sample Collected: Chemical:	25-JUL-13 NITRATE (AS NO3)	Findings:	14.9 MG/L
Sample Collected: Chemical:	28-OCT-13 NITRATE (AS NO3)	Findings:	15.9 MG/L
Sample Collected: Chemical:	13-FEB-14 NITRATE (AS NO3)	Findings:	. 16.3 MG/L
Sample Collected: Chemical:	28-MAY-14 NITRATE (AS NO3)	Findings:	. 16.6 MG/L
Sample Collected: Chemical:	10-JUN-14 COLOR	Findings:	. 4. UNITS
Sample Collected: Chemical:	10-JUN-14 SPECIFIC CONDUCTANCE	Findings:	. 728. US

Sample Collected: Chemical:	10-JUN-14 ALKALINITY (TOTAL) AS CACO3	Findings:	. 234. MG/L
Sample Collected: Chemical:	10-JUN-14 BICARBONATE ALKALINITY	Findings:	. 285. MG/L
Sample Collected: Chemical:	10-JUN-14 PHOSPHATE (AS PO4)	Findings:	. 0.15 UG/L
Sample Collected: Chemical:	10-JUN-14 TOTAL ORGANIC CARBON (TOC)	Findings:	. 0.563 MG/L
Sample Collected: Chemical:	10-JUN-14 HARDNESS (TOTAL) AS CACO3	Findings:	. 326. MG/L
Sample Collected: Chemical:	10-JUN-14 CALCIUM	Findings:	. 95. MG/L
Sample Collected: Chemical:	10-JUN-14 MAGNESIUM	Findings:	. 21.5 MG/L
Sample Collected: Chemical:	10-JUN-14 SODIUM	Findings:	. 27.6 MG/L
Sample Collected: Chemical:	10-JUN-14 POTASSIUM	Findings:	. 4.3 MG/L
Sample Collected: Chemical:	10-JUN-14 CHLORIDE	Findings:	. 26.1 MG/L
Sample Collected: Chemical:	10-JUN-14 FLUORIDE (F) (NATURAL-SOURCE)	Findings:	. 0.262 MG/L
Sample Collected: Chemical:	10-JUN-14 SILICA	Findings:	. 27.4 MG/L
Sample Collected: Chemical:	10-JUN-14 BARIUM	Findings:	. 153. UG/L
Sample Collected: Chemical:	10-JUN-14 BORON	Findings:	. 152. UG/L
Sample Collected: Chemical:	10-JUN-14 URANIUM (PCI/L)	Findings:	. 3.62 PCI/L
Sample Collected: Chemical:	10-JUN-14 TOTAL DISSOLVED SOLIDS	Findings:	. 463. MG/L
Sample Collected: Chemical:	10-JUN-14 LANGELIER INDEX AT SOURCE TEI	Findings: MP.	- 2.e-002
Sample Collected: Chemical:	10-JUN-14 NITRATE (AS NO3)	Findings:	. 16.6 MG/L
Sample Collected: Chemical:	10-JUN-14 BROMIDE	Findings:	. 0.137 MG/L
Sample Collected: Chemical:	10-JUN-14 NITRATE + NITRITE (AS N)	Findings:	. 3750. UG/L
Sample Collected: Chemical:	18-JUL-14 NITRATE (AS NO3)	Findings:	. 16.6 MG/L
Sample Collected: Chemical:	06-NOV-14 CHROMIUM, HEXAVALENT	Findings:	. 1.5 UG/L

Sample Collected: 23-JAN-15 Findings: .16.4 MG/L

Chemical: NITRATE (AS NO3)

Sample Collected: 09-MAY-11 Findings: 9.13 MG/L

Chemical: NITRATE (AS NO3)

C16 SSW CA WELLS 636

1/2 - 1 Mile Lower

Water System Information:

Prime Station Code: 01N/15W-01K04 S User ID: MET

FRDS Number: 1910067097 County: Los Angeles

District Number: 15 Station Type: WELL/AMBNT/MUN/INTAKE/SUPPLY

Water Type: Well/Groundwater Well Status: Active Raw Source Lat/Long: 341200.0 1182400.0 Precision: Undefined

Source Name: NORTH HOLLYWOOD WELL 36

System Number: 1910067

System Name: LOS ANGELES-CITY, DEPT. OF WATER & POWER

Organization That Operates System:

P.O. BOX 51111, ROOM 1420

LOS ANGELES, CA 90051

Pop Served: 3700000 Connections: 657422

Area Served: LOS ANGELES

Sample Collected: 24-SEP-13 Findings: 245. MG/L

Chemical: BICARBONATE ALKALINITY

Sample Collected: 24-SEP-13 Findings: 0.147 UG/L

Chemical: PHOSPHATE (AS PO4)

Sample Collected: 24-SEP-13 Findings: 0.477 MG/L

Chemical: TOTAL ORGANIC CARBON (TOC)

Sample Collected: 24-SEP-13 Findings: 540. MG/L Chemical: HARDNESS (TOTAL) AS CACO3

Sample Collected: 24-SEP-13 Findings: 148. MG/L

Chemical: CALCIUM

Sample Collected: 24-SEP-13 Findings: 41.3 MG/L Chemical: MAGNESIUM

Sample Collected: 24-SEP-13 Findings: 84.2 MG/L

Chemical: SODIUM

Sample Collected: 24-SEP-13 Findings: 5.19 MG/L

Chemical: POTASSIUM

Sample Collected: 24-SEP-13 Findings: 39.7 MG/L Chemical: CHLORIDE

Chemical: CHLORIDE

Sample Collected: 24-SEP-13 Findings: 0.28 MG/L Chemical: FLUORIDE (F) (NATURAL-SOURCE)

Sample Collected: 24-SEP-13 Findings: 27.5 MG/L

Sample Collected: 24-SEP-13 Findings: 200. UG/L

Chemical: BORON

SILICA

Chemical:

Sample Collected: Chemical:	24-SEP-13 VANADIUM	Findings:	3.1 UG/L
Sample Collected: Chemical:	24-SEP-13 SELENIUM	Findings:	14.6 UG/L
Sample Collected: Chemical:	24-SEP-13 URANIUM (PCI/L)	Findings:	3.69 PCI/L
Sample Collected: Chemical:	24-SEP-13 TOTAL DISSOLVED SOLIDS	Findings:	974. MG/L
Sample Collected: Chemical:	24-SEP-13 LANGELIER INDEX AT SOURCE TE	Findings: MP.	0.44
Sample Collected: Chemical:	24-SEP-13 NITRATE (AS NO3)	Findings:	26.2 MG/L
Sample Collected: Chemical:	24-SEP-13 TURBIDITY, LABORATORY	Findings:	0.1 NTU
Sample Collected: Chemical:	24-SEP-13 BROMIDE	Findings:	0.226 MG/L
Sample Collected: Chemical:	24-SEP-13 NITRATE + NITRITE (AS N)	Findings:	5920. UG/L
Sample Collected: Chemical:	10-OCT-13 TETRACHLOROETHYLENE	Findings:	0.762 UG/L
Sample Collected: Chemical:	10-OCT-13 1,1-DICHLOROETHYLENE	Findings:	2.17 UG/L
Sample Collected: Chemical:	10-OCT-13 TRICHLOROETHYLENE	Findings:	3.63 UG/L
Sample Collected: Chemical:	20-FEB-14 TETRACHLOROETHYLENE	Findings:	. 1.09 UG/L
Sample Collected: Chemical:	20-FEB-14 1,1-DICHLOROETHYLENE	Findings:	. 2.33 UG/L
Sample Collected: Chemical:	20-FEB-14 TRICHLOROETHYLENE	Findings:	. 4.04 UG/L
Sample Collected: Chemical:	29-MAY-14 VANADIUM	Findings:	. 3.4 UG/L
Sample Collected: Chemical:	29-MAY-14 TETRACHLOROETHYLENE	Findings:	. 1.12 UG/L
Sample Collected: Chemical:	29-MAY-14 1,1-DICHLOROETHYLENE	Findings:	. 5.44 UG/L
Sample Collected: Chemical:	29-MAY-14 TRICHLOROETHYLENE	Findings:	. 9.91 UG/L
Sample Collected: Chemical:	29-MAY-14 1,2,3-TRICHLOROPROPANE	Findings:	. 7.e-003 UG/L
Sample Collected: Chemical:	20-JUN-14 TETRACHLOROETHYLENE	Findings:	. 0.628 UG/L
Sample Collected: Chemical:	20-JUN-14 1,1-DICHLOROETHYLENE	Findings:	. 3.42 UG/L

Sample Collected: Chemical:	20-JUN-14 TRICHLOROETHYLENE	Findings:	. 4.52 UG/L
Sample Collected: Chemical:	11-JUL-14 TETRACHLOROETHYLENE	Findings:	. 0.633 UG/L
Sample Collected: Chemical:	11-JUL-14 1,1-DICHLOROETHYLENE	Findings:	. 3.37 UG/L
Sample Collected: Chemical:	11-JUL-14 TRICHLOROETHYLENE	Findings:	. 4.47 UG/L
Sample Collected: Chemical:	05-AUG-14 TETRACHLOROETHYLENE	Findings:	. 0.762 UG/L
Sample Collected: Chemical:	05-AUG-14 1,1-DICHLOROETHYLENE	Findings:	. 3.29 UG/L
Sample Collected: Chemical:	05-AUG-14 TRICHLOROETHYLENE	Findings:	. 5.92 UG/L
Sample Collected: Chemical:	12-SEP-14 TETRACHLOROETHYLENE	Findings:	. 0.86 UG/L
Sample Collected: Chemical:	12-SEP-14 1,1-DICHLOROETHYLENE	Findings:	. 3.35 UG/L
Sample Collected: Chemical:	12-SEP-14 TRICHLOROETHYLENE	Findings:	. 6.48 UG/L
Sample Collected: Chemical:	12-SEP-14 NITRATE (AS NO3)	Findings:	. 19.5 MG/L
Sample Collected: Chemical:	05-NOV-14 CHROMIUM, HEXAVALENT	Findings:	. 3.4 UG/L
Sample Collected: Chemical:	05-NOV-14 TETRACHLOROETHYLENE	Findings:	. 0.603 UG/L
Sample Collected: Chemical:	05-NOV-14 1,1-DICHLOROETHYLENE	Findings:	. 3.45 UG/L
Sample Collected: Chemical:	05-NOV-14 TRICHLOROETHYLENE	Findings:	. 6.5 UG/L
Sample Collected: Chemical:	23-DEC-14 TETRACHLOROETHYLENE	Findings:	. 1.01 UG/L
Sample Collected: Chemical:	23-DEC-14 1,1-DICHLOROETHYLENE	Findings:	. 3.89 UG/L
Sample Collected: Chemical:	23-DEC-14 TRICHLOROETHYLENE	Findings:	. 7.06 UG/L
Sample Collected: Chemical:	05-MAY-15 VANADIUM	Findings:	. 4. UG/L
Sample Collected: Chemical:	13-SEP-11 VANADIUM	Findings:	3.9 UG/L
Sample Collected: Chemical:	13-SEP-11 TETRACHLOROETHYLENE	Findings:	0.873 UG/L
Sample Collected: Chemical:	13-SEP-11 1,1-DICHLOROETHYLENE	Findings:	1.18 UG/L

Sample Collected: Chemical:	13-SEP-11 TRICHLOROETHYLENE	Findings:	2.56 UG/L
Sample Collected: Chemical:	13-SEP-11 NITRATE (AS NO3)	Findings:	19.4 MG/L
Sample Collected: Chemical:	13-OCT-11 TETRACHLOROETHYLENE	Findings:	0.698 UG/L
Sample Collected: Chemical:	13-OCT-11 1,1-DICHLOROETHYLENE	Findings:	0.987 UG/L
Sample Collected: Chemical:	13-OCT-11 TRICHLOROETHYLENE	Findings:	2.06 UG/L
Sample Collected: Chemical:	27-MAR-12 NITRATE (AS NO3)	Findings:	7.75 MG/L
Sample Collected: Chemical:	21-JUN-12 TETRACHLOROETHYLENE	Findings:	0.952 UG/L
Sample Collected: Chemical:	21-JUN-12 1,1-DICHLOROETHYLENE	Findings:	2.1 UG/L
Sample Collected: Chemical:	21-JUN-12 TRICHLOROETHYLENE	Findings:	4.23 UG/L
Sample Collected: Chemical:	10-JUL-12 TETRACHLOROETHYLENE	Findings:	0.899 UG/L
Sample Collected: Chemical:	10-JUL-12 1,1-DICHLOROETHYLENE	Findings:	2.04 UG/L
Sample Collected: Chemical:	10-JUL-12 TRICHLOROETHYLENE	Findings:	4.25 UG/L
Sample Collected: Chemical:	23-AUG-12 TETRACHLOROETHYLENE	Findings:	1.27 UG/L
Sample Collected: Chemical:	23-AUG-12 1,1-DICHLOROETHYLENE	Findings:	2.99 UG/L
Sample Collected: Chemical:	23-AUG-12 TRICHLOROETHYLENE	Findings:	6.85 UG/L
Sample Collected: Chemical:	18-SEP-12 VANADIUM	Findings:	4. UG/L
Sample Collected: Chemical:	18-SEP-12 TETRACHLOROETHYLENE	Findings:	0.717 UG/L
Sample Collected: Chemical:	18-SEP-12 1,1-DICHLOROETHYLENE	Findings:	2.22 UG/L
Sample Collected: Chemical:	18-SEP-12 TRICHLOROETHYLENE	Findings:	4.24 UG/L
Sample Collected: Chemical:	24-OCT-12 TETRACHLOROETHYLENE	Findings:	0.752 UG/L
Sample Collected: Chemical:	24-OCT-12 1,1-DICHLOROETHYLENE	Findings:	1.68 UG/L
Sample Collected: Chemical:	24-OCT-12 TRICHLOROETHYLENE	Findings:	3.59 UG/L

Sample Collected: Chemical:	14-NOV-12 TETRACHLOROETHYLENE	Findings:	0.81 UG/L
Sample Collected: Chemical:	14-NOV-12 1,1-DICHLOROETHYLENE	Findings:	1.5 UG/L
Sample Collected: Chemical:	14-NOV-12 TRICHLOROETHYLENE	Findings:	3.22 UG/L
Sample Collected: Chemical:	11-JAN-13 GROSS ALPHA COUNTING ERROR	Findings:	1.15 PCI/L
Sample Collected: Chemical:	11-JAN-13 URANIUM (PCI/L)	Findings:	3.62 PCI/L
Sample Collected: Chemical:	11-JAN-13 1,1-DICHLOROETHYLENE	Findings:	0.674 UG/L
Sample Collected: Chemical:	11-JAN-13 TRICHLOROETHYLENE	Findings:	1.61 UG/L
Sample Collected: Chemical:	07-FEB-13 1,1-DICHLOROETHYLENE	Findings:	0.658 UG/L
Sample Collected: Chemical:	07-FEB-13 TRICHLOROETHYLENE	Findings:	1.52 UG/L
Sample Collected: Chemical:	07-FEB-13 NITRATE (AS NO3)	Findings:	20.2 MG/L
Sample Collected: Chemical:	19-MAR-13 1,1-DICHLOROETHYLENE	Findings:	1.01 UG/L
Sample Collected: Chemical:	19-MAR-13 TRICHLOROETHYLENE	Findings:	2.11 UG/L
Sample Collected: Chemical:	23-MAY-13 TRICHLOROETHYLENE	Findings:	0.846 UG/L
Sample Collected: Chemical:	23-MAY-13 NITRATE (AS NO3)	Findings:	16.5 MG/L
Sample Collected: Chemical:	11-JUN-13 1,1-DICHLOROETHYLENE	Findings:	1.21 UG/L
Sample Collected: Chemical:	11-JUN-13 TRICHLOROETHYLENE	Findings:	2.49 UG/L
Sample Collected: Chemical:	11-JUL-13 TETRACHLOROETHYLENE	Findings:	0.513 UG/L
Sample Collected: Chemical:	11-JUL-13 1,1-DICHLOROETHYLENE	Findings:	1.29 UG/L
Sample Collected: Chemical:	11-JUL-13 TRICHLOROETHYLENE	Findings:	2.57 UG/L
Sample Collected: Chemical:	27-AUG-13 TETRACHLOROETHYLENE	Findings:	0.745 UG/L
Sample Collected: Chemical:	27-AUG-13 1,1-DICHLOROETHYLENE	Findings:	1.65 UG/L
Sample Collected: Chemical:	27-AUG-13 TRICHLOROETHYLENE	Findings:	3.13 UG/L

Sample Collected: 10-SEP-13 Findings: 0.823 UG/L

Chemical: TETRACHLOROETHYLENE

Sample Collected: 10-SEP-13 Findings: 1.39 UG/L

Chemical: 1,1-DICHLOROETHYLENE

Sample Collected: 10-SEP-13 Findings: 3.11 UG/L

Chemical: TRICHLOROETHYLENE

Sample Collected: 24-SEP-13 Findings: 3. UNITS

Chemical: COLOR

Sample Collected: 24-SEP-13 Findings: 1340. US Chemical: SPECIFIC CONDUCTANCE

Sample Collected: 24-SEP-13 Findings: 201. MG/L

Chemical: ALKALINITY (TOTAL) AS CACO3

C17 SSW CA WELLS 637

SSW 1/2 - 1 Mile Lower

Water System Information:

Prime Station Code: 01N/15W-01K05 S User ID: MET

FRDS Number: 1910067098 County: Los Angeles

District Number: 15 Station Type: WELL/AMBNT/MUN/INTAKE/SUPPLY

Water Type: Well/Groundwater Well Status: Active Raw Source Lat/Long: 341200.0 1182400.0 Precision: Undefined

Source Name: NORTH HOLLYWOOD WELL 37

System Number: 1910067

System Name: LOS ANGELES-CITY, DEPT. OF WATER & POWER

Organization That Operates System:

P.O. BOX 51111, ROOM 1420 LOS ANGELES, CA 90051

Pop Served: 3700000 Connections: 657422

Area Served: LOS ANGELES
Sample Collected: 06-JUN-13 Findings: 1.84 UG/L

Chemical: TRICHLOROETHYLENE

Sample Collected: 11-JUL-13 Findings: 2.04 UG/L

Chemical: TETRACHLOROETHYLENE

Sample Collected: 11-JUL-13 Findings: 0.606 UG/L

Chemical: 1,1-DICHLOROETHYLENE

Sample Collected: 11-JUL-13 Findings: 2.16 UG/L Chemical: TRICHLOROETHYLENE

Sample Collected: 11-JUL-13 Findings: 23.3 MG/L

Chemical: NITRATE (AS NO3)

Sample Collected: 27-AUG-13 Findings: 3.03 UG/L

Chemical: TETRACHLOROETHYLENE

Sample Collected: 27-AUG-13 Findings: 0.707 UG/L Chemical: 1,1-DICHLOROETHYLENE

Sample Collected: 27-AUG-13 Findings: 2.79 UG/L

Chemical: TRICHLOROETHYLENE

Sample Collected: Chemical:	27-AUG-13 CIS-1,2-DICHLOROETHYLENE	Findings:	0.577 UG/L
Sample Collected: Chemical:	10-SEP-13 TETRACHLOROETHYLENE	Findings:	3.2 UG/L
Sample Collected: Chemical:	10-SEP-13 1,1-DICHLOROETHYLENE	Findings:	0.518 UG/L
Sample Collected: Chemical:	10-SEP-13 TRICHLOROETHYLENE	Findings:	3.01 UG/L
Sample Collected: Chemical:	10-SEP-13 CIS-1,2-DICHLOROETHYLENE	Findings:	0.633 UG/L
Sample Collected: Chemical:	10-OCT-13 TETRACHLOROETHYLENE	Findings:	3.56 UG/L
Sample Collected: Chemical:	10-OCT-13 1,1-DICHLOROETHYLENE	Findings:	0.789 UG/L
Sample Collected: Chemical:	10-OCT-13 TRICHLOROETHYLENE	Findings:	3.65 UG/L
Sample Collected: Chemical:	10-OCT-13 NITRATE (AS NO3)	Findings:	24.4 MG/L
Sample Collected: Chemical:	10-OCT-13 CIS-1,2-DICHLOROETHYLENE	Findings:	0.609 UG/L
Sample Collected: Chemical:	11-DEC-13 COLOR	Findings:	3. UNITS
Sample Collected: Chemical:	11-DEC-13 SPECIFIC CONDUCTANCE	Findings:	1010. US
Sample Collected: Chemical:	11-DEC-13 ALKALINITY (TOTAL) AS CACO3	Findings:	202. MG/L
Sample Collected: Chemical:	11-DEC-13 BICARBONATE ALKALINITY	Findings:	246. MG/L
Sample Collected: Chemical:	11-DEC-13 PHOSPHATE (AS PO4)	Findings:	0.117 UG/L
Sample Collected: Chemical:	11-DEC-13 TOTAL ORGANIC CARBON (TOC)	Findings:	0.352 MG/L
Sample Collected: Chemical:	11-DEC-13 HARDNESS (TOTAL) AS CACO3	Findings:	377. MG/L
Sample Collected: Chemical:	11-DEC-13 CALCIUM	Findings:	108. MG/L
Sample Collected: Chemical:	11-DEC-13 MAGNESIUM	Findings:	26. MG/L
Sample Collected: Chemical:	11-DEC-13 SODIUM	Findings:	56.3 MG/L
Sample Collected: Chemical:	11-DEC-13 POTASSIUM	Findings:	4.92 MG/L
Sample Collected: Chemical:	11-DEC-13 CHLORIDE	Findings:	39.9 MG/L

11-DEC-13 FLUORIDE (F) (NATURAL-SOURCE)	Findings:	0.271 MG/L
11-DEC-13 SILICA	Findings:	26.8 MG/L
11-DEC-13 BORON	Findings:	204. UG/L
11-DEC-13 VANADIUM	Findings:	4.2 UG/L
11-DEC-13 SELENIUM	Findings:	5.4 UG/L
11-DEC-13 URANIUM (PCI/L)	Findings:	3.55 PCI/L
11-DEC-13 TOTAL DISSOLVED SOLIDS	Findings:	675. MG/L
11-DEC-13 LANGELIER INDEX AT SOURCE TEM	Findings: MP.	0.45
11-DEC-13 NITRATE (AS NO3)	Findings:	7.71 MG/L
11-DEC-13 TURBIDITY, LABORATORY	Findings:	0.2 NTU
11-DEC-13 BROMIDE	Findings:	0.202 MG/L
11-DEC-13 NITRATE + NITRITE (AS N)	Findings:	1740. UG/L
25-FEB-14 VANADIUM	Findings:	. 4.4 UG/L
25-FEB-14 NITRATE (AS NO3)	Findings:	. 6.33 MG/L
25-MAR-14 TETRACHLOROETHYLENE	Findings:	. 3.39 UG/L
25-MAR-14 1,1-DICHLOROETHYLENE	Findings:	. 0.993 UG/L
25-MAR-14 TRICHLOROETHYLENE	Findings:	. 4.2 UG/L
25-MAR-14 CIS-1,2-DICHLOROETHYLENE	Findings:	. 0.543 UG/L
03-APR-14 TETRACHLOROETHYLENE	Findings:	. 3.9 UG/L
03-APR-14 1,1-DICHLOROETHYLENE	Findings:	. 1.21 UG/L
03-APR-14 TRICHLOROETHYLENE	Findings:	. 5.2 UG/L
03-APR-14 NITRATE (AS NO3)	Findings:	. 22.3 MG/L
	FLUORIDE (F) (NATURAL-SOURCE) 11-DEC-13 SILICA 11-DEC-13 BORON 11-DEC-13 VANADIUM 11-DEC-13 SELENIUM 11-DEC-13 URANIUM (PCI/L) 11-DEC-13 TOTAL DISSOLVED SOLIDS 11-DEC-13 LANGELIER INDEX AT SOURCE TEN 11-DEC-13 NITRATE (AS NO3) 11-DEC-13 TURBIDITY, LABORATORY 11-DEC-13 BROMIDE 11-DEC-13 NITRATE + NITRITE (AS N) 25-FEB-14 VANADIUM 25-FEB-14 VANADIUM 25-FEB-14 NITRATE (AS NO3) 25-MAR-14 TETRACHLOROETHYLENE 25-MAR-14 TRICHLOROETHYLENE 25-MAR-14 TRICHLOROETHYLENE 03-APR-14 1,1-DICHLOROETHYLENE 03-APR-14 1,1-DICHLOROETHYLENE	FLUORIDE (F) (NATURAL-SOURCE) 11-DEC-13

Sample Collected: Chemical:	03-APR-14 CIS-1,2-DICHLOROETHYLENE	Findings:	. 0.541 UG/L
Sample Collected: Chemical:	29-MAY-14 TETRACHLOROETHYLENE	Findings:	. 3.98 UG/L
Sample Collected: Chemical:	29-MAY-14 1,1-DICHLOROETHYLENE	Findings:	. 1.56 UG/L
Sample Collected: Chemical:	29-MAY-14 TRICHLOROETHYLENE	Findings:	. 5.81 UG/L
Sample Collected: Chemical:	29-MAY-14 NITRATE (AS NO3)	Findings:	. 24.7 MG/L
Sample Collected: Chemical:	29-MAY-14 CIS-1,2-DICHLOROETHYLENE	Findings:	. 0.684 UG/L
Sample Collected: Chemical:	20-JUN-14 TETRACHLOROETHYLENE	Findings:	. 4.97 UG/L
Sample Collected: Chemical:	20-JUN-14 1,1-DICHLOROETHYLENE	Findings:	. 0.919 UG/L
Sample Collected: Chemical:	20-JUN-14 TRICHLOROETHYLENE	Findings:	. 5.59 UG/L
Sample Collected: Chemical:	20-JUN-14 CIS-1,2-DICHLOROETHYLENE	Findings:	. 0.939 UG/L
Sample Collected: Chemical:	11-JUL-14 TETRACHLOROETHYLENE	Findings:	. 5.23 UG/L
Sample Collected: Chemical:	11-JUL-14 1,1-DICHLOROETHYLENE	Findings:	. 0.835 UG/L
Sample Collected: Chemical:	11-JUL-14 TRICHLOROETHYLENE	Findings:	. 5.04 UG/L
Sample Collected: Chemical:	11-JUL-14 NITRATE (AS NO3)	Findings:	. 23.7 MG/L
Sample Collected: Chemical:	11-JUL-14 CIS-1,2-DICHLOROETHYLENE	Findings:	. 0.981 UG/L
Sample Collected: Chemical:	05-AUG-14 TETRACHLOROETHYLENE	Findings:	. 5.33 UG/L
Sample Collected: Chemical:	17-JAN-11 NITRATE (AS NO3)	Findings:	9.13 MG/L
Sample Collected: Chemical:	05-AUG-14 1,1-DICHLOROETHYLENE	Findings:	. 0.73 UG/L
Sample Collected: Chemical:	05-AUG-14 TRICHLOROETHYLENE	Findings:	. 4.54 UG/L
Sample Collected: Chemical:	05-AUG-14 CIS-1,2-DICHLOROETHYLENE	Findings:	. 1.02 UG/L
Sample Collected: Chemical:	12-SEP-14 TETRACHLOROETHYLENE	Findings:	. 4.13 UG/L
Sample Collected: Chemical:	12-SEP-14 1,1-DICHLOROETHYLENE	Findings:	. 0.931 UG/L

Sample Collected: Chemical:	12-SEP-14 TRICHLOROETHYLENE	Findings:	. 3.87 UG/L
Sample Collected: Chemical:	12-SEP-14 CIS-1,2-DICHLOROETHYLENE	Findings:	. 1.04 UG/L
Sample Collected: Chemical:	05-NOV-14 CHROMIUM, HEXAVALENT	Findings:	. 2.77 UG/L
Sample Collected: Chemical:	05-NOV-14 TETRACHLOROETHYLENE	Findings:	. 4.59 UG/L
Sample Collected: Chemical:	05-NOV-14 1,1-DICHLOROETHYLENE	Findings:	. 1.35 UG/L
Sample Collected: Chemical:	05-NOV-14 TRICHLOROETHYLENE	Findings:	. 5.42 UG/L
Sample Collected: Chemical:	05-NOV-14 CIS-1,2-DICHLOROETHYLENE	Findings:	. 1.23 UG/L
Sample Collected: Chemical:	29-JAN-15 NITRATE (AS NO3)	Findings:	. 7.8 MG/L
Sample Collected: Chemical:	04-FEB-15 VANADIUM	Findings:	. 4.4 UG/L
Sample Collected: Chemical:	21-APR-15 NITRATE (AS NO3)	Findings:	. 7.44 MG/L
Sample Collected: Chemical:	19-APR-11 NITRATE (AS NO3)	Findings:	8.73 MG/L
Sample Collected: Chemical:	14-JUL-11 NITRATE (AS NO3)	Findings:	8.68 MG/L
Sample Collected: Chemical:	13-SEP-11 TETRACHLOROETHYLENE	Findings:	0.681 UG/L
Sample Collected: Chemical:	13-SEP-11 TRICHLOROETHYLENE	Findings:	0.737 UG/L
Sample Collected: Chemical:	13-OCT-11 NITRATE (AS NO3)	Findings:	11.4 MG/L
Sample Collected: Chemical:	28-NOV-11 NITRATE (AS NO3)	Findings:	9.08 MG/L
Sample Collected: Chemical:	27-DEC-11 VANADIUM	Findings:	4.4 UG/L
Sample Collected: Chemical:	19-JAN-12 NITRATE (AS NO3)	Findings:	8.73 MG/L
Sample Collected: Chemical:	09-FEB-12 VANADIUM	Findings:	4.2 UG/L
Sample Collected: Chemical:	27-MAR-12 NITRATE (AS NO3)	Findings:	8.51 MG/L
Sample Collected: Chemical:	18-APR-12 NITRATE (AS NO3)	Findings:	8.42 MG/L
Sample Collected: Chemical:	21-JUN-12 TETRACHLOROETHYLENE	Findings:	2.02 UG/L

Sample Collected: Chemical:	21-JUN-12 TRICHLOROETHYLENE	Findings:	1.56 UG/L
Sample Collected: Chemical:	10-JUL-12 TETRACHLOROETHYLENE	Findings:	2.52 UG/L
Sample Collected: Chemical:	10-JUL-12 1,1-DICHLOROETHYLENE	Findings:	0.541 UG/L
Sample Collected: Chemical:	10-JUL-12 TRICHLOROETHYLENE	Findings:	1.97 UG/L
Sample Collected: Chemical:	10-JUL-12 NITRATE (AS NO3)	Findings:	16.6 MG/L
Sample Collected: Chemical:	23-AUG-12 TETRACHLOROETHYLENE	Findings:	4.96 UG/L
Sample Collected: Chemical:	23-AUG-12 1,1-DICHLOROETHYLENE	Findings:	0.801 UG/L
Sample Collected: Chemical:	23-AUG-12 TRICHLOROETHYLENE	Findings:	3.8 UG/L
Sample Collected: Chemical:	23-AUG-12 CIS-1,2-DICHLOROETHYLENE	Findings:	0.667 UG/L
Sample Collected: Chemical:	18-SEP-12 TETRACHLOROETHYLENE	Findings:	1.7 UG/L
Sample Collected: Chemical:	18-SEP-12 TRICHLOROETHYLENE	Findings:	1.37 UG/L
Sample Collected: Chemical:	24-OCT-12 TETRACHLOROETHYLENE	Findings:	4.39 UG/L
Sample Collected: Chemical:	24-OCT-12 1,1-DICHLOROETHYLENE	Findings:	0.865 UG/L
Sample Collected: Chemical:	24-OCT-12 TRICHLOROETHYLENE	Findings:	3.62 UG/L
Sample Collected: Chemical:	24-OCT-12 NITRATE (AS NO3)	Findings:	21.4 MG/L
Sample Collected: Chemical:	14-NOV-12 TETRACHLOROETHYLENE	Findings:	4.52 UG/L
Sample Collected: Chemical:	14-NOV-12 1,1-DICHLOROETHYLENE	Findings:	1.24 UG/L
Sample Collected: Chemical:	14-NOV-12 TRICHLOROETHYLENE	Findings:	4.25 UG/L
Sample Collected: Chemical:	19-MAR-13 TETRACHLOROETHYLENE	Findings:	1.75 UG/L
Sample Collected: Chemical:	19-MAR-13 1,1-DICHLOROETHYLENE	Findings:	0.831 UG/L
Sample Collected: Chemical:	19-MAR-13 TRICHLOROETHYLENE	Findings:	2.44 UG/L
Sample Collected: Chemical:	23-MAY-13 NITRATE (AS NO3)	Findings:	8.99 MG/L

Findings:

1.48 UG/L

Sample Collected: 06-JUN-13

Chemical: TETRACHLOROETHYLENE

Sample Collected: 06-JUN-13 Findings: 0.624 UG/L

Chemical: 1,1-DICHLOROETHYLENE

C18

SSW 1/2 - 1 Mile Lower

SSW CA WELLS 634

Water System Information:

Prime Station Code: 01N/15W-01K01 S User ID: MET

FRDS Number: 1910067076 County: Los Angeles

District Number: 15 Station Type: WELL/AMBNT/MUN/INTAKE/SUPPLY

Water Type: Well/Groundwater Well Status: Active Raw Source Lat/Long: 341200.0 1182400.0 Precision: Undefined

Source Name: NORTH HOLLYWOOD WELL 15

System Number: 1910067

System Name: LOS ANGELES-CITY, DEPT. OF WATER & POWER

Organization That Operates System:

P.O. BOX 51111, ROOM 1420

LOS ANGELES, CA 90051

Pop Served: 3700000 Connections: 657422

Area Served: LOS ANGELES

C19 SSW CA WELLS 635

1/2 - 1 Mile Lower

Water System Information:

Prime Station Code: 01N/15W-01K02 S User ID: MET

FRDS Number: 1910067095 County: Los Angeles

District Number: 15 Station Type: WELL/AMBNT/MUN/INTAKE/SUPPLY

Water Type: Well/Groundwater Well Status: Active Raw Source Lat/Long: 341200.0 1182400.0 Precision: Undefined

Source Name: NORTH HOLLYWOOD WELL 34

System Number: 1910067

System Name: LOS ANGELES-CITY, DEPT. OF WATER & POWER

Organization That Operates System:

P.O. BOX 51111, ROOM 1420 LOS ANGELES, CA 90051

Pop Served: 3700000 Connections: 657422

Area Served: LOS ANGELES

Sample Collected: 20-JUN-14 Findings: . 1.25 UG/L

Chemical: TETRACHLOROETHYLENE

Sample Collected: 20-JUN-14 Findings: . 1.13 UG/L

Chemical: 1,1-DICHLOROETHYLENE

Sample Collected: 20-JUN-14 Findings: . 2.8 UG/L

Chemical: TRICHLOROETHYLENE

Sample Collected: Chemical:	05-AUG-14 TETRACHLOROETHYLENE	Findings:	. 2.04 UG/L
Sample Collected: Chemical:	05-AUG-14 1,1-DICHLOROETHYLENE	Findings:	. 1.6 UG/L
Sample Collected: Chemical:	05-AUG-14 TRICHLOROETHYLENE	Findings:	. 4.51 UG/L
Sample Collected: Chemical:	12-SEP-14 TETRACHLOROETHYLENE	Findings:	. 2.73 UG/L
Sample Collected: Chemical:	12-SEP-14 1,1-DICHLOROETHYLENE	Findings:	. 1.98 UG/L
Sample Collected: Chemical:	12-SEP-14 TRICHLOROETHYLENE	Findings:	. 5.85 UG/L
Sample Collected: Chemical:	05-NOV-14 CHROMIUM, HEXAVALENT	Findings:	. 4.38 UG/L
Sample Collected: Chemical:	05-NOV-14 TETRACHLOROETHYLENE	Findings:	. 2.9 UG/L
Sample Collected: Chemical:	05-NOV-14 1,1-DICHLOROETHYLENE	Findings:	. 2.9 UG/L
Sample Collected: Chemical:	05-NOV-14 TRICHLOROETHYLENE	Findings:	. 7.34 UG/L
Sample Collected: Chemical:	23-DEC-14 TETRACHLOROETHYLENE	Findings:	. 3.13 UG/L
Sample Collected: Chemical:	23-DEC-14 1,1-DICHLOROETHYLENE	Findings:	. 2.12 UG/L
Sample Collected: Chemical:	23-DEC-14 TRICHLOROETHYLENE	Findings:	. 5.84 UG/L
Sample Collected: Chemical:	23-DEC-14 CIS-1,2-DICHLOROETHYLENE	Findings:	. 0.511 UG/L
Sample Collected: Chemical:	29-JAN-15 VANADIUM	Findings:	. 4. UG/L
Sample Collected: Chemical:	29-JAN-15 NITRATE (AS NO3)	Findings:	. 7.22 MG/L
Sample Collected: Chemical:	21-APR-15 NITRATE (AS NO3)	Findings:	. 6.91 MG/L
Sample Collected: Chemical:	17-JAN-11 NITRATE (AS NO3)	Findings:	8.33 MG/L
Sample Collected: Chemical:	19-APR-11 NITRATE (AS NO3)	Findings:	8.33 MG/L
Sample Collected: Chemical:	14-JUL-11 TRICHLOROETHYLENE	Findings:	0.918 UG/L
Sample Collected: Chemical:	14-JUL-11 NITRATE (AS NO3)	Findings:	15.2 MG/L
Sample Collected: Chemical:	11-AUG-11 1,1-DICHLOROETHYLENE	Findings:	0.514 UG/L

Sample Collected: Chemical:	11-AUG-11 TRICHLOROETHYLENE	Findings:	1.09 UG/L
Sample Collected: Chemical:	13-SEP-11 TETRACHLOROETHYLENE	Findings:	0.788 UG/L
Sample Collected: Chemical:	13-SEP-11 TRICHLOROETHYLENE	Findings:	1.31 UG/L
Sample Collected: Chemical:	13-OCT-11 TETRACHLOROETHYLENE	Findings:	0.818 UG/L
Sample Collected: Chemical:	13-OCT-11 TRICHLOROETHYLENE	Findings:	1.23 UG/L
Sample Collected: Chemical:	13-OCT-11 NITRATE (AS NO3)	Findings:	20.1 MG/L
Sample Collected: Chemical:	27-DEC-11 VANADIUM	Findings:	4. UG/L
Sample Collected: Chemical:	19-JAN-12 NITRATE (AS NO3)	Findings:	7.93 MG/L
Sample Collected: Chemical:	09-FEB-12 VANADIUM	Findings:	3.6 UG/L
Sample Collected: Chemical:	27-MAR-12 NITRATE (AS NO3)	Findings:	7.8 MG/L
Sample Collected: Chemical:	18-APR-12 NITRATE (AS NO3)	Findings:	7.8 MG/L
Sample Collected: Chemical:	10-MAY-12 TRICHLOROETHYLENE	Findings:	0.697 UG/L
Sample Collected: Chemical:	12-JUN-12 TETRACHLOROETHYLENE	Findings:	0.752 UG/L
Sample Collected: Chemical:	12-JUN-12 1,1-DICHLOROETHYLENE	Findings:	0.715 UG/L
Sample Collected: Chemical:	12-JUN-12 TRICHLOROETHYLENE	Findings:	1.61 UG/L
Sample Collected: Chemical:	10-JUL-12 TETRACHLOROETHYLENE	Findings:	0.992 UG/L
Sample Collected: Chemical:	10-JUL-12 1,1-DICHLOROETHYLENE	Findings:	0.982 UG/L
Sample Collected: Chemical:	10-JUL-12 TRICHLOROETHYLENE	Findings:	2.16 UG/L
Sample Collected: Chemical:	10-JUL-12 NITRATE (AS NO3)	Findings:	23. MG/L
Sample Collected: Chemical:	01-AUG-12 TETRACHLOROETHYLENE	Findings:	0.779 UG/L
Sample Collected: Chemical:	01-AUG-12 1,1-DICHLOROETHYLENE	Findings:	0.777 UG/L
Sample Collected: Chemical:	01-AUG-12 TRICHLOROETHYLENE	Findings:	1.7 UG/L

Sample Collected: Chemical:	18-SEP-12 TETRACHLOROETHYLENE	Findings:	1.07 UG/L
Sample Collected: Chemical:	18-SEP-12 1,1-DICHLOROETHYLENE	Findings:	0.892 UG/L
Sample Collected: Chemical:	18-SEP-12 TRICHLOROETHYLENE	Findings:	2.16 UG/L
Sample Collected: Chemical:	11-DEC-13 NITRATE (AS NO3)	Findings:	6.87 MG/L
Sample Collected: Chemical:	21-JAN-14 GROSS ALPHA	Findings:	3.45 PCI/L
Sample Collected: Chemical:	21-JAN-14 GROSS ALPHA COUNTING ERROR	Findings:	0.562 PCI/L
Sample Collected: Chemical:	21-JAN-14 COLOR	Findings:	. 3. UNITS
Sample Collected: Chemical:	21-JAN-14 SPECIFIC CONDUCTANCE	Findings:	. 1040. US
Sample Collected: Chemical:	21-JAN-14 ALKALINITY (TOTAL) AS CACO3	Findings:	. 210. MG/L
Sample Collected: Chemical:	21-JAN-14 BICARBONATE ALKALINITY	Findings:	. 256. MG/L
Sample Collected: Chemical:	21-JAN-14 PHOSPHATE (AS PO4)	Findings:	. 0.113 UG/L
Sample Collected: Chemical:	21-JAN-14 HARDNESS (TOTAL) AS CACO3	Findings:	. 432. MG/L
Sample Collected: Chemical:	21-JAN-14 CALCIUM	Findings:	. 122. MG/L
Sample Collected: Chemical:	21-JAN-14 MAGNESIUM	Findings:	. 30.9 MG/L
Sample Collected: Chemical:	21-JAN-14 SODIUM	Findings:	. 58.8 MG/L
Sample Collected: Chemical:	21-JAN-14 POTASSIUM	Findings:	. 6.84 MG/L
Sample Collected: Chemical:	21-JAN-14 CHLORIDE	Findings:	. 35.1 MG/L
Sample Collected: Chemical:	21-JAN-14 FLUORIDE (F) (NATURAL-SOURCE)	Findings:	. 0.281 MG/L
Sample Collected: Chemical:	21-JAN-14 SILICA	Findings:	. 27.6 MG/L
Sample Collected: Chemical:	21-JAN-14 BORON	Findings:	. 169. UG/L
Sample Collected: Chemical:	21-JAN-14 IRON	Findings:	. 169. UG/L
Sample Collected: Chemical:	21-JAN-14 VANADIUM	Findings:	. 3.5 UG/L

Sample Collected: Chemical:	21-JAN-14 SELENIUM	Findings:	. 8.3 UG/L
Sample Collected: Chemical:	21-JAN-14 URANIUM (PCI/L)	Findings:	. 3.75 PCI/L
Sample Collected: Chemical:	21-JAN-14 TRICHLOROETHYLENE	Findings:	. 0.975 UG/L
Sample Collected: Chemical:	21-JAN-14 TOTAL DISSOLVED SOLIDS	Findings:	. 695. MG/L
Sample Collected: Chemical:	21-JAN-14 LANGELIER INDEX AT SOURCE TEI	Findings: MP.	. 0.55
Sample Collected: Chemical:	21-JAN-14 NITRATE (AS NO3)	Findings:	. 13.7 MG/L
Sample Collected: Chemical:	21-JAN-14 TURBIDITY, LABORATORY	Findings:	. 0.7 NTU
Sample Collected: Chemical:	21-JAN-14 BROMIDE	Findings:	. 0.215 MG/L
Sample Collected: Chemical:	21-JAN-14 NITRATE + NITRITE (AS N)	Findings:	. 3090. UG/L
Sample Collected: Chemical:	20-FEB-14 TOTAL ORGANIC CARBON (TOC)	Findings:	. 0.625 MG/L
Sample Collected: Chemical:	20-FEB-14 TETRACHLOROETHYLENE	Findings:	. 1.07 UG/L
Sample Collected: Chemical:	20-FEB-14 1,1-DICHLOROETHYLENE	Findings:	. 0.82 UG/L
Sample Collected: Chemical:	20-FEB-14 TRICHLOROETHYLENE	Findings:	. 2.12 UG/L
Sample Collected: Chemical:	25-MAR-14 TETRACHLOROETHYLENE	Findings:	. 0.896 UG/L
Sample Collected: Chemical:	25-MAR-14 1,1-DICHLOROETHYLENE	Findings:	. 1.32 UG/L
Sample Collected: Chemical:	25-MAR-14 TRICHLOROETHYLENE	Findings:	. 2.7 UG/L
Sample Collected: Chemical:	03-APR-14 TETRACHLOROETHYLENE	Findings:	. 0.879 UG/L
Sample Collected: Chemical:	03-APR-14 1,1-DICHLOROETHYLENE	Findings:	. 1.4 UG/L
Sample Collected: Chemical:	03-APR-14 TRICHLOROETHYLENE	Findings:	. 2.59 UG/L
Sample Collected: Chemical:	03-APR-14 NITRATE (AS NO3)	Findings:	. 23.3 MG/L
Sample Collected: Chemical:	29-MAY-14 TETRACHLOROETHYLENE	Findings:	. 1.02 UG/L
Sample Collected: Chemical:	29-MAY-14 1,1-DICHLOROETHYLENE	Findings:	. 1.64 UG/L

Sample Collected: 29-MAY-14 Findings: . 3.29 UG/L

Chemical: **TRICHLOROETHYLENE**

Sample Collected: 29-MAY-14 Findings: . 25.5 MG/L

Chemical: NITRATE (AS NO3)

C20 **CA WELLS** 640

1/2 - 1 Mile Lower

Water System Information:

Prime Station Code: 01N/15W-01Q03 S User ID: MET

FRDS Number: County: Los Angeles 1910067084

WELL/AMBNT/MUN/INTAKE/SUPPLY District Number: 15 Station Type:

Water Type: Well/Groundwater Well Status: Active Raw Source Lat/Long: 341200.0 1182400.0 Precision: Undefined

Source Name: NORTH HOLLYWOOD WELL 23

System Number: 1910067

System Name: LOS ANGELES-CITY, DEPT. OF WATER & POWER

Organization That Operates System:

P.O. BOX 51111, ROOM 1420

LOS ANGELES, CA 90051

Pop Served: 3700000 Connections: 657422 Area Served: LOS ANGELES

Sample Collected: 25-APR-11 Findings:

2.38 UG/L

DICHLORODIFLUOROMETHANE (FREON 12) Chemical:

Sample Collected: 25-APR-11 Findings: 26.5 UG/L

TRICHLOROETHYLENE Chemical:

Sample Collected: 25-APR-11 Findings: 18.8 MG/L

Chemical: NITRATE (AS NO3)

Findings: Sample Collected: 25-APR-11 0.773 UG/L

Chemical: CIS-1,2-DICHLOROETHYLENE

Sample Collected: 25-APR-11 Findings: 2.965 UG/L

Chemical: **TOTAL TRIHALOMETHANES**

Sample Collected: 12-MAY-11 Findings: 2.01 UG/L **TETRACHLOROETHYLENE** Chemical:

Sample Collected: 12-MAY-11 Findings: 1.55 UG/L

Chemical: DICHLORODIFLUOROMETHANE (FREON 12)

Sample Collected: 12-MAY-11 Findings: 15.7 UG/L

Chemical: **TRICHLOROETHYLENE**

Sample Collected: Findings: 0.699 UG/L 12-MAY-11

Chemical: TOTAL TRIHALOMETHANES

Sample Collected: 21-JUN-12 Findings: 15.2 UG/L

Chemical: **TETRACHLOROETHYLENE**

Sample Collected: 21-JUN-12 Findings: 0.536 UG/L 1,1-DICHLOROETHANE Chemical:

Sample Collected: 21-JUN-12 Findings: 0.613 UG/L

Chemical: 1,1-DICHLOROETHYLENE

21-JUN-12 TRICHLOROETHYLENE	Findings:	25. UG/L
21-JUN-12 TOTAL TRIHALOMETHANES	Findings:	1.09 UG/L
25-JUL-12 COLOR	Findings:	5. UNITS
25-JUL-12 SPECIFIC CONDUCTANCE	Findings:	974. US
25-JUL-12 ALKALINITY (TOTAL) AS CACO3	Findings:	251. MG/L
25-JUL-12 BICARBONATE ALKALINITY	Findings:	306. MG/L
25-JUL-12 PHOSPHATE (AS PO4)	Findings:	0.141 UG/L
25-JUL-12 TOTAL ORGANIC CARBON (TOC)	Findings:	0.444 MG/L
25-JUL-12 HARDNESS (TOTAL) AS CACO3	Findings:	396. MG/L
25-JUL-12 CALCIUM	Findings:	108. MG/L
25-JUL-12 MAGNESIUM	Findings:	30.6 MG/L
25-JUL-12 SODIUM	Findings:	58.3 MG/L
25-JUL-12 POTASSIUM	Findings:	3.78 MG/L
25-JUL-12 CHLORIDE	Findings:	48.7 MG/L
25-JUL-12 FLUORIDE (F) (NATURAL-SOURCE)	Findings:	0.342 MG/L
25-JUL-12 SILICA	Findings:	23.4 MG/L
25-JUL-12 BORON	Findings:	218. UG/L
25-JUL-12 IRON	Findings:	312. UG/L
25-JUL-12 VANADIUM	Findings:	3.6 UG/L
25-JUL-12 URANIUM (PCI/L)	Findings:	3.42 PCI/L
25-JUL-12 TETRACHLOROETHYLENE	Findings:	13.2 UG/L
25-JUL-12 1,1-DICHLOROETHYLENE	Findings:	0.658 UG/L
	TRICHLOROETHYLENE 21-JUN-12 TOTAL TRIHALOMETHANES 25-JUL-12 COLOR 25-JUL-12 SPECIFIC CONDUCTANCE 25-JUL-12 ALKALINITY (TOTAL) AS CACO3 25-JUL-12 BICARBONATE ALKALINITY 25-JUL-12 PHOSPHATE (AS PO4) 25-JUL-12 TOTAL ORGANIC CARBON (TOC) 25-JUL-12 HARDNESS (TOTAL) AS CACO3 25-JUL-12 CALCIUM 25-JUL-12 MAGNESIUM 25-JUL-12 SODIUM 25-JUL-12 POTASSIUM 25-JUL-12 FLUORIDE 25-JUL-12 STUD-12 SUL-12 SUL-12 SUL-12 FLUORIDE (F) (NATURAL-SOURCE) 25-JUL-12 BORON 25-JUL-12 IRON 25-JUL-12 IRON 25-JUL-12 URANIUM (PCI/L) 25-JUL-12 URANIUM (PCI/L) 25-JUL-12 TETRACHLOROETHYLENE 25-JUL-12	TRICHLOROETHYLENE 21-JUN-12 Findings: TOTAL TRIHALOMETHANES 25-JUL-12 Findings: SPECIFIC CONDUCTANCE 25-JUL-12 Findings: BICARBONATE ALKALINITY 25-JUL-12 Findings: PHOSPHATE (AS PO4) 25-JUL-12 Findings: TOTAL ORGANIC CARBON (TOC) 25-JUL-12 Findings: CALCIUM 25-JUL-12 Findings: MAGNESIUM 25-JUL-12 Findings: MAGNESIUM 25-JUL-12 Findings: MAGNESIUM 25-JUL-12 Findings: SODIUM SO

Sample Collected: Chemical:	25-JUL-12 TRICHLOROETHYLENE	Findings:	24.7 UG/L
Sample Collected: Chemical:	25-JUL-12 TOTAL DISSOLVED SOLIDS	Findings:	642. MG/L
Sample Collected: Chemical:	25-JUL-12 LANGELIER INDEX AT SOURCE TEM	Findings: MP.	0.41
Sample Collected: Chemical:	25-JUL-12 NITRATE (AS NO3)	Findings:	35.8 MG/L
Sample Collected: Chemical:	25-JUL-12 CIS-1,2-DICHLOROETHYLENE	Findings:	0.569 UG/L
Sample Collected: Chemical:	25-JUL-12 TURBIDITY, LABORATORY	Findings:	1.1 NTU
Sample Collected: Chemical:	25-JUL-12 TOTAL TRIHALOMETHANES	Findings:	1.1 UG/L
Sample Collected: Chemical:	25-JUL-12 BROMIDE	Findings:	0.279 MG/L
Sample Collected: Chemical:	25-JUL-12 NITRATE + NITRITE (AS N)	Findings:	8080. UG/L
Sample Collected: Chemical:	25-JUL-12 1,4-DIOXANE	Findings:	3.92 UG/L
Sample Collected: Chemical:	23-AUG-12 IRON	Findings:	187. UG/L
Sample Collected: Chemical:	23-AUG-12 TETRACHLOROETHYLENE	Findings:	13. UG/L
Sample Collected: Chemical:	23-AUG-12 1,1-DICHLOROETHYLENE	Findings:	0.591 UG/L
Sample Collected: Chemical:	23-AUG-12 TRICHLOROETHYLENE	Findings:	25.6 UG/L
Sample Collected: Chemical:	23-AUG-12 CIS-1,2-DICHLOROETHYLENE	Findings:	0.542 UG/L
Sample Collected: Chemical:	23-AUG-12 TOTAL TRIHALOMETHANES	Findings:	1.1 UG/L
Sample Collected: Chemical:	14-NOV-12 TETRACHLOROETHYLENE	Findings:	9.31 UG/L
Sample Collected: Chemical:	14-NOV-12 1,1-DICHLOROETHYLENE	Findings:	0.778 UG/L
Sample Collected: Chemical:	14-NOV-12 TRICHLOROETHYLENE	Findings:	19.8 UG/L
Sample Collected: Chemical:	14-NOV-12 CIS-1,2-DICHLOROETHYLENE	Findings:	0.699 UG/L
Sample Collected: Chemical:	14-NOV-12 TOTAL TRIHALOMETHANES	Findings:	1.16 UG/L
Sample Collected: Chemical:	28-FEB-13 TETRACHLOROETHYLENE	Findings:	8.32 UG/L

Sample Collected: Chemical:	28-FEB-13 TRICHLOROETHYLENE	Findings:	17.4 UG/L
Sample Collected: Chemical:	28-FEB-13 NITRATE (AS NO3)	Findings:	31.3 MG/L
Sample Collected: Chemical:	28-FEB-13 CIS-1,2-DICHLOROETHYLENE	Findings:	0.517 UG/L
Sample Collected: Chemical:	28-FEB-13 TOTAL TRIHALOMETHANES	Findings:	0.729 UG/L
Sample Collected: Chemical:	19-MAR-13 TETRACHLOROETHYLENE	Findings:	6.08 UG/L
Sample Collected: Chemical:	19-MAR-13 1,1-DICHLOROETHYLENE	Findings:	0.697 UG/L
Sample Collected: Chemical:	19-MAR-13 TRICHLOROETHYLENE	Findings:	18.1 UG/L
Sample Collected: Chemical:	19-MAR-13 CIS-1,2-DICHLOROETHYLENE	Findings:	0.842 UG/L
Sample Collected: Chemical:	19-MAR-13 TOTAL TRIHALOMETHANES	Findings:	0.857 UG/L
Sample Collected: Chemical:	23-MAY-13 NITRATE (AS NO3)	Findings:	26.5 MG/L
Sample Collected: Chemical:	11-JUN-13 TETRACHLOROETHYLENE	Findings:	8.76 UG/L
Sample Collected: Chemical:	11-JUN-13 1,1-DICHLOROETHYLENE	Findings:	0.536 UG/L
Sample Collected: Chemical:	11-JUN-13 TRICHLOROETHYLENE	Findings:	17.3 UG/L
Sample Collected: Chemical:	11-JUN-13 CIS-1,2-DICHLOROETHYLENE	Findings:	0.525 UG/L
Sample Collected: Chemical:	11-JUN-13 TOTAL TRIHALOMETHANES	Findings:	0.93 UG/L
Sample Collected: Chemical:	25-JUL-13 TETRACHLOROETHYLENE	Findings:	6.24 UG/L
Sample Collected: Chemical:	25-JUL-13 1,1-DICHLOROETHYLENE	Findings:	0.637 UG/L
Sample Collected: Chemical:	25-JUL-13 TRICHLOROETHYLENE	Findings:	20.2 UG/L
Sample Collected: Chemical:	25-JUL-13 NITRATE (AS NO3)	Findings:	33.4 MG/L
Sample Collected: Chemical:	25-JUL-13 CIS-1,2-DICHLOROETHYLENE	Findings:	0.7 UG/L
Sample Collected: Chemical:	25-JUL-13 TOTAL TRIHALOMETHANES	Findings:	1.5 UG/L
Sample Collected: Chemical:	25-JUL-13 1,4-DIOXANE	Findings:	7.26 UG/L

Sample Collected: Chemical:	27-AUG-13 TETRACHLOROETHYLENE	Findings:	6.36 UG/L
Sample Collected: Chemical:	27-AUG-13 1,1-DICHLOROETHYLENE	Findings:	0.55 UG/L
Sample Collected: Chemical:	27-AUG-13 TRICHLOROETHYLENE	Findings:	23. UG/L
Sample Collected: Chemical:	27-AUG-13 CIS-1,2-DICHLOROETHYLENE	Findings:	0.69 UG/L
Sample Collected: Chemical:	27-AUG-13 TOTAL TRIHALOMETHANES	Findings:	1.75 UG/L
Sample Collected: Chemical:	17-SEP-13 TETRACHLOROETHYLENE	Findings:	7.36 UG/L
Sample Collected: Chemical:	17-SEP-13 1,1-DICHLOROETHYLENE	Findings:	0.564 UG/L
Sample Collected: Chemical:	17-SEP-13 TRICHLOROETHYLENE	Findings:	26.5 UG/L
Sample Collected: Chemical:	17-SEP-13 CIS-1,2-DICHLOROETHYLENE	Findings:	0.725 UG/L
Sample Collected: Chemical:	17-SEP-13 TOTAL TRIHALOMETHANES	Findings:	2.07 UG/L
Sample Collected: Chemical:	20-FEB-14 TETRACHLOROETHYLENE	Findings:	. 5.52 UG/L
Sample Collected: Chemical:	20-FEB-14 1,1-DICHLOROETHYLENE	Findings:	. 0.529 UG/L
Sample Collected: Chemical:	20-FEB-14 TRICHLOROETHYLENE	Findings:	. 24.8 UG/L
Sample Collected: Chemical:	20-FEB-14 NITRATE (AS NO3)	Findings:	. 28.7 MG/L
Sample Collected: Chemical:	20-FEB-14 CIS-1,2-DICHLOROETHYLENE	Findings:	. 0.558 UG/L
Sample Collected: Chemical:	20-FEB-14 TOTAL TRIHALOMETHANES	Findings:	. 1.21 UG/L
Sample Collected: Chemical:	20-FEB-14 1,4-DIOXANE	Findings:	. 3.67 UG/L
Sample Collected: Chemical:	25-MAR-14 TETRACHLOROETHYLENE	Findings:	. 1.76 UG/L
Sample Collected: Chemical:	25-MAR-14 TRICHLOROETHYLENE	Findings:	. 13. UG/L
Sample Collected: Chemical:	25-MAR-14 TOTAL TRIHALOMETHANES	Findings:	. 0.751 UG/L
Sample Collected: Chemical:	29-MAY-14 TETRACHLOROETHYLENE	Findings:	. 4.52 UG/L
Sample Collected: Chemical:	29-MAY-14 TRICHLOROETHYLENE	Findings:	. 19.4 UG/L

Sample Collected: Chemical:	29-MAY-14 NITRATE (AS NO3)	Findings:	. 40.7 MG/L
Sample Collected: Chemical:	29-MAY-14 TOTAL TRIHALOMETHANES	Findings:	. 1.74 UG/L
Sample Collected: Chemical:	29-MAY-14 1,4-DIOXANE	Findings:	. 1.03 UG/L
Sample Collected: Chemical:	26-JUN-14 TETRACHLOROETHYLENE	Findings:	. 4.46 UG/L
Sample Collected: Chemical:	26-JUN-14 TRICHLOROETHYLENE	Findings:	. 19.1 UG/L
Sample Collected: Chemical:	26-JUN-14 TOTAL TRIHALOMETHANES	Findings:	. 1.75 UG/L
Sample Collected: Chemical:	17-JUL-14 TETRACHLOROETHYLENE	Findings:	. 3.76 UG/L
Sample Collected: Chemical:	17-JUL-14 TRICHLOROETHYLENE	Findings:	. 20. UG/L
Sample Collected: Chemical:	17-JUL-14 NITRATE (AS NO3)	Findings:	. 29.8 MG/L
Sample Collected: Chemical:	17-JUL-14 TOTAL TRIHALOMETHANES	Findings:	. 1.09 UG/L
Sample Collected: Chemical:	17-JUL-14 1,4-DIOXANE	Findings:	. 1.76 UG/L
Sample Collected: Chemical:	14-AUG-14 TETRACHLOROETHYLENE	Findings:	. 4.27 UG/L
Sample Collected: Chemical:	14-AUG-14 TRICHLOROETHYLENE	Findings:	. 19.3 UG/L
Sample Collected: Chemical:	14-AUG-14 TOTAL TRIHALOMETHANES	Findings:	. 0.917 UG/L
Sample Collected: Chemical:	16-SEP-14 TETRACHLOROETHYLENE	Findings:	. 4.26 UG/L
Sample Collected: Chemical:	16-SEP-14 TRICHLOROETHYLENE	Findings:	. 20.9 UG/L
Sample Collected: Chemical:	16-SEP-14 TOTAL TRIHALOMETHANES	Findings:	. 1.13 UG/L
Sample Collected: Chemical:	05-NOV-14 CHROMIUM, HEXAVALENT	Findings:	. 2.57 UG/L
Sample Collected: Chemical:	05-NOV-14 TETRACHLOROETHYLENE	Findings:	. 4.54 UG/L
Sample Collected: Chemical:	05-NOV-14 TRICHLOROETHYLENE	Findings:	. 29. UG/L
Sample Collected: Chemical:	05-NOV-14 TOTAL TRIHALOMETHANES	Findings:	. 1.85 UG/L
Sample Collected: Chemical:	16-JAN-15 TETRACHLOROETHYLENE	Findings:	. 3.07 UG/L

16-JAN-15 TRICHLOROETHYLENE	Findings:	. 22.5 UG/L
16-JAN-15 NITRATE (AS NO3)	Findings:	. 31.6 MG/L
16-JAN-15 TOTAL TRIHALOMETHANES	Findings:	. 1.77 UG/L
20-FEB-15 TETRACHLOROETHYLENE	Findings:	. 3.73 UG/L
20-FEB-15 TRICHLOROETHYLENE	Findings:	. 21.6 UG/L
20-FEB-15 TOTAL TRIHALOMETHANES	Findings:	. 1.75 UG/L
09-APR-15 TETRACHLOROETHYLENE	Findings:	. 5.45 UG/L
09-APR-15 TRICHLOROETHYLENE	Findings:	. 23.5 UG/L
09-APR-15 NITRATE (AS NO3)	Findings:	. 29.5 MG/L
09-APR-15 TOTAL TRIHALOMETHANES	Findings:	. 1.75 UG/L
09-APR-15 1,4-DIOXANE	Findings:	. 1.04 UG/L
05-MAY-15 TETRACHLOROETHYLENE	Findings:	. 6.42 UG/L
05-MAY-15 TRICHLOROETHYLENE	Findings:	. 24.8 UG/L
05-MAY-15 CIS-1,2-DICHLOROETHYLENE	Findings:	. 0.511 UG/L
05-MAY-15 TOTAL TRIHALOMETHANES	Findings:	. 1.96 UG/L
17-JAN-11 CHLOROFORM (THM)	Findings:	1.2 UG/L
17-JAN-11 TETRACHLOROETHYLENE	Findings:	3.21 UG/L
17-JAN-11 DICHLORODIFLUOROMETHANE (FR	Findings: REON 12)	2.21 UG/L
17-JAN-11 TRICHLOROETHYLENE	Findings:	35.1 UG/L
17-JAN-11 NITRATE (AS NO3)	Findings:	22.2 MG/L
17-JAN-11 CIS-1,2-DICHLOROETHYLENE	Findings:	0.905 UG/L
17-JAN-11 TOTAL TRIHALOMETHANES	Findings:	1.2 UG/L
	TRICHLOROETHYLENE 16-JAN-15 NITRATE (AS NO3) 16-JAN-15 TOTAL TRIHALOMETHANES 20-FEB-15 TETRACHLOROETHYLENE 20-FEB-15 TRICHLOROETHYLENE 20-FEB-15 TOTAL TRIHALOMETHANES 09-APR-15 TETRACHLOROETHYLENE 09-APR-15 TRICHLOROETHYLENE 09-APR-15 NITRATE (AS NO3) 09-APR-15 TOTAL TRIHALOMETHANES 09-APR-15 TOTAL TRIHALOMETHANES 09-APR-15 TOTAL TRIHALOMETHANES 09-APR-15 TOTAL TRIHALOMETHANES 09-APR-15 TCHLOROETHYLENE 05-MAY-15 TETRACHLOROETHYLENE 05-MAY-15 TRICHLOROETHYLENE 05-MAY-15 TOTAL TRIHALOMETHANES 17-JAN-11 CHLOROFORM (THM) 17-JAN-11 TETRACHLOROETHYLENE 17-JAN-11 TETRACHLOROETHYLENE 17-JAN-11 TRICHLOROETHYLENE 17-JAN-11 TRICHLOROETHYLENE 17-JAN-11 NITRATE (AS NO3) 17-JAN-11 NITRATE (AS NO3)	TRICHLOROETHYLENE 16-JAN-15 Findings: NITRATE (AS NO3) 16-JAN-15 Findings: TOTAL TRIHALOMETHANES 20-FEB-15 Findings: TETRACHLOROETHYLENE 20-FEB-15 Findings: TRICHLOROETHYLENE 20-FEB-15 Findings: TOTAL TRIHALOMETHANES 09-APR-15 Findings: TETRACHLOROETHYLENE 09-APR-15 Findings: TRICHLOROETHYLENE 09-APR-15 Findings: NITRATE (AS NO3) 09-APR-15 Findings: NITRATE (AS NO3) 09-APR-15 Findings: TOTAL TRIHALOMETHANES 09-APR-15 Findings: TOTAL TRIHALOMETHANES 09-APR-15 Findings: TETRACHLOROETHYLENE 05-MAY-15 Findings: TETRACHLOROETHYLENE 05-MAY-15 Findings: TETRACHLOROETHYLENE 05-MAY-15 Findings: TIRICHLOROETHYLENE 05-MAY-15 Findings: TOTAL TRIHALOMETHANES 17-JAN-11 Findings: TOTAL TRIHALOMETHANES 17-JAN-11 Findings: TETRACHLOROETHYLENE 17-JAN-11 Findings: TOTAL TRIHALOMETHANE (FREON 12) 17-JAN-11 Findings: TICHLORODIFLUOROMETHANE (FREON 12) 17-JAN-11 Findings: TRICHLOROETHYLENE 17-JAN-11 Findings: NITRATE (AS NO3) 17-JAN-11 Findings: NITRATE (AS NO3) 17-JAN-11 Findings: NITRATE (AS NO3) 17-JAN-11 Findings: NITRATE (AS NO3)

Sample Collected: 1.07 UG/L 10-FEB-11 Findings: Chemical: CHLOROFORM (THM) Sample Collected: 10-FEB-11 Findings: 2.92 UG/L Chemical: **TETRACHLOROETHYLENE** Sample Collected: 10-FEB-11 Findings: 2.44 UG/L DICHLORODIFLUOROMETHANE (FREON 12) Chemical: Sample Collected: 10-FEB-11 Findings: 32.3 UG/L Chemical: TRICHLOROETHYLENE Sample Collected: 10-FEB-11 Findings: 0.807 UG/L Chemical: CIS-1,2-DICHLOROETHYLENE Sample Collected: 10-FEB-11 Findings: 1.07 UG/L Chemical: TOTAL TRIHALOMETHANES Sample Collected: 25-APR-11 Findings: 2.21 UG/L Chemical: CHLOROFORM (THM) Sample Collected: 25-APR-11 Findings: 3.06 UG/L **TETRACHLOROETHYLENE** Chemical:

C21 SSW CA WELLS 641

1/2 - 1 Mile Lower

Water System Information:

Prime Station Code: 01N/15W-01Q04 S User ID: MET

FRDS Number: 1910067087 County: Los Angeles

District Number: 15 Station Type: WELL/AMBNT/MUN/INTAKE/SUPPLY

Water Type: Well/Groundwater Well Status: Active Raw Source Lat/Long: 341200.0 1182400.0 Precision: Undefined

Source Name: NORTH HOLLYWOOD WELL 26

System Number: 1910067

System Name: LOS ANGELES-CITY, DEPT. OF WATER & POWER

Organization That Operates System:

P.O. BOX 51111, ROOM 1420

LOS ANGELES, CA 90051

Pop Served: 3700000 Connections: 657422

Area Served: LOS ANGELES

Sample Collected: 17-JAN-11 Findings: 13. MG/L

Chemical: NITRATE (AS NO3)

Sample Collected: 25-APR-11 Findings: 3.5 UG/L

Chemical: VANADIUM

Sample Collected: 24-OCT-12 Findings: 3.4 UG/L

Chemical: VANADIUM

Sample Collected: 24-OCT-12 Findings: 0.876 UG/L

Chemical: TETRACHLOROETHYLENE

Sample Collected: 24-OCT-12 Findings: 2.02 UG/L Chemical: 1,1-DICHLOROETHYLENE

Sample Collected: 24-OCT-12 Findings: 4.36 UG/L

Chemical: TRICHLOROETHYLENE

Sample Collected: Chemical:	24-OCT-12 NITRATE (AS NO3)	Findings:	22.6 MG/L
Sample Collected: Chemical:	29-NOV-12 COLOR	Findings:	3. UNITS
Sample Collected: Chemical:	29-NOV-12 SPECIFIC CONDUCTANCE	Findings:	1260. US
Sample Collected: Chemical:	29-NOV-12 ALKALINITY (TOTAL) AS CACO3	Findings:	206. MG/L
Sample Collected: Chemical:	29-NOV-12 BICARBONATE ALKALINITY	Findings:	251. MG/L
Sample Collected: Chemical:	29-NOV-12 PHOSPHATE (AS PO4)	Findings:	0.135 UG/L
Sample Collected: Chemical:	29-NOV-12 TOTAL ORGANIC CARBON (TOC)	Findings:	0.379 MG/L
Sample Collected: Chemical:	29-NOV-12 HARDNESS (TOTAL) AS CACO3	Findings:	446. MG/L
Sample Collected: Chemical:	29-NOV-12 CALCIUM	Findings:	121. MG/L
Sample Collected: Chemical:	29-NOV-12 MAGNESIUM	Findings:	35. MG/L
Sample Collected: Chemical:	29-NOV-12 SODIUM	Findings:	87.4 MG/L
Sample Collected: Chemical:	29-NOV-12 POTASSIUM	Findings:	4.15 MG/L
Sample Collected: Chemical:	29-NOV-12 CHLORIDE	Findings:	48.6 MG/L
Sample Collected: Chemical:	29-NOV-12 FLUORIDE (F) (NATURAL-SOURCE)	Findings:	0.333 MG/L
Sample Collected: Chemical:	29-NOV-12 SILICA	Findings:	25. MG/L
Sample Collected: Chemical:	29-NOV-12 BORON	Findings:	248. UG/L
Sample Collected: Chemical:	29-NOV-12 VANADIUM	Findings:	3.4 UG/L
Sample Collected: Chemical:	29-NOV-12 SELENIUM	Findings:	15.5 UG/L
Sample Collected: Chemical:	29-NOV-12 URANIUM (PCI/L)	Findings:	4.02 PCI/L
Sample Collected: Chemical:	29-NOV-12 TETRACHLOROETHYLENE	Findings:	1.26 UG/L
Sample Collected: Chemical:	29-NOV-12 1,1-DICHLOROETHYLENE	Findings:	1.97 UG/L
Sample Collected: Chemical:	29-NOV-12 TRICHLOROETHYLENE	Findings:	4.98 UG/L

Sample Collected: 29-NOV-12 890. MG/L Findings: Chemical: TOTAL DISSOLVED SOLIDS Sample Collected: 29-NOV-12 Findings: 0.55 LANGELIER INDEX AT SOURCE TEMP. Chemical: Sample Collected: 29-NOV-12 Findings: 22.5 MG/L Chemical: NITRATE (AS NO3) Sample Collected: 29-NOV-12 Findings: 0.1 NTU Chemical: TURBIDITY, LABORATORY Sample Collected: 29-NOV-12 Findings: 0.268 MG/L Chemical: **BROMIDE** Sample Collected: 29-NOV-12 5090. UG/L Findings: NITRATE + NITRITE (AS N) Chemical: Sample Collected: 29-MAY-14 Findings: . 3.1 UG/L Chemical: **VANADIUM** 29-MAY-14 Sample Collected: Findings: . 33.7 MG/L Chemical: NITRATE (AS NO3) Sample Collected: Findings: . 0.742 UG/L 29-MAY-14 Chemical: TOTAL TRIHALOMETHANES Sample Collected: 17-JUL-14 Findings: . 21.2 MG/L Chemical: NITRATE (AS NO3) Sample Collected: 17-JUL-14 Findings: . 0.592 UG/L Chemical: TOTAL TRIHALOMETHANES Sample Collected: 05-NOV-14 Findings: . 1.19 UG/L Chemical: CHROMIUM, HEXAVALENT Sample Collected: 09-JAN-15 Findings: . 22.3 MG/L Chemical: NITRATE (AS NO3) Findings: Sample Collected: 21-APR-15 . 1.28 UG/L Chemical: **TETRACHLOROETHYLENE** Sample Collected: 21-APR-15 Findings: . 2.84 UG/L TRICHLOROETHYLENE Chemical: Sample Collected: 21-APR-15 Findings: . 19.3 MG/L Chemical: NITRATE (AS NO3) Sample Collected: 05-MAY-15 Findings: . 3.4 UG/L Chemical: **VANADIUM**

C22 SSW CA WELLS 638 1/2 - 1 Mile

Water System Information:

Lower

Prime Station Code: 01N/15W-01P04 S User ID: MET FRDS Number: 1910067086 County: Los Angeles

District Number: 15 Station Type: WELL/AMBNT/MUN/INTAKE/SUPPLY

Water Type: Well/Groundwater Well Status: Active Raw Source Lat/Long: 341200.0 1182400.0 Precision: Undefined

Source Name: NORTH HOLLYWOOD WELL 25

System Number: 1910067

Chemical:

System Name: LOS ANGELES-CITY, DEPT. OF WATER & POWER

Organization That Operates System:

P.O. BOX 51111, ROOM 1420

LOS ANGELES, CA 90051 Pop Served: 3700000 Connections: 657422 Area Served: LOS ANGELES Sample Collected: 15-SEP-11 Findings: 3.3 UG/L Chemical: **VANADIUM** Sample Collected: 15-SEP-11 Findings: 1.86 UG/L Chemical: 1,1-DICHLOROETHYLENE Sample Collected: 15-SEP-11 Findings: 2.35 UG/L Chemical: TRICHLOROETHYLENE Sample Collected: 15-SEP-11 Findings: 21.8 MG/L Chemical: NITRATE (AS NO3) Sample Collected: 28-NOV-11 Findings: 3.4 UG/L Chemical: VANADIUM Findings: Sample Collected: 19-APR-12 51.1 MG/L Chemical: **CHLORIDE** Sample Collected: 19-APR-12 Findings: 0.446 MG/L FLUORIDE (F) (NATURAL-SOURCE) Chemical: Sample Collected: 6.82 MG/L 19-APR-12 Findings: Chemical: NITRATE (AS NO3) Sample Collected: 1.95 UG/L 10-JUL-12 Findings: Chemical: 1,1-DICHLOROETHYLENE Sample Collected: 10-JUL-12 Findings: 1.96 UG/L Chemical: **TRICHLOROETHYLENE** Sample Collected: 19-SEP-12 Findings: 1.71 UG/L Chemical: 1,1-DICHLOROETHYLENE Sample Collected: 19-SEP-12 1.61 UG/L Findings: Chemical: TRICHLOROETHYLENE Sample Collected: 19-SEP-12 Findings: 21.8 MG/L Chemical: NITRATE (AS NO3) Sample Collected: 07-FEB-13 Findings: 3.1 UG/L Chemical: VANADIUM Sample Collected: 20-FEB-14 Findings: . 0.621 UG/L 1,1-DICHLOROETHYLENE Chemical: Sample Collected: 20-FEB-14 Findings: . 19. MG/L Chemical: NITRATE (AS NO3) Sample Collected: 25-MAR-14 Findings: . 3.1 UG/L Chemical: **VANADIUM** Sample Collected: 23-APR-14 Findings: .3. UNITS Chemical: **COLOR** Findings: Sample Collected: 23-APR-14 . 1330. US

SPECIFIC CONDUCTANCE

Sample Collected: Chemical:	23-APR-14 ALKALINITY (TOTAL) AS CACO3	Findings:	. 186. MG/L
Sample Collected: Chemical:	23-APR-14 BICARBONATE ALKALINITY	Findings:	. 227. MG/L
Sample Collected: Chemical:	23-APR-14 PHOSPHATE (AS PO4)	Findings:	. 0.147 UG/L
Sample Collected: Chemical:	23-APR-14 TOTAL ORGANIC CARBON (TOC)	Findings:	. 0.443 MG/L
Sample Collected: Chemical:	23-APR-14 HARDNESS (TOTAL) AS CACO3	Findings:	. 541. MG/L
Sample Collected: Chemical:	23-APR-14 CALCIUM	Findings:	. 149. MG/L
Sample Collected: Chemical:	23-APR-14 MAGNESIUM	Findings:	. 41.1 MG/L
Sample Collected: Chemical:	23-APR-14 SODIUM	Findings:	. 105. MG/L
Sample Collected: Chemical:	23-APR-14 POTASSIUM	Findings:	. 4.21 MG/L
Sample Collected: Chemical:	23-APR-14 CHLORIDE	Findings:	. 46.4 MG/L
Sample Collected: Chemical:	23-APR-14 FLUORIDE (F) (NATURAL-SOURCE)	Findings:	. 0.394 MG/L
Sample Collected: Chemical:	23-APR-14 SILICA	Findings:	. 26.6 MG/L
Sample Collected: Chemical:	23-APR-14 BORON	Findings:	. 264. UG/L
Sample Collected: Chemical:	23-APR-14 SELENIUM	Findings:	. 18.6 UG/L
Sample Collected: Chemical:	23-APR-14 URANIUM (PCI/L)	Findings:	. 3.35 PCI/L
Sample Collected: Chemical:	23-APR-14 TOTAL DISSOLVED SOLIDS	Findings:	. 971. MG/L
Sample Collected: Chemical:	23-APR-14 LANGELIER INDEX AT SOURCE TEM	Findings: MP.	. 0.44
Sample Collected: Chemical:	23-APR-14 NITRATE (AS NO3)	Findings:	. 19.9 MG/L
Sample Collected: Chemical:	23-APR-14 TURBIDITY, LABORATORY	Findings:	. 0.1 NTU
Sample Collected: Chemical:	23-APR-14 BROMIDE	Findings:	. 0.255 MG/L
Sample Collected: Chemical:	23-APR-14 NITRATE + NITRITE (AS N)	Findings:	. 4490. UG/L
Sample Collected: Chemical:	20-FEB-15 NITRATE (AS NO3)	Findings:	. 10.2 MG/L

Sample Collected: 20-FEB-15 Findings: . 0.729 UG/L

Chemical: TOTAL TRIHALOMETHANES

Sample Collected: 14-APR-15 Findings: . 3.2 UG/L

Chemical: VANADIUM

C23 SSW CA WELLS 639

1/2 - 1 Mile Lower

Water System Information:

Prime Station Code: 01N/15W-01Q02 S User ID: MET

FRDS Number: 1910067083 County: Los Angeles

District Number: 15 Station Type: WELL/AMBNT/MUN/INTAKE/SUPPLY

Water Type: Well/Groundwater Well Status: Active Raw Source Lat/Long: 341200.0 1182400.0 Precision: Undefined

Source Name: NORTH HOLLYWOOD WELL 22

System Number: 1910067

System Name: LOS ANGELES-CITY, DEPT. OF WATER & POWER

Organization That Operates System:

P.O. BOX 51111, ROOM 1420

LOS ANGELES, CA 90051

Pop Served: 3700000 Connections: 657422

Area Served: LOS ANGELES

Sample Collected: 17-JAN-11 Findings: 15.9 MG/L

Chemical: NITRATE (AS NO3)

Sample Collected: 19-APR-11 Findings: 183. MG/L

Chemical: ALKALINITY (TOTAL) AS CACO3

Sample Collected: 19-APR-11 Findings: 18.3 MG/L

Chemical: NITRATE (AS NO3)

Sample Collected: 14-JUN-11 Findings: 5. UNITS

Chemical: COLOR

Sample Collected: 14-JUN-11 Findings: 1530. US

Chemical: SPECIFIC CONDUCTANCE

Sample Collected: 14-JUN-11 Findings: 184. MG/L Chemical: ALKALINITY (TOTAL) AS CACO3

Sample Collected: 14-JUN-11 Findings: 224. MG/L Chemical: BICARBONATE ALKALINITY

Sample Collected: 14-JUN-11 Findings: 0.123 UG/L

Chemical: PHOSPHATE (AS PO4)

Sample Collected: 14-JUN-11 Findings: 0.506 MG/L

Chemical: TOTAL ORGANIC CARBON (TOC)

Sample Collected: 14-JUN-11 Findings: 646. MG/L

Chemical: HARDNESS (TOTAL) AS CACO3

Sample Collected: 14-JUN-11 Findings: 174. MG/L Chemical: CALCIUM

Sample Collected: 14-JUN-11 Findings: 51.4 MG/L

Chemical: MAGNESIUM

Sample Collected: Chemical:	14-JUN-11 SODIUM	Findings:	112. MG/L
Sample Collected: Chemical:	14-JUN-11 POTASSIUM	Findings:	4.73 MG/L
Sample Collected: Chemical:	14-JUN-11 CHLORIDE	Findings:	44.1 MG/L
Sample Collected: Chemical:	14-JUN-11 SULFATE	Findings:	586. MG/L
Sample Collected: Chemical:	14-JUN-11 FLUORIDE (F) (NATURAL-SOURCE)	Findings:	0.328 MG/L
Sample Collected: Chemical:	14-JUN-11 SILICA	Findings:	26.1 MG/L
Sample Collected: Chemical:	14-JUN-11 BORON	Findings:	269. UG/L
Sample Collected: Chemical:	14-JUN-11 SELENIUM	Findings:	25. UG/L
Sample Collected: Chemical:	14-JUN-11 URANIUM (PCI/L)	Findings:	3.95 PCI/L
Sample Collected: Chemical:	14-JUN-11 1,1-DICHLOROETHYLENE	Findings:	1.17 UG/L
Sample Collected: Chemical:	14-JUN-11 TRICHLOROETHYLENE	Findings:	1.73 UG/L
Sample Collected: Chemical:	14-JUN-11 TOTAL DISSOLVED SOLIDS	Findings:	1160. MG/L
Sample Collected:	14-JUN-11	Findings:	0.47
Chemical:	LANGELIER INDEX AT SOURCE TEN	/IP.	
Sample Collected: Chemical:	14-JUN-11 NITRATE (AS NO3)	IP. Findings:	17.2 MG/L
Sample Collected:	14-JUN-11		17.2 MG/L 0.4 NTU
Sample Collected: Chemical: Sample Collected:	14-JUN-11 NITRATE (AS NO3) 14-JUN-11	Findings:	
Sample Collected: Chemical: Sample Collected: Chemical: Sample Collected:	14-JUN-11 NITRATE (AS NO3) 14-JUN-11 TURBIDITY, LABORATORY 14-JUN-11	Findings:	0.4 NTU
Sample Collected: Chemical: Sample Collected: Chemical: Sample Collected: Chemical:	14-JUN-11 NITRATE (AS NO3) 14-JUN-11 TURBIDITY, LABORATORY 14-JUN-11 BROMIDE 14-JUN-11	Findings: Findings:	0.4 NTU 0.28 MG/L
Sample Collected: Chemical:	14-JUN-11 NITRATE (AS NO3) 14-JUN-11 TURBIDITY, LABORATORY 14-JUN-11 BROMIDE 14-JUN-11 NITRATE + NITRITE (AS N) 14-JUL-11	Findings: Findings: Findings:	0.4 NTU 0.28 MG/L 3890. UG/L
Sample Collected: Chemical:	14-JUN-11 NITRATE (AS NO3) 14-JUN-11 TURBIDITY, LABORATORY 14-JUN-11 BROMIDE 14-JUN-11 NITRATE + NITRITE (AS N) 14-JUL-11 NITRATE (AS NO3) 13-OCT-11	Findings: Findings: Findings: Findings:	0.4 NTU 0.28 MG/L 3890. UG/L 17.7 MG/L
Sample Collected: Chemical:	14-JUN-11 NITRATE (AS NO3) 14-JUN-11 TURBIDITY, LABORATORY 14-JUN-11 BROMIDE 14-JUN-11 NITRATE + NITRITE (AS N) 14-JUL-11 NITRATE (AS NO3) 13-OCT-11 NITRATE (AS NO3) 28-NOV-11	Findings: Findings: Findings: Findings: Findings: Findings:	0.4 NTU 0.28 MG/L 3890. UG/L 17.7 MG/L 15.8 MG/L

Sample Collected: Chemical:	30-JAN-12 NITRATE (AS NO3)	Findings:	20.5 MG/L
Sample Collected: Chemical:	10-MAY-12 NITRATE (AS NO3)	Findings:	23.2 MG/L
Sample Collected: Chemical:	23-MAY-12 1,2,3-TRICHLOROPROPANE	Findings:	1.e-002 UG/L
Sample Collected: Chemical:	23-MAY-12 1,2,3-TRICHLOROPROPANE	Findings:	9.e-003 UG/L
Sample Collected: Chemical:	21-JUN-12 TETRACHLOROETHYLENE	Findings:	1.38 UG/L
Sample Collected: Chemical:	21-JUN-12 1,1-DICHLOROETHYLENE	Findings:	6.58 UG/L
Sample Collected: Chemical:	21-JUN-12 TRICHLOROETHYLENE	Findings:	11.2 UG/L
Sample Collected: Chemical:	21-JUN-12 TOTAL TRIHALOMETHANES	Findings:	0.584 UG/L
Sample Collected: Chemical:	10-JUL-12 TETRACHLOROETHYLENE	Findings:	1.45 UG/L
Sample Collected: Chemical:	10-JUL-12 1,1-DICHLOROETHYLENE	Findings:	7.1 UG/L
Sample Collected: Chemical:	10-JUL-12 TRICHLOROETHYLENE	Findings:	12.1 UG/L
Sample Collected: Chemical:	10-JUL-12 NITRATE (AS NO3)	Findings:	40.3 MG/L
Sample Collected: Chemical:	10-JUL-12 1,2,3-TRICHLOROPROPANE	Findings:	1.1e-002 UG/L
Sample Collected: Chemical:	10-JUL-12 TOTAL TRIHALOMETHANES	Findings:	0.604 UG/L
Sample Collected: Chemical:	23-AUG-12 TETRACHLOROETHYLENE	Findings:	1.53 UG/L
Sample Collected: Chemical:	23-AUG-12 1,1-DICHLOROETHYLENE	Findings:	6.28 UG/L
Sample Collected: Chemical:	23-AUG-12 TRICHLOROETHYLENE	Findings:	12.3 UG/L
Sample Collected: Chemical:	23-AUG-12 TOTAL TRIHALOMETHANES	Findings:	0.603 UG/L
Sample Collected: Chemical:	19-SEP-12 TETRACHLOROETHYLENE	Findings:	1.28 UG/L
Sample Collected: Chemical:	19-SEP-12 1,1-DICHLOROETHYLENE	Findings:	5.92 UG/L
Sample Collected: Chemical:	19-SEP-12 TRICHLOROETHYLENE	Findings:	9.55 UG/L
Sample Collected: Chemical:	19-SEP-12 TOTAL TRIHALOMETHANES	Findings:	0.543 UG/L

Sample Collected: Chemical:	24-OCT-12 TETRACHLOROETHYLENE	Findings:	0.695 UG/L
Sample Collected: Chemical:	24-OCT-12 1,1-DICHLOROETHYLENE	Findings:	3.17 UG/L
Sample Collected: Chemical:	24-OCT-12 TRICHLOROETHYLENE	Findings:	5.22 UG/L
Sample Collected: Chemical:	24-OCT-12 NITRATE (AS NO3)	Findings:	36.5 MG/L
Sample Collected: Chemical:	24-OCT-12 1,2,3-TRICHLOROPROPANE	Findings:	7.e-003 UG/L
Sample Collected: Chemical:	29-NOV-12 TETRACHLOROETHYLENE	Findings:	0.696 UG/L
Sample Collected: Chemical:	29-NOV-12 1,1-DICHLOROETHYLENE	Findings:	3.31 UG/L
Sample Collected: Chemical:	29-NOV-12 TRICHLOROETHYLENE	Findings:	5.1 UG/L
Sample Collected: Chemical:	28-FEB-13 1,1-DICHLOROETHYLENE	Findings:	1.96 UG/L
Sample Collected: Chemical:	28-FEB-13 TRICHLOROETHYLENE	Findings:	2.94 UG/L
Sample Collected: Chemical:	18-MAR-13 1,1-DICHLOROETHYLENE	Findings:	1.71 UG/L
Sample Collected: Chemical:	18-MAR-13 TRICHLOROETHYLENE	Findings:	2.44 UG/L
Sample Collected: Chemical:	06-JUN-13 1,1-DICHLOROETHYLENE	Findings:	1.72 UG/L
Sample Collected: Chemical:	06-JUN-13 TRICHLOROETHYLENE	Findings:	2.36 UG/L
Sample Collected: Chemical:	11-JUL-13 1,1-DICHLOROETHYLENE	Findings:	1.46 UG/L
Sample Collected: Chemical:	11-JUL-13 TRICHLOROETHYLENE	Findings:	1.88 UG/L
Sample Collected: Chemical:	11-JUL-13 NITRATE (AS NO3)	Findings:	23.7 MG/L
Sample Collected: Chemical:	28-AUG-13 1,1-DICHLOROETHYLENE	Findings:	1.38 UG/L
Sample Collected: Chemical:	28-AUG-13 TRICHLOROETHYLENE	Findings:	1.53 UG/L
Sample Collected: Chemical:	17-SEP-13 1,1-DICHLOROETHYLENE	Findings:	1.37 UG/L
Sample Collected: Chemical:	17-SEP-13 TRICHLOROETHYLENE	Findings:	1.66 UG/L
Sample Collected: Chemical:	20-FEB-14 1,1-DICHLOROETHYLENE	Findings:	. 0.519 UG/L

Sample Collected: Chemical:	20-FEB-14 NITRATE (AS NO3)	Findings:	. 20.2 MG/L
Sample Collected: Chemical:	29-MAY-14 NITRATE (AS NO3)	Findings:	. 21.9 MG/L
Sample Collected: Chemical:	10-JUN-14 COLOR	Findings:	. 4. UNITS
Sample Collected: Chemical:	10-JUN-14 SPECIFIC CONDUCTANCE	Findings:	. 1200. US
Sample Collected: Chemical:	10-JUN-14 ALKALINITY (TOTAL) AS CACO3	Findings:	. 180. MG/L
Sample Collected: Chemical:	10-JUN-14 BICARBONATE ALKALINITY	Findings:	. 220. MG/L
Sample Collected: Chemical:	10-JUN-14 PHOSPHATE (AS PO4)	Findings:	. 0.129 UG/L
Sample Collected: Chemical:	10-JUN-14 TOTAL ORGANIC CARBON (TOC)	Findings:	. 0.43 MG/L
Sample Collected: Chemical:	10-JUN-14 HARDNESS (TOTAL) AS CACO3	Findings:	. 428. MG/L
Sample Collected: Chemical:	10-JUN-14 CALCIUM	Findings:	. 119. MG/L
Sample Collected: Chemical:	10-JUN-14 MAGNESIUM	Findings:	. 31.8 MG/L
Sample Collected: Chemical:	10-JUN-14 SODIUM	Findings:	. 88. MG/L
Sample Collected: Chemical:	10-JUN-14 POTASSIUM	Findings:	. 3.65 MG/L
Sample Collected: Chemical:	10-JUN-14 CHLORIDE	Findings:	. 44.9 MG/L
Sample Collected: Chemical:	10-JUN-14 FLUORIDE (F) (NATURAL-SOURCE)	Findings:	. 0.338 MG/L
Sample Collected: Chemical:	10-JUN-14 SILICA	Findings:	. 24.5 MG/L
Sample Collected: Chemical:	10-JUN-14 BORON	Findings:	. 213. UG/L
Sample Collected: Chemical:	10-JUN-14 SELENIUM	Findings:	. 17.6 UG/L
Sample Collected: Chemical:	10-JUN-14 URANIUM (PCI/L)	Findings:	. 3.28 PCI/L
Sample Collected: Chemical:	10-JUN-14 TOTAL DISSOLVED SOLIDS	Findings:	. 858. MG/L
Sample Collected: Chemical:	10-JUN-14 LANGELIER INDEX AT SOURCE TEM	Findings: MP.	. 0.39
Sample Collected: Chemical:	10-JUN-14 NITRATE (AS NO3)	Findings:	. 20.7 MG/L

Sample Collected: Chemical:	10-JUN-14 TURBIDITY, LABORATORY	Findings:	. 0.15 NTU
Sample Collected: Chemical:	10-JUN-14 BROMIDE	Findings:	. 0.234 MG/L
Sample Collected: Chemical:	10-JUN-14 NITRATE + NITRITE (AS N)	Findings:	. 4680. UG/L
Sample Collected: Chemical:	17-JUL-14 NITRATE (AS NO3)	Findings:	. 20.5 MG/L
Sample Collected: Chemical:	14-AUG-14 1,1-DICHLOROETHYLENE	Findings:	. 0.685 UG/L
Sample Collected: Chemical:	14-AUG-14 TRICHLOROETHYLENE	Findings:	. 0.613 UG/L
Sample Collected: Chemical:	12-SEP-14 1,1-DICHLOROETHYLENE	Findings:	. 0.718 UG/L
Sample Collected: Chemical:	12-SEP-14 TRICHLOROETHYLENE	Findings:	. 0.636 UG/L
Sample Collected: Chemical:	05-NOV-14 CHROMIUM, HEXAVALENT	Findings:	. 1.32 UG/L
Sample Collected: Chemical:	18-DEC-14 1,1-DICHLOROETHYLENE	Findings:	. 0.767 UG/L
Sample Collected: Chemical:	18-DEC-14 TRICHLOROETHYLENE	Findings:	. 0.55 UG/L
Sample Collected: Chemical:	09-JAN-15 1,1-DICHLOROETHYLENE	Findings:	. 0.818 UG/L
Sample Collected: Chemical:	09-JAN-15 TRICHLOROETHYLENE	Findings:	. 0.64 UG/L
Sample Collected: Chemical:	09-JAN-15 NITRATE (AS NO3)	Findings:	. 23. MG/L
Sample Collected: Chemical:	03-FEB-15 1,1-DICHLOROETHYLENE	Findings:	. 2.24 UG/L
Sample Collected: Chemical:	03-FEB-15 TRICHLOROETHYLENE	Findings:	. 2.28 UG/L
Sample Collected: Chemical:	03-APR-15 TETRACHLOROETHYLENE	Findings:	. 0.618 UG/L
Sample Collected: Chemical:	03-APR-15 1,1-DICHLOROETHYLENE	Findings:	. 3.12 UG/L
Sample Collected: Chemical:	03-APR-15 TRICHLOROETHYLENE	Findings:	. 4.14 UG/L
Sample Collected: Chemical:	03-APR-15 NITRATE (AS NO3)	Findings:	. 25.7 MG/L
Sample Collected: Chemical:	14-MAY-15 TETRACHLOROETHYLENE	Findings:	. 0.58 UG/L
Sample Collected: Chemical:	14-MAY-15 1,1-DICHLOROETHYLENE	Findings:	. 2.96 UG/L

Sample Collected: . 3.97 UG/L 14-MAY-15 Findings:

Chemical: **TRICHLOROETHYLENE**

24 SSE **CA WELLS** 530 1/2 - 1 Mile

Lower

Water System Information:

Prime Station Code: 01N/14W-06F03 S User ID: MET

FRDS Number: 1910067061 County: Los Angeles

District Number: 15 Station Type: WELL/AMBNT/MUN/INTAKE

Water Type: Well/Groundwater Well Status: Active Raw

Precision: 1,000 Feet (10 Seconds) Source Lat/Long: 341200.0 1182330.0

NORTH HOLLYWOOD AERATION WELL 01 Source Name:

System Number: 1910067

LOS ANGELES-CITY, DEPT. OF WATER & POWER System Name:

Organization That Operates System:

P.O. BOX 51111, ROOM 1420 LOS ANGELES, CA 90051

Pop Served: 3700000 Connections: 657422

LOS ANGELES Area Served:

SW **CA WELLS** 642

D25

1/2 - 1 Mile

Lower

Water System Information:

Prime Station Code: 01N/15W-02M01 S User ID: MET

FRDS Number: 1910067104 County: Los Angeles

WELL/AMBNT/MUN/INTAKE District Number: 15 Station Type:

Water Type: Well/Groundwater Well Status: Active Raw

Source Lat/Long: 341200.0 1182430.0 1,000 Feet (10 Seconds) Precision:

NORTH HOLLYWOOD WELL 43-A Source Name:

System Number: 1910067

LOS ANGELES-CITY, DEPT. OF WATER & POWER System Name:

Organization That Operates System:

P.O. BOX 51111, ROOM 1420 LOS ANGELES, CA 90051

Pop Served: 3700000 Connections: 657422

Area Served: LOS ANGELES

Sample Collected: 23-AUG-12 Findings: 2.05 UG/L

Chemical: **TETRACHLOROETHYLENE**

Sample Collected: 23-AUG-12 Findings: 1.59 UG/L

Chemical: 1,1-DICHLOROETHYLENE

Sample Collected: 23-AUG-12 Findings: 4.75 UG/L

Chemical: **TRICHLOROETHYLENE**

26-SEP-12 Sample Collected: Findings: 3. UNITS

Chemical: **COLOR**

Sample Collected: Chemical:	26-SEP-12 SPECIFIC CONDUCTANCE	Findings:	1210. US
Sample Collected: Chemical:	26-SEP-12 ALKALINITY (TOTAL) AS CACO3	Findings:	212. MG/L
Sample Collected: Chemical:	26-SEP-12 BICARBONATE ALKALINITY	Findings:	259. MG/L
Sample Collected: Chemical:	26-SEP-12 PHOSPHATE (AS PO4)	Findings:	0.141 UG/L
Sample Collected: Chemical:	26-SEP-12 TOTAL ORGANIC CARBON (TOC)	Findings:	0.33 MG/L
Sample Collected: Chemical:	26-SEP-12 HARDNESS (TOTAL) AS CACO3	Findings:	432. MG/L
Sample Collected: Chemical:	26-SEP-12 CALCIUM	Findings:	116. MG/L
Sample Collected: Chemical:	26-SEP-12 MAGNESIUM	Findings:	34.6 MG/L
Sample Collected: Chemical:	26-SEP-12 SODIUM	Findings:	89.8 MG/L
Sample Collected: Chemical:	26-SEP-12 POTASSIUM	Findings:	4.87 MG/L
Sample Collected: Chemical:	26-SEP-12 CHLORIDE	Findings:	45.8 MG/L
Sample Collected: Chemical:	26-SEP-12 FLUORIDE (F) (NATURAL-SOURCE)	Findings:	0.381 MG/L
Sample Collected: Chemical:	26-SEP-12 SILICA	Findings:	26.4 MG/L
Sample Collected: Chemical:	26-SEP-12 BORON	Findings:	247. UG/L
Sample Collected: Chemical:	26-SEP-12 VANADIUM	Findings:	4. UG/L
Sample Collected: Chemical:	26-SEP-12 SELENIUM	Findings:	12.8 UG/L
Sample Collected: Chemical:	26-SEP-12 URANIUM (PCI/L)	Findings:	3.35 PCI/L
Sample Collected: Chemical:	26-SEP-12 TETRACHLOROETHYLENE	Findings:	2.15 UG/L
Sample Collected: Chemical:	26-SEP-12 1,1-DICHLOROETHYLENE	Findings:	1.96 UG/L
Sample Collected: Chemical:	26-SEP-12 FOAMING AGENTS (MBAS)	Findings:	5.e-002 MG/L
Sample Collected: Chemical:	26-SEP-12 TRICHLOROETHYLENE	Findings:	5.46 UG/L
Sample Collected: Chemical:	26-SEP-12 TOTAL DISSOLVED SOLIDS	Findings:	814. MG/L

28. MG/L 4.4 UG/L 7.13 MG/L
7.13 MG/L
6.6 MG/L
1.05 UG/L
0.646 UG/L
1.5 UG/L
0.2 NTU
0.237 MG/L
6330. UG/L
2.74 UG/L
1.15 UG/L
4.81 UG/L
19.8 MG/L
8.15 UG/L
1.69 UG/L
10.4 UG/L
23.2 MG/L
0.937 UG/L
3.93 UG/L
1.48 UG/L

Sample Collected: Chemical:	28-FEB-13 TRICHLOROETHYLENE	Findings:	7.72 UG/L
Sample Collected: Chemical:	19-MAR-13 TETRACHLOROETHYLENE	Findings:	2.49 UG/L
Sample Collected: Chemical:	19-MAR-13 1,1-DICHLOROETHYLENE	Findings:	1.54 UG/L
Sample Collected: Chemical:	19-MAR-13 TRICHLOROETHYLENE	Findings:	6.37 UG/L
Sample Collected: Chemical:	19-MAR-13 TOTAL TRIHALOMETHANES	Findings:	0.578 UG/L
Sample Collected: Chemical:	23-MAY-13 TETRACHLOROETHYLENE	Findings:	0.652 UG/L
Sample Collected: Chemical:	23-MAY-13 TRICHLOROETHYLENE	Findings:	1.32 UG/L
Sample Collected: Chemical:	23-MAY-13 NITRATE (AS NO3)	Findings:	15.8 MG/L
Sample Collected: Chemical:	11-JUN-13 TETRACHLOROETHYLENE	Findings:	2.46 UG/L
Sample Collected: Chemical:	11-JUN-13 1,1-DICHLOROETHYLENE	Findings:	0.811 UG/L
Sample Collected: Chemical:	11-JUN-13 TRICHLOROETHYLENE	Findings:	5.34 UG/L
Sample Collected: Chemical:	11-JUN-13 TOTAL TRIHALOMETHANES	Findings:	0.563 UG/L
Sample Collected: Chemical:	27-AUG-13 TETRACHLOROETHYLENE	Findings:	5.38 UG/L
Sample Collected: Chemical:	27-AUG-13 1,1-DICHLOROETHYLENE	Findings:	0.89 UG/L
Sample Collected: Chemical:	27-AUG-13 TRICHLOROETHYLENE	Findings:	14.1 UG/L
Sample Collected: Chemical:	27-AUG-13 TOTAL TRIHALOMETHANES	Findings:	1.17 UG/L
Sample Collected: Chemical:	10-SEP-13 VANADIUM	Findings:	3.5 UG/L
Sample Collected: Chemical:	10-SEP-13 TETRACHLOROETHYLENE	Findings:	3.83 UG/L
Sample Collected: Chemical:	10-SEP-13 1,1-DICHLOROETHYLENE	Findings:	0.581 UG/L
Sample Collected: Chemical:	10-SEP-13 TRICHLOROETHYLENE	Findings:	11.7 UG/L
Sample Collected: Chemical:	10-SEP-13 TOTAL TRIHALOMETHANES	Findings:	1.07 UG/L
Sample Collected: Chemical:	10-OCT-13 TETRACHLOROETHYLENE	Findings:	4.12 UG/L

Sample Collected: Chemical:	10-OCT-13 1,1-DICHLOROETHYLENE	Findings:	0.796 UG/L
Sample Collected: Chemical:	10-OCT-13 TRICHLOROETHYLENE	Findings:	11.2 UG/L
Sample Collected: Chemical:	10-OCT-13 TOTAL TRIHALOMETHANES	Findings:	1.24 UG/L
Sample Collected: Chemical:	11-DEC-13 TETRACHLOROETHYLENE	Findings:	0.527 UG/L
Sample Collected: Chemical:	11-DEC-13 TRICHLOROETHYLENE	Findings:	1.14 UG/L
Sample Collected: Chemical:	11-DEC-13 NITRATE (AS NO3)	Findings:	19.2 MG/L
Sample Collected: Chemical:	25-FEB-14 TRICHLOROETHYLENE	Findings:	. 0.58 UG/L
Sample Collected: Chemical:	22-AUG-14 VANADIUM	Findings:	. 3.1 UG/L
Sample Collected: Chemical:	22-AUG-14 TETRACHLOROETHYLENE	Findings:	. 4.74 UG/L
Sample Collected: Chemical:	22-AUG-14 TRICHLOROETHYLENE	Findings:	. 9.68 UG/L
Sample Collected: Chemical:	22-AUG-14 TOTAL TRIHALOMETHANES	Findings:	. 0.704 UG/L
Sample Collected: Chemical:	05-SEP-14 TETRACHLOROETHYLENE	Findings:	. 5.34 UG/L
Sample Collected: Chemical:	05-SEP-14 1,1-DICHLOROETHYLENE	Findings:	. 1.32 UG/L
Sample Collected: Chemical:	05-SEP-14 TRICHLOROETHYLENE	Findings:	. 10.1 UG/L
Sample Collected: Chemical:	05-SEP-14 TOTAL TRIHALOMETHANES	Findings:	. 0.564 UG/L
Sample Collected: Chemical:	05-NOV-14 CHROMIUM, HEXAVALENT	Findings:	. 1.97 UG/L
Sample Collected: Chemical:	05-NOV-14 TETRACHLOROETHYLENE	Findings:	. 5.98 UG/L
Sample Collected: Chemical:	05-NOV-14 1,1-DICHLOROETHYLENE	Findings:	. 1.21 UG/L
Sample Collected: Chemical:	05-NOV-14 TRICHLOROETHYLENE	Findings:	. 12.1 UG/L
Sample Collected: Chemical:	05-NOV-14 TOTAL TRIHALOMETHANES	Findings:	. 0.646 UG/L
Sample Collected: Chemical:	23-DEC-14 TETRACHLOROETHYLENE	Findings:	. 7.87 UG/L
Sample Collected: Chemical:	23-DEC-14 1,1-DICHLOROETHYLENE	Findings:	. 1.84 UG/L

Sample Collected: 23-DEC-14 Findings: . 18.8 UG/L

Chemical: TRICHLOROETHYLENE

Sample Collected: 23-DEC-14 Findings: . 29.5 MG/L

Chemical: NITRATE (AS NO3)

Sample Collected: 23-DEC-14 Findings: . 0.558 UG/L

Chemical: CIS-1,2-DICHLOROETHYLENE

Sample Collected: 23-DEC-14 Findings: . 0.816 UG/L

Chemical: TOTAL TRIHALOMETHANES

D26 SW CA WELLS 643

1/2 - 1 Mile Lower

Water System Information:

Prime Station Code: 01N/15W-02M02 S User ID: MET FRDS Number: 1910067105 County: Los Angeles

District Number: 15 County: Los Angeles

Station Type: WELL/AMBNT/MUN/INTAKE

Water Type: Well/Groundwater Well Status: Active Raw

Source Lat/Long: 341200.0 1182430.0 Precision: 1,000 Feet (10 Seconds)

Source Name: NORTH HOLLYWOOD WELL 44

System Number: 1910067

System Name: LOS ANGELES-CITY, DEPT. OF WATER & POWER

Organization That Operates System:

P.O. BOX 51111, ROOM 1420 LOS ANGELES, CA 90051

Pop Served: 3700000 Connections: 657422
Area Served: LOS ANGELES

Area Served: LOS ANGELES
Sample Collected: 24-APR-12 Findings: 12. UNITS
Chemical: COLOR

Sample Collected: 24-APR-12 Findings: 1240. US

Chemical: SPECIFIC CONDUCTANCE

Sample Collected: 24-APR-12 Findings: 194. MG/L

Chemical: ALKALINITY (TOTAL) AS CACO3

Sample Collected: 24-APR-12 Findings: 237. MG/L Chemical: BICARBONATE ALKALINITY

Sample Collected: 24-APR-12 Findings: 0.132 UG/L

Chemical: PHOSPHATE (AS PO4)

Sample Collected: 24-APR-12 Findings: 364. MG/L

Chemical: HARDNESS (TOTAL) AS CACO3

Sample Collected: 24-APR-12 Findings: 97. MG/L Chemical: CALCIUM

Sample Collected: 24-APR-12 Findings: 29.6 MG/L

Chemical: MAGNESIUM

Sample Collected: 24-APR-12 Findings: 119. MG/L Chemical: SODIUM

Sample Collected: 24-APR-12 Findings: 5.74 MG/L

Chemical: POTASSIUM

Sample Collected: Chemical:	24-APR-12 CHLORIDE	Findings:	70. MG/L
Sample Collected: Chemical:	24-APR-12 FLUORIDE (F) (NATURAL-SOURCE)	Findings:	0.434 MG/L
Sample Collected: Chemical:	24-APR-12 SILICA	Findings:	23.4 MG/L
Sample Collected: Chemical:	24-APR-12 BORON	Findings:	416. UG/L
Sample Collected: Chemical:	24-APR-12 IRON	Findings:	902. UG/L
Sample Collected: Chemical:	24-APR-12 VANADIUM	Findings:	6.5 UG/L
Sample Collected: Chemical:	24-APR-12 ALUMINUM	Findings:	53.6 UG/L
Sample Collected: Chemical:	24-APR-12 SELENIUM	Findings:	5.5 UG/L
Sample Collected: Chemical:	24-APR-12 URANIUM (PCI/L)	Findings:	2.55 PCI/L
Sample Collected: Chemical:	24-APR-12 TOTAL DISSOLVED SOLIDS	Findings:	825. MG/L
Sample Collected: Chemical:	24-APR-12 LANGELIER INDEX AT SOURCE TEM	Findings: //P.	0.39
Sample Collected: Chemical:	24-APR-12 NITRATE (AS NO3)	Findings:	4.92 MG/L
Sample Collected: Chemical:	24-APR-12 TURBIDITY, LABORATORY	Findings:	3.4 NTU
Sample Collected: Chemical:	24-APR-12 BROMIDE	Findings:	0.353 MG/L
Sample Collected: Chemical:	24-APR-12 NITRATE + NITRITE (AS N)	Findings:	1110. UG/L
Sample Collected: Chemical:	21-JUN-12 IRON	Findings:	532. UG/L
Sample Collected: Chemical:	10-JUL-12 IRON	Findings:	292. UG/L
Sample Collected: Chemical:	23-AUG-12 IRON	Findings:	275. UG/L
Sample Collected: Chemical:	18-SEP-12 IRON	Findings:	371. UG/L
Sample Collected: Chemical:	07-FEB-13 TRICHLOROETHYLENE	Findings:	0.625 UG/L
Sample Collected: Chemical:	07-FEB-13 NITRATE (AS NO3)	Findings:	9.35 MG/L
Sample Collected: Chemical:	23-MAY-13 VANADIUM	Findings:	4.6 UG/L

Sample Collected: Chemical:	23-MAY-13 TETRACHLOROETHYLENE	Findings:	0.506 UG/L
Sample Collected: Chemical:	23-MAY-13 TRICHLOROETHYLENE	Findings:	1. UG/L
Sample Collected: Chemical:	23-MAY-13 NITRATE (AS NO3)	Findings:	9.04 MG/L
Sample Collected: Chemical:	29-MAY-14 VANADIUM	Findings:	. 4.2 UG/L
Sample Collected: Chemical:	29-MAY-14 TRICHLOROETHYLENE	Findings:	. 1.91 UG/L
Sample Collected: Chemical:	29-MAY-14 NITRATE (AS NO3)	Findings:	. 12. MG/L
Sample Collected: Chemical:	05-NOV-14 CHROMIUM, HEXAVALENT	Findings:	. 1.29 UG/L
Sample Collected: Chemical:	29-JAN-15 IRON	Findings:	. 153. UG/L
Sample Collected: Chemical:	08-APR-15 COLOR	Findings:	.5. UNITS
Sample Collected: Chemical:	08-APR-15 SPECIFIC CONDUCTANCE	Findings:	. 1120. US
Sample Collected: Chemical:	08-APR-15 ALKALINITY (TOTAL) AS CACO3	Findings:	. 180. MG/L
Sample Collected: Chemical:	08-APR-15 BICARBONATE ALKALINITY	Findings:	. 220. MG/L
Sample Collected: Chemical:	08-APR-15 PHOSPHATE (AS PO4)	Findings:	. 0.117 UG/L
Sample Collected: Chemical:	08-APR-15 HARDNESS (TOTAL) AS CACO3	Findings:	. 359. MG/L
Sample Collected: Chemical:	08-APR-15 CALCIUM	Findings:	. 96.9 MG/L
Sample Collected: Chemical:	08-APR-15 MAGNESIUM	Findings:	. 28.4 MG/L
Sample Collected: Chemical:	08-APR-15 SODIUM	Findings:	. 107. MG/L
Sample Collected: Chemical:	08-APR-15 POTASSIUM	Findings:	. 5.35 MG/L
Sample Collected: Chemical:	08-APR-15 CHLORIDE	Findings:	. 53.9 MG/L
Sample Collected: Chemical:	08-APR-15 FLUORIDE (F) (NATURAL-SOURCE)	Findings:	. 0.415 MG/L
Sample Collected: Chemical:	08-APR-15 SILICA	Findings:	. 25.6 MG/L
Sample Collected: Chemical:	08-APR-15 BORON	Findings:	. 371. UG/L

Sample Collected: 08-APR-15 Findings: . 129. UG/L Chemical: **IRON** Sample Collected: 08-APR-15 Findings: . 5.1 UG/L Chemical: **VANADIUM** Sample Collected: 08-APR-15 Findings: . 6. UG/L Chemical: **SELENIUM** Sample Collected: 08-APR-15 Findings: . 2.08 PCI/L Chemical: URANIUM (PCI/L) Sample Collected: 08-APR-15 Findings: . 785. MG/L Chemical: TOTAL DISSOLVED SOLIDS Sample Collected: 08-APR-15 Findings: . 0.42 LANGELIER INDEX AT SOURCE TEMP. Chemical: Sample Collected: 08-APR-15 Findings: . 4.65 MG/L Chemical: NITRATE (AS NO3) Sample Collected: 08-APR-15 Findings: . 0.95 NTU TURBIDITY, LABORATORY Chemical: Sample Collected: 08-APR-15 Findings: . 0.284 MG/L Chemical: **BROMIDE** Sample Collected: 08-APR-15 Findings: . 1050. UG/L Chemical: NITRATE + NITRITE (AS N) Sample Collected: 16-APR-15 Findings: . 1.17 UG/L Chemical: CHROMIUM, HEXAVALENT Sample Collected: 05-MAY-15 Findings: . 5.1 UG/L VANADIUM Chemical: Sample Collected: 05-MAY-15 Findings: . 4.83 MG/L Chemical: NITRATE (AS NO3)

D27 SW CA WELLS 644 1/2 - 1 Mile

Water System Information:

Lower

Prime Station Code: 01N/15W-02M03 S User ID: MET FRDS Number: 1910067106 County: Los Angeles

District Number: 15 Station Type: WELL/AMBNT/MUN/INTAKE

Water Type: Well/Groundwater Well Status: Active Raw

Source Lat/Long: 341200.0 1182430.0 Precision: 1,000 Feet (10 Seconds)

Source Name: NORTH HOLLYWOOD WELL 45

System Number: 1910067

System Name: LOS ANGELES-CITY, DEPT. OF WATER & POWER

Organization That Operates System:

P.O. BOX 51111, ROOM 1420 LOS ANGELES, CA 90051

Pop Served: 3700000 Connections:

Area Served: LOS ANGELES

Sample Collected: 24-OCT-12 Findings: 1.15 UG/L

Chemical: TRICHLOROETHYLENE

657422

Sample Collected: Chemical:	28-FEB-13 VANADIUM	Findings:	4. UG/L
Sample Collected: Chemical:	23-MAY-13 NITRATE (AS NO3)	Findings:	8.15 MG/L
Sample Collected: Chemical:	25-JUL-13 TETRACHLOROETHYLENE	Findings:	0.94 UG/L
Sample Collected: Chemical:	25-JUL-13 TRICHLOROETHYLENE	Findings:	1.69 UG/L
Sample Collected: Chemical:	10-SEP-13 COLOR	Findings:	3. UNITS
Sample Collected: Chemical:	10-SEP-13 SPECIFIC CONDUCTANCE	Findings:	1140. US
Sample Collected: Chemical:	10-SEP-13 ALKALINITY (TOTAL) AS CACO3	Findings:	206. MG/L
Sample Collected: Chemical:	10-SEP-13 BICARBONATE ALKALINITY	Findings:	251. MG/L
Sample Collected: Chemical:	10-SEP-13 PHOSPHATE (AS PO4)	Findings:	0.132 UG/L
Sample Collected: Chemical:	10-SEP-13 TOTAL ORGANIC CARBON (TOC)	Findings:	0.516 MG/L
Sample Collected: Chemical:	10-SEP-13 HARDNESS (TOTAL) AS CACO3	Findings:	511. MG/L
Sample Collected: Chemical:	10-SEP-13 CALCIUM	Findings:	150. MG/L
Sample Collected: Chemical:	10-SEP-13 MAGNESIUM	Findings:	33.2 MG/L
Sample Collected: Chemical:	10-SEP-13 SODIUM	Findings:	65.5 MG/L
Sample Collected: Chemical:	10-SEP-13 POTASSIUM	Findings:	5.02 MG/L
Sample Collected: Chemical:	10-SEP-13 CHLORIDE	Findings:	39.7 MG/L
Sample Collected: Chemical:	10-SEP-13 FLUORIDE (F) (NATURAL-SOURCE)	Findings:	0.311 MG/L
Sample Collected: Chemical:	10-SEP-13 SILICA	Findings:	28.4 MG/L
Sample Collected: Chemical:	10-SEP-13 BORON	Findings:	226. UG/L
Sample Collected: Chemical:	10-SEP-13 VANADIUM	Findings:	3.9 UG/L
Sample Collected: Chemical:	10-SEP-13 SELENIUM	Findings:	8.5 UG/L
Sample Collected: Chemical:	10-SEP-13 URANIUM (PCI/L)	Findings:	3.75 PCI/L

Sample Collected: Chemical:	10-SEP-13 TOTAL DISSOLVED SOLIDS	Findings:	795. MG/L
Sample Collected: Chemical:	10-SEP-13 LANGELIER INDEX AT SOURCE TEM	Findings: MP.	0.46
Sample Collected: Chemical:	10-SEP-13 NITRATE (AS NO3)	Findings:	13. MG/L
Sample Collected: Chemical:	10-SEP-13 TURBIDITY, LABORATORY	Findings:	0.1 NTU
Sample Collected: Chemical:	10-SEP-13 BROMIDE	Findings:	0.248 MG/L
Sample Collected: Chemical:	10-SEP-13 NITRATE + NITRITE (AS N)	Findings:	2940. UG/L
Sample Collected: Chemical:	10-OCT-13 GROSS ALPHA COUNTING ERROR	Findings:	1.21 PCI/L
Sample Collected: Chemical:	10-OCT-13 URANIUM (PCI/L)	Findings:	3.82 PCI/L
Sample Collected: Chemical:	10-OCT-13 TETRACHLOROETHYLENE	Findings:	1.43 UG/L
Sample Collected: Chemical:	10-OCT-13 TRICHLOROETHYLENE	Findings:	3.06 UG/L
Sample Collected: Chemical:	25-FEB-14 VANADIUM	Findings:	. 4.9 UG/L
Sample Collected: Chemical:	29-MAY-14 TETRACHLOROETHYLENE	Findings:	. 1.08 UG/L
Sample Collected: Chemical:	29-MAY-14 TRICHLOROETHYLENE	Findings:	. 4.11 UG/L
Sample Collected: Chemical:	29-MAY-14 NITRATE (AS NO3)	Findings:	. 12. MG/L
Sample Collected: Chemical:	11-JUL-14 TETRACHLOROETHYLENE	Findings:	. 1.64 UG/L
Sample Collected: Chemical:	11-JUL-14 TRICHLOROETHYLENE	Findings:	. 4.66 UG/L
Sample Collected: Chemical:	05-NOV-14 CHROMIUM, HEXAVALENT	Findings:	. 2.47 UG/L
Sample Collected: Chemical:	20-FEB-15 VANADIUM	Findings:	. 4. UG/L
Sample Collected: Chemical:	05-MAY-15 NITRATE (AS NO3)	Findings:	. 8.24 MG/L
Sample Collected: Chemical:	12-MAY-11 NITRATE (AS NO3)	Findings:	7.62 MG/L
Sample Collected: Chemical:	24-JUN-11 NITRATE (AS NO3)	Findings:	7.27 MG/L
Sample Collected: Chemical:	28-NOV-11 VANADIUM	Findings:	4.5 UG/L

Sample Collected: 10-JUL-12 Findings: 0.708 UG/L

Chemical: TRICHLOROETHYLENE

Sample Collected: 24-OCT-12 Findings: 0.504 UG/L

Chemical: TETRACHLOROETHYLENE

AREA RADON INFORMATION

State Database: CA Radon

Radon Test Results

Zipcode	Num Tests	> 4 pCi/L
91605	56	1

Federal EPA Radon Zone for LOS ANGELES County: 2

Note: Zone 1 indoor average level > 4 pCi/L.

: Zone 2 indoor average level >= 2 pCi/L and <= 4 pCi/L.

: Zone 3 indoor average level < 2 pCi/L.

Federal Area Radon Information for LOS ANGELES COUNTY, CA

Number of sites tested: 63

Area	Average Activity	% <4 pCi/L	% 4-20 pCi/L	% >20 pCi/L
Living Area - 1st Floor Living Area - 2nd Floor	0.711 pCi/L Not Reported	98% Not Reported	2% Not Reported	0% Not Reported
Basement	0.933 pCi/L	100%	0%	0%

PHYSICAL SETTING SOURCE RECORDS SEARCHED

TOPOGRAPHIC INFORMATION

USGS 7.5' Digital Elevation Model (DEM)

Source: United States Geologic Survey

EDR acquired the USGS 7.5' Digital Elevation Model in 2002 and updated it in 2006. The 7.5 minute DEM corresponds to the USGS 1:24,000- and 1:25,000-scale topographic quadrangle maps. The DEM provides elevation data with consistent elevation units and projection.

Current USGS 7.5 Minute Topographic Map Source: U.S. Geological Survey

HYDROLOGIC INFORMATION

Flood Zone Data: This data, available in select counties across the country, was obtained by EDR in 2003 & 2011 from the Federal Emergency Management Agency (FEMA). Data depicts 100-year and 500-year flood zones as defined by FEMA.

NWI: National Wetlands Inventory. This data, available in select counties across the country, was obtained by EDR in 2002, 2005 and 2010 from the U.S. Fish and Wildlife Service.

State Wetlands Data: Wetland Inventory Source: Department of Fish & Game

Telephone: 916-445-0411

HYDROGEOLOGIC INFORMATION

AQUIFLOW^R Information System

Source: EDR proprietary database of groundwater flow information

EDR has developed the AQUIFLOW Information System (AIS) to provide data on the general direction of groundwater flow at specific points. EDR has reviewed reports submitted to regulatory authorities at select sites and has extracted the date of the report, hydrogeologically determined groundwater flow direction and depth to water table information.

GEOLOGIC INFORMATION

Geologic Age and Rock Stratigraphic Unit

Source: P.G. Schruben, R.E. Arndt and W.J. Bawiec, Geology of the Conterminous U.S. at 1:2,500,000 Scale - A digital representation of the 1974 P.B. King and H.M. Beikman Map, USGS Digital Data Series DDS - 11 (1994).

STATSGO: State Soil Geographic Database

Source: Department of Agriculture, Natural Resources Conservation Service (NRCS)

The U.S. Department of Agriculture's (USDA) Natural Resources Conservation Service (NRCS) leads the national Conservation Soil Survey (NCSS) and is responsible for collecting, storing, maintaining and distributing soil survey information for privately owned lands in the United States. A soil map in a soil survey is a representation of soil patterns in a landscape. Soil maps for STATSGO are compiled by generalizing more detailed (SSURGO) soil survey maps.

SSURGO: Soil Survey Geographic Database

Source: Department of Agriculture, Natural Resources Conservation Service (NRCS)

Telephone: 800-672-5559

SSURGO is the most detailed level of mapping done by the Natural Resources Conservation Service, mapping scales generally range from 1:12,000 to 1:63,360. Field mapping methods using national standards are used to construct the soil maps in the Soil Survey Geographic (SSURGO) database. SSURGO digitizing duplicates the original soil survey maps. This level of mapping is designed for use by landowners, townships and county natural resource planning and management.

PHYSICAL SETTING SOURCE RECORDS SEARCHED

LOCAL / REGIONAL WATER AGENCY RECORDS

FEDERAL WATER WELLS

PWS: Public Water Systems

Source: EPA/Office of Drinking Water

Telephone: 202-564-3750

Public Water System data from the Federal Reporting Data System. A PWS is any water system which provides water to at least 25 people for at least 60 days annually. PWSs provide water from wells, rivers and other sources.

PWS ENF: Public Water Systems Violation and Enforcement Data

Source: EPA/Office of Drinking Water

Telephone: 202-564-3750

Violation and Enforcement data for Public Water Systems from the Safe Drinking Water Information System (SDWIS) after August 1995. Prior to August 1995, the data came from the Federal Reporting Data System (FRDS).

USGS Water Wells: USGS National Water Inventory System (NWIS)

This database contains descriptive information on sites where the USGS collects or has collected data on surface water and/or groundwater. The groundwater data includes information on wells, springs, and other sources of groundwater.

STATE RECORDS

Water Well Database

Source: Department of Water Resources

Telephone: 916-651-9648

California Drinking Water Quality Database Source: Department of Public Health

Telephone: 916-324-2319

The database includes all drinking water compliance and special studies monitoring for the state of California since 1984. It consists of over 3,200,000 individual analyses along with well and water system information.

OTHER STATE DATABASE INFORMATION

California Oil and Gas Well Locations Source: Department of Conservation

Telephone: 916-323-1779

Oil and Gas well locations in the state.

RADON

State Database: CA Radon

Source: Department of Health Services

Telephone: 916-324-2208 Radon Database for California

Area Radon Information

Source: USGS

Telephone: 703-356-4020

The National Radon Database has been developed by the U.S. Environmental Protection Agency

(USEPA) and is a compilation of the EPA/State Residential Radon Survey and the National Residential Radon Survey. The study covers the years 1986 - 1992. Where necessary data has been supplemented by information collected at

private sources such as universities and research institutions.

EPA Radon Zones Source: EPA

Telephone: 703-356-4020

Sections 307 & 309 of IRAA directed EPA to list and identify areas of U.S. with the potential for elevated indoor

radon levels.

PHYSICAL SETTING SOURCE RECORDS SEARCHED

OTHER

Airport Landing Facilities: Private and public use landing facilities

Source: Federal Aviation Administration, 800-457-6656

Epicenters: World earthquake epicenters, Richter 5 or greater

Source: Department of Commerce, National Oceanic and Atmospheric Administration

California Earthquake Fault Lines: The fault lines displayed on EDR's Topographic map are digitized quaternary fault lines, prepared in 1975 by the United State Geological Survey. Additional information (also from 1975) regarding activity at specific fault lines comes from California's Preliminary Fault Activity Map prepared by the California Division of Mines and Geology.

STREET AND ADDRESS INFORMATION

© 2015 TomTom North America, Inc. All rights reserved. This material is proprietary and the subject of copyright protection and other intellectual property rights owned by or licensed to Tele Atlas North America, Inc. The use of this material is subject to the terms of a license agreement. You will be held liable for any unauthorized copying or disclosure of this material.

APPENDIX VI

Environmental Lien Report



The NETR Environmental Lien **Search Report**

KESWICK STREET PARK 12136 W. KESWICK STREET NORTH HOLLYWOOD, CALIFORNIA

Monday, August 22, 2016

Project Number: L16-02080

2055 East Rio Salado Parkway Tempe, Arizona 85281

Telephone: 480-967-6752 Fax: 480-966-9422

The NETR Environmental LienSearch Report provides results from a search of available current land title records for environmental cleanup liens and other activity and use limitations, such as engineering controls and institutional controls.

A network of professional, trained researchers, following established procedures, uses client supplied property information to:

- search for parcel information and/or legal description;
- search for ownership information;
- research official land title documents recorded at jurisdictional agencies such as recorders' office, registries of deed, county clerks' offices, etc.;
- access a copy of the deed;
- search for environmental encumbering instrument(s) associated with the deed;
- provide a copy of any environmental encumbrance(s) based upon a review of key words in the instrument(s) (title, parties involved and description); and
- provide a copy of the deed or cite documents reviewed;

Thank you for your business

Please contact NETR at 480-967-6752 with any questions or comments

Disclaimer - Copyright and Trademark Notice

This report was prepared for the use of Nationwide Environmental Title Research, and California Environmental, exclusively. This report is neither a guarantee of title, a commitment to insure, nor a policy of title insurance. **NO WARRANTY, EXPRESSED OR IMPLIED, IS MADE WHATSOEVER IN CONNECTION WITH THIS REPORT.**Nationwide Environmental Title Research (NETR) specifically disclaims the making of any such warranties, including without limitation, merchantability or fitness for a particular use or purpose. The information contained in this report is retrieved as it is recorded from the various agencies that make it available. The total liability is limited to the fee paid for this report.

Copyright 2006 by Nationwide Environmental Title Research. All rights reserved. Reproduction in any media or format, in whole or in part, of any report or map of Nationwide Environmental Title Research, or its affiliates, is prohibited without prior written permission

NETR and its logos are trademarks of Nationwide Environmental Title Research or its affiliates. All other trademarks used herein are the property of their respective owners.

The NETR Environmental Lien Search Report is intended to assist in the search for environmental liens filed in land title records.

TARGET PROPERTY INFORMATION

ADDRESS

Keswick Street Park 12136 W. Keswick Street North Hollywood, California

RESEARCH SOURCE

Source: Los Angeles County Assessor

Los Angeles County Recorder

DEED INFORMATION

Type of Instrument: Trustee's Deed Upon Sale

Grantor: American Trust Deed Services Corporation, as Trustee

Grantee: Nelli Kozina, a married woman as her sole and separate property

Deed Dated: 02/17/2009 Deed Recorded: 02/20/2009 Instrument: 200900233567

Type of Instrument: Interspousal Transfer Deed

Grantor: Alex Volk, spouse of the Grantee

Grantee: Nelli Kozina, a married woman as her sole and separate property

Deed Dated: 03/03/2009 Deed Recorded: 03/11/2009 Instrument: 20090342284

LEGAL DESCRIPTION

Lot 25, in Tract 11339, according to the map or plat thereof, as filed of record in Book 256,

Page 11, Los Angeles County, State of California

Assessor's Parcel Number(s): 2307-013-010

ENVIRONMENTAL LIEN

Environmental Lien: Found ☐ Not Found ☒

OTHER ACTIVITY AND USE LIMITATIONS (AULs)

Other AULs: Found ☐ Not Found ☒

TARGET PROPERTY INFORMATION

ADDRESS

Keswick Street Park 12136 W. Keswick Street North Hollywood, California

RESEARCH SOURCE

Source: Los Angeles County Assessor

Los Angeles County Recorder

DEED INFORMATION

Type of Instrument: Easement Deed

Grantor: Arnold Strand & Alberta Strand, husband and wife; and Ray Viers & Josephine M. Viers,

husband and wife

Grantee: The City of Los Angeles, a municipal corporation

Deed Dated: 12/09/1958 Deed Recorded: 01/29/1959

Instrument: 4273

Type of Instrument: Grant Deed

Grantor: Arnold Strand & Alberta Strand, husband and wife; and Ray Viers & Josephine M. Viers,

husband and wife

Grantee: The City of Los Angeles, a municipal corporation

Deed Dated: 12/09/1958 Deed Recorded: 01/29/1959

Instrument: 4274

Type of Instrument: Easement Deed

Grantor: Warren A. Riggen and Beulah Fay Riggen, husband and wife

Grantee: The City of Los Angeles, a municipal corporation

Deed Dated: 12/07/1958 Deed Recorded: 01/29/1959

Instrument: 4275

Type of Instrument: Grant Deed

Grantor: Warren A. Riggen and Beulah Fay Riggen, husband and wife

Grantee: The City of Los Angeles, a municipal corporation

Deed Dated: 12/07/1958 Deed Recorded: 01/29/1959

Instrument: 4276

LEGAL DESCRIPTION

That part of Lot 26, in Tract 11339, according to the map or plat thereof, as filed of record in Book 256, Page 11, Los Angeles County, State of California

Assessor's Parcel Number(s): 2307-012-901

ENVIRONMENTAL LIEN

Environmental Lien: Found ☐ Not Found ☒

OTHER ACTIVITY AND USE LIMITATIONS (AULs)

Other AULs: Found ☐ Not Found ☒

PLEASE DELIVER TO: CITY CLERK MAIL BOX

CORDED AT THE REQUEST OF THE CITY OF LOS ANGELES

4273 EASEMENT DEED

R/W No. 24494 - 1A

FREE 2-J

This	Instrument.	Made this
WAS I'M	~ + + + + + + + + + + + + + + + + + + +	wade this

day of Lecenter, 19

Between

ARNOLD STRAND and ALBERTA STRAND, husband and wife; and also known as RAY C. VIERS, RAY VIERS/and JOSEPHINE M. VIERS, husband and wife;

part 1es of the first part, and the CITY OF LOS ANGELES (a municipal corporation of the State of California), the party of the second part;

Witnesseth: That said part. 1es. of the first part, for and in consideration of the sum of one dollar (\$1.00), lawful money of the United States of America, to them in hand paid by the said party of the second part, the receipt whereof is hereby acknowledged, do by these presents grant and convey unto said party of the second part a permanent easement and right of way for public street purposes in, over, along, upon and across all that parcel of land, situate and lying in the City of Los Angeles, County of Los Angeles, State of California, described as follows, to-wit:

All that portion of Lot 26, Tract No. 11339, as per map recorded in Book 256, Pages 11 and 12 of Maps, in the office of the County Recorder of Los Angeles County, conveyed to Arnold Strand, Alberta Strand, Ray Viers and Josephine M. Viers by deed recorded in Book 55258, Page 177 of Official Records, in the office of said County Recorder, lying southerly of the following described line:

Beginning at the intersection of the westerly line of Lot 2, Tract No. 23998, as per map recorded in Book 628, Page 68 of Maps, in the office of said County Recorder, with the northeasterly line of that portion of said Lot 2 designated as Future Street on said last mentioned map, said northeasterly line being a curve concave to the Southwest and having a radius of 97 feet; thence westerly along the westerly continuation of said northeasterly line an arc distance of 101.74 feet to a reverse curve concave to the Northwest, having a radius of 25 feet and being tangent at its point of ending to a line parallel with and distant 30 feet northerly measured at right angles from the northerly line of Lot 229, Tract No. 17173, as per map recorded in Book 400, Pages 24 to 27, inclusive, of Maps, in the office of said County Recorder; thence southwesterly along said curve having a radius of 25 feet to said point of ending;

EXCEPTING therefrom the westerly 1 foot.

The part. Lest of the first part hereby waive..... any claim for damages that may be caused by reason of any change of grade made necessary by the construction of a public street on the easement hereby conveyed.

IN WITNESS WHEREOF, the said part...... 1es. of the first part ha. Ve..... hereunto executed the within instrument the day and year first above written.

RECORDED IN
OFFICIAL RECORDS
LOS ANGELES COLATY, CALIF.
RAY & LLU LUCCREER

1959 JAN 29 PM 1:12

Josephine M. Viens Amold Strang Alberta Thans

Recordation

STATE OF CALIFORNIA			
COUNTY OF LOS ANGE	LES. ss.		
	On this day	of De	19 JP, before me
	Mauni a	Elona a Notary	y Public in and for the said
	Comity and State ner	sonally appeared	C. Viers
	de de la marce, per	Vier, and	OSTRAND
· • • • • • • • • • • • • • • • • • • •	Aller BS	Prin O	
		-	me(s) is/are subscribed to
		t, and acknowledged to m	e that They executed the
	Same.	ad official Proced	
	will decided and an	nd official scal	a. 6200
		notary Public in and	for said County and State.
		MARVIN A. CRANE, Not	otarial Acknowledgment should be ary Public
STATE OF CALIFORNIA	ss.	In and for the County of Los Angeles, Some My Commission Expires Sept.	
COUNTY OF LOS ANGE	LES.	6047 Lankershim Blvd., No. Hol	
			A.D., 19, before me,
			the said County and State,
		•	known to me to be the
			known to me to be the
the Corporation that exec	_	ent, known to me to be th	e persons who executed the
within instrument on beh	alf of the Corporation l	nerein named, and acknowledge	owledged to me that such
Directors.	within instrument pursi	aant to its by-laws or a	resolution of its Board of
IN WITNESS WHERE	OF, I have hereunto set n	ny hand and affixed my	official seal the day and
year in this certificate fir	st above written.		•
		Notary Public in and	for said County and State.
American Strategy (1944)	· · · · · · · · · · · · · · · · · · ·		
Sign			
N/S)		Uty en to the cart of the cart	E Selver S
		Per Arin Arin Arin Arin Arin Arin Arin Ari	
et MEN atus,	and Title	ない。	
enue. Fenue. Figure. INSTRUME INSTRUME marital statu		Ma Zin	E 23 E 23
venue venue venue venue instruction	Direct Way	Real Real	ES BY SE
E 3	FRIGHT OF Authority M. Hill, I	cripuida Real	E S S S S S S S S S S S S S S S S S S S
Wixom Ege Av NDARD I parties, n	Right W. Hill Right W. Hill	Ser	
LE Wixom Santage Aver antage Aver STANDARD INS	4 6 A 9	Tall o	5 G E
un to	as to		Z Z Z
Van Van ST sed as	Bureau Bureau	By yed	ed :
T T	oro H	Drove H	ncii
JOE Che	App	App	App
	••	·· · · · · · · · · · · · · · · · · · ·	
5	₹ a : ₹ 5 %	<u>s</u>	
9	rope to lion, iant	ctor	S I
og o	al part part that the track of		TO C BE
[B] = [B]	NNC NNC Orb S, p		3 7 8 7
e t	EFTA est in or horit geless Febru		
D SO.	Ang aution of the state of the	e C Z ≥	Returned Date
	dat Gate dat		A S S S S S S S S S S S S S S S S S S S
	ithin of	Sign of the second seco	SEES SE
S.	CAI und und und und	To the second se	2 ZZ 2 Z Y Z
E E S	Ang ted of 1	e age	E TEST B
O A	CERI TO CE TO CE T	Bur A	E SE SE
A a			DEP. Bich Gittion Gaty Gat
med med			
			Div Cor Sig

24494-1A

R/W No.

4274

R/W No. 24494-1.1A

Grant Deed

FREE 71

RECORDED AT THE REQUEST OF THE CITY OF LOS ANGELES

ARNOLD STRAND and ALBERTA STRAND, husband and wife; and also known as RAY C. VIERS, RAY VIERS, and JOSEPHINE M. VIERS, husband and wife;

in consideration of _______ DOLLARS
to ______ in hand paid, receipt of which is hereby acknowledged, do ______ hereby
GRANT TO

THE CITY OF LOS ANGELES, a municipal corporation,

the real property in the City of Los Angeles, County of Los Angeles, State of California, described as

Approved as to Destruction:
Written by
Checked by
Date
Pfc 4 188

All that portion of the westerly I foot of that portion of Lot 26, Tract No. 11339, as per map recorded in Book 256, Pages II and 12 of Maps, in the office of the County Recorder of Los Angeles County, conveyed to Arnold Strand, Alberta Strand, Ray Viers and Josephine M. Viers by deed recorded in Book 55258, Page 177 of Official Records, in the office of said County Recorder, lying southerly of the following described line:

Beginning at the intersection of the westerly line of Lot 2, Tract No. 23998, as per map recorded in Book 628, Page 68 of Maps, in the office of said County Recorder, with the northeasterly line of that portion of said Lot 2 designated as Future Street on said last mentioned map, said northeasterly line being a curve concave to the Southwest and having a radius of 97 feet; thence westerly along the westerly continuation of said northeasterly line an arc distance of 101.74 feet to a reverse curve concave to the Northwest, having a radius of 25 feet and being tangent at its point of ending to a line parallel with and distant 30 feet northerly measured at right angles from the northerly line of Lot 229, Tract No. 17173, as per map recorded in Book 400, Pages 24 to 27, inclusive, of Maps, in the office of said County Recorder; thence southwesterly along said curve having a radius of 25 feet to said point of ending.

Form and Purpose:
Checked by
Date
Dec 4 1958

OFFICIAL RECORDS
LOS ANGELES SOUNTY, CALIF.
RAY E LEE RECORDER

TO HAVE AND TO HOLD to said Grantee its successors or assigns.

1959 JAN 29 PH 1:12

Dated Noalengels Calif

Josephine M. Viens Amold Strand

Africa of Security

	re of cal	-	ss.						
COU	MIX OF TO	DS ANGELI	Oq this	9 day	of De	EC"		.,1958, b	efore me
		•	Man	ma a G	Zione	a Notary	Public i	in and for	the said
			County as	nd State, pe	rsonally ap	peared 16a	ged.	Stone	
			:/Cloc.	in Hu	vel			••••••••••••••••••••••••••••••••••••••	0 -2
				me to be the			_		•
			same.	n instrument,			e thatI.	.ne.x exec	iatea the
			WITNESS	S my hand a	and official	Beal.	9.6	Zene	
			If executified by	ecuted in any 51 the County Cler		y Public in and California, the CRANE. Nota			
STA	TE OF CA	LIFORNIA,	1		n and for the Count	y of Los Angeles, Stron Expires Sept.	ete of Californi		
COU	NTY OF L	os angeli	ES. ss. On this		5047 Lankershin	n Blvd., No. Holl	ywood, Calif		before me
			***************************************			**************************************			
			a Notary	Public in an	d for the s	-	·	personally me to be th	
			President,				kr	own to me	to be the
				Secretar	y of the	/ / / / / / / / / / / / / / / / / / /		**************************************	******************
			persons w	ration that exhoused the decknowledge	he within Ins	trument, on b	ehalf of the	he Corporat	don herein
			acknowled	iged to me that aws or a reso	t such Corpor	ation executed	the within		
			IN WI seal the di	TNESS WHEE	REOF, I have this certifics	hereunto set i te first above	my hand a written:	nd affixed I	my official
					Notai	y Public in and	for said C	ounty and St	nte.
			oertified by	ecuted in any S the County Cle	tate other than rk.	California, the	Notarial A	cknowledgmer	it should be
(S)	.2	-14 8				w H	6		C
(R		4 5		65		RDER gineer eput	119	P D ag	
(a)	Tab -	thus, corpo		8 19	73	A B E L		A Ma	
tre		TRUM and str	trees of the second	Light Co.		T Z C Z		Ble	5
m S		INSTITUTE STATE OF THE STATE OF		THE STATE OF	ption A	LYA.	19 TO	SIL	38 B
11xo		A R.D. ties, f. H.		utho F Z	S G I		orm		E O
38 B		AND AND now!		to A	5		\$ 5	NAME OF THE PROPERTY OF THE PR	ACC No.
TLE ant		ST. ST. ack	SX.	ed as	ed as	8	ed as	*	3 2
B TI		hecke		oprov (De voi		pprov		Council
5 0		3 3	E	 	₹		 		၂၂ ၁၂
	5			nerty City City City City City City City Ci	, O.D.	i)			
	ele	13		real propertion supports the pursual the sation the sat	تَ تَ	191 P		PER S	y 18
	g a		ب ر 2 1			ay any		\$ 10 kg	4 37
B	S A			terest incipal author author fed fed fed fed fed		λeγ yo		ay a BLIC geler	D. M. C.E. Escrow
e et			•.•	or AC the inter- or mon the case	200 1	K. C. T.		S An A	
rand	5 Z			m with and	6-	3 5		THE CONTRACTOR	23 4
Stran	TY X							网 网络	4500
で	C C			2 C C C C C C C C C C C C C C C C C C C		₩ ₩		When Bereau of DEPARTME	3011
frnol		7				B		日本は	ivision latted //
e.K		at l		E SE	10 m m				is is is

DO NOT WRITE ON TRIS SIDE OF LINE. LEAVE FOR BINDING

24494-1.1A

R/W	No	24494	2A
11./ VV	180		

TABLE DELIVER IT. LITT CLERK MAIL BOX

EACEMENIT DEED

TA CTICE	THE PEQUEST OF LOS ANGELES	EMSEMIENI DEED	FREE 2
This	Instrument,	Made this day of	falcenter, 19/
Between	•	GGEN and BEULAH FAY RIGGEN	
·		~~~~~~~~~~~~~~~~~~~~~~~~~~~~~~~~~~~~~~	***************************************
•	- ·	nd the CITY OF LOS ANGELES (a m	unicipal corporation of the Stat
	rnia), the party of the		• 1
Witnesse	th: That said part	198. of the first part, for and in cons	sideration of the sum of one dolla

(\$1.00), lawful money of the United States of America, to them in hand paid by the said party of the second part, the receipt whereof is hereby acknowledged, do...... by these presents grant and convey unto said party of the second part a permanent easement and right of way for public street purposes in, over, along, upon and across all TEX....... parcel....... of land, situate and lying in the City of Los Angeles, County of Los Angeles, State of California, described as follows, to-wit:

> All that portion of Lot 26, Tract No. 11339, as per map recorded in Book 256, Pages 11 and 12 of Maps, in the office of the County Recorder of Los Angeles County, conveyed to Warren A. Riggen and Beulah Fay Riggen by deed recorded in Book 55258, Page 173 of Official Records, in the office of said County Recorder, lying southerly of the following described line:

> Beginning at the intersection of the westerly line of Lot 2, Tract No. 23998, as per map recorded in Book 628, Page 68 of Maps, in the office of said County Recorder, with the northeasterly line of that portion of said Lot 2 designated as Future Street on said last mentioned map, said northeasterly lime being a curve concave to the Southwest and having a radius of 97 feet; thence westerly along the westerly continuation of said northeasterly line an arc distance of 101.74 feet;

EXCEPTING therefrom the easterly 1 foot.

RECORDEDIN

1959 JAN 29

			ļ
Date	Checked	Form and	
	うなら	m ?	•
	4	and	1
)¥ ,	Pu	
#~	: :~	Purpo	1
E C). Se:	
158		J	

The part....1esof the first part hereby waive..... any claim for damages that may be caused by reason of any change of grade made necessary by the construction of a public street on the easement hereby conveyed.

the within instrument the day and year first above written.

y Dance	Alle	Klass	
y Dance	Les	The Marine	
		11	
**************************************	· • • • • • • • • • • • • • • • • • • •	• • • • • • • • • • • • • • • • • • • •	-
************************		• • • • • • • • • • • • • • • • • • •	•••••••••
	••••••••		• • • • • • • • • • • • • • • • • • • •

ATE OF CALIFORNIA,	} sa	
DUNTY OF LOS ANGEL	ES. Ss.	
	On this Jay of DECEMBER	
	County and State, personally appeared	
	County and State, personally appeared	
	BEULAH FAY RIGG	EN
	known to me to be the person whose name(s) i	
	the within instrument, and acknowledged to me that same.	The K. executed the
	witness my hand and official seal.	Child Bright State of California
	My Corners	Comment of the Commen
	WITNESS my hand and official seal. Notary Public in and for said Continued in any state other than California, the Notarial A certified by the County Clerk.	cknowledgment should be
TATE OF CALIFORNIA,	ss.	
OUNTY OF LOS ANGE		D 10 hafana
~	of	
	a Notary Public in and for the said k	
	k	
Secretary of .		
he Corporation that execution instrument on beh	uted the within instrument, known to me to be the personal of the Corporation herein named, and acknowledge	ons who executed the ged to me that suc
Corporation executed the	within instrument pursuant to its by-laws or a resolu	ition of its Board of
Directors. IN WITNESS WHERE	OF, I have hereunto set my hand and affixed my office	ial seal the day an
rear in this certificate fir	st above written.	•
	Notary Public in and for said	County and State.
DE E		
les, si		田 一 一
T dat	A PROPERTY OF THE PROPERTY OF	De Paris
MEN A STUS		E NAME OF THE PARTY OF THE PART
ital st		TOUR BURE
Cratti INST	E E E E E E E E E E E E E E E E E E E	BIMB Pace
ARD I		1877三月の
ge ADAF		
17 to	as to as to	A SE
d as	Bure Bure By Sy Sy yed a wed a	By
C K C	prov prov prov Prov	
5 8	Ap Ap	
į 11 11 '		
es es	3 - 3 - 3 - 3 - 3 - 3 - 3 - 3 - 3 - 3 -	
i de la		Z Z Z
	and art of a start of	S S S
	Way recording to the state of t	tarn y sin
, So.	arted all deed and a strong of the arted and a strong of the arter and a strong of the arter are a strong of the are a strong of the arter are a strong of the area.	A P S S S S S S S S S S S S S S S S S S
	A THE TOP STORY	L'est de la constant
	that the second of the second	Reco N. R. D. C.
	Arnge Chirity of the Chirity of the Chirity of the Chirical Chiric	Git Ben ben Cit.
G 5 8		3 2 3
E S S S S S S S S S S S S S S S S S S S	is is to cover the cover and t	Bu
Si di	ニミックラウカ ***	Division
36		

DO NOT WRITE ON THIS SIDE OF LINE. LEAVE FOR BINDING

24d94-2A

R/W No.

PLEASE DELIVER TO: CITY CLERK MAIL BOX.

Grant Deed

FREE

RECORDED AT THE REQUEST OF THE CITY OF LOS ANGELES

WARREN A. RIGGEN and BEULAH FAY RIGGEN, husband and wife;


in	consideration	of	, mas			- ONI	E A	ND NO/100 -			DOLLARS
to	them	,	in	hand	paid,	receipt	of	which is hereby	acknowledged	i, do	hereby
GF	RANT TO										

THE CITY OF LOS ANGELES, a municipal corporation,

the real property in the City of Los Angeles, County of Los Angeles, State of California, described as

All that portion of the easterly 1 foot of that portion of Lot 26, Tract No. 11339, as per map recorded in Elook 256, Pages 11 and 12 of Maps, in the office of the County Recorder of Los Angeles County, conveyed to Warren A. Riggen and Beulah Fay Riggen by deed recorded in Book 55258, Page 173 of Official Records, in the office of said County Recorder, lying southerly of the following described line:

Beginning at the intersection of the westerly line of Lot 2, Tract No. 23998, as per map recorded in Book 628, Page 68 of Maps, in the office of said County Recorder, with the northeasterly line of that portion of said Lot 2 designated as Future Street on said last mentioned map, said northeasterly line being a curve concave to the Southwest and having a radius of 97 feet; thence westerly along the westerly continuation of said northeasterly line an arc distance of 101.74 feet.



1959 JAN 29 PH 1:12

TO HAVE AND TO HOLD to said Grantee its successors or assigns.

Dated Clecenter 7 1958, Bowen a Reggen

STATE OF CALIFORNIA		
COUNTY OF LOS ANGEI	ES. Ss.	
	On this 7 day of DECEMI	SEX ,19 58, before me
	a Not	
	County and State, personally appeared	166 201
	BEULAH FAY	
	known to me to be the person. S. whose na	***
	the within instrument, and acknowledged to	
	same.	MOUR CANTER, NOTARY PUBLIC Additions
	WITNESS my hand and official seal.	My Commission Expires Aug. 2, 1962
	Notary Public in a	and for said County and State.
CUTT A LETTE COLD COLD TO THE A	If executed in any State other than Chilfornia, to certified by the County Clerk.	ne Notaliai Acknowledgment snottic be
STATE OF CALIFORNIA	88.	
COUNTY OF LOS ANGEI		A.D. 19 before me
	······································	•••••••••••••••••••••••••••••••••••••••
	a Notary Public in and for the said County	
	President, and	known to me to be theknown to me to be the
	Secretary of the	
	***************************************	***************************************
	the Corporation that executed the within Inst persons who executed the within Instrument, or	n behalf of the Corporation herein
	named, and acknowledged to me that such Co acknowledged to me that such Corporation execu- to its by-laws or a resolution of its Board of D	ted the within Instrument pursuant
	IN WITNESS WHEREOF, I have hereunto se	et my hand and affixed my official
	seal the day and year in this certificate first abo	ve written.
Security with a communicate his desire (1988)	Notary Public in If executed in any State other than California	and for said County and State.
	If executed in any State other than California, tertified by the County Clerk.	ere vommer vermoniedkumint modifd De
333		
E SE		
Strate Control of the	章章 [] [] [] [] [] [] [] [] [] [THE BERTH
E E E	二十二十二十二十二十二十二十二十二十二十二十二十二十二十二十二十二十二十二十	
	海	X 2 8 Mb m co
A Sign		
S Part S		3 = Z 3
Tite STA	2 3 6 3 8	E. A. T. S.
2	By B	By By
JOB T at v Counci Checken atture	Appro Appro	Appro
n "; ; ; ; ; ; ; ; ; ; ; ; ; ; ; ; ; ; ;		
	Service Servic	
X O	\mathbf{O} O \mathbf{O} \mathbf{V} \mathbf{v} \mathbf{v}	2 -2 -2
3 36	in real processing of the corporate of t	
		H H H W W W W W W W W W W W W W W W W W
Sen Sen Sen	interest daed our copal control of virage of v	
	Right Control of the infinite	2222
~ 5 2		
4 2 3	Francisco de la companya del companya de la companya del companya de la companya	
5 5 5		Bureau of DEPARTMEE City Jatted AU 28 Jatted Au 20 Jate
Marren G.		Burea Burea Burea Burea Haule Haule Gitjons
3 5		Bur Bur Bur invision
ă l		

DO NOT WRITE ON THIS SIDE OF LINE, LEAVE FOR BINDING

This page is part of your document - DO NOT DISCARD



20090233567



Pages: 0003

Recorded/Filed in Official Records Recorder's Office, Los Angeles County, California

02/20/09 AT 08:00AM

FEES: 12.00
TAXES: 0.00
OTHER: 0.00
PAID: 12.00



LEADSHEET



200902200150005

00000064641

001970826

SEQ:

DAR - Title Company (Hard Copy)



THIS FORM IS NOT TO BE DUPLICATED

RECORDING REQUESTED BY:

American Trust Deed Services Corporation

AND WHEN RECORDED TO:
NELLI KOZINA
5712 COLBATH AVENUE
VAN NUYS, CA 91401
ED AKSELROD
Forward Tax Statements to
the address given above



SPACE ABOVE LINE FOR RECORDER'S USE

TS#: 09-10306

Loan #:

Order #: Q802431

Investor #:

TRUSTEE'S DEED UPON SALE

A.P.N.: 2307-013-010

Transfer Tax: \$0.00

"THIS TRANSACTION IS EXEMPT FROM THE REQUIREMENTS OF THE REVENUE AND TAXATION CODE, SECTION 480.3"

The Grantee Herein WAS The Foreclosing Beneficiary.

The Amount of The Unpaid Debt was \$546,000.00

The Amount Paid By The Grantee Was \$546,000.00

Said Property Is In The City of LOS ANGELES, County of Los Angeles

American Trust Deed Services Corporation, as Trustee, (whereas so designated in the Deed of Trust hereunder more particularly described or as duly appointed Trustee) does hereby GRANT and CONVEY to

NELLI KOZINA, A MARRIED WOMAN, AS HER SOLE AND SEPARATE PROPERTY

(herein called Grantee) but without covenant or warranty, expressed or implied, all right title and interest conveyed to and now held by it as Trustee under the Deed of Trust in and to the property situated in the county of **Los Angeles**, State of California, described as follows:

LOT 25 OF TRACT NO. 11339, CITY OF LOS ANGELES, COUNTY OF LOS ANGELES, STATE OF CALIFORNIA, AS PER MAP RECORDED IN BOOK 256, PAGE(S) 11 OF MAPS, IN THE OFFICE OF THE COUNTY RECORDER OF SAID COUNTY.

EXCEPT THAT PORTION INCLUDED WITHIN THE LINES OF TRACT NO: 12853, AS SHOWN ON MAP RECORDED IN BOOK 514, PAGE 39 OF MAPS, IN THE OFFICE OF THE COUNTY

RECORDER OF SAID COUNTY.

This conveyance is made in compliance with the terms and provisions of the Deed of Trust executed byHAMID REISI, A SINGLE MAN as Trustor, dated 6/25/2005 of the Official Records in the office of the Recorder of Los Angeles, California under the authority and powers vested in the Trustee designated in the Deed of Trust or as the duly appointed Trustee, default having occured under the Deed of Trust pursuant to the Notice of Default and Election to Sell under the Deed of Trust recorded on 6/30/2005, instrument number 051540751, Book —, Page — of Official records. Trustee having complied with all applicable statutory requirements of the State of California and performed all duties required by the Deed of Trust including sending a Notice of Default and Election to Sell within ten days after its recording and a Notice of Sale at least twenty days prior to the Sale Date by certified mail, postage prepaid to each person entitled to notice in compliance with California Civil Code 2924b.

TRUSTEE'S DEED UPON SALE

3

TS #: 09-10306

Loan #:

Order #: Q802431

All requirements per California Statutes regarding the mailing, personal delivery and publication of copies of Notice of Default and Election to Sell under Deed of Trust and Notice of Trustee's Sale, and the posting of copies of Notice of Trustee's Sale have been complied with. Trustee, in compliance with said Notice of Trustee's sale and in exercise of its powers under said Deed of Trust sold said real property at public auction on 2/17/2009. Grantee, being the highest bidder at said sale became the purchaser of said property for the amount bid, being \$546,000.00, in lawful money of the United States, in pro per, receipt thereof ishereby acknowledged in full/partial satisfaction of the debt secured by said Deed of Trust.

In witness thereof, American Trust Deed Services Corporation, as Trustee, has this day, caused its name to be hereunto affixed by its officer thereunto duly authorized by its corporation by-laws.

Date: 2/17/2009

American Trust Deed Services Corporation

By:

CHARLES BRYSON, VICE PRESIDENT OPERATIONS

STATE OF California COUNTY OF Los Angeles

On February 17, 2009 before me, CINDY C. CANO, NOTARY PUBLIC Personally appeared, CHARLES BRYSON who proved to me on the basis of satisfactory evidence to be the person(s) whose name (s) is/are subscribed to the within instrument and acknowledged to me that he/she/they executed the same in he/she/their authorized capacity(ies), and that by his/her/their signature(s) on the instrument the person(s), or the entity upon behalf of which the person(s) acted, executed the instrument.

I certify under PENALTY OF PERJURY under the laws of the State of California that the foregoing paragraph is true and correct.

WITNESS my hand and official seal.

CINDY C CANO

(Seal)

CINDY C. CANO
COMM. #1830287
Notary Public - California
Los Angeles County
My Comm. Expires Jan. 11, 2013

This page is part of your document - DO NOT DISCARD





20090342284



Pages: 0003

Recorded/Filed in Official Records Recorder's Office, Los Angeles County, California

03/11/09 AT 08:00AM

FEES: 36.00
TAXES: 0.00
OTHER: 0.00
PAID: 36.00



LEADSHEET



200903110230004

00000168982



002004192

SEQ:

DAR - Title Company (Hard Copy)



THIS FORM IS NOT TO BE DUPLICATED

RECORDING REQUESTED BY:

Ticor Title

ESCROW NO 2301080-AME2

Title Order No. 9786525-72

When Recorded Mail Document To:

Nelli Kozina

7661-LAUREL CANYON NORTH HOLLYWOOD.

91605

APN 2307-013-010



SPACE ABOVE THIS LINE FOR RECORDER'S USE

INTERSPOUSAL TRANSFER DEED

(Excluded from reappraisal under California Constitution Article 13 A Section 1 et seq.)

Documentary transfer tax is \$ 0.00 City tax \$ 0.00

This is an Interspousal Transfer and not a change in ownership under Section 63 of the Revenue and Taxation Code and Grantor(s) has (have) checked the applicable exclusion from reappraisal:

Alex Volk, spouse of the Grantee herein

"THIS CONVEYANCE ESTABLISHES SOLE AND SEPARATE PROPERTY OF A SPOUSE, R & T 11911."

hereby GRANT(S) to Nelli Kozina, A Married woman as Her Sole and Separate Property

the real property in the City of Los Angeles, County of Los Angeles, State of California:

Legal Description attached hereto and made a part hereof as per Exhibit "A"

DATED: 3/03/09

State of California

Angeles County of LOS

before me, **Notary Public**

personally appeared

who proved to me on the basis of satisfactory evidence to be the person(s) whose name(s) is/are subscribed to the within instrument and acknowledged to me that he/she/they executed the same in his/her/their authorized capacity(ies), and that by his/her/their signature(s) on the instrument the person(s),or the entity upon behalf of which the person(s) acted, executed the

I certify under PENALTY OF PERJURY under the laws of the State of California that the foregoing paragraph is true and correct.

WITNESS my hand and official seal

Signature

Alex Volk

SINDY CASTRO COMM. #1801983 Notary Public - California Los Angeles County Comm. Expires Jun. 17, 2012

#1801983 Notary Public - California Los Angeles County Comm. Expires Jun. 17

SINDY CAST O OMM. #1801983 Notary Public - California Los Angeles County Comm. Expires Jun. 17, 2012 P

(Area for Notary Seal)

MAIL TAX STATEMENT AS DIRECTED ABOVE

INTERD (Rev 2/97)

INTERSPOUSAL TRANSFER DEED

THE LAND REFERRED TO HEREIN BELOW IS SITUATED IN THE COUNTY OF LOS ANGELES, STATE OF CALIFORNIA, AND IS DESCRIBED AS FOLLOWS:


LOT 25 OF TRACT NO. 11339, IN THE CITY OF LOS ANGELES, COUNTY OF LOS ANGELES, STATE OF CALIFORNIA, AS PER MAP RECORDED IN BOOK 256, PAGE 11 OF MAPS, IN THE OFFICE OF THE COUNTY RECORDER OF SAID COUNTY.

EXCEPT THAT PORTION INCLUDED WITHIN THE LINES OF TRACT NO. 12853, AS SHOWN ON MAP RECORDED IN BOOK 514, PAGE 39 OF MAPS, IN THE OFFICE OF THE COUNTY RECORDER OF SAID COUNTY.

DEPARTMENT OF RECREATION AND PARKS CITY OF LOS ANGELES

KESWICK STREET PARK

CONSTRUCTION DOCUMENTS FOR IMPROVEMENT PROJECT



WATER ANALYSIS

MAXIMUM APPLIED WATER ALLOWANCE (MAWA)
& FSTIMATED TOTAL WATER USE (ETWU)

& LOTINATED TOTAL WATER OOL (LTWO)	
MAWA = (ETo) (0.62) (0.7xLA) (SLAx0.3)	ETWU = $\frac{(ETo) (0.62) (PF) (HA)}{(IE)}$ - (RA)
Where: ETo = Reference Evapotranspiration Value 0.62 = Conversion factor (to gallons per quare foot) 0.7 = ET Adjustment Factor (ETAF) LA = Landscape Area SLA = Special Landscape Area Total MAWA = 4.49 millions of Gallons	Where: ETo = Reference Evapotranspiration Value 0.62 = Conversion factor (to gallons per quare foot) PF = Plant Factor of relative water needs HA = Hydrozone Area measured in square feet IE = Irrigation Efficiency at a minimum of 0.75 RA = Rainfall Adjustment (Annual Rainfall x 0.25 x 0.62 x Total Area) HYDROZONE AREA 1: Shrubs - Low Water = 750 SF HYDROZONE AREA 2: Shrubs - Medium Water = 351 SF HYDROZONE AREA 3: Bermuda Turf Grass = 509 SF Total ETWU = 2.88 mil gal.

PROJECT SCOPE DESCRIPTION

THE INSTALLATION OF NEW:

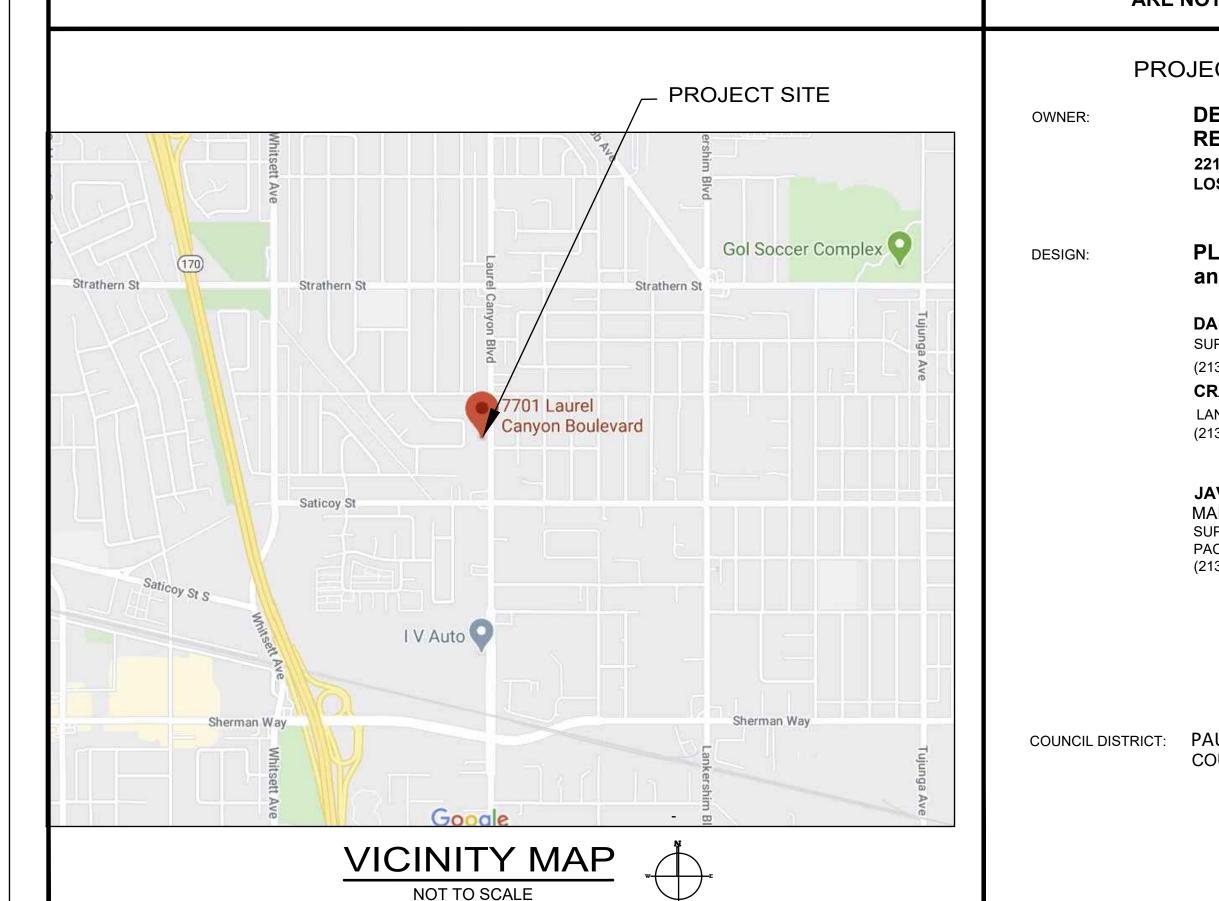
- . IRRIGATION SYSTEM & EQUIPMENT.(PIPE, VALVES, HEADS, CONTROLLERS.. ETC.)
- 2. NEW PLANTING PLAN TO CREATE AN AREA WITH CALIFORNIA FRIENDLY TREE SHRUBS AND GROUND COVER MATERIALS.
- 3. NEW PLAY EQUIPMENT AND FITNESS EQUIPMENT
- 4. NEW BENCHES AND TRASH CAN.
- 5. NEW LANDSCAPE AND FENCE AROUND THE SITE
- 6. SIDEWALK IMPROVEMENTS
- 7. B-PERMIT RELATED WORK

CONSTRACTOR'S RESPONSIBILITIES

- 1. THE CONTRACTOR TO BE RESPONSIBLE FOR SOILS TESTING PRIOR TO CONSTRUCTION AND BRING ALL HYDROSEEDED AREAS TO SOIL PROFILE LEVELS RECOMMENDED BY THE TESTING LAB.
- 2. THE CONTRACTOR IS RESPONSIBLE TO PULL/ OBTAIN ALL NECESSARY DOCUMENTS FOR PERMITS/ B-PERMITS ETC.
- 3. THE CONTRACTOR TO BE RESPONSIBLE FOR ALL NECESSARY STATE CONSTRUCTION GENERAL PERMIT REQUIREMENTS.
- 4. THE CONTRACTOR TO CONFORM TO ALL CITY OF LOS ANGELES LID & GREEN BUILDING REQUIREMENTS AS WELL AS STATE OF CALIFORNIA AND FEDERAL BMP GUIDELINES.
- 5. FOR FITNESS AREA, CONTRACT IS RESPONSIBLE FOR INSTALLATION OF THE FITNESS EQUIPMENTS AND SURFACE WORK. THE PURCHASE OF FITNESS EQUIPMENT IS NOT INCLUDE.
- 6. FOR PLAYGROUND AREA, CONTRACT IS RESPONSIBLE FOR SUB BASE, EDGE, DRAINAGE ETC. THE SURFACE WORK IS NOT INCLUDE. PURCHASE AND INSTALLATION OF PLAYGROUND EQUIPMENT ARE NOT INCLUDE AS WELL.

INDEX OF SHEETS

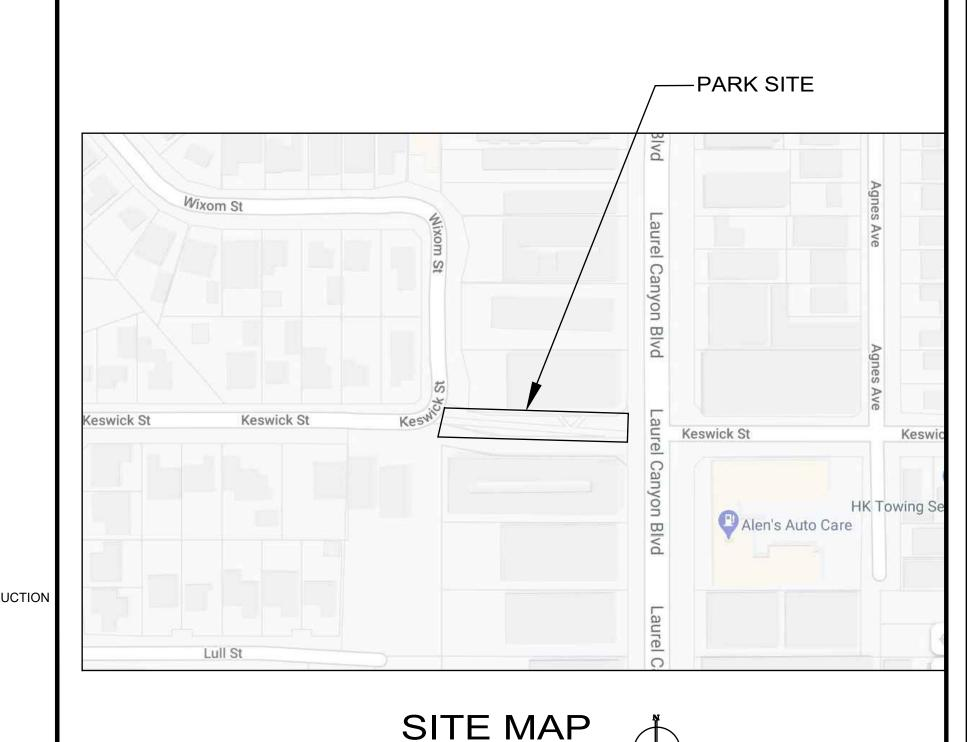
SHT NO.	DWG NO.	DESCRIPTION
1	TS-0.0	TITLE SHEET
2	TS-0.1	SPECIFICATIONS
3	TS-0.2	SPECIFICATIONS
4	TS-0.3	SPECIFICATIONS
5	D-1.0	DEMOLITION PLAN
6	LS-1.0	B-PERMIT (SIDEWALK IMPROVEMENT) PLAN
7	LS-1.1	B-PERMIT (SIDEWALK IMPROVEMENT) DETAILS
8	LS-1.2	B-PERMIT (SIDEWALK IMPROVEMENT) DETAILS
9	LS-2.0	CALL OUT PLAN
10	LS-2.1	BLOWUP PLAN
11	LS-2.2	BLOWUP PLAN
12	LS-2.3	LAYOUT PLAN
13	LS-2.4	EXPANSION JOINT PLAN
14	LS-3.0	PLANTING PLAN
15	LS-4.0	IRRIGATION PLAN
16	LS-5.0	DRAINAGE PLAN
17	LS-6.0	IRRIGATION DETAILS
18	LS-6.1	IRRIGATION DETAILS
19	LS-7.0	CONSTRUCTION DETAILS
20	LS-7.1	CONSTRUCTION DETAILS
21	LS-8.0	PLANTING DETAILS



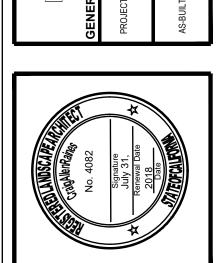
ABBREVIATIONS PROJECT TEAM **INSIDE DIAMETER ACRYLONITRILE BUTADIENE INVERT ELEVATION STYRENE DEPARTMENT OF** OWNER: **ADJACENT RECREATION & PARKS** MATCH EX. ADJACENT GRADE ALT. **ALTERNATE** BOTH HORIZ. & VERT. ANGLE 221 N. Figueroa St. Ste 400 **APPROXIMATE** LOS ANGELES, CA 90012 POUND ASPHALT CONCRETE LINEAL FEET AMERICAN SOCIETY FOR TESTING MAXIMUM MATERIALS MANUFACTURER PLANNING, CONSTRUCTION DESIGN: MANHOLE BEGINNING OF CURVE and MAINTENANCE DIVISION MINIMUM **BACKFLOW PREVENTION UNIT MISCELLANEOUS** BENCH MARK NOT IN CONTRACT BOTTOM OF STEP DARRYL FORD **BOTTOM OF WALL** SUPERINDENDENT NOT TO SCALE ON CENTER **CATCH BASIN** (213)202-2682 **OUTSIDE DIAMETER CENTER LINE CRAIG RAINES** PLANTING AREA CENTER TO CENTER (213

	CC	CENTER TO CENTER	FA	FLANTING AREA
ANDSCAPE ARCHITECTURAL ASSOC III	CJ	CONTROL JOINT	PB	PULL BOX
213)202-2652	CLF	CHAIN LINK FENCE	Р	PROPERTY LINE
-, -	CO	CLEAN OUT	POC	POINT OF CONNECTION
	CONC.	CONCRETE	PP	POWER POLE
AN//ED 00110	CONST.	CONSTRUCT	PRC	POINT OF REVERSE CURVE
AVIER SOLIS	CF	CUBIC FOOT	PSI	POUND PER SQUARE INCH
IAINTENANCE SUPERINDEMDENT	CSP	CORRUGATED STEEL PIPE	PVC	POLYVINYL CHLORIDE
UPERVISOR II	CY	CUBIC YARD	QCV	QUICK COUPLER VALVE
ACIFIC REGION	DF	DRINKING FOUNTAIN	R	RADIUS
213)485-4833	DG	DECOMPOSED GRANITE	RCP	REINFORCED CONCRETE
	DIA.or O	DIAMETER	RCV	REMOTE CONTROL VALVE
	EA	EACH	RP	REDUCED PRESSURE
	EC	END OF CURVE		BACKFLOW DEVICE
	EJ	EXPANSION JOINT	SD	STORM DRAIN
	ELEV.	ELEVATION	SHT.	SHEET
	EQ.	EQUAL	SPECS.	SPECIFICATIONS
	FB	FIELD BOOK	SS	SANITARY SEWER
	FL	FLOWLINE	SSPWC	STANDARD SPECIFICATION
	FG	FINISH GRADE		FOR PUBLIC WORKS CONSTRUC
AUL KREKORIAN	FIN.	FINISH	SQ.FT.	SQUARE FEET
OUNCIL DISTRICT 2	FS	FINISH SURFACE	TC	TOP OF CURB
	FOC	FACE OF CURB	TG	TOP OF GRATE
	FOW	FACE OF WALL	TS	TOP OF STEP
	FT	FEET	TW	TOP OF WALL
	GA.	GAUGE	VERT.	VERTICAL
	GALV.	GALVANIZED	W/	WITH
	GPM	GALLONS PER MINUTE	WM	WATER METER
	HORIZ.	HORIZONTAL	WWM	WELDED WIRE MESH

LOCATION OF COMPACTION TEST, AS INDICATED ON THE PLANS







SWICK STREET PARK

SS HAD DATE:

PLAN NAME:

TITLE SHEET

DRAWN BY:
Zhiya Huang
Gongying Pu

SCALE:
ISSUE DATE:
09/2022

PROJECT #:
FILE NO.

DRAWING NO.

TS - 0.0

SHEET 1 OF 21 SHEETS

GENERAL

Division 1, General Provisions for the Department of Recreation and Parks; the Standard Specifications for Public Works Construction, hereinafter referred to as SSPWC, latest edition with the current yearly supplements; and the 2002 Edition of the Additions and Amendments to the SSPWC, shall be made a part of these plans. Website: http://eng.lacity.org/techdocs/stdplans/s-600/s61028.pdf. Where conflicts occur between Division 1, General Provisions for the Department of Recreation and Parks and the Standard Specifications for Public Works Construction, Division 1 of the Department of Recreation and Parks shall take precedence. Where conflicts occur between this Notice To Contractors (NTC) and the SSPWC this NTC shall take precedence. Subsections included within this NTC modify or add to the corresponding subsection (by number) of the SSPWC, latest edition with current yearly supplements; where options for materials and/or methods appear in the SSPWC, the option listed hereon shall be used. This improvement consists only of work called for on these plans. The Contractor shall maintain adequate sanitary facilities on the jobsite from the beginning to end of grading operations. Underground substructures: the location of existing underground substructures, utilities, and pipelines as shown on the plans have been located from the best available records and have not been verified in the field. It shall be the contracor's responsibility to verify the locations of said substructures and lines even if not shown on the plans and to take all necessary precautions to prevent damage to the same. Straight grades shall be run between contours and/or spot elevations shown unless otherwise indicated. Should conflicting and/or erroneous information be found on the drawings, the Contractor shall notify the Landscape Architect prior to commencement of work. It shall be the responsibility of the Contractor to provide adequate supports for all excavations where necessary to protect personnel and property from any damage that might occur as a result of the collapse of excavation. The Contractor shall maintain current Cal OSHA permits as required and a copy of said permit shall be posted at the project. The Contractor shall provide access control for pedestrians and vehicles for entire project from the beginning to end of grading operations. The Contractor shall keep the construction area sufficiently dampened to control dust caused by grading and construction. Contractor shall, at all times, provide reasonable control of dust caused by wind. The Contractor shall control noise resulting from repair of heavy equipment after normal working hours by locating such activities as far as practicable from adjacent inhabited areas and so that such activities do not constitute a public nuisance or disturb the peace. Heavy equipment shall be kept in good operating condition and muffled as required by law.

PLANS AND SPECIFICATIONS

√ The Contractor/RAP Staff shall be responsible for:

To get the necessary approval, sign offs and authorization from the project landscape architect, as indicated on the plans, prior to proceeding to the next project phase. All approvals and submittals shall be transmitted to the Recreation and Parks Advance Planning project landscape architect.

** Indicates required field inspections with the Department of Recreation and Parks Project Landscape Architect. Notify all party's three (3) days prior to the required inspection.

√ SCHEDULE OF WORK

The Contractor/Rap Construction staff shall submit a Schedule of Work for approval to the Department of Recreation and Parks Project Landscape Architect prior to the commencement of work. The Contractor/Rap Construction staff shall schedule all work on weekdays (excluding Saturday, Sunday and City holidays) between the hours of 7:00 a.m. and 4:00 p.m. The work area shall be as defined on the Title Sheet, or as indicated on the Plans by means of a contract limit line.

 $\sqrt{\sqrt{}}$ INSPECTIONS All work and materials are subject to inspection and approval by Department of Recreation and Parks Project Landscape Architect. Any work done without proper inspection will be subject to rejection. As indicated in Section 2-11 of the Standard Specifications for Public Works Construction.

The Contractor shall notify the Department of Recreation and Parks three (3) days prior to inspection of the following for approval. Failure to do so will hold the Contractor responsible for all charges that arise from this:

1.ROUGH GRADING: When forms have been set, to approve alignment. Offsets or vertical controls shall be verifiable in the field, or be provided in grade sheet form, and submitted to the Department of Recreation and Parks for approval prior to the inspection.

2.FINISH GRADE REVIEW: For all finish grades in planting areas following rolling and prior to turf or landscape

3.PRE-FINAL INSPECTION (refer also to Section 42 of Division 1, General Provisions): A minimum of two weeks before the Final Inspection, Recreation and Parks shall hold a Pre-final Inspection, The Pre-Final Inspection shall be attended by the Department of Recreation and Parks, the Contractor, and invited parties associated with the Project. At this time, a list of items requiring correction or completion before the Final Inspection will be compiled. The following items shall be delivered to the appropriate Department of Recreation and Parks personnel: manufacturers' data, manuals, operating instructions, and keys, as required in Section 38 of Division 1, General Provisions.

4.CONTRACT FINAL INSPECTION (refer also to Section 43 of Division 1, General Provisions): Approximately seven (7) days prior to completion of the Work, the Contractor shall first notify the Department of Recreation and Parks that he desires a Final Inspection of the Project, During this inspection, the Inspector, the Department of Recreation and Parks, the Contractor and other parties concerned only with the contractual requirements of the Work will compile a Final Inspection Correction List, incorporating all items of work and corrections required to complete the Project. This list must be completed with thirty (30) days of the Final Inspection, or a new Final Inspection and Correction List shall be required.

5.GENERAL GRADING All trees to be planted in either an elevated berm or elevated planter. There shall be a minimum of 3' of clean soil between the top of the non permeable soil slab and the area where with the trees are to be planted. Contractor to provide all soil testing on site. Contractor to provide licensed hazardous waste hauler and provide manifest copies to the City prior to completion of the project. Contractor to pay and process a City of Los Angeles Department of Building and Safety grading and haul route permit. If any abandoned oil wells are encountered, the contractor shall contact the State Division of Oil, Gas and Geothermal Resources for inspection and direction. All work within an approximate radius of 50 feet, and or any work that is requiring a access through the radius as indicated above, of any unforeseen oil well shall stop until appropriate direction is received from the City. Contractor shall have identified an area for stockpiling of soil while contamination soil results are being assembled. Stockpile shall be covered with Visqueen and secured until a appropriate site for disposal and or reuse is identified. Site shall be secured with 6 foot temporary chain link fencing for the duration of the contract. During site grading and excavation, an onsite, unarmed security officer is required. Any railroad tracks encountered shall be recycled. Railroad ties shall be disposed of at appropriate landfill. All grading & drainage plans and sportsfield lighting foundations shall be designed, approved, wet stamped, and signed by a California licensed civil engineer.

MATERIALS SUBMITTAL

The Contractor shall submit a minimum of six copies of the Materials List, if applicable, to the Department of Recreation and Parks project landscape architect within ten days of receiving the Notice to Proceed. All submittals shall be sent to the Department of Recreation and Parks Project Landscape Architect at the same time as one submittal package. Any materials substituted for originally specified materials that have been rejected by Recreation and Parks shall have an alternate item resubmitted for approval within one week of the Contractor receiving the notice of rejection.

RECORD DRAWINGS (AS-BUILTS) SUBMITTALS

Record drawings shall reflect any changes made to the plans or specifications during the progress of the work as a result of addenda, change orders or adjustments due to field conditions or plan clarification. They shall also indicate any additional information discovered during the progress of construction that was not a part of the contract documents. All deviations from the specified depth at which materials are constructed shall be shown on the record drawings. Record all appropriate as-built information on the record drawings in red ink. As-built information shall include but not be limited to drain lines, valve locations, mainline locations and mainline wire installed separately from mainline. The record of each trade shall be made on the plan sheets for each trade as provided in the original plan set. The Contractor/RAP Construction Staff shall be responsible for coordinating all sub-Contractors work and shall produce a complete record of all installations, which shall be kept on the job site and updated daily during construction. At the completion of the Work and prior to final inspection, the Contractor shall submit signed 'as-built' blue-line prints to the Department of Recreation and Parks at the Operational Final Inspection, prior to the City's acceptance of the Contract Work, (per Section 39 of Division I of the General Provisions).

√ LAYOUT OF WORK, GRADE SHEET APPROVAL

Grade stakes shall be a minimum size of 1" x 2" and shall be driven a minimum of 12" into ground; each grade stake shall be protected by a flagged lath projecting 24" above ground; grade stakes disturbed by on-site activities shall be reset by the Surveyor. If specified on the plan the Contractor shall have his surveyor provide grade sheets. The grade sheets shall be submitted to the Department of Recreation and Parks for approval one week in advance of any

UNDERGROUND SUBSTRUCTURES

Service lines from other public utilities, including the Department of Water and Power shall be located by notifying **UNDERGROUND SERVICE ALERT at 1 - (800) 422-4133** prior to commencing any excavation. For all other utilities, contact Dig Alert at (800) 227-2600

1.GENERAL EARTHWORK

The Grading Plan when approved shall be on the job at all times.

earthwork shall be 90% relative compaction unless noted otherwise.

All grades between contours and/or spot elevations shall be assumed to be straight grades. There shall be no localized depressions or humps, (308-2.1).

The Contractor shall verify all grades and amounts of cut and fill before commencing work with the project Landscape The area to be filled shall be cleared of all vegetative material, except the existing trees to remain. Protect remaining

trees during all construction All fill soil shall be compacted to 90% relative compaction and the Contractor shall obtain and pay for all soil compaction tests. Locations where compaction testing is required are shown on the plans with the \bigoplus symbol . The Department of Recreation and Parks may modify the exact location in the field, depending on field conditions. The total number of compaction test shall be no less than the number shown by the symbol. Minimum compaction of

Prior to placing fill rip existing subgrade to a depth of 6 inches. Intermix first 6 inches of fill placed with ripped subgrade to eliminate interface lens. Place remaining fill in 8" lifts.

The source of import soil shall be approved by the Department of Recreation and Parks prior to any grading operations. The Contractor/RAP Staff shall be required to provide an Agricultural Suitability soil test to establish the suitability of any imported soil and that soil concentrations of boron and salinity are within agricultural limits. The Contractor shall, at his own expense, amend the soil according to the recommendations of the soils report. Fill material 24 inches, or more, below the finish grade may contain up to 25 percent broken concrete or bituminous paving with maximum dimension of 3 inches of any piece. The top 24 inches of fill may contain up to 10 percent broken concrete or bituminous paving with a maximum dimension of 1-1/2 inches of any piece. Where the plans call for turf, the top 6" of soil shall have no object larger than 1" in least dimension.

The contractor shall be responsible for removal and disposal of all excess soil and debris from the work area, (300-1.3.1, 300-2.6). No soil or debris shall be disposed of on Recreation and Parks Property without the permission of the Department of Recreation and Parks. The Contractor shall conform to Section 7-8.1 of the SSPWC latest edition with the current yearly supplements for

clean up and dust control. Ground water conditions encountered during the course of the work shall be brought to the attention of the Project

If any grading operation covered by this section shall extend into or through, or shall be commenced during the period of October 15 to April 15, the contractor/RAP STAFF shall be required to submit plans of the temporary erosion control methods and devices he proposes to use in connection with the grading operations to be performed during that period. Said plans shall be submitted to the Landscape Architect. The Contractor shall at no additional cost to the Department engage the services of an approved California licensed Soils Engineer and approved soils testing laboratory to provide subgrade, pipe bedding, and fill compaction control. The Soils Engineer shall perform field observation and testing during grading to assist the Contractor in obtaining the

compaction is obtained. Upon completion of grading, the Contractor shall furnish the Department of Recreation & Parks' compaction report, certified by the Soils Engineers, showing the results of compaction tests of fill, subgrade and bedding and certifying

additional compaction effort shall be made with adjustment of moisture content, as necessary, until the specified

proper moisture content, compactive effort and degree of compaction. Where compaction is less than required,

All concrete construction shall be as specified in this Section unless specified otherwise in this Notice to Contractors.

MATERIALS BASE MATERIAL

Base material for Portland Cement concrete shall be (CMB) crushed miscellaneous base, (200-2.4).

that fill, subgrade and pipe bedding compaction complies with the percentage compaction specified.

Placed concrete shall be class 520-C-2500, maximum 4 inch slump. Pumped concrete shall be class 560-E-2500, maximum 6 inch slump. A complete delivery receipt shall be required for each truckload of concrete delivered. The receipt shall be given to the Department of Recreation and Parks, (201-1.1.2).

PORTLAND CEMENT

All cement shall be Type II, low alkali Portland cement conforming to ASTM C150 (201-1.2).

The aggregates for all concrete construction shall be fractured face aggregates obtained from a quarry in the San Gabriel River drainage area only and shall be certified non-reactive by an approved testing laboratory as approved by the Bureau of Contract Administration, (201-1.2.2).

COMBINED AGGREGATE GRADINGS Combined aggregate gradings for Portland Cement shall be as specified under this section, (201-1.3.2).

EXPANSION JOINTS

Expansion joints shall use a 3/8 inch thick asphalt impregnated felt expansion joint.

JOINT URETHANE SEALANT

When specified, expansion joint material shall be urethane elastomeric sealant for concrete pavement shall be Lithoseal Trafficalk-G3 by L. M. Scofield Company, or an approved equal, (201-3). Color to match concrete.

EXPANSION JOINT PREMOLDED ASPHALTIC JOINT MATERIAL When specified, expansion joint material shall be 1/4 inch thick asphaltic joint material as manufactured by Sealtight

Co., or an approved equal, (201-3).

DOWELS (EXPANSION AND END-OF-POUR JOINTS) Shall be grade 40 or grade 60 billet steel, (201-2.2).

END OF POUR JOINTS

End of pour joints shall be 1/4 inch thick asphaltic joint material as manufactured by Sealtight Co., or an approved

COLORED CONCRETE ADMIXTURES

Admixtures for colored concrete shall be Lithochrome Color Hardener by L.M. Scofield Company (800) 800-9900, or Davis Mix-in Colors for concrete by Davis Colors, (800) 800-6856, or an approved equal.

METHODS

SUBGRADE AND BASE PREPARATION AND COMPACTION

Subgrade under all concrete shall be prepared and compacted in accordance with this section (301-1.). Locations where compaction testing is required are shown on the plans with the \bigoplus symbol. The Department of Recreation and Parks may modify the exact location in the field, depending on field conditions, if permission is granted from the Department of Recreation and Parks. The total number of compaction tests shall be no less than two (2) or the number indicated on the plans.

The Contractor shall provide compaction tests for both subgrade and base material, if applicable, at the locations indicated on the construction plans. Results of the compaction tests shall be submitted to the Department of Recreation and Parks for approval prior to the pouring of concrete. Minimum subgrade and base compaction shall be 90% relative compaction.

EXPANSION JOINTS Shall be placed against previously constructed concrete structures or as indicated in the plans (303-5.4.2) and per Recreation and Parks Detail 300 series. $\sqrt{\ }$ CONCRETE SURFACE FINISHING

Concrete walks, pads shall have a medium sand blast finish, unless otherwise noted on the plans. The Contractor shall prepare a minimum two foot by two foot sample for approval by the Department of Recreation and Parks before any concrete is placed, (303-5.5.3). Any sidewalk in the public street right of way constructed as a portion of this contract shall be finished in accordance with City of Los Angeles Public Works standards.

3. DISINTEGRATED GRANITE AND SOIL STABILIZERS

MATERIALS

DISINTEGRATED GRANITE

Disintegrated granite shall be referred to by the abbreviation (D.G.), or referred to as a decomposed granite. All disintegrated granite shall conform to the following grading requirements:

Sieve Designation	% Passing	Sieve Designation	%Passing	
3/8 inch	100	No. 30	40-50	
No. 4	95-100	No. 50	25-35	
N - 0	75.00	N - 100	20.25	

20-25 5-15 No. 200 The portion of D.G retained on the no. 4 sieve shall have a maximum percentage of wear of 50 at 500 revolutions as determined by AASHTO T96-77.

The portion passing a No. 40 sieve shall have a maximum liquid limit of 25 and maximum plasticity index of 7 as determined by AASHTO T89-81 and AASHTO T90-81, respectively.

Crushed aggregate screenings shall be free from clay lumps, vegetative matter and deleterious material.

The stabilizer shall be a non-toxic, colorless, odorless, organic powder that binds D.G. screenings. The stabilizer shall be manufactured by Stabilizer Inc., (800) 336-2468, or an approved equal.

PINE RESIN EMULSION Pine resin emulsion for soil stabilization shall be Road Oyl by Soil Stabilization Products Company, Inc., (209) 383-3296, or an approved equal.

DISINTEGRATED GRANITE AND SOIL STABILIZERS cont.

PORTLAND CEMENT (FOR SOIL CEMENT) Portland Cement shall be Type II, (201-1.2).

4. STRUCTURAL CONCRETE AND MASONRY All work shall conform to the latest edition, L.A. City Building Code (LACBC) in addition to the SSPWC; the LACBC

shall take precedence where conflicts occur with the SSPWC.

CERTIFICATION AND TESTING

As required by the LACBC, certificates of identification and/or testing shall be provided for all concrete, reinforcing steel, concrete block, mortar, and grout materials delivered to the job site.

The following items refer to the corresponding SSPWC subsections in order to resolve conflicts with the LACBC, to stress items of particular concern, or modify, add to, or choose options in the SSPWC.

MATERIALS

CONCRETE SPECIFIED BY CLASS

Concrete is designed for Fc=2000 psi; for durability placed concrete shall be class 560-C-3250, maximum 4 inch slump and pumped concrete shall be class 660-E-3250, maximum 6 inch slump. A complete delivery receipt shall be required for each truckload of concrete delivered. The receipt shall be given to the Department of Recreation and

PORTLAND CEMENT

All Cement shall be Type II, low alkali Portland cement conforming to ASTM C150. (201-1.2). **AGGREGATES**

The aggregates for all concrete construction shall be fractured face aggregates obtained from a quarry in the San Gabriel River drainage area only and shall be certified non-reactive by a testing laboratory as approved by the Bureau of Contract Administration per Section (201-1.2.2).

COMBINED AGGREGATE GRADINGS Combined aggregate gradings for Portland Cement shall be as specified under this section, (201-1.3.2). REINFORCING STEEL

Use ASTM A615 Grade 40 billet steel, (201-2).

EXPANSION JOINTS Use "Sealtight" 1/2 inch thick, full depth, self-sealing asphalt expansion joints by W. R. Meadows Inc. or equal, (201-3).

CONCRETE CURING COMPOUND

Use Type I compound, (201-4).

CEMENT MORTAR In lieu of the class and proportions shown in SSPWC 201-5.1, use Type S mortar, Fc=2000 psi, LACBC 91.2403(g), (201-5, 202-2.1.2).

In lieu of SSPWC 202-1.5.2, use 2000 psi grout per LACBC 91.2403(r), (201-1.5).

CONCRETE BLOCK Use 8" x 8" x 16" lightweight (103 pcf) units conforming with ASTM C90 Grade N-1, (202.2.1).

LUMBER AND PLYWOOD FORMS Formwork shall comply with this section, (204-1).

METHODS

FOUNDATION MATERIAL TREATMENT AND SUBGRADE FOR CONCRETE SURFACES

Footing excavations shall comply with these subsections, (303-1.3). **CONCRETE FORMWORK**

Installation and removal of formwork for concrete footings and structures shall comply with these subsections,

(303-1.3).PLACING REINFORCEMENT

The Contractor's attention is directed to the provisions of this subsection regarding: (1) securing reinforcing steel in position in accordance with the "Concrete Reinforcing Steel Institute" standards; (2) splicing of bars; and (3) bending of bars, (303-1.7). In masonry the thickness of grout between block units and reinforcing steel shall not be less than 1/2 inch.

PLACING CONCRETE

The Contractor's attention is directed to the provisions of this subsection regarding: (1) avoiding concrete segregation; (2) wetting forms and subgrade; (3) consolidation of concrete with vibrators; and (4) provision for construction and expansion joints, (303-1.8).

CONCRETE SURFACE FINISH AND CURING COMPOUND

Surface finish and provision for curing compound shall comply with these subsections, (303-1.9). MASONRY CONSTRUCTION

The Contractor's attention is directed to the provisions of this subsection regarding: (1) workmanship; (2) proper masonry units; (3) metal stops on horizontal reinforcing; (4) thoroughly rodding vertical cores; (5) cleaning cores of debris and mortar; (6) holding reinforcement straight and in place; and (7) cutting masonry with a power driven abrasive saw. If work is stopped for one hour or longer a horizontal construction joint shall be provided by stopping the grout $1 \frac{1}{2}$ inches below the top of block. Masonry shall be laid in running bond, unless otherwise noted, (303-4).

7. IRRIGATION SYSTEMS

MATERIALS

SOLVENT WELDED PLASTIC PIPE

Schedule 40 PVC plastic pipe shall be used for pipe sizes up to and including 1 1/2 inch diameter on both the discharge and supply side of control valves, (212-2.1.3). Class 315 PVC plastic pipe shall be used for pipe sizes from 2 inch up to and including 3 inch diameter.

RESTRAINED PLASTIC PIPE

Class 150, DR 18, C900 PVC pipe shall be used for pipe sizes of 4inch up to and including 10inch diameter.

All remote control valves shall be electrically operated with body of cast brass or bronze construction, (212-2.2.4) and installed per details.

CONTROL WIRE Connection between the automatic controller(s) and the remote control valves shall be made with direct burial 14 gage, AWG-UF, 600 volt, copper wire. Wires shall be provided in the following colors: red, yellow, blue,

green, orange, tan, purple, pink, brown, gray, and white. **CONTROL WIRE CONNECTIONS**

Control wire connections shall be made with 3-M brand of DBY or DBR Direct Burial Splice kits, or approved equal. The splice kit shall consist of a one-piece malleable plastic bulb body with internal locking fingers, filled with re-enterable gel sealant and a Scotchlok Electrical Spring Connector. Materials shall be as follows:

Connector shall be a flame retardant PVC insulator with a steel spring and shell within. Connector shall be a <u>non-crimping</u> system Tube material shall be clear see-through polypropylene.

Gel material shall be hixotropic calcium organic complex.

CONNECTORCOLORNO. AND SIZE OF WIRE3M Model DBYYellowMax. 4-12 gage UF wires3M Model DBRRedMax.

3-14 gage UF wires **√ QUICK COUPLING VALVES AND ASSEMBLIES**

Wire sizes and numbers of wires shall be as shown below:

Quick couplers shall be 1 inch i.p.s., two piece, brass or bronze construction equipped with a cover, unless otherwise specified on plans. The Contractor shall provide one quick coupler key with hose swivel for each five quick couplers installed. Contractor shall supply a minimum of one quick coupler key with hose swivel, (212-2.2.6) and shall be installed per details.

√ VALVE BOXES

Valve boxes shall be of Portland Cement concrete with a cast iron frame and hinged double toggle locking cover. The inside dimensions of the box shall be 10 1/2 inches by 17 1/4 inches, Model 363 1/2 HFL by Eisel Enterprises Inc., or approved equivalent. The cast iron cover shall be permanently embossed, "GV" for gate valve, "RCV" for remote control valves, "QC" for quick coupler valves, MV for Master Valves, or FM for Flow Meter. Paint is not acceptable. Contractor shall supply one (1) valve box cover key for each five (5) valve boxes installed. Provide a minimum of two (2) cover keys, (212-2.2.7). Boxes are to be installed per details.

METHODS

NEW PIPELINE INSTALLATION - GENERAL $\sqrt{\ }$ When pipelines run parallel they shall be separated horizontally by a minimum distance of 12". When pipelines cross each other they shall be separated vertically by a minimum distance of 3".

 $\sqrt{\ }$ No irrigation trenching shall pass closer than eight feet of the base of any tree. No tree root larger than 2" diameter shall be cut without approval of Department of Recreation and Parks Project Landscape Architect.

 $\sqrt{\ }$ Maintain 24 inches of cover over mainlines 3" and smaller in diameter. Mainlines 4" and larger in diameter shall have 30" of cover over the top of the pipe, (308-5.2). All trenching shall be per

COVER OVER LATERAL LINES:

√√ Maintain 12 inches of cover over all lateral lines. Note: F.G. is top of soil and does not include mulch.

Pipe bedding and backfill: bedding shall surround the pipe to one foot above the top of the pipe. Bedding shall be placed in 6 inch lifts. All bedding shall be densified by water jetting. Water jetting shall be sufficient to thoroughly wet bedding material around the pipe, (306-1.2.1). There shall be no rocks over 1/2" in greatest dimension and no organic matter placed in the bedding material. Backfill shall be the material placed above the bedding. Backfill shall be placed in one-foot lifts and densified by water jetting. Jetting shall be continued until backfill collapses and water is forced to the surface, (306-1.3.1). Pipe trenches thoroughly densified by water settling shall have a minimum relative compaction of 85%. There shall be no rocks over 2" in greatest dimension or organic matter in the backfill. Trench areas which exhibit insufficient densification shall be subject to compaction tests as requested by the Department of Recreation and Parks. All such compaction tests shall be at the expense of the Contractor. Additional tests may be required until the 85% minimum compaction is achieved. Finished trenches shall match finish grades flush with adjacent finish grades. The Contractor shall be responsible for maintaining the trenches flush and smooth until final acceptance of the project. Trenches in existing lawn shall be repaired per method A lawn repair of the Landscape Planting section of the Notice to Contractors.

The maximum trench width shall be two and a half diameters of the pipe. Note: Trench depth must be verified by the project Landscape Architect.

PIPES CROSSING UNDER PAVING: Where irrigation piping crosses a vehicular roadway or other paving having a width of less than 25 feet, a PVC Schedule 40 PVC sleeve which is a minimum of two pipe sizes larger than the piping to pass through it, shall

Where irrigation piping crosses a vehicular roadway or other paving having a width greater than 25 feet, a

be jacked under the paving at a depth of 36" minimum. Where remote control wiring crosses under paving having a width of less than 25 feet, a 3 inch PVC Schedule 40 PVC sleeve shall be jacked under the paving at a depth of 36" minimum. All sleeves shall extend 3' minimum beyond the edges of paving.

trench shall be excavated across the roadway or paving to accommodate a Class 315 PVC sleeve a minimum of two pipe sizes larger than the piping to pass through it, at a depth of 36" below the bottom of the paving, as measured from the top of the sleeve. Where remote control wiring crosses under paving having a width greater than 25 feet, a 3 inch Schedule 40 PVC sleeve shall be installed at a depth of 36" below the bottom of the paving, as measured from the top of the sleeve. The backfill of the trench shall be a 2 sack cement slurry. The slurry shall extend from the bottom of the trench to within one inch of the bottom of the existing paving. The trench in the existing paving shall be repaired with a like paving material and join the existing paving both

REMOTE CONTROL WIRING UNDER PAVING

Remote control wire under paving shall be placed in a 3" class 315 PVC sleeve buried at a depth of 36. Roadways less than 25 feet in width shall have the sleeve jacked under the roadway.

FITTINGS ON MAINLINES:

horizontally and vertically.

All outlets from a mainline shall be accomplished with line sized tees with an outlet of the specified size. No saddle tees shall be permitted.

and all soil within 12 inches of the perimeter of the box shall be compacted by water settlement as indicated in the trench repair section of this specification. Boxes are to be positioned per details.

INSTALLATION OF VALVE BOXES

LAYOUT OF PIPING Pipe layout as shown on irrigation plan is schematic. Contractor may route piping in the most expedient

manner consistent with the requirements set forth herein, including avoidance of tree roots. Contractor shall

Boxes shall be set flush with existing grade or grade as established on grading plans, including sloped areas,

adhere to As-Built requirements as shown below. **INSTALLATION OF IRRIGATION HEADS**

Sprinkler heads in lawn areas shall be set flush with finish grade at initial installation and protected during construction. All soil 12 inches from the perimeter of the head shall be compacted by water jetting as indicated in this specification, or set in sand as shown on details.

(Applies to cast iron and brass gear driven rotary pop-up heads only.) The Contractor shall supply to the Department of Recreation and Parks one rotor maintenance kit per 100 heads, or one kit minimum if less than 100 heads, (308-5.4.4).

MAINTENANCE KIT

SPRINKLER HEAD RISER All plastic sprinkler heads shall be installed on swing joint assemblies as shown on details. Swing joint assemblies for Thompson gear driven rotary pop-up heads shall be fabricated of Schedule 40 galvanized steel

METHODS

pipe and fittings as specified in details

NEW PIPELINE INSTALLATION - GENERAL $\sqrt{\sqrt{}}$ When pipelines run parallel they shall be separated horizontally by a minimum distance of 12". When pipelines cross each other they shall be separated vertically by a minimum distance of 3".

 $\sqrt{\ }$ No irrigation trenching shall pass closer than eight feet of the base of any tree. No tree root larger than 2"

diameter shall be cut without approval of Department of Recreation and Parks.

COVER OVER MAINLINES: $\sqrt{\ }$ Maintain 24 inches of cover over mainlines 3" and smaller in diameter. Mainlines 4" and larger in diameter shall have 30" of cover over the top of the pipe, (308-5.2). All trenching shall be per details.

COVER OVER LATERAL LINES:

 $\sqrt{\sqrt{}}$ Maintain 12 inches of cover over all lateral lines.

SPRINKLER HEAD RISER All plastic sprinkler heads shall be installed on swing joint assemblies as shown on details. Swing joint assemblies shall be as specified in details.

AUTOMATIC CONTROL SYSTEM INSTALLATION The foundation of the automatic controller shall be per details. Each remote control valve shall have a separate

24 volt control wire from the automatic irrigation controller. $\sqrt{\ }$ LOW VOLTAGE WIRE CONNECTIONS

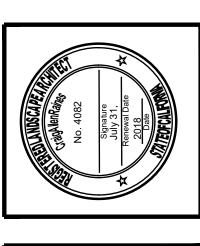
Connectors shall be DBY or DBR as manufactured by 3M Corp. Control wires shall be stripped of 1/2 inch insulation, inserted into the electrical spring connector, and the connector twisted in a clockwise direction until the wires are tight. Insert the completed splice into the gel-filled tube, and check visually to confirm that the wire nut has been pushed past the fingers and is seated in the bottom of the tube. Position wires in wire channels and close insulator cover.

CONTROL WIRE

Connection between the automatic controller(s) and the remote control valves shall be made with direct burial 14 gage, AWG-UF, 600 volt, copper wire. Wires shall be color coded as follows:

CONTROLLER WIRE COLOR	CONTROLLER STATIONS	CONTROLLER STATIONS	CONTROLLER STATIONS	CONTROLLER STATIONS
RED	1	11	21	31
YELLOW	2	12	22	32
BLUE	3	13	23	33
GREEN	4	14	24	34
ORANGE	5	15	25	35
TAN	6	16	26	36
PURPLE	7	17	27	37
PINK	8	18	28	38
BROWN	9	19	29	39
GRAY	10	20	30	40





X Blvd **1** 9160 Δ on E

TRE aurel-Hollyv S MIC

REVISIONS:

PLAN NAME:

SPECIFICATIONS

RAWN BY: APPROVED B Zhiya Huang SUE DATE N.T.S. 09/2022 FILE NO. ROJECT #:

DRAWING NO. TS - 0.1 HEET 2 OF 21 SHEETS

IRRIGATION SYSTEMS cont.

CONTROLLER	TAPE BUNDLE COLOR
А	RED
В	YELLOW
С	BLUE
D	GREEN
Е	WHITE
F	BLACK

INSTALLATION OF IRRIGATION CONTROL WIRING

Wire bundles shall be taped at 5' o.c. Lay bundles in the mainline trench. Do not tape bundles to the mainline piping.

 $\sqrt{\ }$ The Contractor shall run two extra black control wires from the automatic controller to the farthest valve on the system, or to the farthest valve at each end of the controller area, if the farthest area extends in two directions from

Each controller shall have a separate 14 gage, AWG-UF, 600 volt, WHITE common wire for each 10 consecutive

stations on each irrigation controller. Common 1, stations 1-10 stations 11-20 Common 2. Common 3, stations 21-30

Common 4,

Each exterior controller enclosure shall have a ground rod installed if detailed on controller installation detail.

Wire shall not be taped to mainline (308-5.5). If control wires run in same trench as lateral lines, or are dead headed, wire depth shall be maintained at 24". For installation, see details.

$\checkmark \lor$ IRRIGATION SYSTEM FLUSHING AND TESTING

stations 31-40

The irrigation system shall be flushed in the presence of the Department of Recreation and Parks project Landscape Architect. Flushing shall start with the valve closest to the point of connection and proceed with each consecutive valve toward the valve farthest from the point of connection. Each lateral system shall have each riser capped during the flushing commencing with the riser closest to the valve and proceeding to the farthest riser. After the entire irrigation system has been flushed the system shall be pressure tested in accordance with section 308-5.6 of the SSPWC.

 $\sqrt{\sqrt{}}$ The irrigation system mainlines shall be pressure tested following the flushing of the complete system. The mainlines shall be tested for 24 hours at 125 p.s.i. with all control valves in place and closed. During the test, the Contractor shall provide pressure gauges downstream from the backflow device and upstream from the farthest remote control valve in the system. Air pressure testing of the irrigation system is acceptable if approved by the Department of Recreation and Parks.

RECORD DRAWINGS (AS-BUILTS) AND CONTROLLER CHARTS

As built plans shall be maintained daily throughout the construction period and turned over to the Department of Recreation and Parks project Landscape Architect at the Operational Final Inspection, as indicated in the General section of this Notice to Contractors in the Record Drawings Submittal section.

The Contractor shall provide two copies of a controller chart showing the irrigation system installed. The chart shall be done on a half size photographic reproduction of the irrigation plan and shall reflect the as-built data. Each station shall be shown in a different color and control wire locations shall be indicated. The complete plan shall be laminated on each side with a 20 mil acrylic plastic sheet. A 3/4" brass grommet shall be placed in each top corner. The Contractor shall obtain approval of the controller chart from the Department of Recreation and Parks, before proceeding with the plastic lamination.

WARRANTY FOR IRRIGATION SYSTEM WORK

The entire sprinkler irrigation system shall be warranted to be free from defects in materials and workmanship, and installed in accordance with this Notice to Contractors and the SSPWC. The Contractor shall be required to repair or replace any defects in material or workmanship which may develop within one (1) calendar year from the date of acceptance, ordinary wear and tear and unusual abuse or neglect excepted. Further, the Contractor shall be required to make any necessary repairs within 24 hours of notification at no cost to the Department. If the Contractor or his agent fail to make such repairs within the stipulated time, the Department shall make such repairs or have repairs made by a third party and bill the Contractor for all expenses that accrue from making such repairs.

GUARANTEE AGAINST SETTLEMENT

If, within one (1) calendar year from the date of acceptance, settlement occurs along mainlines, lateral lines, at valve boxes, or other irrigation related appurtenances, and adjustments in pipes valves and sprinkler heads ar required to bring the system, sod, or paving to the level of the permanent grades, the Contractor shall make all adjustments without additional cost to the Department, including complete restoration of any planting, paving, or other improvements damaged as a result of settlement.

STEEL PIPELINE

Joints shall be made with Teflon tape applied to the male threads only, (308-5.2.2).

PLASTIC PIPELINE-SOLVENT WELDED OR THREADED ENDS

Prior to the application of the P.V.C. solvent cement, prepare all surfaces to be solvent welded with tetrahydrofuran primer tinted purple. Teflon tape shall be used on all plastic male pipe threads, (308-5.2.3).

BACKFLOW DEVICE INSTALLATION AND CERTIFICATION

The Contractor shall obtain certification of the backflow device and submit two copies of the certification to the Department of Recreation and Parks at the Operational Final. The backflow certification shall be made on the County Health Department standard form and filed with the County Health Department, Cross Connection Section, Room 150, 2525 Corporate Place, Monterey Park, CA, 91754. The contractor shall paint all backflow prevention devices above ground with two coats of forest green enamel. Mask all identification tags prior to painting, (308-5.3). After certification remove all test cocks, replace with threaded brass plugs, and deliver test cocks to the Department of Recreation and Parks.

6. CHAIN LINK FENCING AND MISCELLANEOUS METAL CONSTRUCTION

MATERIALS

$\sqrt{\sqrt{}}$ CHAIN LINK FENCING

Chain link fencing materials shall be as specified in details RP 500-506 and Section (206-6).

√√ Pipes for posts, braces and rails shall be Class 1, Schedule 40, ASTM F 1083 or, Class 1A, with a minimum 50,000 psi yield strength. Class 1 pipe shall be galvanized as indicated in this section of the Notice to Contractors. Class 1A pipe shall have a minimum hot dipped zinc coating of 0.9 oz./Sq. Ft., 15 micrograms of chromate per square inch and a minimum or 3 mils of acrylic coating on the exterior of the pipe. The interior coating of Class 1A pipe shall be hot dipped galvanized with .9 oz/ Sq. Ft. Zinc. Materials for chain link fence posts, rails and braces shall be sized as

NOMINAL SIZE (inches)	ACTUAL O.D. (inches)	CLASS 1 PIPE Wall Thickness	CLASS 1 Weight LBS per lin. ft.	CLASS 1A PIPE Wall Thickness	CLASS 1A Weight LBS/L.F. (pounds)
1 1/4"	1 5/8"	.140	2.27	.110	1.82
1 1/2"	1 7/8"	.145	2.72	.120	2.28
2"	2 3/8"	.154	3.65	.130	3.12
2 1/2"	2 7/8"	.203	5.79	.160	4.64
3"	3 1/2"	.216	7.57	.160	5.71
3 1/2"	4"	.226	9.11	.160	6.56
4"	4 1/2"	.237	10.79	NA	NA
6"	6 5/8"	.280	18.97	NA	NA

CHAIN LINK FENCING AND MISCELLANEOUS METAL CONSTRUCTION cont.

CHAIN LINK FABRIC

Galvanized steel chain link fabric shall conform to ASTM A 392, Class 2, 1.20 0z./Sq.Ft. zinc. Fabric shall be 9 gauge and be woven in a 1 1/2" mesh unless otherwise indicated on the plan. Top and bottom selvages shall be knuckled.

PVC coated galvanized steel fabric, when specified, shall conform to ASTM F 668, Class 2b, "fused and adhered", and

meet the galvanizing requirements contained in this section of the Notice to Contractors, (206-6.3).

All structural steel shapes shall be as specified in the applicable detail.

Where called out, metal products shall be hot dipped galvanized in accordance with **TABLE 210-3.2(A)** of the

V√ MANUFACTURER'S CERTIFICATE OF COMPLIANCE

The manufacturer of the Chain link fabric, fence posts, rails and braces shall provide the Contractor a Certificate of

compliance for each shipment sent to the project site. The Certificate shall state that the materials delivered conform

the specification for materials as indicated in Section 8 of these Notice to Contractors. The Certificate of Compliance

shall be delivered to the Construction Manager before any fencing materials are installed at the project site.

REPAIRING OF DAMAGED GALVANIZED SURFACES Galvanized surfaces which have been damaged in transport or during installation shall be re-coated using the

metalizing process or zinc oxide, zinc dust paint per Section 210-3.5 of the Standard Specification.

TUBULAR STEEL SHAPES

Cold formed shapes for tubular steel fencing shall conform to ASTM A 500, Grade B, in the size and wall thickness shown on the plans and details. Unless specified on the plans all post and rails shall be 3/16" thick. All pickets for fencing shall be 11 gauge.

$\sqrt{\sqrt{}}$ TUBULAR STEEL WELDING

Shall conform to the AWS code for procedures, appearance and quality. All welds shall be ground smooth. All fabricated metal fencing panels shall be shop assembled and welded.

V PAINTING (TUBULAR STEEL AND CHAIN LINK FENCING WHEN REQUIRED)

"Factory" coated tubular steel fencing or chain link fencing shall be exempted from this requirement. All other shop fabricated tubular steel fencing or fencing constructed on site shall be painted in accordance with the requirements for painting "Ferrous Metal (Non-galvanized) Surfaces" below. The two finish coats shall be black unless otherwise specified.

METHODS

Chain link fence shall be installed and stretched tight between posts.

All connection bolts shall not extend more than 1/4 inch past the end of the nut and be free from burrs.

Prior to priming and painting, all steel shall be made free of loose mill scale, rust, oil and grease. Welds shall be smoothed by grinding. Damage to "factory" coated tubular steel or chain link fencing shall be repaired after installation by sanding damaged paint surfaces and by applying one coat of manufacturer specified primer and two new coats of specified color coat.

7. PAINTING

MATERIALS

Paint systems, catalog names, and product numbers listed below are based on products of Dunn-Edwards Corporation. This shall be considered the standard of quality against which the Department of Recreation and Parks will judge equivalency. Equivalent materials from alternate manufacturers will be considered as an approved equal. Contractor's material submittal for proposed alternate must include complete material specifications from manufacturer. Paint systems described below are for specific surfaces as indicated. In addition to the information provided herein, paint materials shall also be governed by the requirements set forth in section 210-1 of the SSPWC.

Ferrous Metal Tubular Shapes (Non-Galvanized), Semi-Gloss

Finishina

Painting Sequence	Finishing Schedule	Recoat And Drying Time	Coverage At Required Wet Film Thickness	Required Wet Film/Dry Film Thickness
1 st coat: Synthetic	Corrobar	Min. 24 hrs.	450 square feet	3.5 wet mils;
alkyd white corrosion inhibiting primer	(43-5)	Max. 72 hrs.	per gallon	2.0 dry mils
2 nd coat: Semigloss	Permashee	Dry to touch: 30	375 square feet	4.2 wet mils;
enamel acrylic latex	n (W 901)	min.; Recoat: 4	per gallon	1.5 dry mils
exterior enamel		hrs.		
3 rd coat: Semigloss	Permashee	Dry to touch: 30	375 square feet	4.2 wet mils;
enamel acrylic latex	n (W 901)	min.	per gallon	1.5 dry mils
exterior enamel				

Non ferrous metals (Galvanized steel, Aluminum, Cor-Ten® Steel), Semi-Gloss

Recoat And

Coverage At Required Wet

	Schedule	Drying Time	Required Wet Film Thickness	Film/Dry Film Thickness
Pre-coat: galvanized steel only. Acid etch*	Galva-etch (GE 123)	n/a	n/a	n/a
1 st coat: Alkyd primer	Galv-Alum (QD 43-7)	Dry to touch: 30 min.; recoat: 2 hrs. † Max. 48 hrs.	350 square feet per gallon	4.6 wet mils; 2.0 dry mils
2 nd coat: Synthetic alkyd white corrosion inhibiting primer	Permasheen (W 901)	Dry to touch: 30 min.; Recoat: 4 hrs.	375 square feet per gallon	3.5 wet mils; 2.0 dry mils
3 rd coat: Semigloss enamel acrylic latex exterior enamel	Permasheen (W 901)	Dry to touch: 30 min.	375 square feet per gallon	4.2 wet mils; 1.5 dry mils

* Galva-etch is a water reducible acid pre-treatment for galvanized metals. Do not use on

† Recoat time for Galv-Alum is 2 hours if material is sprayed, 16 hours if brushed or rolled. Second coat must be applied within 48 hours

Primers, Sealer, and Undercoaters

Painting Sequence

Alkyd based	Block-it (QD	Dry to touch: 30	435 square feet	3.7 wet mils;
	42-56)	min.; Recoat: 1	per gallon	1.5 dry mils
	Quick-dry	hr.		
	pigmented			
	primer/sealer			

PAINTING cont. **METHODS**

Refer also to section 310-1of the SSPWC.

Colors shall be selected from color chip samples provided by manufacturer of paint system approved for use by the

Department of Recreation and Parks project Landscape Architect.

CONDITION OF SURFACES TO BE PAINTED

Contractor shall verify condition of surfaces to be painted prior to commencement of painting work. Work of other trades that been left or installed in a condition that is not suitable to receive paint, stain, or other specified coatings shall be immediately called to the attention of the Department of Recreation and Parks. Painting of defective or unsuitable surface implies acceptance of the surfaces.

PROTECTION OF EXISTING WORK

The Contractor shall take all necessary precautions to protect previously installed work and materials which may be affected by work. Items to be protected include, but are not limited to, turfgrass, shrubs, trees, ground cover, prefinished surfaces, and adjacent surfaces. Contractor shall furnish at his expense sufficient drop cloths, shields, and other protective devices necessary to prevent spray or splatter from fouling surfaces not being painted. Contractor shall be responsible for protecting equipment and fixtures from damage resulting from use of fixed, movable and hanging scaffolding, planking and staging, (310-1.4) Damaged equipment to be repaired or replaced at contractor's expense.

PROTECTION OF NEW PAINTING

"WET PAINT" signs, barricades, and such other devices as are required to protect newly finished surfaces shall be provided. Contractor shall be responsible for removal of signs protective materials, and temporary protective wrappings provided by others for protection of their work after completion of painting operations.

SURFACE PREPARATION, GENERAL

The Contractor shall perform preparation and cleaning procedures in strict accordance with coating manufacturer's instructions for each substrate condition, (310-2)

$\checkmark \checkmark$ SURFACE PREPARATION FOR GALVANIZED SURFACES

Galvanized surfaces shall be prepared for painting in accordance with section 310-3 of the SSPWC.

$\sqrt{\ }$ SURFACE PREPARATION FOR WOOD SURFACES

Wood surfaces shall be prepared for painting in accordance with section 310-4 of the SSPWC.

Application methods and techniques that are best suited for the materials and surfaces to which coatings are being applied

The Contractor shall apply painting and finishing materials in accordance with the manufacturer's printed instructions.

The number of coats specified is the minimum that shall be applied. All undercoats shall be tinted to the approximate color of the finish coat. The Contractor shall apply additional coats when undercoats, stains, or other conditions show through the final paint coat, until paint film is of uniform finish, color and appearance.

Each material shall be applied at not less than the manufacturer's recommended spreading rate and mil thickness. The total dry-film thickness of coatings shall not be less than 1.2 mils for each required coat.

CLEANING, TOUCH-UP AND REFINISHING

The Contractor shall remove all spattering, spots and blemishes caused by work done throughout the work period. Upon completion of painting, the Contractor shall remove all rubbish, paint cans and accumulated materials resulting form work and dispose of off site. All areas of work shall be left in a clean, orderly condition. Runs, sags, misses, holidays, stains, or any other defects in the painted surfaces, including inadequate coverage and mil thickness, shall be satisfactorily touched up, refinished, or repaired a necessary to produce a result satisfactory to the Department of Recreation and Parks project Landscape Architect.

8. LANDSCAPE PLANTING

MATERIALS

AMMONIUM PHOSPHATE

Shall be a standard agricultural grade of ammonium phosphate having guaranteed analysis of 16-20-0.

Shall be agricultural grade.

ESTABLISH - GENERAL PURPOSE FERTILIZER(Not intended for soils with Native Plant Materia) Shall have a minimum analysis of 1-1.3-5, (N-P-K), derived from rock phosphate, peat moss, chicken manure, sand,

sulfate of potash, gypsum, and EDDHA chelate. As manufactured by Earth Works Soil Amendment, Inc., (310) 322-9702, WEED SUPPRESSION (NON-HERBICIDE WEED REMOVAL) or an approved equal.

HYDROSEED MULCH FIBER

Shall consist of virgin wood fiber of Aspen or Alder. It shall <u>not</u> contain any waste paper, newsprint or straw material. The mulch shall contain a green dye to facilitate application. Fiber shall be as manufactured by Conwed Co., (Green Tag), Silva-Fiber by Weyerhauser Co., or an approved equal, (212-1.2 (e)). Submit spec to the project Landscape Architect prior to start of work.

HYDROSEED STABILIZER

Shall consist of natural muciloid materials supplied by Ecology Controls M-binder, (805) 684-0436, no equal.

potash, gypsum. As manufactured by Earth Works Inc., (310) 322-9702, or an approved equal.

Shall have a minimum analysis of 12-0-0,(N-P-K), derived from feathermeal. As manufactured by Earth Works Inc., (310)

322-9702, or an approved equal.

NITROFORM UREAFORM Shall be a standard commercial grade of nitroform having a guaranteed analysis of 38-0-0.

ORGANIC AMENDMENT

Shall be type I organic soil amendment, consisting of nitrolized fir shavings.

OVERSEED TOPDRESSING, EARTH WORKS ORGANIC TOPDRESSING

Shall be, derived from composted wood products, peat moss, chicken manure and a wetting agent. As manufactured by Earth Works Inc., (310) 322-9702, or an approved equal.

Potassium sulfate Shall be a standard agricultural grade of potassium sulfate having guaranteed analysis of 0-0-50.

Shall be a water-soluble herbicide for non-selective control of weeds containing 480 grams per liter of the active

ingredient Isopropylamine salt of N-(phosphonomethyl) Glycine (Glyphosate) per U.S. gallon, as manufactured by

Monsanto Chemical Company, or approved equal.

PRE-EMERGENT HERBICIDE Shall be Balan Granular, by Elanco, or an approved equal. All pre-emergent herbicides, when required, shall be specified and applied by a licensed Pest Control Advisor.

Shall be fertilizer tablets shall be Agriform 21 gram, 20-10-5, available from Western Farm Service, (805) 487-4961.

MULCH

Shall be seasoned tree chip mulch, free all foreign matter including weed and tree seeds. Mulch chip size shall be minimum one (1) inch in diameter and not more than two (2) inches in diameter. Submit sample of mulch and source to Landscape Architect/ The Department of Recreation and Parks for approval prior to application.

WATER HOLDING POLYMER Shall be "Broadleaf P-4"

METHODS

TOPSOIL PREPARATION - GENERAL

The type and thickness of topsoil shall be as shown on the plans. If not shown, the topsoil shall be the existing class "C" on-site topsoil. Remove all stones over 1 inch in greatest dimension, to a depth of 6 inches below finish grade, (308-2.3.1).

Prior to planting, the top six (6) inches of all areas (including slopes) shall be free of weeds, stones, and other deleterious matter one (1) inch in diameter and larger.

RAP STAFF/ CONTRACTOR TO: Provide agricultural suitability tests from a approved Lab for all areas that are to be planted. Depth of test to coincide with size of material to be planted, i.e.: bore depth fo turf 6, 12" for shubs and 24" for trees. Suitability text to be given to the project Landscape Architect. Contractor/RAP staff to amend soils as recommended on the soils report. Soils report recommendations shall supercede amendments specified here within.

TOPSOIL PREPARATION

- If not otherwise specified, all lawn and ground cover areas shall receive the following soil preparation: 3 cubic yards, Type I organic soil amendment per 1,000 sq. ft., (.003 CY/Sq.Ft.)
- 75 lbs of Establish per 1,000 sq.ft., (.075 Lbs./Sq.Ft.) 5 lbs. of Feathermeal, 12-0-0, per 1,000 sq. ft., (.005 Lbs./Sq.Ft.)
- The soil preparation materials shall be cultivated into the soil to a depth of 6 inches minimum and thoroughly watered, (308-2.3.1).

LANDSCAPE PLANTING cont.

FINISH GRADING (FOR LAWN AREAS) Finish grading of lawn areas shall take place after the soil has dried out to a workable condition following the soil preparation operations. The soil shall be remodeled and smoothed to the required grades and contours, then rolled in two directions at right angles with a water ballast roller weighing 200 to 300 pounds. Any resulting irregularities in the grade after the initial rolling shall be re-raked, cut or filled, then re-rolled until the grade is free from irregularities. No heavy objects shall be taken over the areas at any time. The final finish grade shall be uniform,

without abrupt changes in grade, within one-tenth of a foot of the grades shown on the plan, and approved by the Department of Recreation and Parks project Landscape Architect prior to seeding, (308-2.4).

WEED ABATEMENT ("GROW AND KILL")

Weed abatement shall apply to all turf and planting areas. The abatement operation shall be commenced only after removals, grading, hardscape, construction, installation of irrigation system, soil preparation, and fine grading of turf and planting areas have been completed.

NOTE: It is required that herbicides be applied by a licensed **PEST CONTROL APPLICATOR.**

CONTRACTOR RESPONSIBILITY DURING WEED ABATEMENT OPERATION AND

APPLICATION PRECAUTIONS

The Contractor/RAP staff shall abide by all laws and codes governing weed abatement operations including but not limited to CAL-OSHA requirements and The Healthy School Act which includes 72 hour notice to employees and patrons, submittal of a "Pest Control Recommendation Form" to Recreation and Parks, and a completed and accurate MSDS (Material Safety Data Sheet) to be at the site of application. The area of application shall be posted as such and barricaded for public safety and information. On sites over ½ acre in size the contractor shall utilize a Department of Recreation and Parks approved plan of phasing the application.

The Contractor/RAP staff is responsible or any and all damage done to plant materials outside of the treatment area. Contractor shall replace, in kind and size, any plant material damaged or killed through the application of herbicide.

Any Contractor, who is obligated under contract with the Department for the construction or refurbishment of a park facility that involves the intended use of herbicides or other pesticides, must first notify the pest management supervisor of the Forestry Division. Prior to any approved pesticide applications at any recreation/child care center, the contractor is also required to notify the recreation director-in-charge at least 72 hours in advance of the date/s of application. This is to conform to the State of California Healthy Schools Act of 2000(AB2260). Also, all pest control work performed at any facility should fall within the guidelines of the Department's IPM programs. In addition, each individual project will require a written recommendation by a licensed Pest Control Advisor for any pesticide application.

Any questions regarding pesticide application and procedures at Recreation and Parks facilities shall be directed to the Department of Recreation and Parks and the Department's Forestry group, Vegetative Management (213)

In addition to the afore listed responsibilities the following precautions shall be observed in handling and applying

- 1. Before applying, Contractor shall read and understand all instructions provided by the manufacturer. 2. Product shall not be used when winds are gusty or in excess of 3 miles per hour, or when any other conditions
- exist, which would result in drift. 3. Avoid combinations of pressure and nozzle type or adjustment that result in mist.
- 4.Do not apply during rain, or if rain is forecast within twelve hours. If rain occurs within twelve hour period, material must be reapplied after plant growth has dried out. 5. Contractor shall observe extreme care not to allow spray to contact desirable plant material. Use cardboard, plywood, or other appropriate material to shield plant materials outside of the treatment area from overspray.
- 6.Do not apply to bare ground. 7.Do not add any other products to any herbicide mix, including spreader stickers or surfactants, unless required by the label directions and approved by the Department's Pest Control Advisor (PCA).

WEED ABATEMENT: GROW AND KILL METHOD

Contractor shall follow the "grow and kill" steps set forth below:

- Step 1. Clear site of all dead or living vegetative growth by hand or mechanical means.
- Step 2. Thoroughly water all turf and planting areas daily to keep soil evenly moist for a period of at least two Step 3. At the conclusion of the growth period, treat all plants within the treatment area with Roundup at an
- application rate of five (5) quarts of Roundup mixed in 50 gallons of clean water per acre applied by spraying. Thoroughly moisten all plant material with herbicide.
- Step 4. Do not water or otherwise disturb treated areas for a period of two (2) weeks. After two week kill period, remove all dead plant growth. If any living plants are observed, entire plant, including roots, shall be removed by hand. Minimize physical disturbance of the soil.

Weed suppression, shall apply to all turf and planting areas. The suppression operation shall be commenced only

after removals, grading, hardscape construction, installation of irrigation system, soil preparation, and fine grading of turf and planting areas have been completed. Contractor shall thoroughly water all turf and planting areas for a period of two weeks minimum prior to commencing removal. Contractor shall clear site of all dead vegetation and living weeds by hand or mechanical means. All removed vegetation shall be properly disposed of off site and site to be inspected by the project Landscape Architect prior to commencement of work.

TREE AND SHRUB PLANTING Plant pits for all 1 gallon, 5 gallon, 15 gallon, and all boxed size trees, shall be twice the width and equal to the depth of the container rootball. Note that this requirement differs from the SSPWC (308-4.5).

Shall have a minimum analysis of 1.2-1.4-5, (N-P-K), derived from rock phosphate, peat moss, chicken manure, sulfate of All plant pit backfill mix to be amended per Agricultural Suitibility test recommendations that had been performed by approved Lab.

> Unless otherwise specified, the backfill mix for all plants shall be 60% percent on site soil and 40% percent Type I organic soil amendment and 1 lb. of "Establish," general purpose fertilizer per gallon of container, or 1 lb. per each 4" of box size. "Broadleaf P-4" water holding poylmer shall also be added to the backfill mix at the rate of 1 oz. per foot of rootball diameter. Backfill shall be native soil where native plant material is used.

Unless plant material is native, Each plant pit shall also receive "Agriform" slow release fertilizer tablets, 21 gram, 20-10-5, as shown in the relevant planting details, and as follows:

- 1 gallon 1 tablet 5 gallon - 2 tablets
- 15 gallon 6 tablets

Larger than 15 gallon size - 2 tablets per half inch of trunk diameter Space tablets evenly around the perimeter of the rootball, approximately 3 inches below finish surface. After shrub or

tree has been planted, water by hand to hydrate polymer.

Remove all watering basins around trees planted in lawn areas at the end of the maintenance period. All trees planted in lawn areas shall have a 36 inch diameter unplanted area around each tree.

Irrigation trenches shall be fully compacted and the grade brought flush with the adjacent undisturbed finish grade.

Irrigation trench areas and areas where equipment has damaged the existing lawn shall be seeded per this section.

Sow seed at a rate of three (3) pounds of common Bermuda per 1,000 sq. ft. and six (6) pounds of perennial ryegrass per 1,000 sq. ft. Mulch all seed with 1/4"(or 3/4 cubic yard per 1,000 sq. ft.) of Bio-organic Finale. Verify seed mix

Alternate method: Existing sod may be carefully cut, removed and reused to sod trenches after backfilling and densification.

with the Project Landscape Architect prior to planting

METHOD "A" LAWN PLANTING - REPAIR, SEEDING

The sod shall be machine cut to between 1/4" and 5/8" thick, not including top growth or thatch. Sod shall be laid on a grade which has been amended and finish graded in accordance with the topsoil preparation and finish lawn grading specifications of the Notice To Contractors. The sod strips shall be laid tight against the adjacent strip with adjacent ends forming a running bond pattern. After laying the sod, roll with a minimum 300 lb. water ballast roller and irrigate. The sod shall be as specified on plans.

All planting areas except lawn shall receive a three (3) inch deep layer of tree chip mulch per the Planting Details and this Notice to Contractor Materials list. Mulch shall be spread evenly throughout planting beds and tree watering basins. Do not bury ground cover. Mulch to be kept away crown of the root ball.



X X m 4 Ω S

770 Nor

REVISIONS:

PLAN NAME:

SPECIFICATIONS

MIC

RAWN BY: APPROVED B Zhiya Huang Gongying Pu SUE DATE N.T.S. 09/2022 FILE NO. ROJECT #:

DRAWING NO. TS - 0.2

HEET 3 OF 21 SHEETS

LANDSCAPE PLANTING cont.

MAINTENANCE AND PLANT ESTABLISHMENT

The Contractor/RAP Construction staff shall be responsible for maintenance within the area of work throughout the period of construction and the plant establishment period. The maintenance shall include continuous operations of watering, the removal of all weeds in planting areas and all broad leaf weeds in lawn areas, mowing, rolling, trimming, edging, cultivation, fertilization, spraying, control of pests, insects and rodents, reseeding, plant replacement (irrespective of cause), or any other operations necessary to assure normal plant growth and the collection and removal of all trash daily. Any malfunctions of, or damage to, the irrigation system caused by the Contractor or RAP staff in the prosecution of his work shall be repaired within 24 hours.

The plant establishment period shall be for a period of 49 days unless extended as described in this section. The plant establishment period shall be started when all planting and related work has been completed, in accordance with the contract documents. The beginning of the plant establishment period shall be determined by an on site review by the Department of Recreation and Parks project Landscape Architect. Trees and shrubs shall be healthy and vigorous at the completion of the maintenance period. Broken or vandalized tree stakes shall be repaired to a condition as initially installed within seven (7) days of damage.

All lawn areas shall have 95 percent coverage with bare areas not exceeding three square inches. All lawns shall be of the grass specified and be free from all broad leaf weeds. The lawn shall not be allowed to grow higher than three (3) inches and shall be mowed to a one and one half (1 $\frac{1}{2}$) inch height. The lawn shall be mowed at least twice during the plant establishment period.

RAP Staff shall maintain the area of work at maximum seven (7) day intervals and perform any needed tasks to keep the plants in a optimum growing condition.

Five weeks after lawn seeding the RAP staff shall apply a slow release 38-0-0 granular fertilizer at a rate of 15 pounds per 1000 sq. ft. to all lawn areas. The fertilizer shall be applied in the presence of the Department of Recreation and Parks.

The RAP staff shall immediately replace any and all plant materials and/or grass which, for any reason dies or is damaged while under the Contractors care. Replacement shall be made with seed and/or plants as indicated or specified for the original planting.

All shrubs and ground covers shall be guaranteed for a period of ninety (90) days from the end of the plant establishment period. All trees and shrubs 15 gallon size or larger shall be guaranteed for a period of one (1) year from the end of the plant establishment period.

The designated plant establishment period is part of the total contract time. The plant establishment period will be extended at fourteen (14) day intervals if, at the end of the plant establishment period, the planting, irrigation and other improvements that do not reflect the intent of the plans .

GENERAL ELECTRICAL REQUIREMENTS

<u>GENERAL</u>

DESCRIPTION

- **A.** Comply with all provisions of the General Conditions, Supplementary Conditions and General Requirements as applicable to work of all Sections of Division 16 (CSI) concerning definitions, guarantees, submittals, as-builts, clean-up, etc.
- **B.** ALL WORK TO BE DONE IN ACCORDANCE WITH THE STANDARD SPECIFICATIONS FOR PUBLIC WORKS CONSTRUCTION (SSPWC) UNLESS OTHERWISE SPECIFIED.
- **C.** All work of this Division shall be coordinated with work of other trades.

SCOPE

- D. Required: Provide all labor, materials, equipment, tools and appliances required to furnish and install all electrical work as required for the project. Submit drawings of intended system. Drawings should include but are not limited to the following:
 - 1. All construction power and lighting and power for testing equipment and systems through final acceptance of test.
 - 2. Power and lighting service raceway(s) underground from the property line to (an on-site padmount transformer) (an on-site transformer vault) the main service switchboard(s). A ()ampere, ()volts, ()phase, ()wire underground supply from the transformer(s) to) (the main service switchboard(s)). Note: Parenthesis with double underlining indicate choices to be made by the specifier.
 - 3. Complete lighting and power system(s) including branch circuits, fixtures, outlets, lamps, switches, controllers, and auxiliary equipment
 - 4. Complete distribution system(s) including switchboards, panelboards, transformers, feeders, and auxiliary equipment.
 - 5. Complete system of exterior (vandal resistant) lighting.
 - Underground service conduits from property line to ______
 - 7. Complete Grounding System.
 - 8. Complete Intercom System(s)
 - a. Telephone system, including service raceways, cabinets, backboards, grounding, and ac power provisions.b. Television antenna and coaxial cable distribution system.
 - Distribution for emergency power system including but not limited to a central battery inverter, lighting panelboard and branded circuit wiring.

10. Conduit System including backboards, pullboxes, wiring devices, grounding, etc. for the following as applicable:

- c. Telephone System
- d. Television antenna and coaxial cable distribution.
- 11. Control wiring and devices for equipment specified in Sections of Division 16 and other Technical Sections, <u>except</u> where specifically indicated.
- 12. Complete and Operable Fire Alarm System.
- Connection and testing of electrical equipment and controls specified in Division 16 and other technical sections, except where specifically indicated or noted elsewhere on the Contract Drawing or in the Specifications.
 Applicable excavating, trenching and backfilling.

WORK NOT INCLUDED

- **E.** Furnishing all electrical or partially electrically devices related uniquely to mechanical equipment and only as specified in the Mechanical Division 15.
- **F.** Furnishing and installing of all motors.

LEGAL REQUIREMENTS AND STANDARDS

- G. Required: Comply with the latest, as applicable and effective, during the progress of Contracted Work.
 - 14. Latest Los Angeles City Electrical, Fire and Building Codes and U.B.C. Supplement.

 - 16. (CAL/OSHA) California State Occupational Safety and Health Act.

15. California State Administrative Code, Title 24, State Building Standard.

- 17. California State Fire Marshal Standards.
- 18. Los Angeles City Department of Water and Power.
- 19. U.L. Underwriters Laboratories Inc.
- 20. NEC National Electric Code.
- 21. ASTM American Society of Testing and Materials.
- 22. Current publications of the National Fire Protection Association.
- 23. National and American Standards Association.

H. General Compliance As Applicable

- 24. Drawings and specification requirements shall govern where they exceed Code requirements.
- 25. Where requirements between governing Codes and Regulations vary, the more restrictive provision shall apply.
- 26. Nothing contained in Contract Documents shall be construed as authority or permission to disregard or violate legal requirements.

GENERAL REQUIREMENTS

I. <u>Permits and Inspections</u>:

- 27. Apply and pay for all required electrical work (construction and installation) prescribed by legally constituted public authorities.
- 28. Arrange and pay for all required inspections or examinations and shall deliver "certifications" of such inspections to the Architect or City Engineer prior to acceptance of the electrical work. Obtain approved plans from the Los Angeles City Department of Building and Safety.

. <u>Site Inspections</u>:

- 29. Carefully examine the job-site and existing facilities and prepare the Contract Drawings for work coordination.
- 30. By act of submitting bid, it will be deemed the Contractor has made required inspections and has accepted such job-site conditions and has made allowances thereof in the preparation of "Bid" figures.
- **K.** <u>Verification of Dimensions</u>: All dimensions (scaled, figured or noted) are approximate, given for estimating purposes. Before proceeding with work Contractor shall carefully check and verify all dimensions, sizes, etc. and shall assume full responsibility for proper fitting in and attachment of all materials and equipment to other equipment and to the structure.
- L. <u>Examination of the Contract Drawings</u>:
 - 31. No contract drawings are provided. Contractor to provide all relative documentation required successfully install electrical system. Plans shall be stamped by a licensed, by the state of California, Electrical Engineer.

M. Substitutions

32. Items, articles or products named on the Contract Drawings and in the Specifications are intended to establish a standard of quality and required functional performance.

N. <u>Submittals</u>

- 33. Prepare, review and coordinate schedule of submittals, determining necessary lead time for preparation, submitting, checking, and ordering and delivering materials and equipment to the job-site for timely arrival and conformance with the overall Construction schedule.
- 34. All submittals will be checked for general compliance with Specifications only.
- 35. Shop drawings shall be submitted in completed groups of materials (i.e., all lighting fixtures or all switchgear, etc.). The Contractor shall add and sign the following paragraph on all equipment and materials submitted for review.
- e. "It is hereby certified that the (equipment) (material) shown and marked in this submittal is that proposed to be incorporated into the project; is in compliance with the Contract Drawings and Specifications and can be installed in the allocated spaces".
- f. Failure to add the above written statement for compliance will result in return of submittals to be reviewed.
- 36. All required submittals on electrical items and equipment shall include complete catalog information such as construction ratings, insulation systems, including manufacturer's certification that items or equipment meet or exceed U.L. and Trade Standards, and the Specifications.
- 37. Equipment Floor Plans: Submit after approval of material and/or equipment is secured. Prepare for each electrical equipment room drawn to 2" = 1'0" scale. Layout drawing shall be to exact scale.
- 6. Materials list of items and equipment proposed to be provided for the work of this Division 16 and shall include the following as applicable:
 g. Service and distribution switchgear.
 - h. Motor control centers.
 - i. Central battery inverter.
 - j. Lighting panelboards.
 - k. Dry type transformers.I. Conduits.
 - m. Conductors.
- n. Electrical equipment layout at 2" = 1'-0" scale indicating exact dimensions of equipment, clearances, housekeeping pads.
- o. Disconnect switches, pull boxes and fuses.
- p. Lighting fixtures.
- q. Fire alarm and detection system.
- r. Control devices, standard and special receptacles, switches and finish device plates.
- s. Cabinets for signal and telephone systems, special terminals and cabinets.
- t. Vibration isolators, including lateral and vertical seismic restraints.
- u. All fabricated equipment.

u.Clock and program system.

v.Time clocks, contactors, control switches, etc. including wiring diagrams and sequence of operation.

O. Special Submissions:

38. Test Reports For The Following:

- w.Ground fault devices.
- v. Voltage Readings: Distribution, service and motors.

x. Megger Readings: Ground system, motors, feeders and switchgear.

- z. Fire alarm system.
- 39. Maintenance service and operating manuals for all equipment.
- 40. Items as outlined in other Sections.
- P. "No Exceptions Taken": Be responsible for equipment ordered and/or installed prior to receipt of shop drawings returned from the Architect bearing the Electrical Engineer's stamp of "No Exceptions Taken". Corrections or modifications to equipment as noted on shop drawings shall be performed or equipment removed from the job site at request of Architect without additional compensation.
- Q. <u>Disapprovals</u>: Any article or equipment supplied by the Contractor disapproved by the Architect or City Engineer as not conforming to the Specifications or not of proper quality or grade or suitability shall be deleted and suitable article or equipment be provided in lieu thereof in conformance with the Specifications at no added cost to the City.

R. <u>Terminology</u>:

*Note: Specifier should name at least two manufacturers plus the words "or equal".

- S. <u>Contract Drawings</u>: Make such drawings sufficiently complete for the proper installation and operation of the proposed materials or equipment, and for construction by all of the involved trades of the proposed revisions.
 - The cost of the drawings and any revisions to them do to review process comments shall be borne by the Contractor.
- Record Drawings: Provide as-built record drawings for all work done. See also applicable provisions of THE GENERAL
- **U.** Operation and Maintenance Manuals: Prior to final acceptance of Contracted Work by the City, furnish 4 bound copies of operation and maintenance manuals for each electrical equipment, as required in this Section. The contents shall include description of equipment, names of manufacturers, parts lists, model numbers, maintenance schedules, location of nearest facility for replacement parts or service, wiring and connection diagrams, internal schematic drawings, and other electrical/mechanical data necessary for operation and maintenance.

TREE PRESERVATION SPECIFICATIONS

These tree specifications shall be followed to protect all trees whose dripline is encroached upon either directly or indirectly by construction within City parks.

A Recreation and Parks Arborist shall be invited to the Job Start Meeting and also notified 48-hours prior to construction. Contact Steve Dunlap (213) 485-4826.

GENERAL REQUIREMENTS

- 1. No equipment is to be operated or parked under a tree, nor are any materials to be stored within the dripline of a tree or leaned against a tree trunk. Do not pile or compact soil within a dripline.
- 2. In areas of construction, protect soil surface from traffic compaction with 3" of mulch or overlapping 3/4" plywood sheets.
- 3. No surface irrigation shall be installed within the dripline of a tree.
- 4. All work shall be in accordance with the City of Los Angeles Oak tree ordinance.
- 5. No chemical herbicides are to be used within 100 ft. of a tree's dripline.
- 6. Do not nail grade stakes or anything else to trees.
- 7. Encroachment from paving or structures within the dripline of a tree shall be permitted only with written authorization from the
- Department's Arborist. No encroachment within 10' of a tree trunk will be permitted under any circumstances.

 8. Do not strip topsoil around trees. Any vegetation to be removed should be removed by cutting at ground level rather than pulling out by
- 9. Use a pneumatic drill to excavate under woody roots larger than 2" in diameter. Do not cut any root larger than 2" diameter. If roots must
- be severed, cuts are to be made by an arborist and soil backfilled immediately.
- 10. Any approved pruning shall be authorized by the Department of Recreation and Parks and done by a qualified Arborist.

11.If any contractor is unsure of a tree to remain in place or to be removed they are to contact the Department of Recreation and Parks Project Landscape Architect immediately and prior to taking any action.

TYPICAL WORK PROCEDURES

All work around any existing oak trees shall follow this work procedures program. This program has been developed to minimize the impacts to each tree and protect them from unscheduled damage.

- All work within a tree's root zone shall be observed by the Recreation and Parks Arborist.
- 2. The extent of all work affecting any Oaks shall be staked by field survey and reviewed with the Recreation and Parks Arborist prior to
- 3. Any approved pruning of Oaks shall be done by a Recreation and Parks Arborist prior to the start of construction.
- 4. No Irrigation trenching shall pass closer than eight (8) feet of the base of any tree. Hand dig vertical trench at the final cut line to final grade and cleanly cut any roots encountered and seal with approved tree seal.
- (This procedure will protect the root system from unnecessary damage by excavation equipment).5. A five (5) foot high chain link fence shall be constructed at the limit of approved work to protect the trees from further
- unauthorized damage and remain in place until completion of construction.
- 6. No further work within the root zone shall be done beyond that which was approved, without obtaining written approval from the7. Recreation and Parks Arborist prior to proceeding. No roots over two (2) inches in diameter are to be cut during the course of construction
- without the approval of the Department of Recreation and Parks', Forestry Division.

 8. The area within the chain link fence shall not be used for material or equipment storage or parking during construction.
- 9. During construction, the impacted trees should be closely monitored to further mitigate shock symptoms if they occur. The contractor should be prepared to provide temporary water to irrigate and wash the dust from foliage if needed. Contact a Recreation and Parks
- Arborist if a decline in tree condition is noted.

 10. Recreation and Parks Arborist Steve Dunlap (213) 485-4826 is available to answer any general questions regarding trees in parks.

DAMAGES

If a tree that is designated to remain is removed or caused to be irreversibly damaged as determined by the Recreation and Parks Arborist, install a replacement tree matching in caliper dimension, size, quality and variety of the tree that was dmaged/removed. Use an installer designated by the Recreation and Parks Arborist. If an acceptable replacement tree is not available, pay damages to the City for the value of the damaged tree as assessed by the tree value formula in the ISA Guide for Establishing Value of Trees and Other Plants.

IMPLEMENTATION

Please direct questions about Oak tree construction issues to Recreation and Parks Planning Development (213) 202-2649. The qualifications of Oak tree consultants shall also be reviewed prior to report preparation. If pruning is required, contact Laura Bauernfeind at (213) 485-3674.

EXISTING TREES

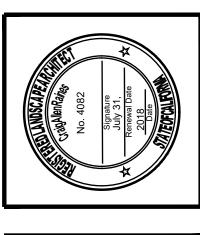
All trees to remain in place shall be protected using the following guidelines as developed by the Dept. of Recreation and Park's Forestry division.

(END OF SECTION)



THE GITY OF LOS ANGELES
EPARTMENT OF REGREATION AND PARP
I MANAGER(INTERIM): MICHAEL A. SHULL SUPERINTEDENT: CATALINA SANTO
NDSCAPE ARCHITECT: CRAIG ALLEN RAINES

LIG. NO. RI



STREET PARK
aurel Canyon Blvd

REVISIONS: DA

WIC

PLAN NAME:
SPECIFICATIONS

DRAWN BY:
Zhiya Huang
Gongying Pu

SCALE:
N.T.S.

PROJECT #:

APPROVED E
C.R

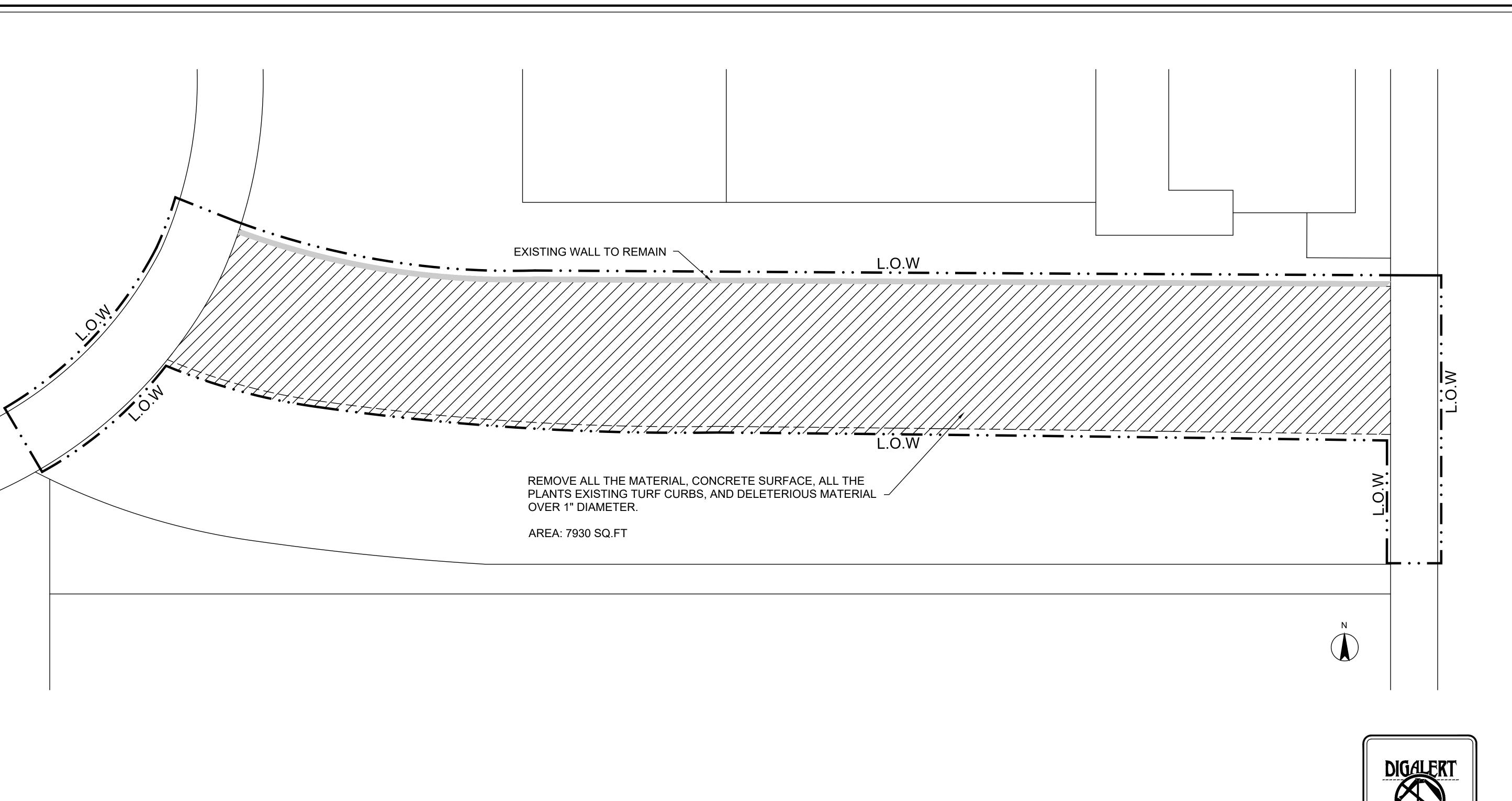
USSUE DATE:
09/2022

PROJECT #:

FILE NO.

TS - 0.3

HEET 4 of 21 sheets





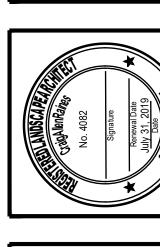
NOTES:

- 1. ALL REMOVAL WORK (EXCEPT AS NOTED) ARE TO BE HAULED OFF SITE TO A FACILITY APPROVED FOR SUCH DISPOSAL.
- 2. LOCATIONS OF EXISTING EQUIPMENT ARE SHOWN DIAGRAMMATICALLY FOR THE CONVENIENCE OF THE CONTRACTOR. CONTRACTOR SHALL VERIFY EXACT LOCATION FROM SITE SURVEY AND IN FIELD CONTRACTOR SHALL BRING TO THE ATTENTION OF THE PROJECT MANAGER ANY CONFLICTS PRIOR TO CONSTRUCTION.
- 3. ALL EXISTING TREES SHALL BE PROTECTED DURING CONSTRUCTION. REFER TO RAP TREE PROTECTION SPECIFICATIONS.
- COORDINATE IRRIGATION DEMOLITION WITH RAP IRRIGATION, 818-523-9513 AND/OR 323-972-4709.

 4. ALL IRRIGATION EQUIPMENT SHALL BE PROTECTED IN PLACE UNLESS OTHERWISE NOTED. ANY IRRIGATION VALVES OR HEADS/BODIES TO BE REMOVED SHALL BE SALVAGED AND TURNED OVER TO RAP MAINTENANCE SUPERVISOR. HEADS AND VALVES TO REMAIN SHALL BE RE-SET TO FINISH GARDE.
- 5. ALL COMPONENTS OF ADJACENT IRRIGATION SYSTEMS (VALVES, HEADS, LATERALS, CONTROL WIRING, ETC.) SHALL BE PRESERVED AND PROTECTED IN PLACE. CONTRACTOR IS RESPONSIBLE FOR ANY DAMAGE TO ADJACENT IRRIGATION SYSTEMS AND SHALL REPAIR AT NO COST TO THE CITY.
- 6. CONTRACTOR SHALL VERIFY LOCATION OF ALL UTILITIES PRIOR TO CONSTRUCTION AND SHALL BE HELD LIABLE FOR ALL DAMAGES INCURRED, IF NOT VERIFIED.
- 7. CLEAR THE SITE OF GRASS, WEED GROWTH, RUBBISH, DEBRIS, PAVEMENT, CONCRETE, INACTIVE OR ABANDONED FACILITIES, ETC., THAT ARE TO BE REMOVED FOR CONSTRUCTION OF THE SITE IMPROVEMENTS TO THE LIMITS AND DEPTHS SHOWN ON THE PLANS.
- 8. CLEAN-UP SHALL TAKE PLACE ON A DAILY BASIS. SITE SHALL BE LEFT IN "TIDY" CONDITION AT THE END OF THE WORK ON.
- 9. ABANDONED UNDERGROUND FACILITIES (VERIFIED BY THE CITY OF LOS ANGELES, DEPT. OF RECREATION AND PARKS), ROOTS, ROOTBALLS, THREE INCHES IN DIAMETER AND LARGER, ROCKS AND BROKEN MASONRY LARGER THAN FOUR INCHES IN ANY DIMENSION SHALL BE REMOVED TO A MINIMUM DEPTH OF 12" BELOW FINISH GRADE.



AGER: MICHAEL A. SHULL ASSISTANT GEN. MANAGER: RAINTECT: CRAIGRAINES LIC. 10. NO LIC. NO LIC.



SWICK STREET PARK

REVISIONS: DA

PLAN NAME:

DEMOLITION

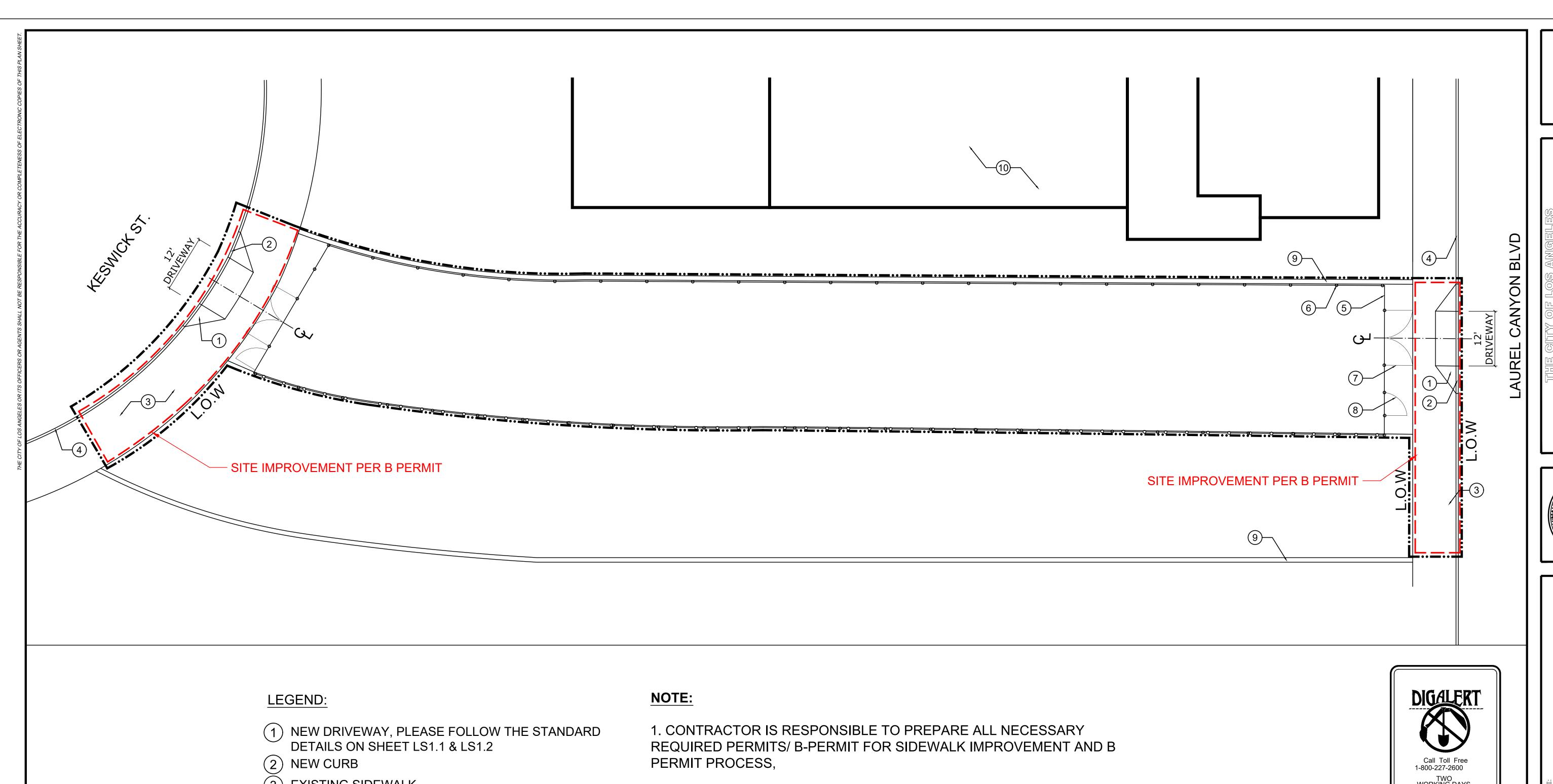
DRAWN BY:
ZHIYA HUANG


SCALE:
3/32" = 1'-0"

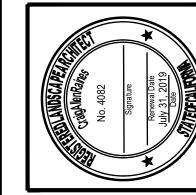
DRAWING NO.

D-1.0

SHEET 5 OF 21 SHEETS





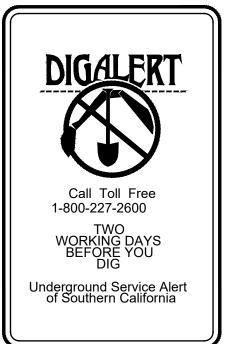


STREET

SWICK

- 3 EXISTING SIDEWALK
- 4 EXISTING CURB
- 5 NEW FENCE
- 6 NEW FENCE POST
- (7) PROPOSED MAINTENANCE GATE, SEE SHEET LS2.3 FOR DIMENSIONS
- 8 PROPOSED PEDESTRIAN GATE, SEE SHEET LS2.3 FOR DIMENSIONS
- 9 EXISTING CONCRETE WALL
- (10) EXISTING BUILDING

2. CONTRACTOR IS RESPONSIBLE TO PREPARE GEO-TECH REPORT WHEN NECESSARY.



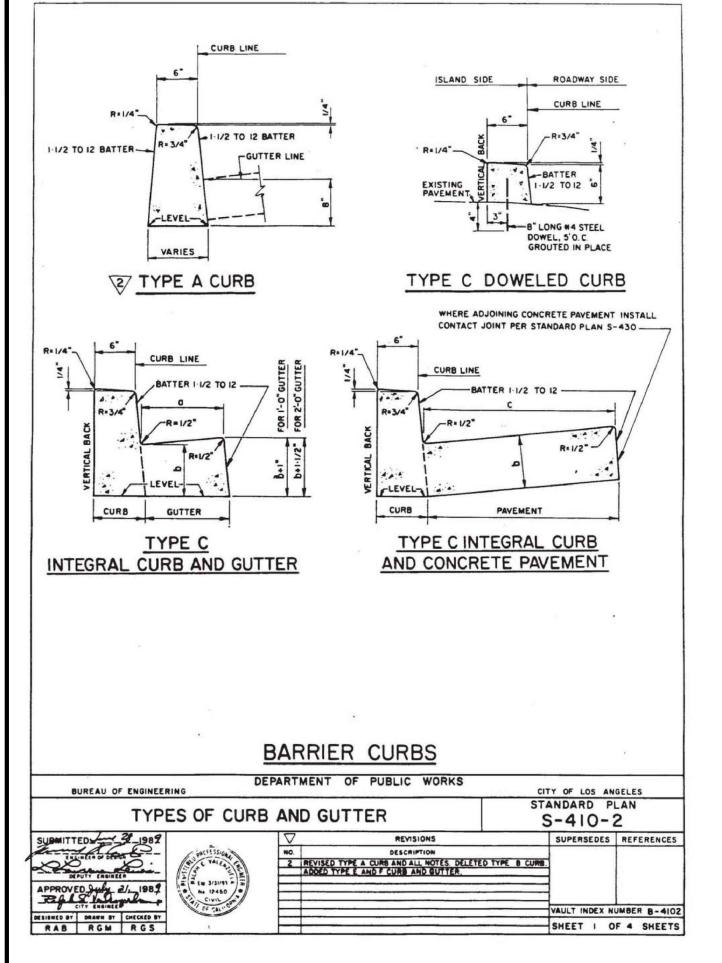


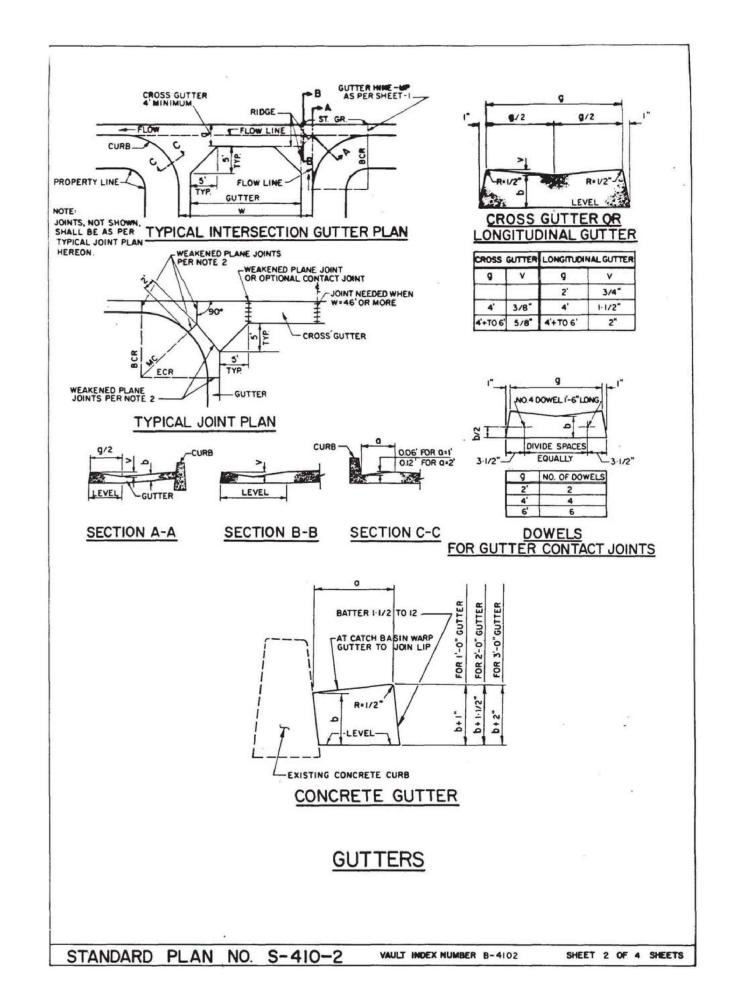
SCALE:3/32"=1'-0"

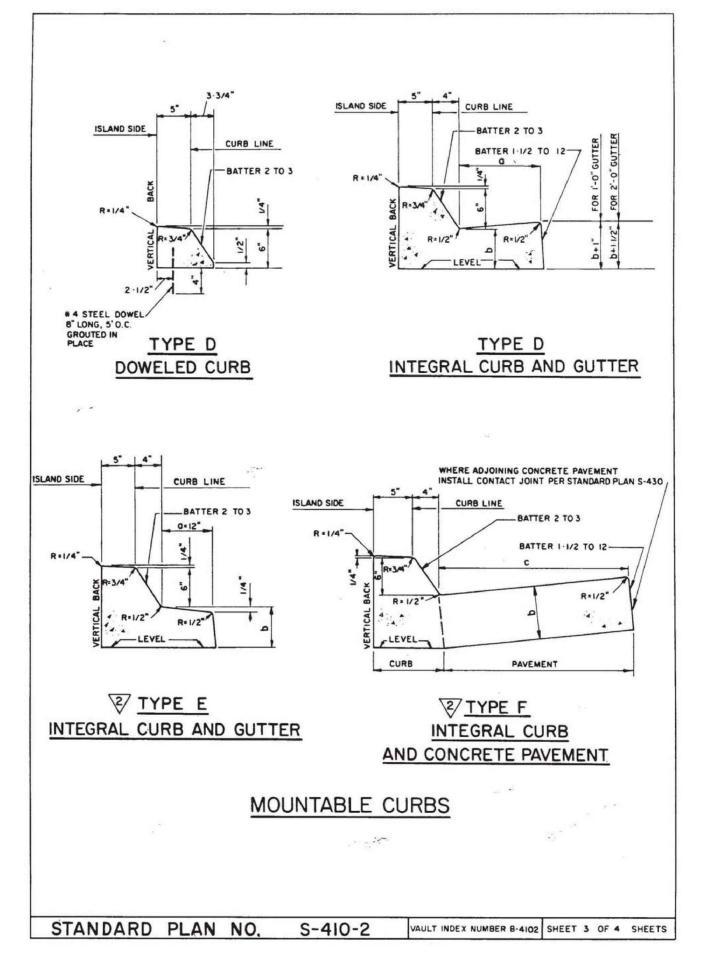
	PF	A	
	REVISIO	DATE:	
,	Δ		
	\triangle		
	Δ		
	$\frac{\Delta}{\Lambda}$		
	$\frac{\Delta}{\Lambda}$		
		- .	
	PLAN NAMI	⊑.	
	SIDEWA	\LK	
	IMPRO\	/EME	NT
	DRAWN BY: ZHIYA HUANG	7: APPROVE	
	GONGYING PU	C.R	
	SCALE: 3/32" =1'-0"	09/2022	TE:
	PRJ#	FILE N	Ο.
	DRAWING N		

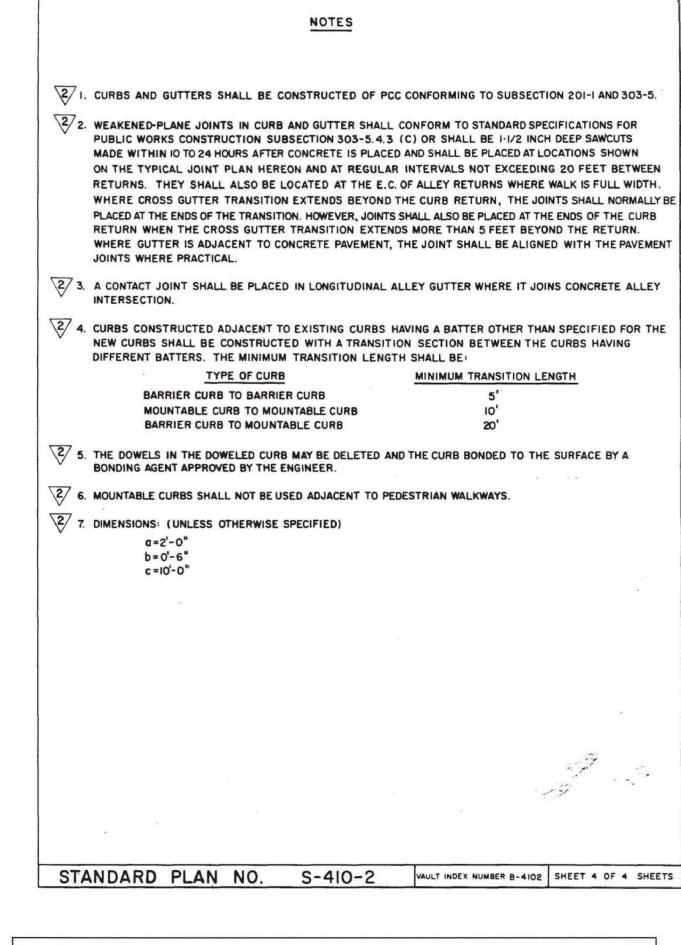
LS-1.0

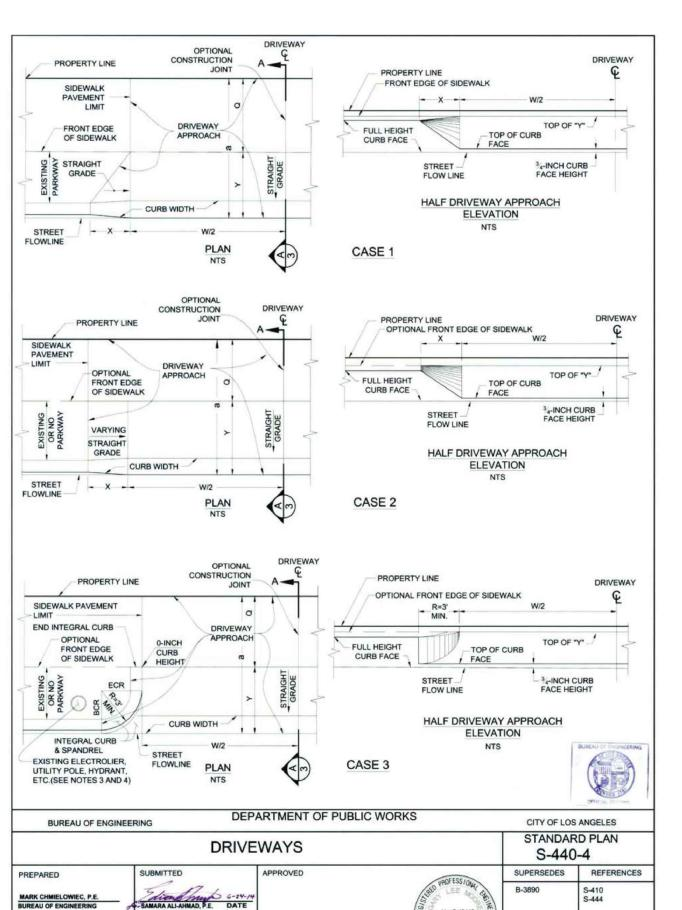
SHEET 6 OF 21 SHEETS



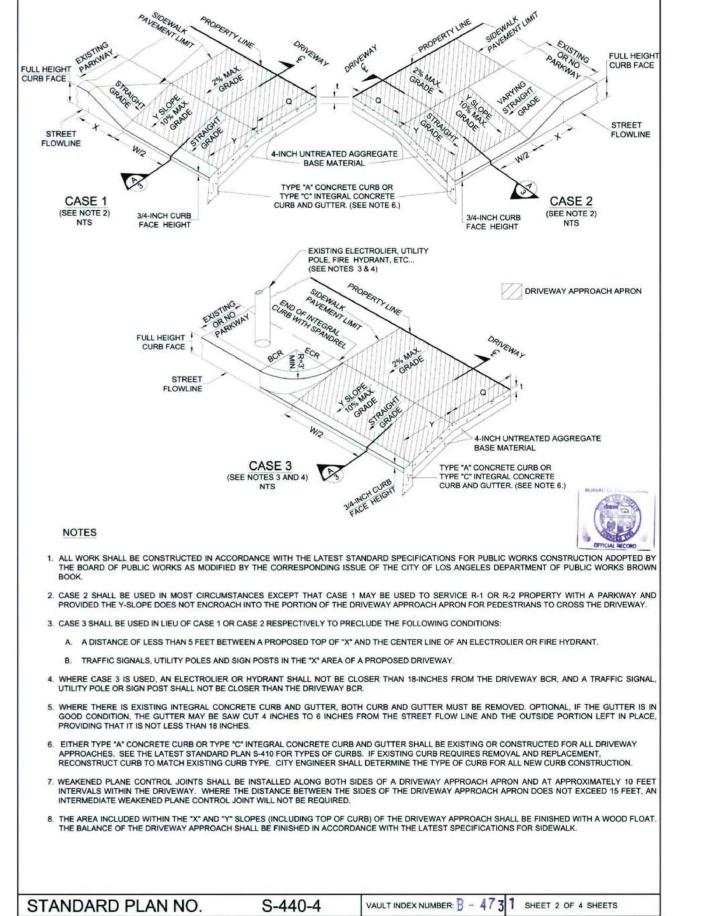


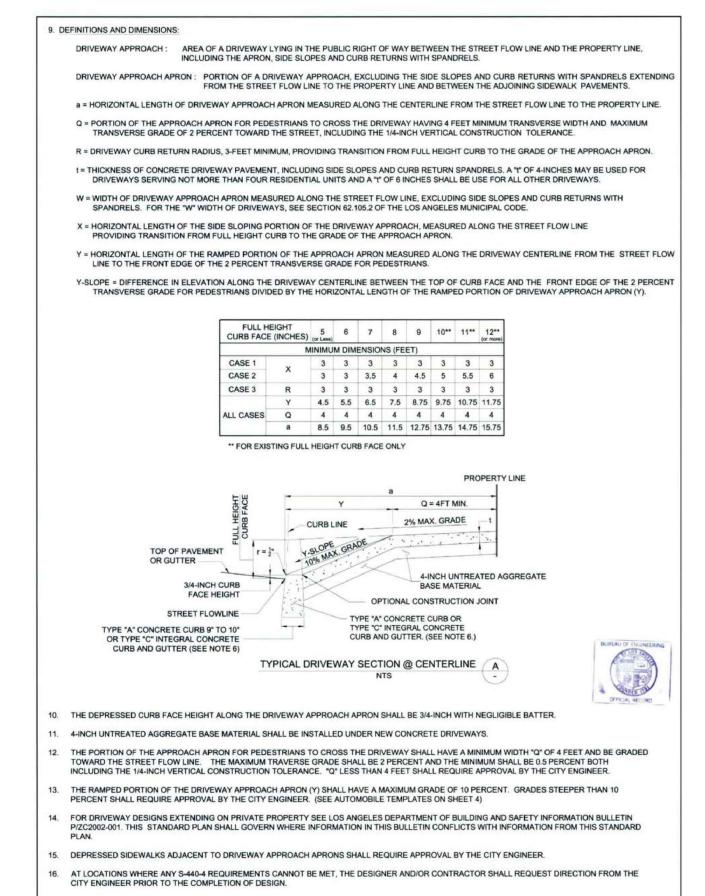






VAULT INDEX NUMBER: B - 47

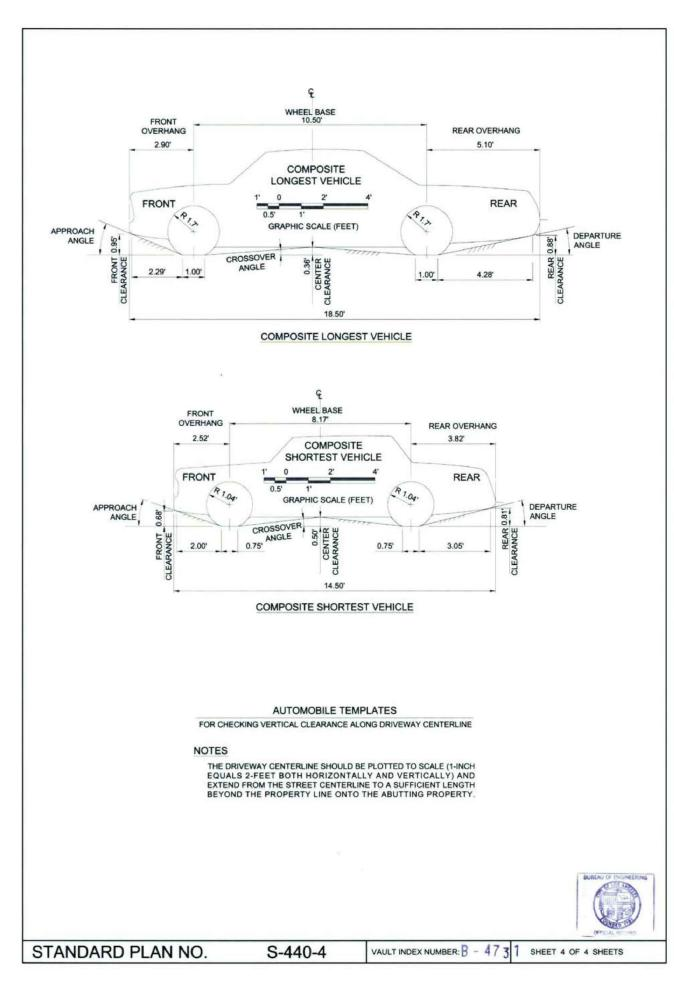




S-440-4

VAULT INDEX NUMBER: B - 473 1 SHEET 3 OF 4 SHEETS

STANDARD PLAN NO.





THE CITY OF LOS ANGELES

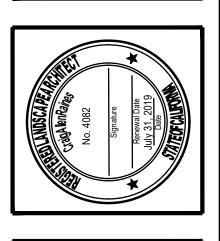
BENERAL MANAGER: MICHAEL A. SHULL

ROJECTIANDSCAPE ARCHITECT: CRAIG RAINES

ROJECTIANDSCAPE ARCHITECT: CRAINES

ROJECTIANDSCAPE ARCHITECT: CRAINES

ROJECTIANDSCAPE ARCHITECT: C



KESWICK STREET PARK

7701 Laurel Canyon Blvd

North Hollywood, CA 91605

PLAN NAME:

SIDEWALK
IMPROVEMENT
DETAILS

DRAWN BY: APPROVED BY
ZHIYA HUANG
GONGYING PU

SCALE: JSSUE DATE: 09/2022

FILE NO.

PRJ#

DRAWING NO.

SHEET 7 OF 21 SHEETS

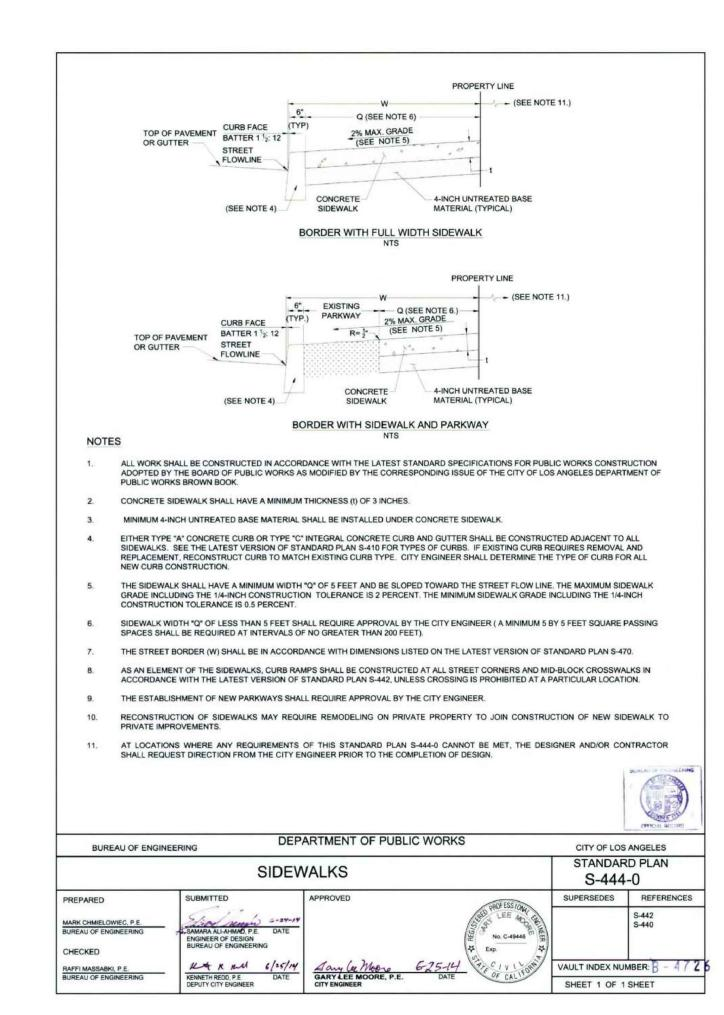
REVISIONS:

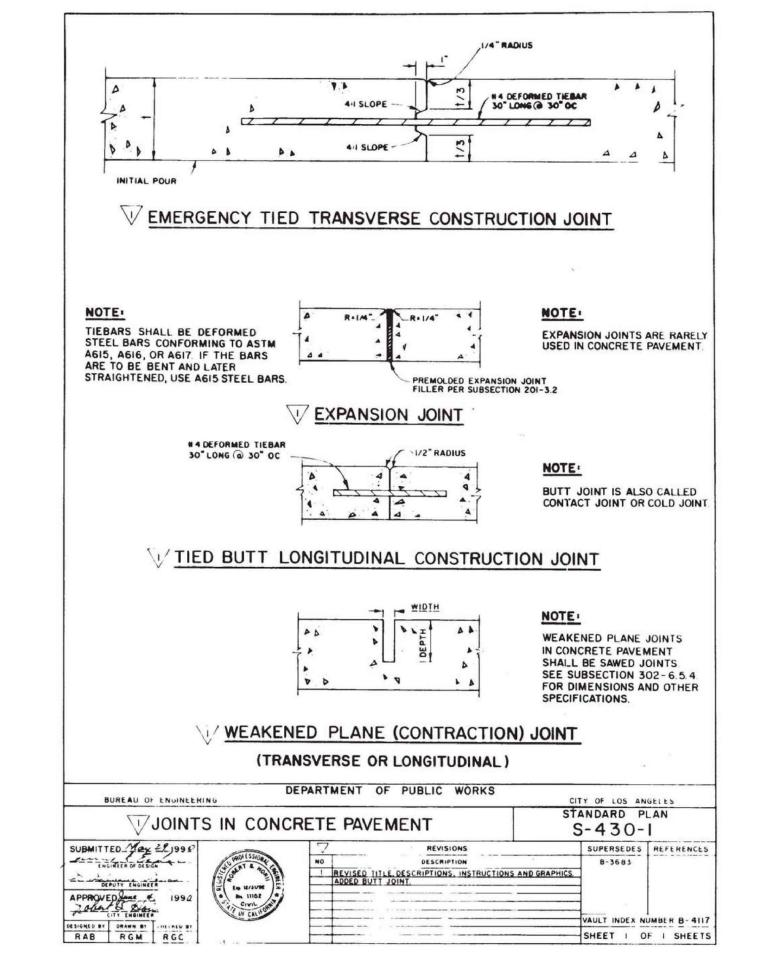
STANDARD PLAN NO. S-442-6

- 9. FOR CASES A, B, C, D, E, F AND G, THE ADJACENT GUTTER TRANSITION TO THE CITY STANDARD CURB AND GUTTER SHALL HAVE A MINIMUM LENGTH OF 5 FT STARTING FROM THE EDGE OF THE CURB RAMP WIDTH "W" OR THE "X" LENGTH OF THE FLARE WHICHEVER IS LONGER. FOR CASES H, I AND J, SEE PROJECT PLANS FOR ADJACENT GUTTER AND/OR PAVEMENT TRANSITION LENGTH AND STARTING LOCATION AS APPROVED PER NOTE 14, THE TRANSITION LENGTH FOR CASES H, I AND J SHALL BE 10 FT MINIMUM.
- 10. FOR EACH CURB RAMP, THE FOLLOWING DESIGN INFORMATION SHALL BE PROVIDED BUT NOT LIMITED TO: CURB RAMP CASE LETTER DESIGNATION, CURB RAMP ALIGNMENT AND CENTERLINE LOCATION REFERENCE, SECTIONS, DETAILS, AND PROFILE, DIMENSION X AS APPLICABLE, DIMENSIONS, CROSS SLOPES AND GRADES FOR Y AND W AS APPLICABLE, CURB HEIGHT, AND ELEVATIONS AT BOTTOM AND TOP OF CURB RAMP AND AT TOP OF FLARE, BCR AND ECR AS APPLICABLE.
- 11. PULL BOXES, METER BOXES, MAINTENANCE HOLE COVERS, VAULT LIDS, POWER POLES, ETC. ARE NOT PERMITTED WITHIN ANY PART OF CURB RAMPS, INCLUDING FLARED TRANSITIONS AND TURNING SPACES AT THE TOP AND BOTTOM OF CURB RAMPS. WHERE AN EXISTING CURB RAMP IS BEING UPGRADED OR, WHERE AN EXISTING BI-DIRECTIONAL CURB RAMP IS BEING CONVERTED TO STANDARD DUAL UNI-DIRECTIONAL CURB RAMPS, EXISTING BOXES, COVERS, AND LIDS THAT END UP WITHIN THE CURB RAMP FLARED TRANSITION AREAS MAY BE PERMITTED TO REMAIN IN-PLACE, PER NOTE 14. HOWEVER, THEY SHALL BE PRE-APPROVED AND INSTALLED FLUSH ALL AROUND WITH THE ADJACENT SURFACE, AND THEIR SURFACE SHALL HAVE A MINIMUM STATIC COEFFICIENT OF FRICTION OF 0.80 WHEN TESTED PER ASTM C1028. THE USE OF CURB RETURNS IN LIEU OF FLARES SHALL ALSO BE CONSIDERED BY THE APPLICANT.
- 12. A NON-WALKABLE SURFACE OR BARRIER SHALL BE PROVIDED WHERE EXISTING CATCH BASINS, MAINTENANCE HOLE COVERS, OR ANY OTHER FIXED STRUCTURES DO NOT PERMIT CONSTRUCTING A FLARED CURB TRANSITION FOR A CURB RAMP. THE NON-WALKABLE SURFACE OR BARRIER SHALL BE CONSTRUCTED TO PREVENT PEDESTRIAN TRAVEL ACROSS A RADIAL CURB TRANSITION FOR A CURB RAMP. ALL NON-WALKABLE SURFACES OR BARRIERS INCLUDING BUT NOT LIMITED TO: COBBLES EMBEDDED IN CONCRETE, AN AREA ENCLOSED BY A 6 INCH HIGH MINIMUM CURB HEIGHT, LANDSCAPING, OR ANY OTHER NON-WALKABLE SURFACES OR BARRIERS, SHALL BE APPROVED PER NOTE 14.
- 13. FOR DISCRETIONARY PROJECTS THAT ENCOMPASS CURB RETURNS REQUIRING PUBLIC WORKS IMPROVEMENTS FROM THE DEPARTMENT OF CITY PLANNING OR COUNCIL OFFICE, PERMITTEE SHALL PROVIDE ADEQUATE DEDICATION OR EASEMENT FOR DESIGNING CURB RAMP CASES A, B, C, D, OR G USING SECTIONS A, C, OR E ONLY. CURB RAMP DESIGNS USING SECTIONS B, D, F, G AND H OR USE OF EXCEPTIONS ALLOWED ON BUREAU OF ENGINEERING SPECIAL ORDERS, ARE NOT PERMITTED.
- 14. CURB RAMP DESIGN EXCEPTIONS IDENTIFIED IN NOTES 1, 2, 5, 8, 9, 11 AND 12 SHALL BE APPROVED BY THE CITY ENGINEER AND DOCUMENTATIONS RECORDED IN WRITING IN THE CONSTRUCTION DRAWINGS.
- 15. EXCEPT WHERE NOTE 16 (HEREON BELOW) APPLIES, THE TURNING SPACE SHALL BE A PLANAR SURFACE WITH 2% MAXIMUM SLOPES AND GRADES IN ALL DIRECTIONS.
- AT MIDBLOCK PEDESTRIAN STREET CROSSINGS, CROSS SLOPES OF UNI-DIRECTIONAL CURB RAMPS, AND ASSOCIATED TURNING SPACES SLOPES AND GRADES THAT ARE PARALLEL TO THE STREET GRADE MAY BE EQUAL TO THE PREVAILING STREET GRADE. AT ALL OTHER PEDESTRIAN STREET CROSSINGS, THAT HAVE NO YIELD OR STOP CONTROLS OR WHERE THERE IS A TRAFFIC SIGNAL THAT IS DESIGNED FOR THE GREEN PHASE (WHERE VEHICLES CAN PROCEED THROUGH THE CROSSING WITHOUT SLOWING OR STOPPING), THE CROSS SLOPES OF UNI-DIRECTIONAL CURB RAMPS, AND ASSOCIATED TURNING SPACES SLOPES AND GRADES THAT ARE PARALLEL TO THE STREET GRADE MAY BE EQUAL TO THE PREVAILING STREET GRADE BUT NOT TO EXCEED 5%. THIS NOTE IS NOT APPLICABLE TO CROSS SLOPES OF BI-DIRECTIONAL CURB RAMPS AND THEIR ASSOCIATED BOTTOM TURNING SPACE SLOPES AND GRADES.
- FOR CASES E, G, H, I AND J, DRAINAGE CONTROL AND FLOODING SHALL BE ASSUMED TO BE IMPACTED. CONFORM TO REQUIREMENTS LISTED IN "NOTE TO DESIGNER" ON SHEET 7 OF 9.
- FOR WORK FALLING WITHIN ADJOINING JURISDICTIONS SUCH AS THE CALIFORNIA DEPARTMENT OF TRANSPORTATION (CALTRANS), THE MOST STRINGENT CURB RAMPS STANDARDS REQUIREMENTS SHALL GOVERN.

VAULT INDEX NUMBER B-4786









DEPARTIMENT OF REGREATION AND PARKS

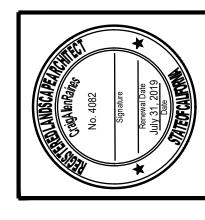
GENERAL MANAGER: MICHAEL A. SHULL ASSISTANT GEN. MANAGER: RAMON BARAJAS

PROJECT LANDSCAPE ARCHITECT: CRAIG RAINES

PROJECT ENGINEER: LIC. NO. 4082

AS-BUILTS DRAWN BY: LIC. NO. 4082

AS-BUILTS DRAWN BY: LIC. NO. 4082



K STREET PARK aurel Canyon Blvd

KESWICK S

PR			AD	
	RE	EVISIO	ONS:	DATE
Δ				
Δ				
Δ				
\triangle				
\triangle				
Δ				
PL	AN	NAMI	E:	

SIDEWALK
IMPROVEMENT
DETAILS

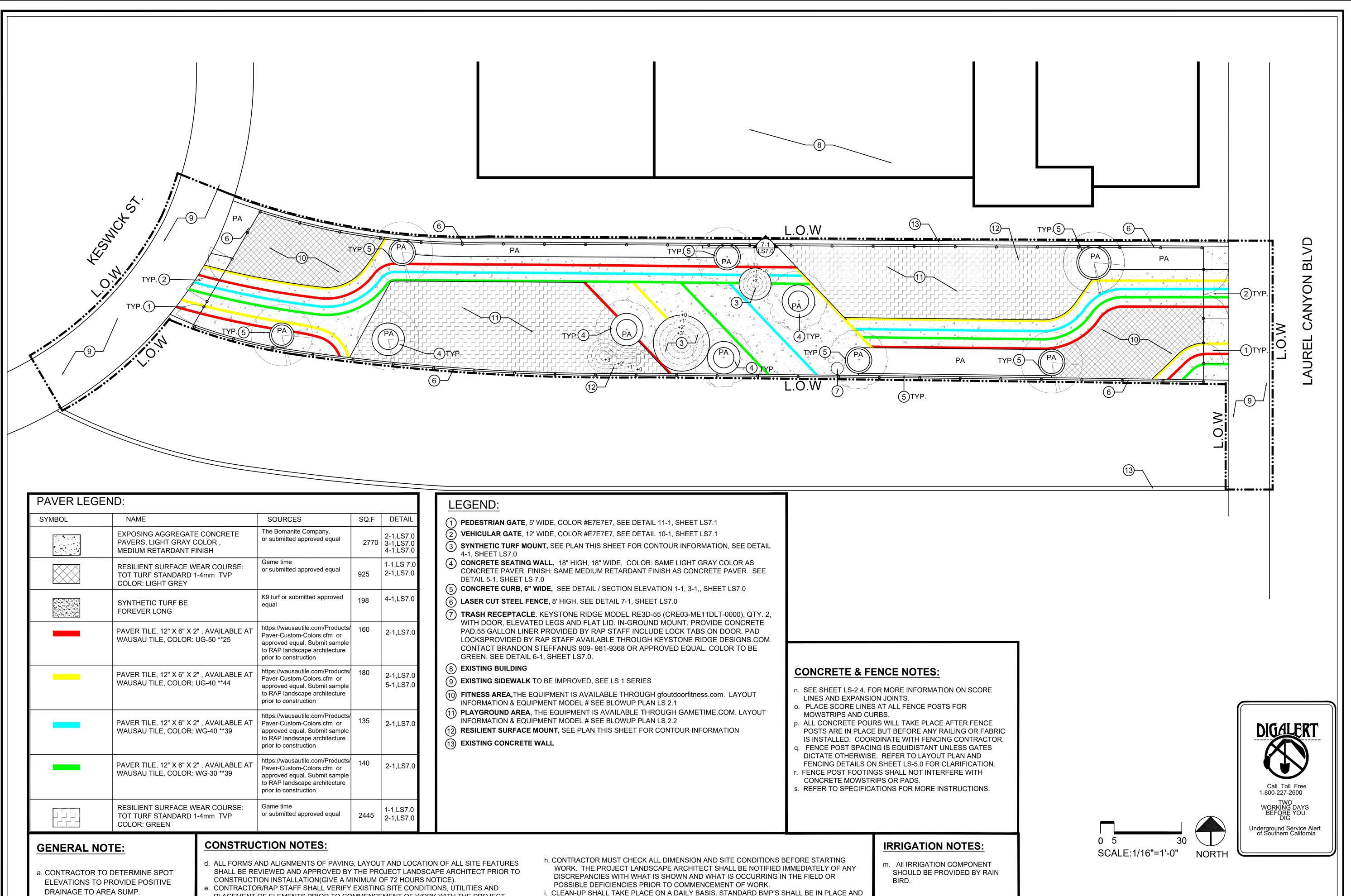
DRAWN BY: APPROVED BY
ZHIYA HUANG
GONGYING PU

SCALE: 3/32" = 1'-0" ISSUE DATE: 09/2022
PRJ # FILE NO.

SHEET 8 OF 21 SHEETS

DRAWING NO.

REVISION DATE: 9/26/2022 12:06 PM FILE: O:\ARCH_ENG\KESWICK 2022\11252019 KESWICK FINAL VERSION\CDS\KESWICK L 1.0.DWG



REC & PARKS

LIC. NO. 4082


LIC. NO. 4082

LIC. NO. 4082

THIE GITY OF LOS ANGELES
AGER: MICHAEL A. SHULL ASSISTANT GEN. MANAGER: RAMON BAR.
CHITECT: CRAIGRAINES

UC. NO. 4082

UC. NO. 4082



ESWICK STREET PARK
7701 Laurel Canyon Blvd
North Hollywood, CA 91605

REVISIONS: DA

PLAN NAME:

CALL OUT PLAN

DRAWN BY:
ZHIYA HUANG
GONGYING PU

SCALE:
3/32" = 1'-0"

PRJ # FILE NO.

DRAWING NO.

LS-2.0

SHEET 9 OF 21SHEETS

- e. CONTRACTOR/RAP STAFF SHALL VERIFY EXISTING SITE CONDITIONS, UTILITIES AND PLACEMENT OF ELEMENTS PRIOR TO COMMENCEMENT OF WORK WITH THE PROJECT LANDSCAPE ARCHITECT. FAILURE TO DO SO WILL HOLD CONTRACTOR RESPONSIBLE FOR ANY ADDITIONAL COSTS THAT ARE ASSOCIATED WITH THE DISCREPANCIES.
- f. ALL CONSTRUCTION WORK SHALL ADHERE TO THE DETAILS AND SPECIFICATIONS AS PROVIDED.

b. CONTRACTOR TO PLACE AREA DRAINS

c. CONTRACTOR TO PROVIDE OVERFLOW

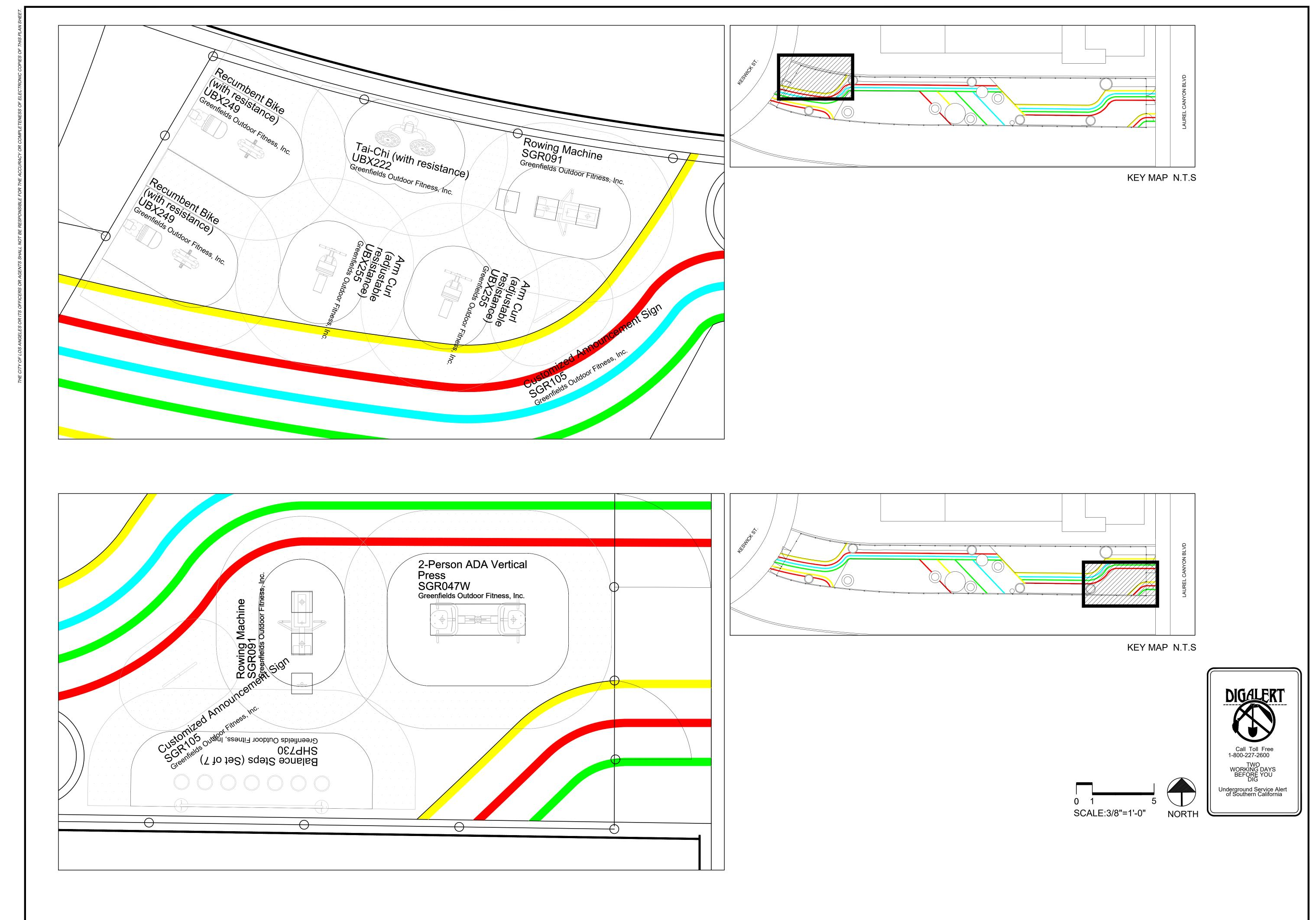
LINE TO A POP-UP BUBBLER STYLE

NEAR LAUREL CANYON BLVD.

AS NEED AND CONNECT TO AREA

SUMP.

- g. THESE NOTES SHALL BE USED IN CONJUNCTION WITH THE PLANS AND ANY DISCREPANCIES BETWEEN NOTES, SPECS AND PLANS SHALL BE BROUGHT TO THE ATTENTION OF THE PROJECT LANDSCAPE ARCHITECT PRIOR TO COMMENCEMENT OF WORK.
- i. CLEAN-UP SHALL TAKE PLACE ON A DAILY BASIS. STANDARD BMP'S SHALL BE IN PLACE AND MAINTAINED TO PREVENT SEDIMENT RUNOFF INTO CITY'S STORM DRAIN SYSTEM DURING ALL PHASES OF CONSTRUCTION.
- j. THE SITE SHALL ADHERE TO THE SUMP PROVISIONS REQUIRED FOR SUCH WORK.
 k. CONTRACTOR TO SUBMIT TEAR SHEETS OR SAMPLES OF ALL MATERIALS, SITE AMENITIES
 AND FINISH TYPES USED FOR THE PROJECT PRIOR TO COMMENCEMENT OF SAID WORK.
- I. ALL NEW POURED IN PLACE CONCRETE SHALL JOIN FLUSH EXISTING CONCRETE/D.G./ASPHALT WHERE OCCURS.





PARTIMENT OF REGREATION AND PARP

IANAGER: MICHAEL A. SHULL ASSISTANT GEN. MANAGER: RAMON BA

PEARCHITECT: CRAIG RAINES

IC. NO. 4082

IC. NO. 4082

No. 4082
Signature
Signature
Renewal Date
Duly 31, 2019

KESWICK STREET PARK
ss: 7701 Laurel Canyon Blvd
North Hollywood, CA 91605

REVISIONS: DATE:

A

A

PLAN NAME:

BLOWUP PLAN 1

DRAWN BY:
ZHIYA HUANG
GONGYING PU

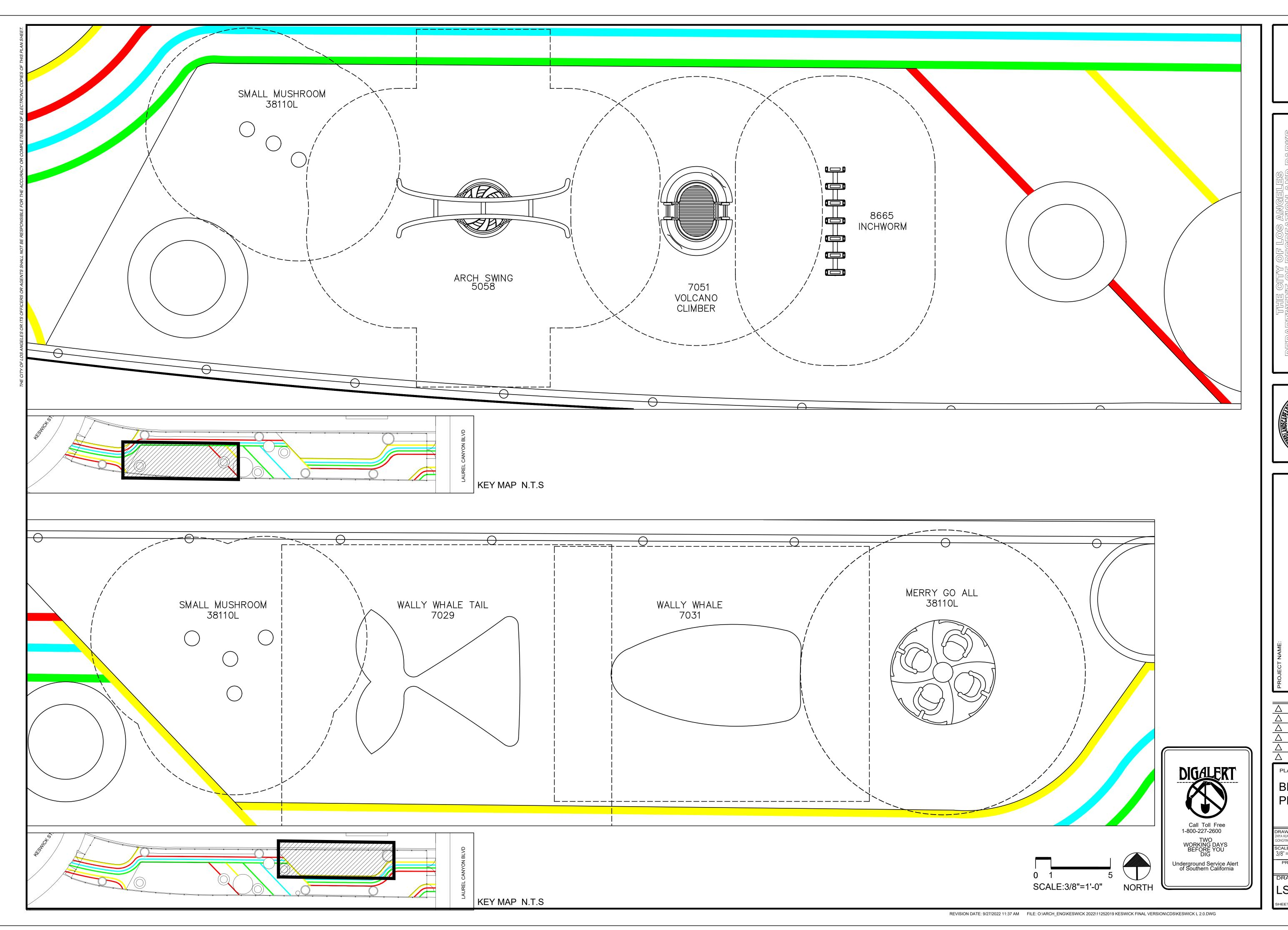
SCALE:
3/8" = 1'-0"

PRJ # FILE NO.

DRAWING NO.

LS-2.1

SHEET 10 OF 21sheets





STREET PARK

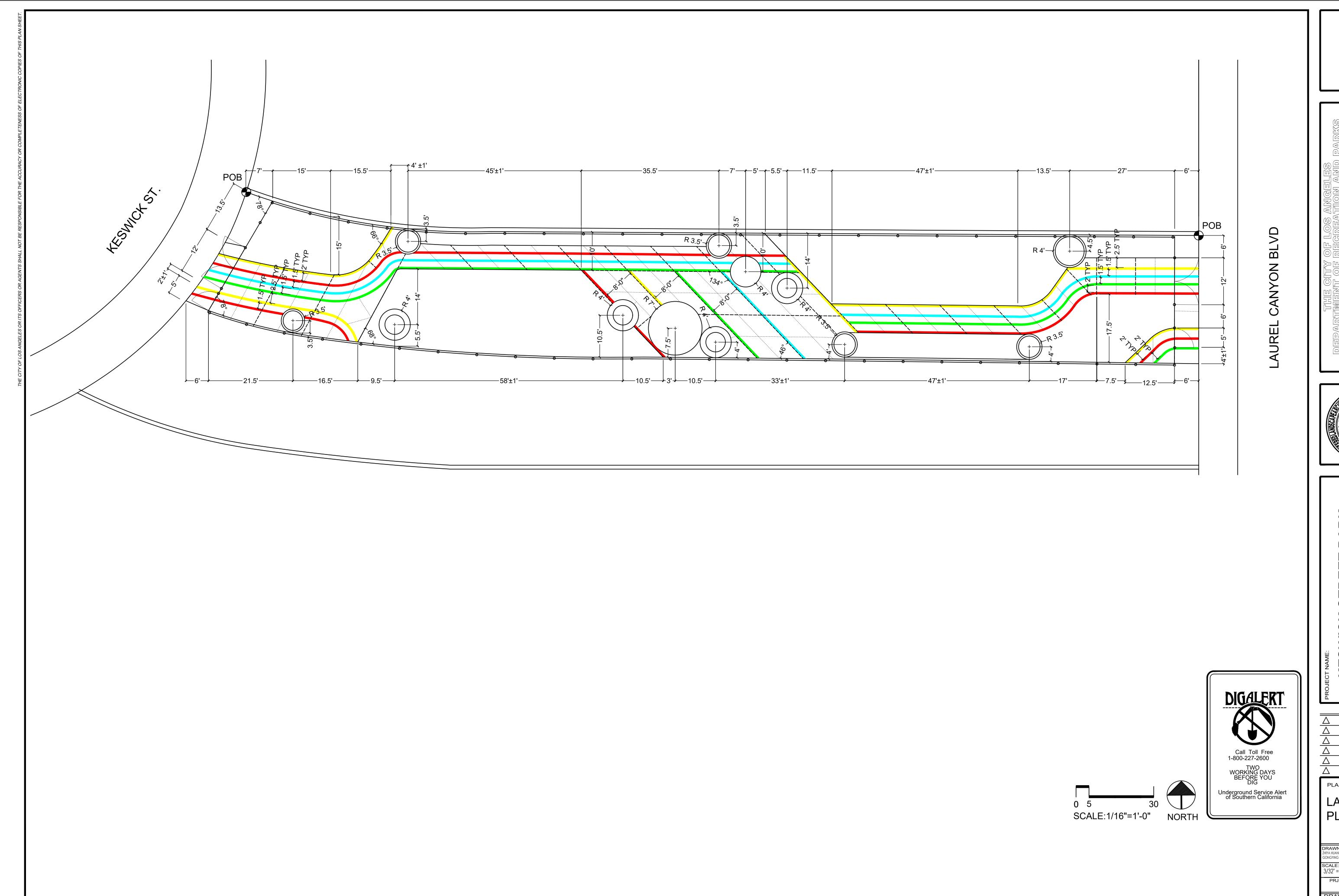
KESWICK

REVISIONS:

PLAN NAME:

BLOWUP PLAN 2

DRAWN BY: ZHIYA HUANG GONGYING PU	APPROVED BY: C.R
SCALE: 3/8"=1'-0"	1SSUE DATE: 09/2022
PRJ#	FILE NO.
DRAWING N	IO.
LS-2.2	
SHEET 11 OF	21 _{SHEETS}





KESWICK STREET PARK

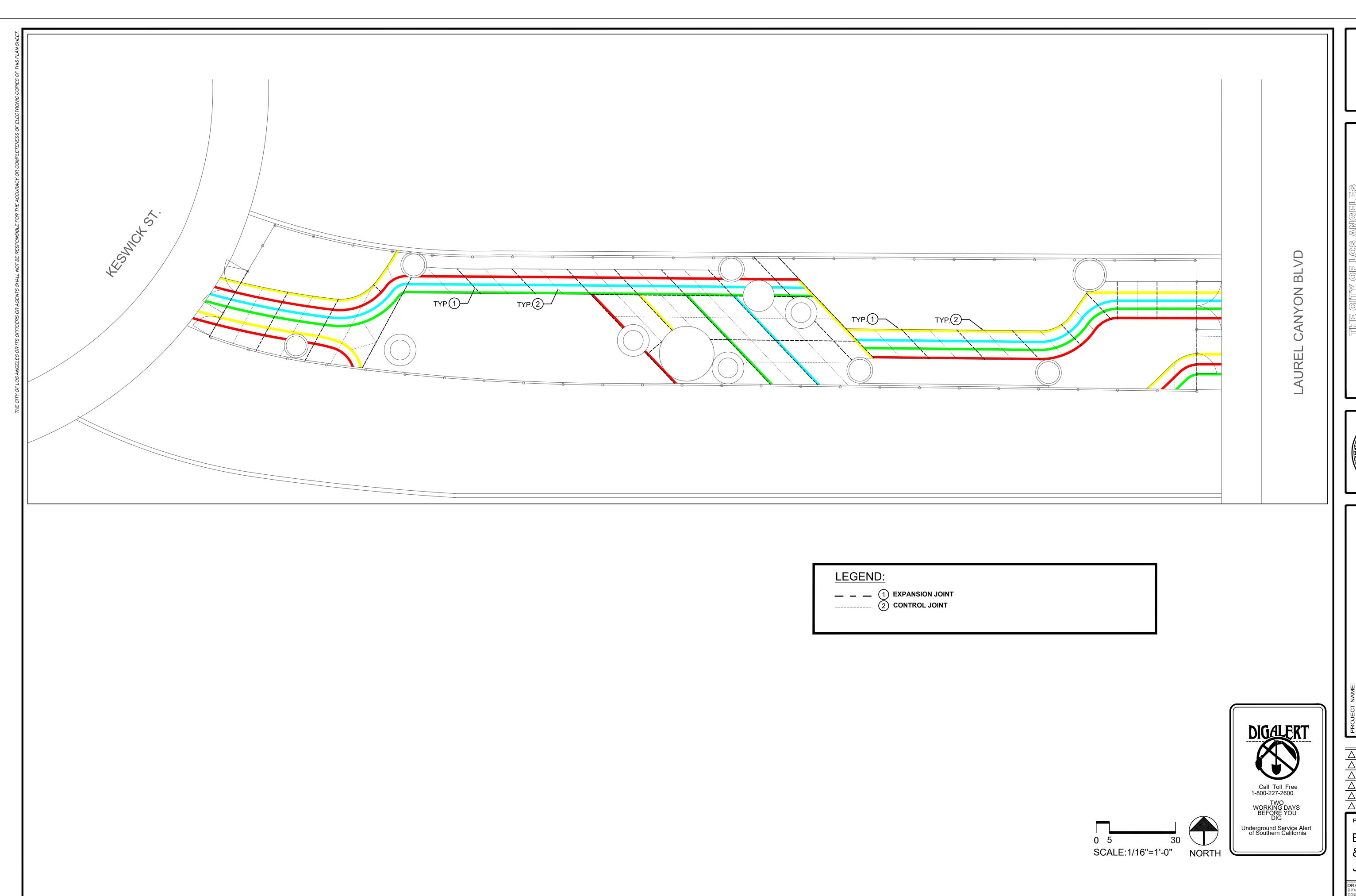
REVISIONS: DA

PLAN NAME:

PLAN NAME:

LAYOUT
PLAN

DRAWN BY: ZHIYA HUANG GONGYING PU	APPROVED BY: C.R
SCALE: 3/32" =1'-0"	1SSUE DATE: 09/2022
PRJ#	FILE NO.
DRAWING N	IO.
LS-2.3	
SHEET 12 OF	21 _{SHEETS}







KESWICK STREET PARK

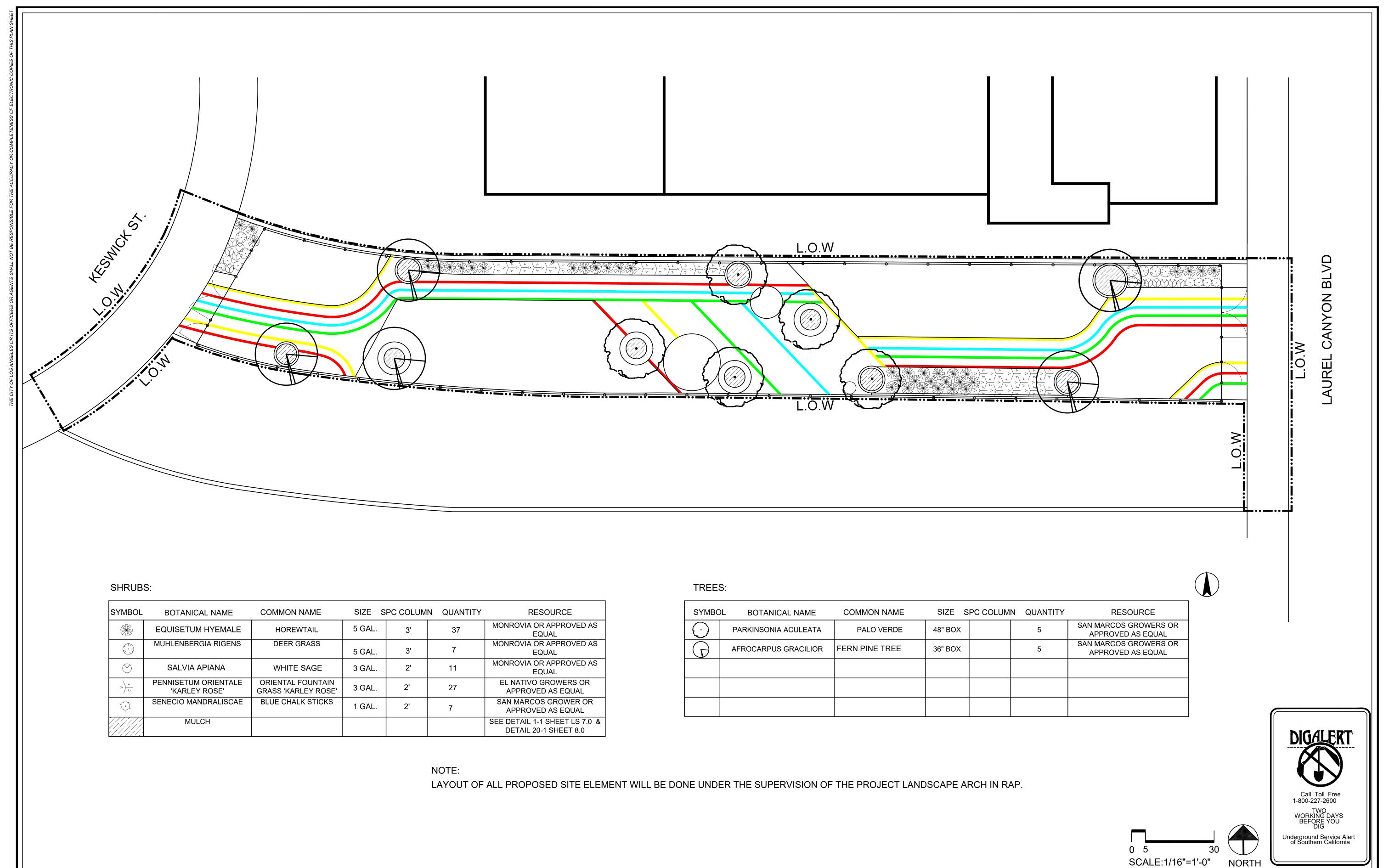
7701 Laurel (North Hollyw

PRC	ADD	
	REVISIONS:	DATI
Δ		
Δ		
Δ		
Δ		
Δ		
Δ		
		<u>'</u>

PLAN NAME:

EXPANSION & CONTROL

JOINT	
DRAWN BY: ZHIYA HUANG GONGYING PU	APPROVED BY: C.R
SCALE: 3/32" =1'-0"	1SSUE DATE: 09/2022
PRJ#	FILE NO.
DRAWING N	IO.
LS-2.4	
SHEET OF	SHEETS







STREE SWICK

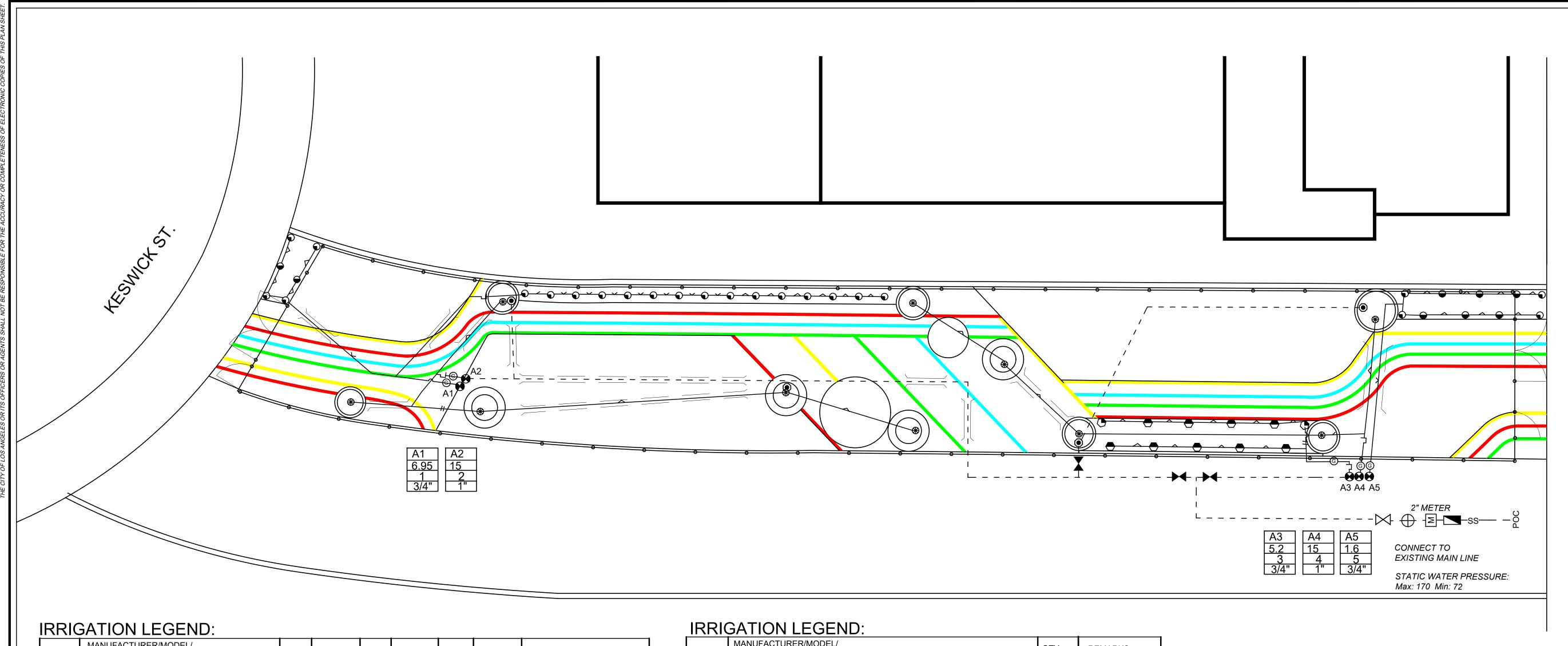
REVISIONS:

PLAN NAME:

PLANTING PLAN

PRJ# FILE NO. DRAWING NO. SHEET 14 OF 21SHEETS

REVISION DATE: 9/27/2022 1:05 PM FILE: O:\ARCH_ENG\KESWICK 2022\11252019 KESWICK FINAL VERSION\CDS\KESWICK L 3.0.DWG



11 /1 /1/	INNOATION ELOLING.								
SYMBOL	MANUFACTURER/MODEL/ DESCRIPTION	QTY.	DEGREE	P.S.I.	GPM	RADIUS	DETAIL	REMARKS	
	RAINBIRD 1812—SAM—PRS 5 SERIES MPR SHRUB SPRAY 12" POPUP OR APPROVED EQUAL.	15 8 8	360 180 90	30 30 30	.41 .20 .10	. 5 5 5	·	ADJUST ARC AND RADIUS AS NEEDED FOR FULL COVERAGE.	
	RAINBIRD 1812—SAM—PRS 8 SERIES MPR SHRUB SPRAY 12" POPUP OR APPROVED EQUAL.	0 9 2	360 180 90	30 30 30	1.05 .52 .26	œ œ œ	,	ADJUST ARC AND RADIUS AS NEEDED FOR FULL COVERAGE.	
*	RAINBIRD 1402 BUBBLER ON RISER (3 PER TREE) OR APPROVED EQUAL.	10	FULL	30	.50	1'	·	ADJUST ARC AND RADIUS AS NEEDED FOR FULL COVERAGE.	

NOTE:

- 1. LAYOUT OF ALL PROPOSED SITE ELEMENT WILL BE DONE UNDER THE SUPERVISION OF THE PROJECT LANDSCAPE ARCH IN RAP.
- 2. ALL IRRIGATION LOCATION ARE DIAGRAMMATIC.

PVC PIPE SIZ	ZE
3/4" PIPE	^
1" PIPE	
1 1/4" PIPE	
1 1/2" PIPE	
2" PIPE	

SYMBOL	MANUFACTURER/MODEL/ DESCRIPTION	QTY.	REMARKS
×	2" MAIN LINE ISOLATION VALVE: NIBCO #P-619-RW IPS PUSH-ON TYPE GATE VALVEOR APPROVED EQUAL.	10	INSTALL PER DETAIL 'I' / LS-6.0
G	GATE VALVE	5	INSTALL PER DETAIL 'H' / LS-6.0
\bowtie	MANIFOLD GATE VALVE.	1	INSTALL PER DETAIL 'B' & 'C / LS-6.0
•	RAINBIRD EFB—CP SERIES BRASS VALVE OR APPROVED EQUAL BRASS ELECTRIC REMOTE CONTROL VALVE, SEE PLAN CALLOUT FOR VALVE SIZE.	5	INSTALL PER DETAIL 'D' / LS-6.0
•	RAINBIRD 44LRC WITH KEY AND BRASS HOSE SWIVEL. PROVIDE ONE QUICK COUPLER KEY AND HOSE SWIVEL FOR EACH FIVE QUICK COUPLER INSTALLED (MINIMUM ONE QUICK COUPLER KEY) OR APPROVED EQUAL.	23	INSTALL PER DETAIL 'E' / LS-6.0
M	FLOW METER AND MASTER VALVE: TO BE BERMAD 1 1/2"910 MODEL. FLOW SENSING NORMALLY OPEN. 24 AC INSTALL PER MFG. CONNECT TO CONTROLLER	1	
	NEW BACKFLOW ENCLOSURE	1	
\oplus	PRESSURE REGULATOR	1	
	PRESSURE MAIN LINE, PVC CLASS 200 GASKETED PIPE — — — WITH RESTRAINED FITTINGS AS REQUIRE PER DETAIL. 2" SIZE, UNLESS OTHERWISE NOTED. PROVIDE THRUST BLOCK PER DETAIL.	-	_
	LATERAL LINE, P.V.C. SCH. 40 IPS PLASTIC PIPE; SOLVENT WELD, SIZE AS NOTED ON PLAN.	ı	1
	PVC SLEEVE UNDER PAVING. SCHEDULE 40 PVC SLEEVE SHALL BE TWO PIPE SIZES GREATER THAN PIPING WHICH IS TO RUN IN THE SLEEVE, OR 4" DIA. FOR CONTROL WIRES WITHOUT MAINLINE. COVER DEPTH SHALL BE THE SAME AS THE MAINLINE.	_	INSTALL PER DETAIL 'F' / LS-6.0
23. 8 1'	VALVE SEQUENCE CONTROL		



SCALE:1/16"=1'-0"



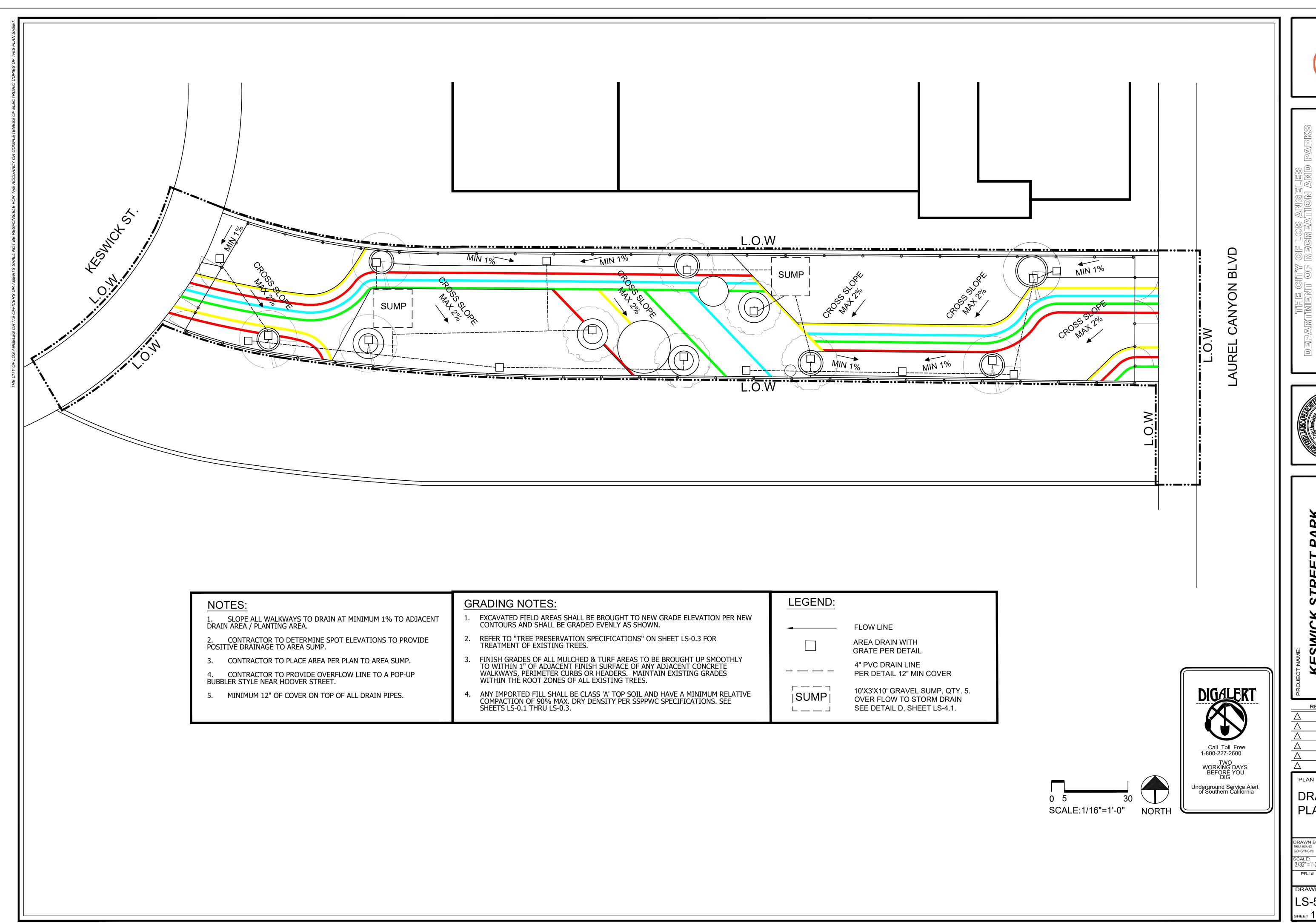


REVISIONS:

PLAN NAME:

IRRIGATION PLAN

DRAWING NO. SHEET 15 OF 21SHEETS





IAGER: RAMON BARAJAS

LIC. NO. 4082

LIC. NO.

NEWTOF REGREATION AND PARICHAELA. SHULL ASSISTANT GEN. MANAGER: RAMON BAIGRAINES LIC. NO. 4082

No. 4082
Signature

ICK STREET PARK

1 Laurel Canyon Blvd
th Hollywood, CA 91605

KESWICK

REVISIONS: DA

PLAN NAME:

DRAINAGE PLAN

DRAWN BY:
ZHIYA HUANG
GONGYING PU

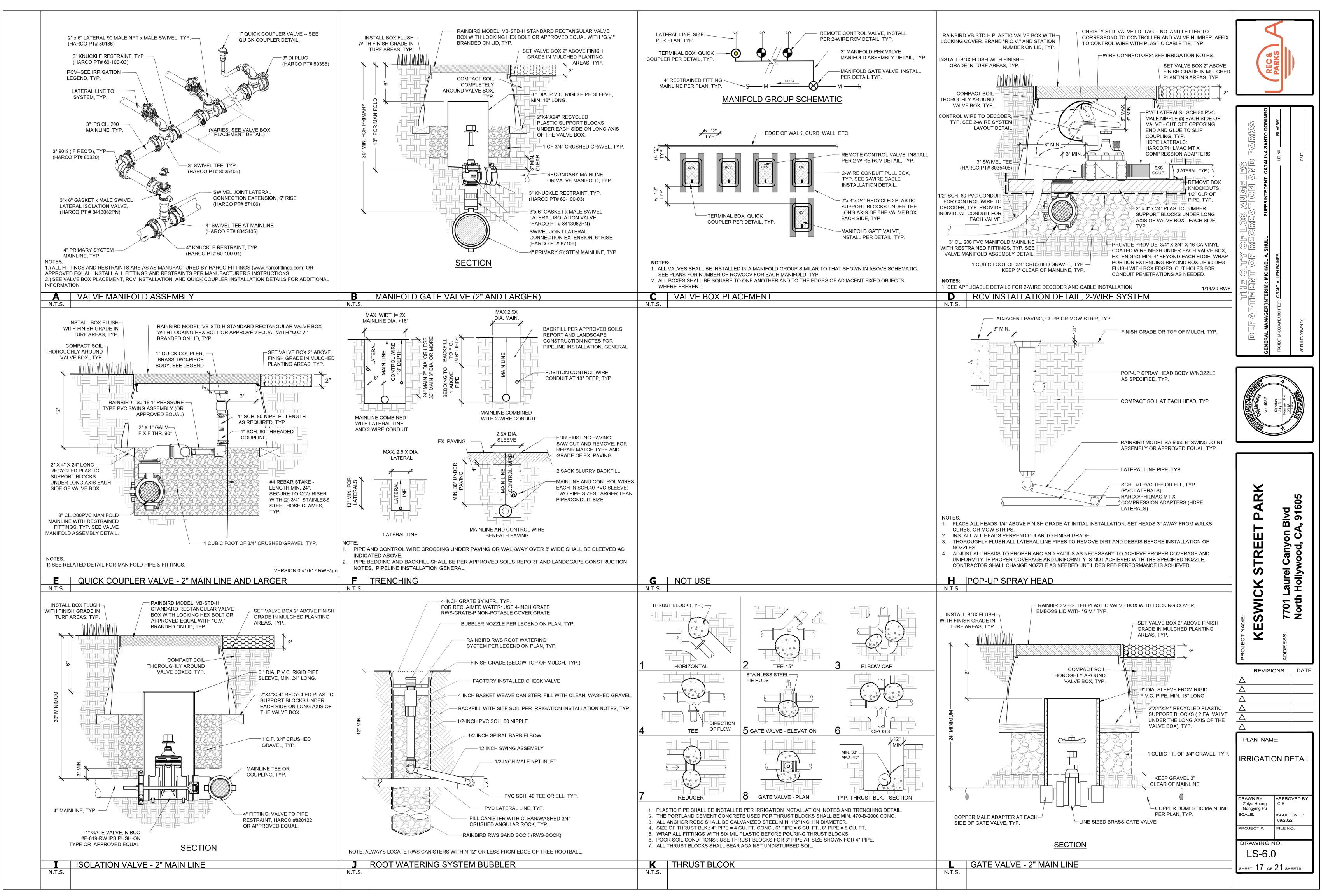
SCALE:
3/32" = 1'-0"

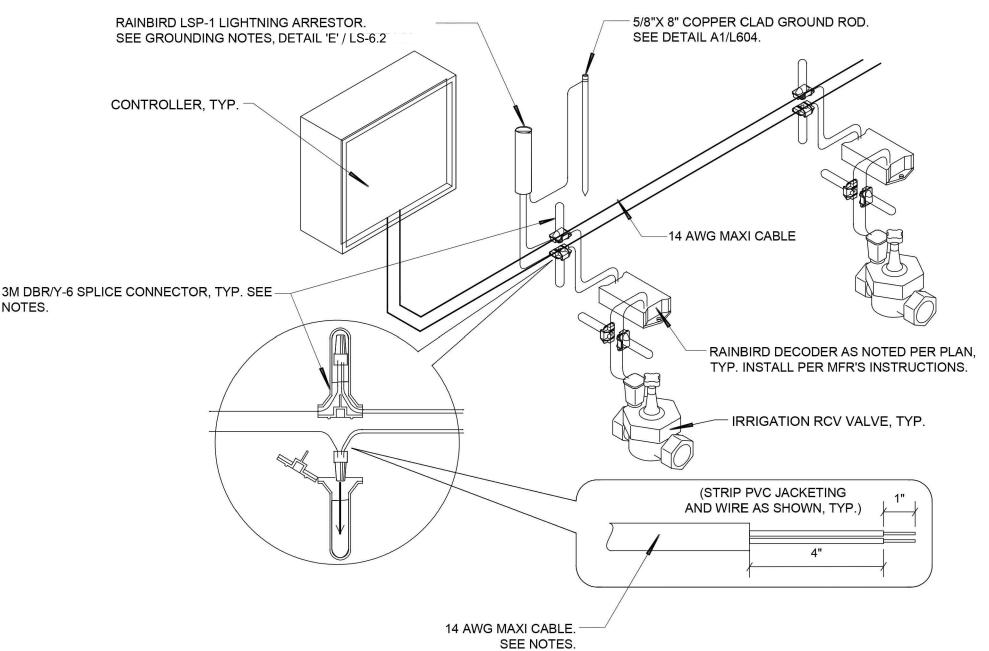
PRJ # FILE NO.

DRAWING NO.

LS-5.0

SHEET 16 OF 21SHEETS



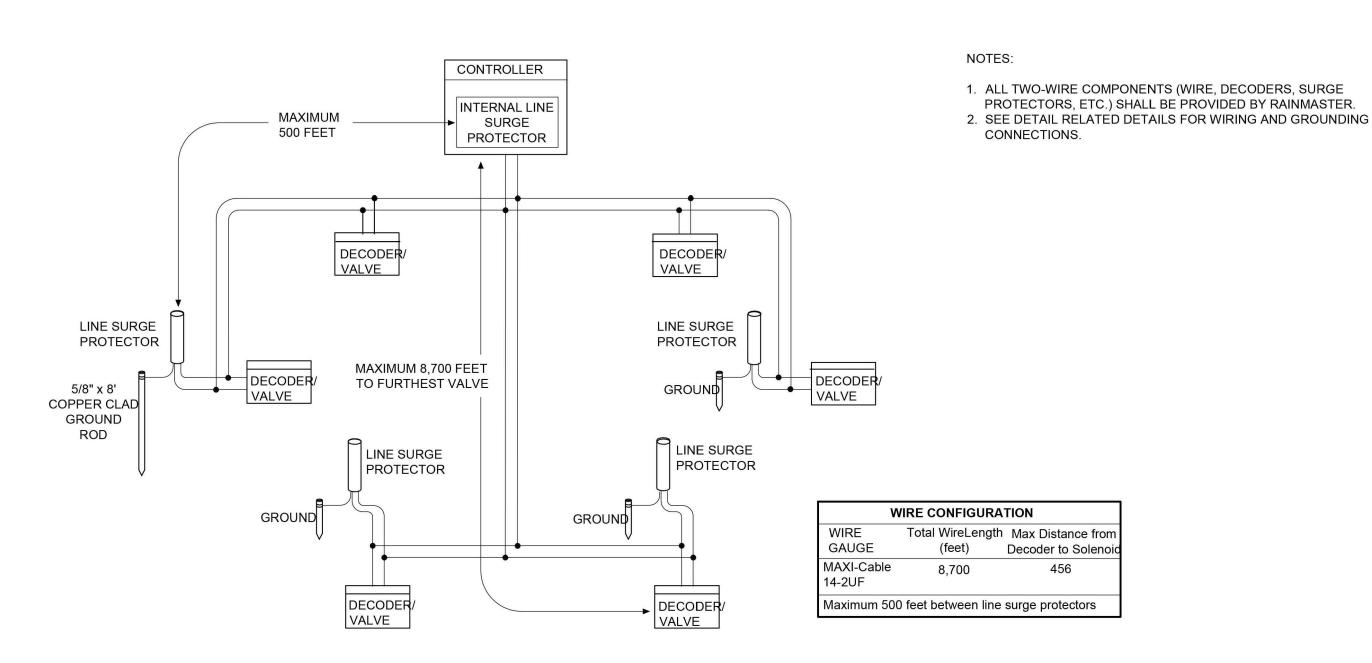


WIRING NOTES:

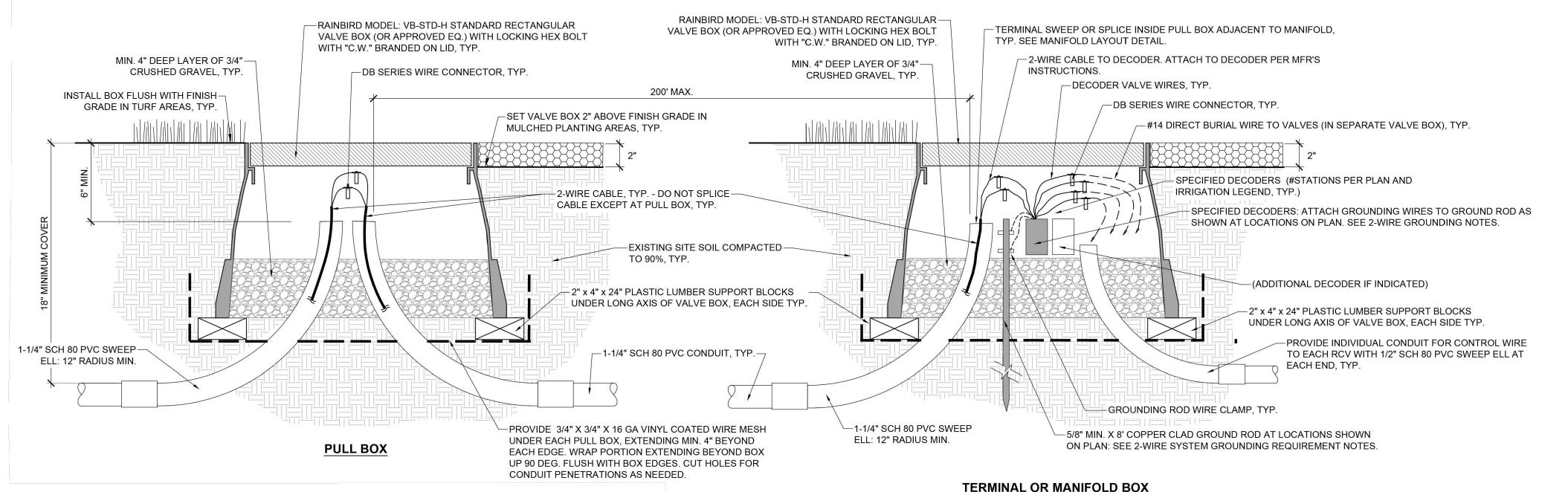
CONTROL WIRE SHALL BE 14 AWG: POLYETHYLENE
DOUBLE-JACKETED OR UF-B UL PVC DOUBLE- JACKETED
TWO-CONDUCTOR SOLID CORE DESIGNED FOR DIRECT BURIAL WITH
INSULATION 3/16 INCH (.060Ó) THICK, HIGH DENSITY, SUNLIGHT
RESISTANT INCASED IN AN OUTER JACKET OF POLYETHYLENE OR PVC
CONFORMING TO ICEA S-GL-402 OR NEMA WC5, HAVING A MINIMUM
WALL THICKNESS OF .045 INCHES. (TWO-WIRE POLYETHYLENE
ÒTWISTEDÓ CABLE OR SINGLE STRAND 14-GAUGE PVC IRRIGATION
WIRE DOES NOT CONFORM TO THESE SPECIFICATIONS AND WILL NOT
BE ACCEPTED).

- 2. ALL WIRE INSULATION SHALL BE INTACT AND FREE OF NICKS AND CUTS.
- 3. ATTACHING DECODERS:
- TWIST WIRES TO PROVIDE A SOLID MECHANICAL CONNECTION
- BEFORE SECURING THE ATTACHMENT BY ADDING THE WIRE NUT.
 3M DBR/Y-6 SPLICE GEL FILLED SPLICE CONNECTORS SHALL BE USED ON ALL CONNECTIONS.
- GREASE FILLED WIRE NUTS WILL NOT BE ACCEPTED.
 TEST ALL CONNECTIONS BEFORE IMMERSING THE WIRE NUT IN THE
- TEST ALL CONNECTIONS BEFORE IMMERSING THE WIRE NOT IN THE GEL-FILLED CAP.
 ADHERE TO ALL LOCAL AND NATIONAL BUILDING AND ELECTRICAL
- CODES.
 CONTRACTOR SHALL GUARANTEE ALL WIRE CONNECTIONS TO BE ABSOLUTELY WATER TIGHT.
- 4. ALL EQUIPMENT SHALL BE INSTALLED PER THE MANUFACURER'S SPECIFICATIONS.





N.T.S.



NOTE

- ALL CONDUIT AND FITTINGS SHALL BE SCHEDULE 80 PVC. CHANGES IN DIRECTION OF CONDUIT PATH SHALL NOT EXCEED 360 DEG. FOR EACH SECTION BETWEEN PULL BOXES.
- 2. MAXIMUM DISTANCE BETWEEN PULL BOXES SHALL BE 200 FEET.
- 3. MAXIMUM LENGTH OF SECONDARY WIRE PATH (14 AWG) FROM FIELD DECODER TO SOLENOID IS 450 FEET.
- 4. PROVIDE A COIL OF MIN. 24" OF 2-WIRE CABLE AT EACH SPLICE OR DECODER CONNECTION POINT

TWO-WIRE SYSTEM GROUNDING REQUIREMENTS

SCREW CLAMP TYPE OF CONNECTION.

SURGE PROTECTION USING PROPER GROUNDING RODS IS REQUIRED FOR PROTECTION AGAINST SURGE DAMAGE DUE TO LIGHTNING OR OTHER ELECTRICAL SURGE EVENTS. CONFORMANCE TO THIS SURGE SUPPRESSION SPECIFICATION IS NECESSARY TO RETAIN WARRANTY PROTECTION UNDER MANUFACTURER'S WARRANTY TERMS.

THE INSTALLATION SHALL CONFORM TO MANUFACTURER'S INSTRUCTIONS, AND MUST MEET OR EXCEED THE AMERICAN SOCIETY OF IRRIGATION CONSULTANTS (ASIC) EARTH GROUNDING GUIDELINE 100-2002. HTTP://WWW.ASIC.ORG/UPLOADS/ASSETS/011007_121320_ASIC_GROUNDING_GUIDELINES.DOC

GROUND RODS AS REFERRED TO IN THIS SPECIFICATION SHALL CONFORM TO THE FOLLOWING STANDARDS:

1.) ALL GROUNDING RODS SHALL BE BARE COPPER OF 5/8" DIAMETER OR GREATER, AND 8' LENGTH OR GREATER.

2.) A MEASURED RESISTANCE READING OF NO MORE THAN 10 OHMS IS NECESSARY AT EACH LIGHTNING ARRESTOR. ASIC SPEC: SECTION 7.0 - MEASURING RESISTANCE. ITEM A.

GROUND RODS SHALL BE LOCATED AT A MINIMUM DISTANCE TO ASSURE THAT THE TWO-WIRE PATH IS OUTSIDE OF THE ELECTRODE SPHERE OF INFLUENCE FOR THE GROUNDING ROD: THE GROUND ROD MUST BE CONNECTED AT LEAST 8' AWAY FROM THE TWO-WIRE PATH, AT A RIGHT ANGLE TO THE TWO-WIRE PATH.

UNDER NO CIRCUMSTANCES SHOULD A GROUND ROD BE INSTALLED IN OR UNDER A VALVE BOX, METER BOX OR ELECTRICAL BOX.

CONNECTIONS TO GROUNDING RODS:
ALL CONNECTIONS TO GROUND RODS SHALL CONFORM TO ASIC EARTH GROUNDING GUIDELINE 100-2002, AND SHALL CONSIST OF A

ANY WIRE EXTENSIONS REQUIRED TO CONNECT FROM A GROUND ROD TO A LIGHTNING ARRESTOR OR ENCLOSURE GROUND LUG SHALL BE BARE COPPER, AND SHALL NOT HAVE ANY SHARP BENDS OR KINKS. WIRE EXTENSIONS CONNECTED TO LIGHTNING ARRESTORS SHALL USE A CADWELD TYPE OR SCREW CLAMP TYPE CONNECTION WHERE THE BARE COPPER GROUND WIRE MEETS THE GREEN GROUNDING WIRE FROM THE LIGHTNING ARRESTOR.

E 2-WIRE CABLE INSTALLATION AND GROUNDING

IRRIGATION NOTES:


ALL LOCAL MUNICIPAL AND STATE LAWS, RULES AND REGULATIONS GOVERNING OR RELATING TO ANY PORTION OF THIS
WORK ARE HEREBY INCORPORATED INTO AND MADE A PART OF THESE PLANS AND SPECIFICATIONS AND THEIR PROVISIONS
SHALL BE CARRIED OUT BY THE CONTRACTOR.

2-WIRE IRRIGATION SYSTEM WIRING (RAINMASTER OR EQUAL)

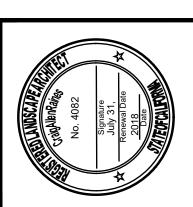
- THE CONTRACTOR SHALL OBTAIN ALL NECESSARY PERMITS REQUIRED TO PERFORM THE WORK INDICATED HEREIN BEFORE BEGINNING WORK.
- 3. BEFORE COMMENCING ANY EXCAVATION, THE CONTRACTOR SHALL OBTAIN AN UNDERGROUND SERVICE ALERT I.D. NUMBER BY CALLING 1-800-422-4133. PROVIDE TWO (2) WORKING DAYS AFTER THE NUMBER IS OBTAINED AND BEFORE THE EXCAVATION WORK IS STARTED SO THAT UTILITY OWNERS CAN BE NOTIFIED.
- 4. THE CONTRACTOR SHALL NOT WILLFULLY INSTALL ANY EQUIPMENT AS SHOWN ON THE PLANS WHEN IT IS OBVIOUS IN THE FIELD THAT UNKNOWN CONDITIONS EXIST THAT WERE NOT EVIDENT AT THE TIME THESE PLANS WERE PREPARED. ANY SUCH CONDITIONS SHALL BE BROUGHT TO THE ATTENTION OF PROJECT MANAGER PRIOR TO ANY WORK OR THE IRRIGATION CONTRACTOR SHALL ASSUME ALL RESPONSIBILITY FOR ANY FIELD CHANGES DEEMED NECESSARY BY THE
- 5. THE IRRIGATION CONTRACTOR SHALL REPAIR OR REPLACE ALL NEWLY CONSTRUCTED OR EXISTING ITEMS TO REMAIN THAT IS DAMAGED BY HIS WORK. HE SHALL COORDINATE HIS WORK WITH OTHER CONTRACTORS FOR THE LOCATION AND INSTALLATION OF PIPE/WIRING SLEEVES AND LATERALS UNDER ROADWAYS AND PAVING, ETC. PRIOR TO THEIR
- 6. EXISTING IRRIGATION SYSTEM COMPONENTS IN ADJACENT PARK AREAS OUTSIDE LIMIT OF WORK SHALL REMAIN OPERATIONAL AT ALL TIMES DURING CONSTRUCTION. CONTRACTOR SHALL VERIFY AND DOCUMENT THE OPERATION OF ALL EXISTING IRRIGATION SYSTEM COMPONENTS AND CONTROLLERS LOCATED ADJACENT TO LIMITS OF WORK PRIOR TO THE START OF ANY WORK. THE CONTRACTOR SHALL RECONSTRUCT OR REPAIR ANY EXISTING IRRIGATION SYSTEM COMPONENTS (INCLUDING, BUT NOT LIMITED TO: HEADS, VALVES, MAINLINE, LATERAL LINES AND CONTROL WIRING, ETC.) WHICH ARE TO REMAIN, WHEN THEY INTERFERE OR ARE DAMAGED BY CONSTRUCTION. RECONSTRUCTION OF THE IRRIGATION COMPONENTS SHALL CONFORM WITH THE APPLICABLE SECTION OF THE LANDSCAPE CONSTRUCTION NOTES USING ALL NEW MATERIALS EXCEPT EXISTING IRRIGATION HEADS, WHICH MAY BE REINSTALLED IF VERIFIED TO FUNCTION PROPERLY. IF NECESSARY, CONTRACTOR SHALL HAND-WATER ANY AREAS TEMPORARILY DENIED IRRIGATION DUE TO CONSTRUCTION ACTIVITIES AT NO ADDITIONAL COST TO THE CITY.
- 7. THIS DESIGN IS DIAGRAMMATIC. ALL PIPING. VALVES, ETC. SHOWN WITHIN PAVED AREAS ARE FOR DESIGN CLARIFICATION ONLY AND SHALL BE INSTALLED IN PLANTING AREAS. SET ALL VALVES AND QUICK COUPLERS NEXT TO WALKS OR PAVED SURFACES PER DETAILS. ALL MAINLINE, LATERAL LINE, OR CONTROL WIRE CONDUIT INSTALLED BENEATH PAVING SHALL BE SLEEVED PER LANDSCAPE CONSTRUCTION NOTES AND APPLICABLE DETAILS.
- 8. THE CONTRACTOR SHALL MARK OUT THE PROPOSED ROUTING OF ALL MAINLINE, CONTROL WIRE CONDUIT, PULL BOXES, AND VALVE MANIFOLDS IN THE FIELD FOR REVIEW AND APPROVAL BY THE CITY ENGINEER PRIOR TO TRENCHING.
- 9. ANY TRENCHES DUG TO ACCOMMODATE NEW IRRIGATION PIPES THAT PASS THROUGH THE DRIPLINE OF AN EXISTING TREE ARE SUBJECT TO THE REQUIREMENTS SPECIFIED IN THE SECTION "TREE PROTECTION GUIDELINES" OF THE LANDSCAPE CONSTRUCTION NOTES.
- 10. INSTALL ALL EQUIPMENT AS SHOWN IN THE DETAILS AND SPECIFICATIONS. ALL IRRIGATION EQUIPMENT NOT OTHERWISE DETAILED OR SPECIFIED SHALL BE INSTALLED AS PER MANUFACTURER'S RECOMMENDATIONS AND SPECIFICATIONS.
- 11. 2-WIRE CABLE PATH SHALL GENERALLY FOLLOW MAINLINE WHERE POSSIBLE. ALL 2-WIRE CABLE SHALL BE INSTALLED IN 1-1/4" OR LARGER SCH 80 PVC CONDUIT WITH PULL BOXES EVERY 200' MAXIMUM. CONTRACTOR SHALL SUBMIT PROPOSED LOCATION OF 2-WIRE CONDUIT RUNS AND PULL BOXES FOR APPROVAL BY PROJECT ENGINEER PRIOR TO INSTALLATION.

- 12. THE INTENT OF THE CONTRACT IS TO PROVIDE 100% COVERAGE TO ALL PLANTING AREAS. ALL HEADS ARE TO BE INSTALLED WITH THE NOZZLE, SCREEN AND ARCS SHOWN ON THE PLANS. ALL HEADS ARE TO BE ADJUSTED TO PREVENT OVERSPRAY ONTO BUILDINGS, WALLS, FENCES AND HARDSCAPE. THIS INCLUDES, BUT NOT LIMITED TO, ADJUSTMENT OF DIFFUSER PIN OR ADJUSTMENT SCREW, REPLACEMENT OF PRESSURE COMPENSATING SCREENS, REPLACEMENT OF NOZZLES WITH MORE APPROPRIATE RADIUS UNITS AND THE REPLACEMENT OF NOZZLES WITH ADJUSTABLE ARC UNITS AT NO ADDITIONAL COST
- 13. ALL SPRINKLER HEADS SHALL BE SET PERPENDICULAR TO FINISH GRADE UNLESS OTHERWISE SPECIFIED.
- 14. INSTALLATION FOR THE CONTROL WIRES SHALL FOLLOW MAINLINE ROUTING, UNLESS OTHERWISE INDICATED.
- 15. THE CONTRACTOR SHALL USE PROPER GROUNDING TECHNIQUES FOR GROUNDING THE CONTROLLER AND RELATED EQUIPMENT PER MANUFACTURERS SPECIFICATIONS.
- 16. UPON COMPLETION OF INSTALLATION, CONTRACTOR SHALL CONDUCT A COVERAGE TEST PER LANDSCAPE CONSTRUCTION NOTES. CONTRACTOR SHALL MAKE ANY ADJUSTMENTS IN HEAD LOCATION/SPACING OR NOZZLE SELECTION AS NECESSARY TO ACHIEVE THE BEST POSSIBLE DISTRIBUTION UNIFORMITY GIVEN EXISTING PARAMETERS OF AVAILABLE PRESSURE AND FLOW AT NO ADDITIONAL COST TO CITY UNTIL SUCH TIME AS THE NEWLY INSTALLED SYSTEM ACHIEVES THE MINIMUM
- COVERAGE UNIFORMITY STANDARDS AS SET BY DEPARTMENT OF RECREATION AND PARKS.

 17. REFER TO LANDSCAPE CONSTRUCTION NOTES FOR ADDITIONAL INFORMATION REGARDING THIS SECTION OF WORK.
- 18. THE QUANTITES OF IRRIGATION EQUIPMENT SHOWN ON THE LEGEND IS FOR ESTIMATING PURPOSE AND IS INCLUDED FOR THE CONVENIENCE OF THE CONTRACTOR. CONTRACTOR IS RESPONSIBLE TO VERIFY AND PROVIDE ALL IRRIGATION EQUIPMENT AS SHOWN ON THE IRRIGATION PLAN.



THE GITY OF LOS AN GENERAL MANAGER (INTERIM): MICHAEL A. SHULL SUPERII PROJECT LANDSCAPE ARCHITECT: CRAIG ALLEN RAINES



SWICK STREET PARK 7701 Laurel Canyon Blvd North Hollywood, CA, 91605

REVISIONS: DATE:

A

A

A

A

A

PLAN NAME:
IRRIGATION DETAIL

DRAWN BY:
Zhiya Huang
Gongying Pu

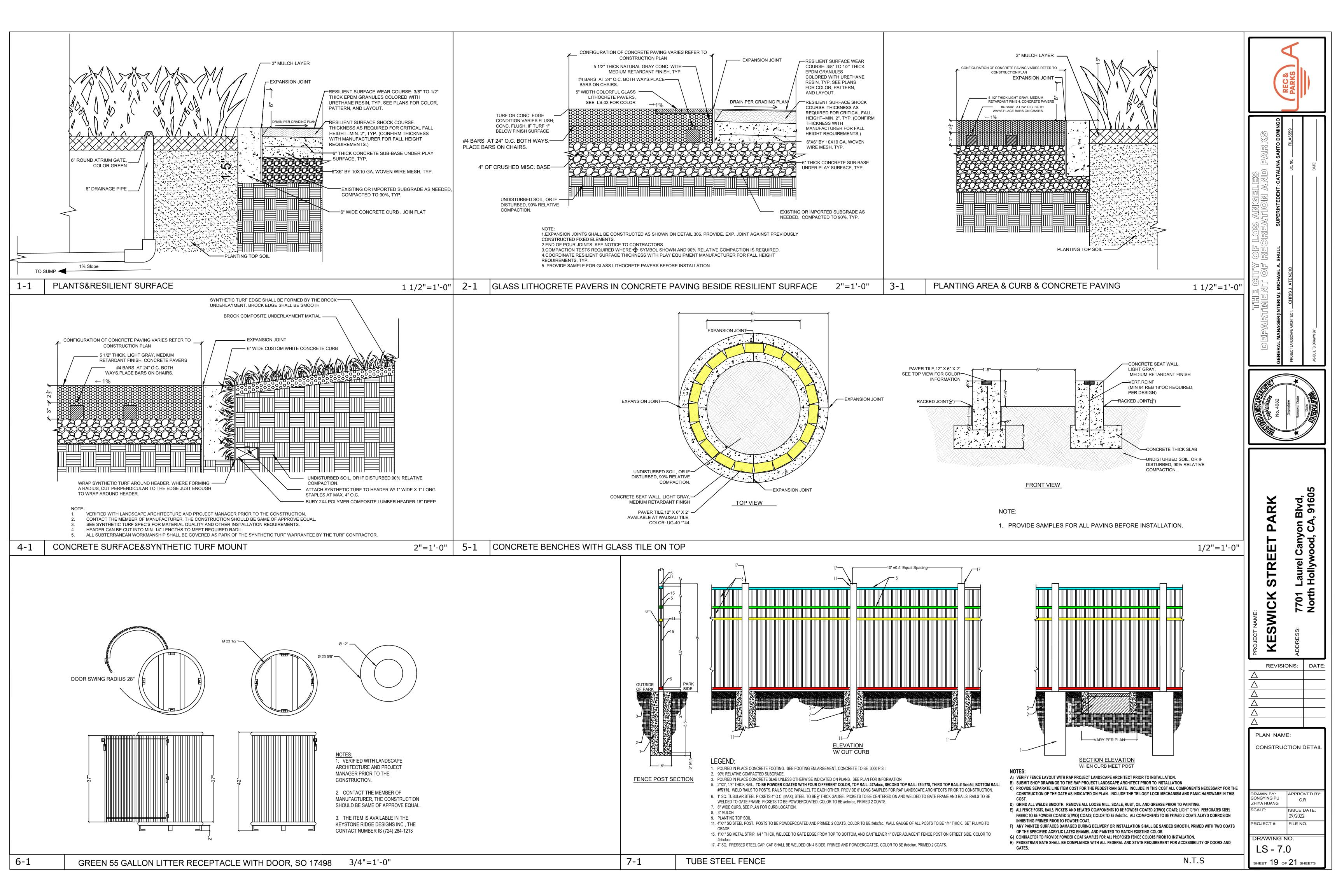
SCALE:

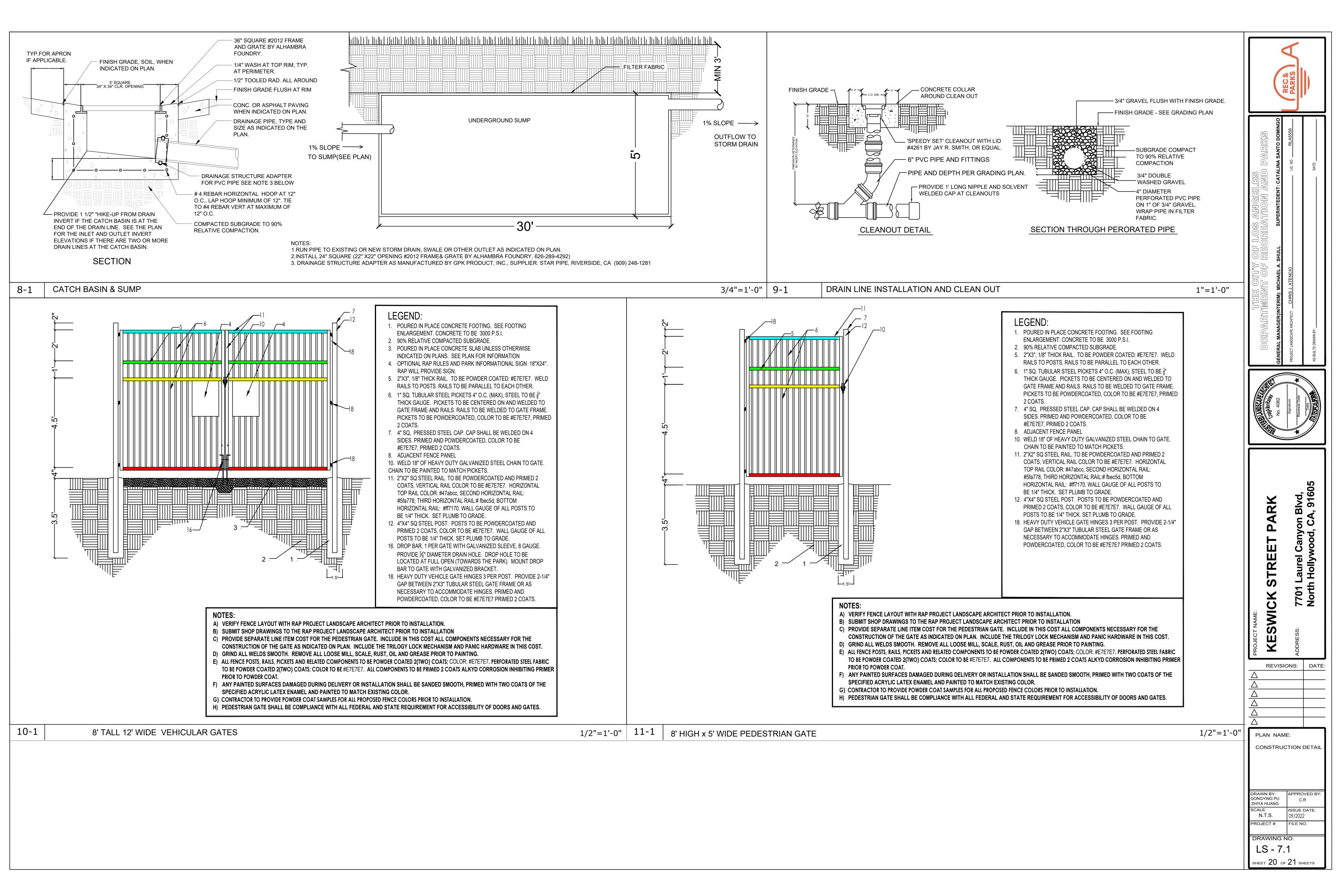
ISSUE DATE:
09/2022

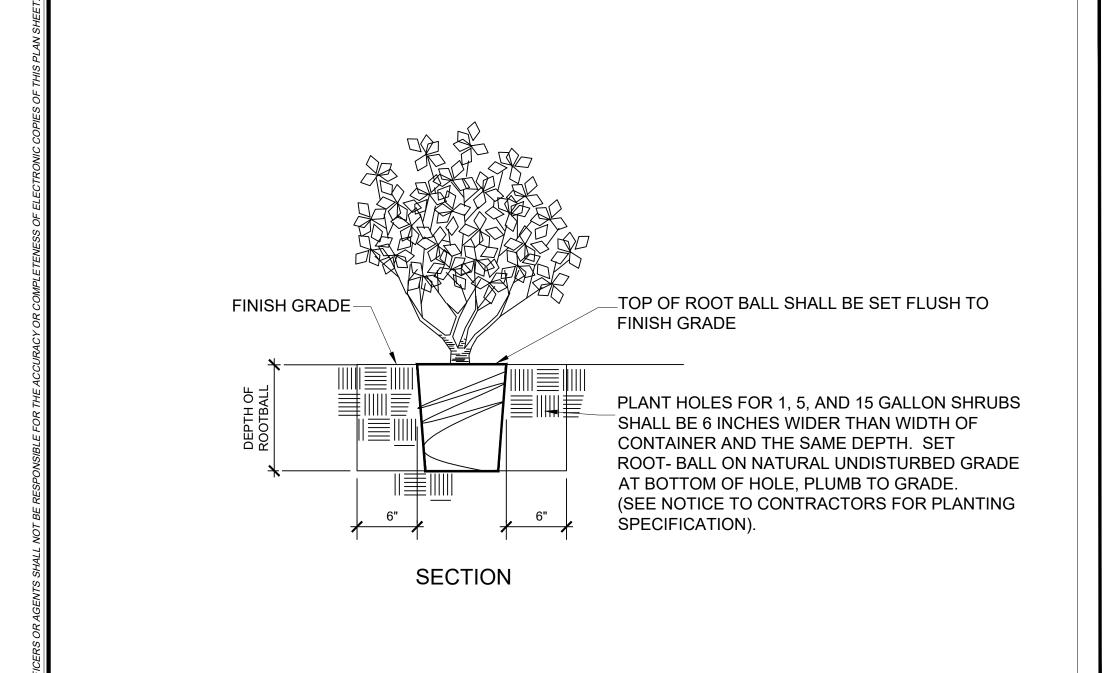
PROJECT #:

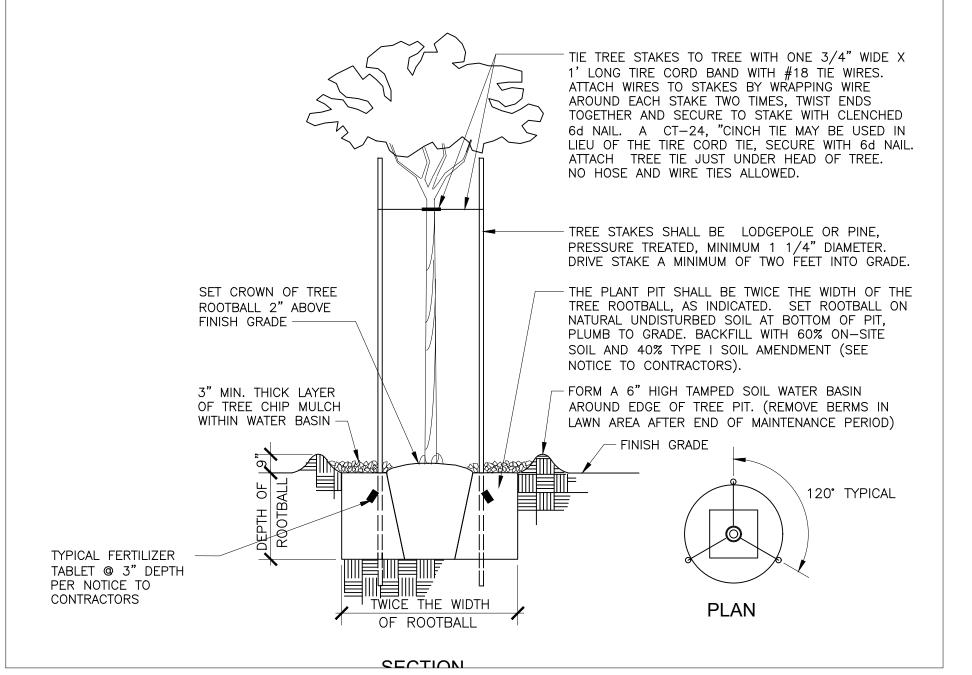
FILE NO.

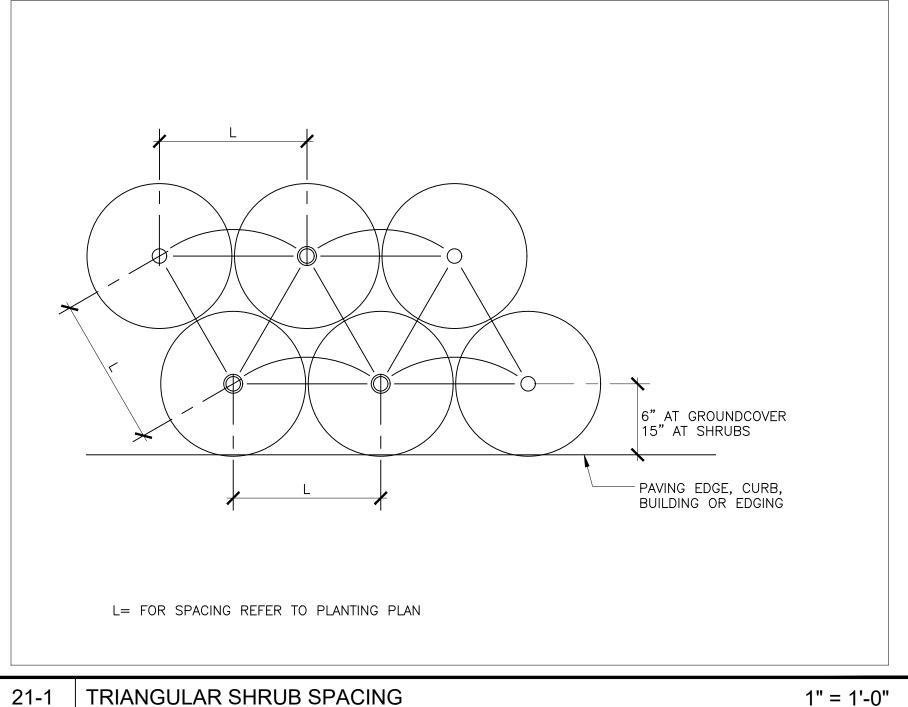
LS-6.1
SHEET 18 OF 21 SHEETS






















2 C S MC 7701 | North

REVISIONS:

S

PLAN NAME:

APPROVED B RAWN BY: iya.Huang ongying.Pu ISSUE DATE PRJ# FILE NO. DRAWING NO.

PLANTING NOTES

- 1. THE PLAN(S) ARE DIAGRAMMATIC. THE CONTRACTOR SHALL VERIFY EXISTING CONDITIONS AND NOTIFY THE PROJECT ENGINEER/LANDSCAPE ARCHITECT OF ANY DISCREPANCIES PRIOR TO THE START OF WORK.

19-1

THE CONTRACTOR SHALL CLEAR AND GRUB ALL IMPROVEMENT AREAS PRIOR TO THE INSTALLATION OF THE IRRIGATION SYSTEM. SEE SPECIFICATIONS.

SHRUB PLANTING DETAIL

- 3. TOPSOIL/SOILS REPORT
- THE CONTRACTOR SHALL OBTAIN AN AGRICULTURAL SUITABILITY REPORT FOR THE ON-SITE SOIL. TAKE A MINIMUM OF 3 TEST SAMPLES AS DIRECTED BY THE CITY LANDSCAPE
- ARCHITECT, PRIOR TO THE INSTALLATION OF IRRIGATION AND PLANTING. THE RECOMMENDATIONS FOR SOIL AMENDMENTS FROM THE REPORT SHALL BE FOLLOWED IF THEY DIFFER FROM THE ONES GIVEN IN THESE PLANTING NOTES. IF IMPORTED SOIL IS REQUIRED, IT SHALL BE CLASS 'A' SOIL OBTAINED FROM A SOURCE DESIGNATED BY THE CONTRACTOR AND APPROVED BY THE CITY LANDSCAPE ARCHITECT. CONTRACTOR SHALL GUARANTEE THE QUALITY OF THE TOPSOIL WITH AN APPROVED AGRICULTURAL SUITABILITY EVALUATION REPORT. SUBMIT THE EVALUATION REPORT TO THE CITY LANDSCAPE ARCHITECT FOR APPROVAL 30 DAYS PRIOR TO ANY SOIL PLACEMENT.
- 4. PROTECTION OF EXISTING TREES
- THE CONTRACTOR SHALL PROTECT IN PLACE ALL EXISTING TREES AS NOTED ON THE PLANS OR AS DIRECTED BY THE CITY ENGINEER/LANDSCAPE ARCHITECT. THE CONTRACTOR SHALL NOT STORE ANY CONSTRUCTION MATERIALS INCLUDING EQUIPMENT OR EXCAVATED SOILS NOR OPERATE ANY MACHINERY THAT MIGHT COMPACT THE EXISTING SOIL WITHIN THE DRIP LINE OF THE TREE'S CANOPY. THE CONTRACTOR SHALL PROVIDE IRRIGATION AND MAINTENANCE TO ALL PLANT MATERIALS THAT ARE TO REMAIN UNDISTURBED. THE CONTRACTOR SHALL BE RESPONSIBLE TO REPLACE IN SIZE, KIND, AND TO THE SATISFACTION OF THE CITY ENGINEER/LANDSCAPE ARCHITECT ANY EXISTING PLANT MATERIAL THAT IS TO BE PROTECTED AND IS DAMAGED DURING THE CONSTRUCTION PERIOD.
- 5. WEED ABATEMENT
- THE CONTRACTOR SHALL SUBMIT A WEED ABATEMENT PROGRAM TO THE CITY ENGINEER/LANDSCAPE ARCHITECT FOR APPROVAL 30 DAYS PRIOR TO THE START OF PLANTING OPERATIONS. NO PLANTING OPERATIONS WILL BE ALLOWED UNTIL ALL PLANTING AREAS ARE CLEARED OF WEEDS IN ACCORDANCE WITH THE WEED ABATEMENT PROGRAM AND TO THE SATISFACTION OF THE CITY ENGINEER/LANDSCAPE ARCHITECT. MAINTAIN ALL PLANTING AREAS FREE OF WEEDS FOR THE DURATION OF THE CONTRACT.

- OPERATIONS TO CONFIRM THE LOCATION OF PLANT MATERIALS. LOCATIONS AND QUANTITIES OF PLANT MATERIALS ON THE PLANS ARE APPROXIMATE AND ARE PROVIDED TO SHOW GENERAL INTENT. PLANT LOCATION ADJUSTMENTS SHALL BE PERFORMED BY THE CONTRACTOR AS DIRECTED BY THE CITY ENGINEER/LANDSCAPE ARCHITECT AT NO ADDITIONAL

20-1

- - ALL PLANTING AREAS SHALL HAVE THE FOLLOWING AMENDMENTS TILLED INTO THE TOP 6" OF
 - A. THREE (3) CUBIC YARDS OF NITROGEN FORTIFIED WOOD COMPOST (TYPE 1 ORGANIC
 - TWO (2) CUBIC YARDS OF ORGANIC FERTILIZER (TYPE 2 ORGANIC SOIL AMENDMENT)
 - D. 20 POUNDS OF 12-12-12 QUICK RELEASE COMMERCIAL FERTILIZER THESE QUANTITIES (SEE SPECIFICATIONS).
- 8. BACKFILL MIX ALL PLANTING HOLES, EXCLUDING PLANTING HOLES SMALLER THAN 1 GALLON SHALL HAVE THE FOLLOWING BACKFILL MIXTURE:
- 70% EXISTING TOPSOIL
- 15 GAL. PLANT = FIVE (5)TABLETS 5 GAL. PLANT = THREE (3) TABLETS
- ONE(1) TABLET PER 4" BOX SIZE

PER THE PLANTING SPECIFICATION.

ACTS OF GOD.

TREE PLANTING. & 3X STAKING

THE CONTRACTOR SHALL APPLY AN 8-8-4 COMMERCIAL SLOW RELEASE FERTILIZER TO ALL PLANTING AREAS AT A RATE OF 20 POUNDS PER 1000 SQUARE FEET UPON COMPLETION OF THE GROUND COVER PLANTING AND AT THIRTY DAY INTERVALS THEREAFTER UNTIL THE END OF THE PLANT ESTABLISHMENT PERIOD. THOROUGHLY WATER ALL PLANTING AREAS FOLLOWING THE APPLICATION OF THE FERTILIZER. ALL FERTILIZER APPLICATIONS SHALL BE PERFORMED UNDER INSPECTION BY A REPRESENTATIVE FROM THE BUREAU OF CONTRACT ADMINISTRATION.

1" = 1'-0"

11. PLANT REPLACEMENT THE CONTRACTOR SHALL REPLACE AS SOON AS POSSIBLE, ANY PLANT THAT SHOWS SIGNS OF FAILURE TO GROW AT ANY TIME DURING THE CONTRACT PERIOD OR THOSE PLANTS THAT ARE INJURED OR SO DAMAGED AS TO RENDER THEM UNSUITABLE FOR THE PURPOSE

INTENDED. PROVIDE REPLACEMENT PLANTS OF THE SAME TYPE AND SIZE, AND INSTALL THEM

- 12. PLANT ESTABLISHMENT PERIOD THE CONTRACTOR SHALL PROVIDE A PLANT ESTABLISHMENT PERIOD FOR A LENGTH OF 180 CALENDAR DAYS. ARRANGE FOR A PRE-MAINTENANCE FINAL INSPECTION TO START THE PLANT ESTABLISHMENT PERIOD BY CONTACTING THE BUREAU OF CONTRACT ADMINISTRATION,
- FINAL INSPECTION SECTION AT: METRO AREA-(213) 580-1394. 13. RESTORATION OF DAMAGED AREAS THE CONTRACTOR SHALL RESTORE ALL LANDSCAPED AREAS TO THEIR ORIGINAL CONDITION THAT ARE NOT SPECIFICALLY PROVIDED FOR BY THESE PLANS, BUT HAVE BEEN IMPACTED BY CONSTRUCTION. PROVIDE ALL NECESSARY MATERIAL, INCLUDING IRRIGATION EQUIPMENT, SOIL, SOIL AMENDMENTS, PLANTS OF THE SAME SPECIES, KINDS, AND SIZED, ETC. TO THE
- ADDITIONAL COST TO THE CITY. 14. GUARANTEES THE CONTRACTOR SHALL WARRANT ALL TREES 15 GALLON SIZED AND LARGER FOR ONE YEAR AND ALL SHRUBS SHALL BE WARRANTED FOR A PERIOD OF SIX MONTHS. THE WARRANTY PERIOD SHALL BEGIN UPON THE DATE OF THE FINAL POST MAINTENANCE ACCEPTANCE. THIS WARRANTY DOES NOT INCLUDE ITEMS DAMAGED DUE TO THE CITY'S NEGLECT AND/OR TO

SATISFACTION OF THE CITY ENGINEER AND THE CITY LANDSCAPE ARCHITECT AT NO

- ALL WORK AND MATERIALS ARE SUBJECT TO INSPECTION AND APPROVAL IN ADDITION TO INSPECTIONS REQUIRED BY THE STANDARD PLANS SPECIFICATIONS. THE FOLLOWING INSPECTIONS ARE REQUIRED:
- *TAGGING OF PLANT MATERIAL 15 GALLON AND LARGER AT THEIR SOURCE. *APPROVAL OF ALL PLANT MATERIAL AT THE SITE PRIOR TO PLANTING OPERATIONS.

- 16. RECYCLING THE CONTRACTOR SHALL RECYCLE ON-OR OF-SITE ALL VEGETATIVE WASTE

1" = 1'-0"

- THE CONTRACTOR SHALL NOTIFY THE CITY ENGINEER 48 HOURS PRIOR TO PLANTING COST TO THE CITY.
- - THE SOIL PER 1000 SQUARE FEET:

 - 100 POUNDS OF AGRICULTURAL GYPSUM ARE FOR BID BASIS ONLY. REFER TO SOILS REPORTS FOR FINAL QUANTITIES
- 30% NITROGEN FORTIFIED WOOD COMPOST (TYPE 1 ORGANIC SOIL AMENDMENT) (FOR AZALEAS, SUBSTITUTE 30% PEAT MOSS) 2 POUNDS PER CUBIC YARD OF IRON SULFÁTE AND THE FOLLOWING AMOUNT OF PLANTING
- 1 GAL. PLANT = ONE (1) TABLET
- APPLY 1" OF TYPE 5 MULCH IN ALL PLANTING AREAS.

-IRRIGATION SYSTEM PRESSURE TESTING

-IRRIGATION COVERAGE TEST

-IRRIGATION SYSTEM OPERATIONS TEST

*CONFIRMATION AND APPROVAL OF PLANT MATERIAL LOCATION AND SPACING PRIOR TO

*PRE-MAINTENANCE FINAL LANDSCAPE INSPECTION. *POST-MAINTENANCE FINAL LANDSCAPE INSPECTION.

LS-8.0

IEET 21 OF 21 SHEETS

REVISION DATE: 9/15/2022 6:08 PM FILE: O:\ARCH ENG\KESWICK 2022\11252019 KESWICK FINAL VERSION\CDS\KESWICK L 8.0.DWG